HISTORIC SITE FORM - HISTORIC SITES INVENTORY

PARK CITY MUNICIPAL CORPORATION (10-08)

AKA:

Tax Number: PP-25-F

Parent Parcel(s):

1 IDENTIFICATION

Name of Property: Address: 205 Snow's Lane City, County: Park City, Summit County, Utah Current Owner Name: Patrick M. & Gwen S. Reddish Current Owner Address: 205 Snow's Lane, Park City Utah 84060 Legal Description (include acreage):

2 STATUS/USE

□ other:

Property Category ☑ building(s), main □ building(s), attached □ building(s), detached □ building(s), public □ building(s), accessory □ structure(s)	Evaluation* □ Landmark Site ☑ Significant Site □ Not Historic	<u>Reconstruction</u> Date: Permit #: □ Full □ Partial	<u>Use</u> Original Use: Residential Current Use: Residential
	□ listed (date:)	listoric Places: ☑ ineligi	ble 🛛 eligible
3 DOCUMENTATION			
Photos: Dates	<u>Research Sou</u>	rces (check all sources	consulted, whether useful or not)
□ tax photo:	□ abstract of t	itle	city/county histories
☑ prints	□ tax card		personal interviews
□ historic: c.	🗆 original buil	ding permit	Utah Hist. Research Center
	🗆 sewer perm	it	USHS Preservation Files
Drawings and Plans	☑ Sanborn Ma	aps	USHS Architects File
measured floor plans	obituary ind	ex	LDS Family History Library
□ site sketch map	□ city director	ies/gazetteers	Park City Hist. Soc/Museum
□ Historic American Bldg. Surv	rey 🛛 census reco	ords	□ university library(ies):
□ original plans:		l encyclopedias	Ø other: ILS Form, 2006.

Bibliographical References (books, articles, interviews, etc.) Attach copies of all research notes and materials.

Alexander, Thomas G. and James B. Allen. <u>Mormons and Gentiles: A History of Salt Lake City</u>. Boulder: Pruett, 1984. Page 229.

Carter, Thomas and Peter Goss. <u>Utah's Historic Architecture, 1847-1940: a Guide</u>. Salt Lake City, Utah: University of Utah Graduate School of Architecture and Utah State Historical Society, 1991. Pages 37.

Lufkin, Beatrice and Dina Blaes. Historic Site Form. Utah State Historic Preservation Office, 2006.

□ newspapers

McAlester, Virginia and Lee. A Field Guide to American Houses. New York: Alfred A. Knopf, 1998. Pages 308-310.

4 ARCHITECTURAL DESCRIPTION & INTEGRITY

 Building Type and/or Style: Other (modified to L) / Vernacular style
 No. Stories: 1 ½

 Additions: □ none □ minor ☑ major (describe below)
 Alterations: □ none ☑ minor □ major (describe below)

 Number of associated outbuildings and/or structures: ☑ accessory building(s), # _1_; ☑ structure(s), # _1__.

General Condition of Exterior Materials:

Good (Well maintained with no serious problems apparent.)

Researcher/Organization: Preservation Solutions/Park City Municipal Corporation Date: 06-2009

 \Box Fair (Some problems are apparent. Describe the problems.):

Describe the problems are apparent and constitute an imminent threat. Describe the problems.):

□ Uninhabitable/Ruin

Materials (The physical elements that were combined or deposited during a particular period of time in a particular pattern or configuration. Describe the materials.):

Site: Rural setting with natural vegetation. House sits off of Snow's Lane with primary façade facing north.

Foundation: Concrete

Walls: Vertical siding - board and batten, wooden window and door trim.

Roof: Side gable roof form with dormers, full-width shed roof extension on front elevation - all sheathed in standing seam metal roof materials.

Windows/Doors: Various types including one-over-one double-hung sash, six-over-one double hung sash, fixed casement, "picture" windows of fixed casement, "French doors" with single lights, and doors with single lights.

Essential Historical Form: ☑ Retains □ Does Not Retain, due to:

Location: ☑ Original Location □ Moved (date _____) Original Location:

Design (The combination of physical elements that create the form, plan, space, structure, and style. Describe additions and/or alterations from the original design, including dates--known or estimated--when alterations were made): The central section of the house is 1-½ stories tall and side-gabled with gabled wall dormers, each with a double-hung window. A shed-roofed single-story addition on the front, possibly an enclosed front porch, stretches the full thirty-six foot length of the façade with large picture windows in horizontal openings. Knee brackets support the small gabled porch sheltering the front door. The unpainted wooden porch deck in front has three stairs and an unusual open metal pipe and wire grid railing.

A fifteen-foot-wide, one-and-a-half story ell extends back twenty-two and a half feet from the main section. It was most likely built at the same time as the side-gabled central section. It also has gabled wall dormers on both the east and west sides and a double-hung window in the second floor gable end. On the first floor it is surrounded by a single story addition that broadens in the rear (south elevation) to forty feet in width with a low-pitched gable roof and is glazed on the first floor gable end. Double glass doors lead onto a wooden deck that extends twelve feet south from the house and wraps around the house on the southeast side.

The corbelled brick wall chimney is the major feature on the east elevation. A single story shed-roofed addition, possibly at one time a glazed porch, extends back from the original section, with a single door and three double-hung windows. Double glass doors are located in the newest section toward the rear. The extent of changes has significantly diminished the building's historic integrity.

Setting (The physical environment--natural or manmade--of a historic site. Describe the setting and how it has changed over time.): The setting is semi-rural with agricultural fields and the large Armstrong barn to the north across the street. The house is at the end of the unpaved Snow's Lane and has a rural feeling in spite of the residential development nearby on Three Kings Drive.

There are two outbuildings on the property near the house. A wooden breezeway with a corrugated metal roof connects the house to the three-car gable-roofed garage on the east. The breezeway and the garage date from the late 1960s or early 1970s.¹ A curved concrete sidewalk leads around to the studio at the back (south). The corrugated metal round studio has a conical-shaped roof clad with metal standing seam roofing. It has windows on both levels and was built between 1994 and 2001.²

¹ From the time of the ownership by the Princes, according to the next owner, Raye Carleson Ringholz.

² Kirsten Whetstone, Park City senior planner, 12/1/06.

Date of Construction: c. 1904-05

With the exception of additional accessory structures, the setting does not appear to have been altered significantly.

Workmanship (The physical evidence of the crafts of a particular culture or people during a given period in history. Describe the distinctive elements.): Much of the physical material from the historic period has been replaced with new materials that are compatible with the types of materials used during the historic period. The new additions, particularly on the rear also reflect the materials typical of that period.

Feeling (Describe the property's historic character.): The physical elements of the site combine to give a vague sense of life in a mining town of the late nineteenth and early twentieth centuries. The site has been significantly modified, but the mass and scale of the main building and the care taken to attach the accessory structures in a way that sets them apart from the main building has enabled the site to retain much of its historic character.

Association (Describe the link between the important historic era or person and the property.): This property is associated primarily with the agricultural activities that occurred on the outskirts of Park City during the mining era. In addition, the site is also associated with Herbert A. Snow. Herbert Snow was a banker in Salt Lake City who, among his many achievements in area of ranching and business, narrowly lost the 1939 SLC mayoral race against the city's world-famous racecar driver, Ab Jenkins.³

5 SIGNIFICANCE

Architect: ☑ Not Known □ Known: (source:)

Builder: ☑ Not Known □ Known: (source:)

The site must represent an important part of the history or architecture of the community. A site need only be significant under one of the three areas listed below:

1. Historic Era:

□ Settlement & Mining Boom Era (1868-1893)

☑ Mature Mining Era (1894-1930)

□ Mining Decline & Emergence of Recreation Industry (1931-1962)

2. Persons (Describe how the site is associated with the lives of persons who were of historic importance to the community or those who were significant in the history of the state, region, or nation): The site is associated with Herbert Ashby Snow, a prominent banker in SLC and rancher who raised prized Guernsey cows.

3. Architecture (Describe how the site exemplifies noteworthy methods of construction, materials or craftsmanship used during the historic period or is the work of a master craftsman or notable architect):

6 PHOTOS

Digital color photographs are on file with the Planning Department, Park City Municipal Corp.

Photo No. 1: North (primary façade) elevation, 2009.

Photo No. 2: North (primary façade) elevation, 2006.

Photo No. 3: Northeast oblique (obstructed), 2006.

Photo No. 4: East elevation detail, 2006.

Photo No. 5: South elevation, 2006.


Photo No. 6: Southeast oblique, 2006.


Photo No. 7: West elevation detail, 2006.

Photo No. 8: West elevation, 2006.


Photo No. 9: Northwest oblique (obstructed), 2006.

³ Alexander, Thomas G. and James B. Allen. <u>Mormons and Gentiles: A History of Salt Lake City</u>. Boulder: Pruett Publishing Company, 1984. Page 229.





















HISTORIC SITE FORM

UTAH OFFICE OF PRESERVATION

1 IDENTIFICATION

Name of Property:Address: 205 W. Snows LaneTwnshp: Range: Section:City, County:Park City, Summit CountyCurrent Owner Name:Reddish, Patrick M. & Gwen S.USGS Map Name & Date:Park
City West, UT, 1955, Rev. 1975

Current Owner Address: 205 W. Snows Lane, Park City, UT 84060

50 Tax Number: PP-25-F

Legal Description (include acreage): Beg S 26.15 ft & W 2724.1 ft from NE Cor Sec 8 T2SR4E SLBM said pt on fence line; th S 1*24'14" W along said fence line 151.84 ft; th N 88*25' W 132.89 ft; th N 0*16' W 150 ft; th S 88*25' E 84.595 ft; th N 89*30' E 52.69 ft to beg together with & subject to r/w 3 rods wide c/l beg S 2590.30 ft & W 2861.39 ft from NE cor Sec 8 T2SR4E SLBM & run E to center of county rd Snow Lane. Cont. 0.46 acres.

2 STATUS/USE

Property Category	<u>Evaluation</u>	<u>Use</u>
<u>x</u> building(s)	eligible/contribution	ng Original Use: Single Dwelling
structure	<u>x</u> ineligible/non-con	tributing
site	out-of-period	Current Use: Single Dwelling
object		

3 DOCUMENTATION

<u>Photos: Dates</u>	<u>Research Sources</u> (check all sources	consulted, whether useful or not)
<u>x</u> slides: 2006	<u>x</u> abstract of title	<u>x</u> city/county histories
<u>x</u> prints: 2006	<u>x</u> tax card & photo	<u>x</u> personal interviews
<u>x</u> historic: various	<u>x</u> building permit	<u>x</u> USHS Library
	sewer permit	<u>x</u> USHS Preservation Files
Drawings and Plans	<u>x</u> Sanborn Maps	USHS Architects File
measured floor plans	obituary index	<u>x</u> LDS Family History Library
<u>x</u> site sketch map	city directories/gazetteers	<u>x</u> local library: Park City Historical
Historic American Bldg. Survey	<u>x</u> census records	Society and Museum
original plans available at:	_ biographical encyclopedias	<u>x</u> university library(ies): Marriott
other:	newspapers	Library, University of Utah

<u>Bibliographical References</u> (books, articles, interviews, etc.) Attach copies of all research notes, title searches, obituaries, and so forth.

Armstrong, Mel. Telephone interviews with author, November 15 & 28, 2006.

Carter, Thomas and Goss, Peter. Utah's Historic Architecture, 1847-1940: a Guide. Salt Lake City, Utah: University of Utah Graduate School of Architecture and Utah State Historical Society, 1991.

Hampshire, David, Martha Sonntag Bradley and Allen Roberts. *A History of Summit County*. Utah Centennial History Series. Utah State Historical Society and the Summit County Commission. Salt Lake City: Utah State Historical Society, 1998.

Hanley, Gerry. Telephone interview with author, November 28, 2006.

McAlester, Virginia and Lee. A Field Guide to American Houses. New York: Alfred A. Knopf, 1998.

Reddish, Gwen. Property owner. Telephone interview with author, May 15, 2006.

Ringholz, Raye Carleson. Diggings and Doings in Park City. Park City, UT: R.C. Ringholz, 1990.

Ringholz, Raye Carleson. Telephone interview with author, December 8, 2006.

Whetstone, Kirsten. Telephone interview with author, December 1, 2006.

Researcher/Organization: Beatrice Lufkin-Dina Blaes / Park City Municipal Corporation Date: 2006

(10-91)

4 ARCHITECTURAL DESCRIPTION

205 West Snows Lane, Park City, UT p.2

Building Style/Type:	Classical: Other - Vernacular / Other Reside	ential Type	_ No. Stories:	1 1/2
Foundation Material:	concrete, coursed rubble	Wall Material(s):	painted wooden s	hingle siding
Additions:nonemi	nor <u>x</u> major (describe below) Alteration	s: <u>none x</u> minor	_ major (describe	e below)
Number of associated out	tbuildings <u>2</u> and/or structures <u>0</u> .			

Briefly describe the principal building, additions or alterations and their dates, and associated outbuildings and structures. Use continuation sheets as necessary.

The house faces Snow's Lane to the north with its façade shaded by several large pine trees in the front yard. The central section of the house is 1 ½ stories tall and side-gabled with gabled wall dormers, each with a double-hung window. A shed-roofed single-story addition on the front, possibly an enclosed front porch, stretches the full thirty-six foot length of the façade with large picture windows in horizontal openings. Decorative shutters surround the two first-floor windows and the entry door. Knee brackets support the small gabled porch sheltering the front door. The unpainted wooden porch deck in front has three stairs and an unusual open metal pipe and wire grid railing.

A fifteen-foot-wide one-and-a-half story ell extends back twenty-two and a half feet from the main section. It was most likely built at the same time as the side-gabled central section. It also has gabled wall dormers on both the east and west sides and a double-hung window in the second floor gable end. On the first floor it is surrounded by a single story addition that broadens in the rear (south elevation) to forty feet in width with a low-pitched gable roof and is glazed on the first floor gable end. Double glass doors lead onto a wooden deck that extends twelve feet south from the house and wraps around the house on the southeast side.

The corbelled brick wall chimney is the major feature on the east elevation. A single story shed-roofed addition, possibly at one time a glazed porch, extends back from the original section, with a single door and three double-hung windows. Double glass doors are located in the newest section toward the rear.

Two small shed-roofed additions are found on the west side, one on the second floor where the ridge lines intersect and the other a single-story small room with a door on the north on the first floor. Both have aluminum slider windows. Other windows on the house are double-hung, one-over-one or six-over-one replacement windows.

There are two outbuildings on the property near the house. An unpainted wooden breezeway with a corrugated metal roof connects the house to the three-car gable-roofed garage on the east. The garage is clad in painted vertical wooden siding and has three single-car overhead doors on the façade. The breezeway and the garage date from the late 1960s or early 1970s.¹ A curved concrete sidewalk leads around to the studio at the back (south). The corrugated metal round studio has a conical-shaped roof clad with metal standing seam roofing. It has windows on both levels and was built between 1994 and 2001.²

The setting is semi-rural with agricultural fields and the large Armstrong barn to the north across the street. The house is at the end of the unpaved Snow's Lane and has a rural feeling in spite of the residential development nearby on Three Kings Drive. The house is ineligible/noncontributing because of the first floor additions to the original structure, particularly on the façade.

5 HISTORY

205 W. Snow's Lane, Park City, UT p. 3

¹ From the time of the ownership by the Princes, according to the next owner, Raye Carleson Ringholz.

² Kirsten Whetstone, Park City senior planner, 12/1/06.

(see instructions for detail	ils)		
<u>C</u> Agriculture	Economics	Industry	Politics/
Architecture	Education	Invention	Government
_Archeology	Engineering	_Landscape	Religion
Art	Entertainment/	Architecture	Science
Commerce	Recreation	Law	<u>C</u> Social History
<u>Communications</u>	Ethnic Heritage	Literature	<u> </u>
<u>Community</u> Planning	<u>C</u> Exploration/	<u> </u>	Other
& Development	Settlement	Military	
_Conservation	Health/Medicine	Performing Arts	

Historic Themes: Mark themes related to this property with "S" or "C" (S = significant, C = contributing). (see instructions for details)

Write a chronological history of the property, focusing primarily on the original or principal owners & significant events. Explain and justify any significant themes marked above. Use continuation sheets as necessary.

The spring running through the property is named after Elizabeth Sullivan, Sullivan's Spring.⁴ Elizabeth Roseann Denton Sullivan was born in Ogden, Weber County, in 1857 to George and Margaret Jane Pears Denton. She and Patrick John Sullivan married and in 1880 were living in Stockton, Tooele County, while Patrick Sullivan worked in the smelter. Popular history states that she and her husband homesteaded the property. The mining industry drew the Sullivans to Park City where they were living in 1884 as their second son, John Denton Sullivan, was born. Patrick and Elizabeth Sullivan moved here from their smaller house to the south.⁵ Patrick died in 1898 in Park City and Elizabeth was left to raise their four sons alone.

Snow's Lane was named after Herbert Snow, a Salt Lake banker who purchased the property in 1934. He ran the Snow Summit Ranch and raised Guernsey cows in a dairy operation, as well as pursuing a career in banking and living in Salt Lake City. This house was associated with the ranch. Herbert Ashby Snow was born in St. George in 1889 and married his second wife, Eleanor Taylor, in 1944. Following his death in 1957, his widow, Eleanor Taylor Snow, deeded the property to the Snow Summit Ranch Corporation in 1964.

Frederick S. Prince, Jr. and his wife, Anne Armstrong, received title to the property from the Snow Summit Ranch in 1970 and renovated the house to live in with their family. Anne Armstrong's two brothers, Mel and Herbert, now live nearby; Mel in the c. 1926 Armstrong Barn and Herbert in the c. 1907 Judge Mine Superintendent's House that was moved to Snows Lane. As children the Armstrongs had spent weekends on the property with their grandparents, the Herbert Snows. A family photograph shows Anne Armstrong as a child planting the pine tree in front of the house.⁶

The Princes sold in 1975 to Joseph F. Ringholz and his wife, Raye Carleson, the Park City historian. The 205 Snows Lane address was used in the imprint on her Park City history, *Diggings and Doings in Park City*, in 1983. Henry J. (Hank) Louis purchased the property in 1994. He was an architect and built the round studio before he sold to Richard Tavener in 2001. The current owners, Patrick M. and Gwen S. Reddish, acquired the property in 2004.

³ Date is from Gerry Hanley, grandson of the Sullivans. The Summit County Assessor's Office has 1922 as the construction date.

⁴ Telephone conversation with Mel Armstrong.

⁵ According to Gerry Hanley his grandparents the Sullivans used to live in the small frame hall-parlor at what is now 1895 Three Kings Drive, which has since been relocated on the lot and has a modern addition under construction in 2006.

⁶ Conversation with Mel Armstrong, 11/19/06.

5
0
ш
_
II.
C
Ř
ш
S
111
Ш
F

CITY:Park City, UtahLEGAL DESCRIPTION AND ACREAGE:0.46 acresBeg S 26.15 ft & W 2724.1 ft from NE Cor Sec 8 T2SR4E SLBM said pt on fenceBeg S 26.15 ft & W 2724.1 ft from NE Cor Sec 8 T2SR4E SLBM said pt on fenceBeg S 26.15 ft & W 2724.1 ft from NE Cor Sec 8 T2SR4E SLBM said pt on fenceDWNERDWNER:205 Snow's Lane, Park City, Utah 84060Beg S 26.15 ft & N 89*25' E 84.595 ft; th N 89*30' E 52.69 ft to beg together with0%NER:205 Snow's Lane, Park City, Utah 84060BISTORICHISTORICMISTORICDATE BUILT:C. 1904-05	ADDRESS:	205 Snow's Lane	TAX NUMBER:	PP-25-F
Patrick & Gwen Reddish 205 Snow's Lane, Park City, Utah 84060 	CITY:	Park City, Utah	LEGAL DESCRIPTI Bea S 26 15 ft & W 2724	DN AND ACREAGE: 0.46 acres 1 ft from NF Cor Sec 8 T3SR4F SI BM said at on fence
	CURRENT OWNER:	Patrick & Gwen Reddish 205 Snow's Lane, Park City, Utah 84060	line; th S 1*24'14" W alor line; th S 1*24'14" W alor 0*16' W 150 ft; th S 88*2 & subject to r/w 3 rods v 8 T2SR4E SLBM & run I	ig said fence line 151.84 ft; th N 88*25' W 132.89 ft; th N 5' E 84.595 ft; th N 89*30' E 52.69 ft to beg together with ride c/1 beg S 2590.30 ft & W 2861.39 ft from NE cor Sec 3 to center of county rd Snow Lane.
	HISTORIC NAME:		DATE BUILT:	с. 1904-05

Book Page	Date of Record	GRANTOR (seller)	GRANTEE (buyer)	Type of Dollar Transaction Amount	COMMENTS
	3/29/04	Richard Tavener	Patrick & Gwen Reddish	WD	
	7/02/01	Henry J. Louis	Richard Tavener	WD	
	2/28/94	Joseph F. Ringholz	Henry J. Louis	WD	Current legal description
	2/25/94	Henry J. Louis	Bank One Mortgage Corp.	TRD	\$351,600
	1/16/81	Frederick S. Prince Jr., & Anne Armstrong	Joseph & Raye Ringholz	QCD	Corrected QCD
	3/31/75	Frederick S. Prince Jr., & Anne Armstrong	Joseph & Raye Ringholz	WD	Legal slightly diff M26/571+1974 TRDeed
	6/26/70	Snow Summit Ranch Corp.	Frederick S. Prince Jr., & Anne Armstrong	WD	M26/511 larger piece includes current prop.
11 118	5/15/64	Eleanor T. Snow, widow	Snow Summit Ranch Corp.	MD	232,231, 230 contains house.

Date: June 2006

Researcher: B. Lufkin

Page 1 of 2

continued
FORM,
SEARCH
TITLE \$

ADDRESS:		TAX NUMBER:	

Book Page	Date of Record	GRANTOR (seller)	GRANTEE (buyer)	Type of Transaction	Dollar Amount	COMMENTS