### HISTORIC SITE FORM - HISTORIC SITES INVENTORY

#### PARK CITY MUNICIPAL CORPORATION (10-08) 1 IDENTIFICATION Name of Property: Cement Storage Building Address: 199 Heber Avenue AKA: 201 Heber & Pacific Ave. City, County: Park City, Summit County, Utah Tax Number: PC-428-A Current Owner Name: Parent Parcel(s): Current Owner Address: Legal Description (include acreage): 2 STATUS/USE Evaluation\* Property Category Reconstruction Use ☑ building(s), main ☐ Landmark Site Date: Original Use: Industrial Storage □ building(s), attached ☑ Significant Site Permit #: Current Use: Commercial □ building(s), detached ☐ Not Historic ☐ Full ☐ Partial □ building(s), public □ building(s), accessory □ structure(s) \*National Register of Historic Places: ☑ ineligible □ eliaible ☑ listed (date: 03/07/1979 - Park City Main Street Historic District) The site no longer meets the criteria for listing in the National Register. 3 DOCUMENTATION Photos: Dates Research Sources (check all sources consulted, whether useful or not) ☐ tax photo: □ abstract of title ☑ city/county histories ☑ prints: ✓ tax card □ personal interviews ☐ historic: c. ☐ original building permit ☐ Utah Hist. Research Center ☐ USHS Preservation Files ☐ sewer permit ☑ Sanborn Maps ☐ USHS Architects File **Drawings and Plans** ☐ measured floor plans □ obituary index ☐ LDS Family History Library ☐ site sketch map ☐ city directories/gazetteers ☐ Park City Hist. Soc/Museum ☐ Historic American Bldg. Survey ☐ university library(ies): □ census records ☐ original plans: ☐ biographical encyclopedias □ other: □ other: □ newspapers Bibliographical References (books, articles, interviews, etc.) Attach copies of all research notes and materials. Blaes, Dina & Beatrice Lufkin. "Final Report." Park City Historic Building Inventory. Salt Lake City: 2007. Carter, Thomas and Goss, Peter. Utah's Historic Architecture, 1847-1940: a Guide. Salt Lake City, Utah: University of Utah Graduate School of Architecture and Utah State Historical Society, 1991. Longstreth, Richard. The Buildings of Main Street; A Guide to Commercial Architecture. Updated edition. Walnut Creek, CA: Alta Mira Press, a division of Rowman & Littlefield Publishers, Inc., 2000. Lufkin, Beatrice & Dina Blaes. "Historic Site Form." Intensive Level Survey. Park City Municipal Corporation. 2006. Notarianni, Philip F., "Park City Main Street Historic District." National Register of Historic Places Inventory, Nomination Form. Roberts, Allen. "Final Report." Park City Reconnaissance Level Survey. Salt Lake City: 1995.

#### **4 ARCHITECTURAL DESCRIPTION & INTEGRITY**

Building Type and/or Style: 20th Century Commercial	No. Stories: 1						
Additions: ☐ none ☐ minor ☑ major (describe below) Alteration	s: □ none ☑ minor □ major (describe below)						
Number of associated outbuildings and/or structures: □ accessory building(s), #; □ structure(s), #							
Researcher/Organization: Preservation Solutions/Park City Mu	nicipal Corporation Date: 12-2008						

General Condition of Exterior Materials:							
☑ Good (Well maintained with no serious problems apparent.)							
☐ Fair (Some problems are apparent. Describe the problems.):							
☐ Poor (Major problems are apparent and constitute an imminent threat. Describe the problems.):							
□ Uninhabitable/Ruin							
Materials (The physical elements that were combined or deposited during a particular period of time in a particular pattern or configuration.  Describe the materials.):  Foundation: Concrete.							
Walls: Wooden "waterfall" siding.							
Roof: Moderately pitched gable roof form. Sheathing is not visible under tarp.							
Windows/Doors: Center panel door flanked by vertically oriented fixed pane windows.							
Essential Historical Form: ☑ Retains ☐ Does Not Retain, due to:							
Location: ☐ Original Location ☐ Moved (date2006-07) Original Location: Within current site.							
Design (The combination of physical elements that create the form, plan, space, structure, and style. Describe additions and/or alterations from the original design, including datesknown or estimatedwhen alterations were made): The site has been significantly altered. The structure was moved and has been attached to a multi-story building to the rear. The original shed additions were removed and the building was relocated across the street until its current site could be prepared. The changes, primarily the introduction of the window openings and incorporation into the large new structure, are significant and diminish the site's original character.							
Setting (The physical environmentnatural or manmadeof a historic site. Describe the setting and how it has changed over time.): The setting has been altered. This was originally one of several lumberyard outbuildings that have now been replaced by a large residential/hotel development.							
Workmanship (The physical evidence of the crafts of a particular culture or people during a given period in history. Describe the distinctive elements.): The physical evidence of the mining era remains and the distinctive elementsfalse front, moderately pitch gable roof, wood siding, sign panel just below the corniceare intact.							
Feeling (Describe the property's historic character.): Because of the surroundings, the historic character has been compromised.							
Association (Describe the link between the important historic era or person and the property.): Evidence suggests this outbuilding was constructed between 1907 and 1929 when the mining activities in Park City were at their height. This structure is seen on the 1929 Sanborn Insurance map as part of a lumberyard operated by the Morrison-Merrill Lumber Company.							
This site was nominated to the National Register of Historic Places in 1979 as part of the <i>Park City Main Street Historic District</i> (as a "contributory" outbuilding). It was built within the historic period, defined as 1869 to the 1950s in the district nomination. However, the building has subsequently had major alterations and would no longer be considered eligible for the National Register. As a result, it does not meet the criteria set forth in LMC Chapter 15-11 for designation as a Landmark Site. It, however, retains important local historic significance and meets the criteria set forth in LMC Chapter 15-11 for designation as a Significant Site.							
5 SIGNIFICANCE							
Architect: ☑ Not Known ☐ Known: (source:) Date of Construction: c. 1910							

Builder: ☑ Not Known ☐ Known: (source: )

The site must represent an important part of the history or architecture of the community. A site need only be significant under one of the three areas listed below:

		••			_	
1	- 1	His	t∧r	.IO	-1	ıa.
	. 1	III	w	10	_	a.

☐ Settlement & Mining Boom Era (1868-1893)

☑ Mature Mining Era (1894-1930)

☐ Mining Decline & Emergence of Recreation Industry (1931-1962)

Park City was the center of one of the top three metal mining districts in the state during Utah's mining boom period of the late nineteenth and early twentieth centuries, and it is one of only two major metal mining communities that have survived to the present. Park City's commercial buildings represent the best remaining metal mining town business district in the state. The buildings along Main Street, in particular, provide important documentation of the commercial character of mining towns of that period, including the range of building materials, building types, and architectural styles. They contribute to our understanding of a significant aspect of Park City's economic growth and architectural development as a mining business district<sup>1</sup>.

- 2. Persons (Describe how the site is associated with the lives of persons who were of historic importance to the community or those who were significant in the history of the state, region, or nation):
- 3. Architecture (Describe how the site exemplifies noteworthy methods of construction, materials or craftsmanship used during the historic period or is the work of a master craftsman or notable architect):

#### 6 PHOTOS

Digital color photographs are on file with the Planning Department, Park City Municipal Corp.

**Photo No. 1:** Southeast oblique. Camera facing northwest, 2007.

Photo No. 2: Southwest elevation. Camera facing northeast, 2007.

Photo No. 3: Northwest oblique. Camera facing southeast. 2006.

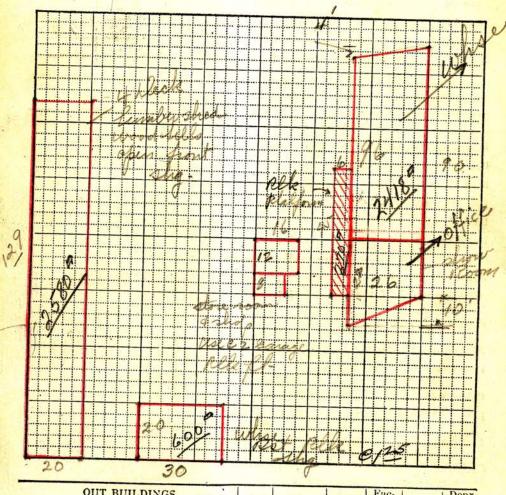
Photo No. 4: South elevation. Camera facing north, 1995.

Photo No. 5: South elevation. Camera facing north, tax photo.

Additional photographs taken as part of the Intensive Level Survey conducted in 2006 are on file with the Park City Planning Department and the Utah State Historic Preservation Office.

<sup>&</sup>lt;sup>1</sup> From "Park City Main Street Historic District" written by Philip Notarianni, 1979 and "Residences of Mining Boom Era, Park City - Thematic Nomination" written by Roger Roper, 1984.

-	RE-AI	PRAIS	AT. C	ARD	,4 - ¢	
PC 4	28		0	NEW	APPRAISAL	RASE
Owner's N	ame Tri Sta	ate Lum	her C		ALTEMIONE	DAGE
Owner's Ac		Park	Cit			-
Location	pt.6.7-8 &	all 10-	-11-1	2-13.	Blk. 50	-
Kind of Bu	ilding Lumber (	Jard. Stre	et Nog.	so 0.	80 4.	
Schedule	Class B	ase Factor	Q.1		OO A,	
Stories			1	Act	nal I	
Stories	Dimensions	Cu. Ft.	Sq. F	Fac	tor Totals	_
	x	Hice	120	8	5 193	5
	- X	parense	1760	3 1	5 // 57	5.
	xx		1.1.9.	\$	1/68	1
-	ms	Can 3111	Con	\$		=
		Condition	1	<u>a</u>		-
	Description of Building	e l	Add	Deduct		
	Stone Conc	None				
Ext. Walls	rest a					
Roof—Type.	//	SAX .				
	mall Med					
	Med	Lg		ļ		14/4
Porches—I	Rear 270	@ 30	101			
	Parent Committee of the		P			
	s Fin. [		X		callforag	re
		Common of the Co	/ \		Carry 0	MIN T
Plumbing-	Class	Toilet			3.00	
Heat-Stove.	H. A. Steam					
Finish— (	Hd. Wd. Floors-	Md. Wd			- 1-6	
· ·	Fir	} Fir	······································			
Cabinets	Mantels			<b></b>		
FI FI	allsoors			\		
Lighting—La	mp Drops	Fix.		1		
20 × 30	warehou.	9/2	750			
V	······································					
/ <del></del>	<del></del>	<del></del>				
m			921		1011	
	itions and Deductions.	1	12/		4841	
Net Addition	or Deductions		••••••••••		821	
1095	(Est.	EPRODUCTION	N VALUE		5672	
Age. Yrs.	by Tenant D	epreciation	37		7	36
		eproduction V		Dep\$	3573	
Remodeled	Est. Cost	Remodeli	ng Inc	%		
Participant of the Control of the Co	-с			\$	10-	
	Valls		oom lo		185	
	Sizex Ago					
	Cost		The same of the sa			
Remarks 19	112/11/2			11-	3758	
Ma mal	77	-				
EMIL MILON	grney,	Total Buil	ding Value	e\$		
Ontain at D				7-4		
	d			0	1949	-
Caru No	Year	Ву		VIV	*	

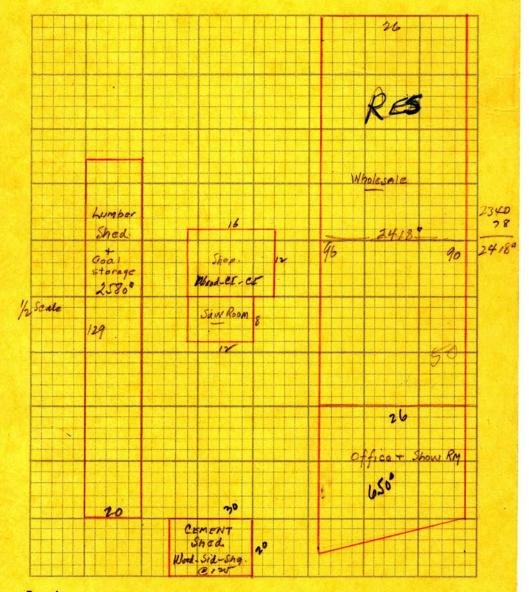


OUT BUILDINGS	Age	Size	Area	Fac- tor	Cost	Depr. Value
toreroon + Shop 290-2	1933	15 x 123	270	100	272	185
	<u> </u>	X			1	
		N N				
		x				
The second secon						
	-	×			-	
		X			-	
Marie Barrier Barrier		X		-	-	<del></del> )
		x				-
		x				
		x				
		x				
A AND THE RESERVE	n-U	X	16			
		x				*:
		x				

Pc 458 .

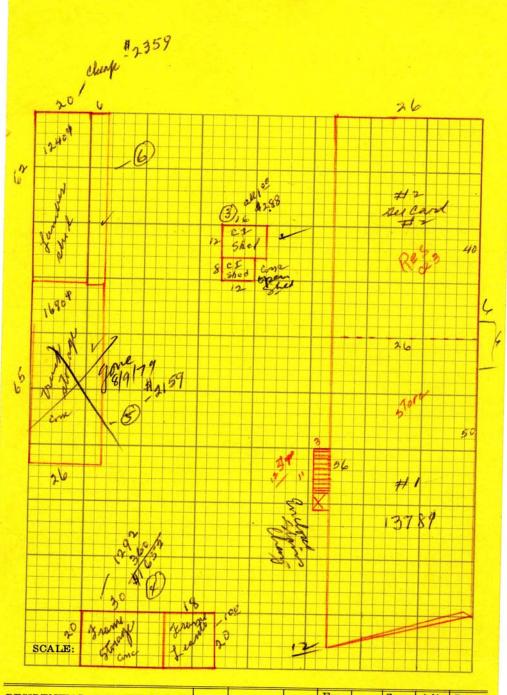
Kind of Bldg um ber Vard. St. No. Rms. Type 1 2 3 4. Cost \$\_ Class Cu. Ft. Sq. Ft. Factor Totals Stories Dimensions 935 x 2580 650 175 Att. Gar. Flr. Walls Roof Description of Building Additions Foundation- Stone\_\_\_ \_\_\_\_ Conc. \_\_\_\_ Ext. Walls Diding Insulation— Floors \_\_\_\_\_Walls \_\_\_\_Clgs. \_\_ Roof Type Gab Mtl. SAG Dormers- Small \_\_\_\_ Med. \_\_\_ Large Bays- Small \_\_\_\_ Med. \_\_\_ Large \_ Porches - Front\_ Rear @ Basement Entr. @ Cellar-Bsmt. - 1/4 1/3 1/2 2/3 3/4 Full \_\_\_\_ Floor\_ Bsmt. Apt. \_\_\_\_\_ Rooms Fin. \_\_\_\_ Unfin. \_ Attic Rooms Fin. \_\_\_\_ Unfin.\_\_ Class\_\_\_\_\_Tub\_\_\_\_Trays Basin Sink Toilet Plumbing Urls.\_\_\_\_ Shr. Dishwasher \_\_\_\_ Garbage Disp. WARE HOUSE Heat- Stove H.A. Steam \_Stkr.\_\_ 300 Oil \_\_\_ Gas \_\_\_ Coal \_\_ Pipeless \_\_\_ Radiant BUMB 650 MANTLE 390 Air Cond. \_\_\_ Finish— Fir\_\_\_\_Hd. Wd.\_\_\_\_ HEAT 2015 Floor- Fir Hd. Wd. Other Cabinets - Mantels - Blt. In \_ Tile— Walls \_\_\_\_\_ Floors Electrical— Outlets \_\_\_\_\_ Fixt.\_\_\_ Storm Sash- Wood \_\_\_ Metal \_\_ Doors \_\_ Sash Metal Awnings Lumber Shed. (Frame Type) 2580" 3497 @ 80 Shed. (12x16)+(8x12) Total Additions @ 125 Year Built 1925 Avg. 33 7860 Reproduction Value Depr. Col. 1 2 3 4 5 6 424× (Owher - Tenant -Repr. Val. Minus Depr. Inf. by Neighbor - Record - Est. Obsol. or Rem. Remodel Year Est. Cost Bldg. Value Garage— Class \_\_\_\_ Depr. 2% 3% \_\_Walls \_\_\_\_\_ Roof \_\_\_\_ Doors\_ Size- x \_\_\_\_\_ Cost \_\_\_\_\_ Total Building Value Appraised 5-28- 1958 By 1302

What 1



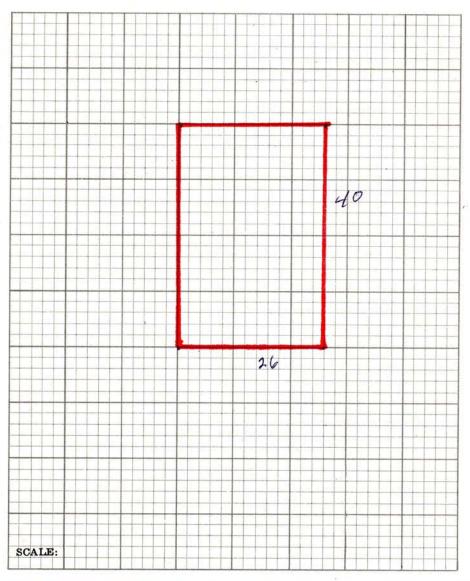
Remarks:

				Serial N	umber		Car	d Number
Owners Na	ame_a	- P	Sm	inth			146	100
Location _	Block	50	lats	10-11-12	13 Pt L	to 6-7-8		
Kind of B	ldg.hym	bery	drd-	Resst. 1	No			
Class len								
Stories	Dimensi			Sq. Ft.		Totals		Totals
1 5	store	x		378		8 4792		
# 6	x					2359	3	
	x	-				725 1	+	
Att. Gar.			Flr	Walls	Cl.			
			n of Bu			Additions		Additions
Foundation	Stone		Cott	RIK	Cilla			
Ext. Walls								
Roof Type	Gab	10	M	1 Sha			+	
Dormers—S								
Bays-Sma						Mine Transfer of the Control of the		
Porches—F	ront	Lizeu			0 -			
Rear	Williams.				<u> </u>			
Porch								
Planters						-		
Ext. Base. 1					( T ) ( )			
Cellar-Bsmt	1/4 1/9	78 P	% Ful	1 FI	oor Long	1042		
Bsmt. Gar.								
Basement-A	pt	_ Rms	s	Fin. Rm	s.			100
Attic Rooms								d 7
						See Res		1/10
	Basin _	1	Sink_	Toi	let _	Card		ans
Plumbing	Wtr. Sf	tr	Shr.	St	O.T	- Card		KT,
	Dishwas	her		Garbage D	Disp		-	601
Heat—Stove	H.A.	FA	HV	StRI	Elec.	nê .	d	3
						2015		
Air Cond								
Finish—Fir.							$\perp$	
Floor-Fir.		Hd. W	/d	Other			++	
Cabinets		_ Man	itels				++	<u> </u>
File—Walls							+	
Storm Sash						_	++	
Awnings —	Metal _		F	liberglass _			+	
4						1652	++	
5		-				2159	+	
			_		_	21-7	+++	
Total Addition	-					7156		
Year Built.	- 1	Avg.	11927	Replacem	ent Cost	14307		
959 Bo	rse	Age	2.	Obsolesce	nce			
nf. by So	wner - Ter eighbor - 1	ant		Adj. Bld.	Value			
(Ne	eighbor - l	Kecord	- Est.	Conv. Fac	tor	x.47		
		Replac	ement (	Cost—1940	Base			
0		Depre	ciation (	Column 1 2	3456			
	1	1940 B	ase Cost	, Less Depi	eciation	7		
otal Value f	from rever	rse side	е					
			T	otal Buildi	ng Value	\$		
ppraised ①	11-1					3 NOV 2	3 191	68




							100		
RESIDENTIAL O	UT BUILDINGS	Age	Size	Area	Fac- tor	Cost	Conv. Fac.		Depr. Value
	Averageeven	meer	-				477		
Yearn 1925	Average Year	COLO	A SEPTIME	ance	empte	istica	1.41	-	1177
Name 105-0	PD	= 7	3 × × ×	35	Ye	ar=	.47	32	53
in Don Potatounape. S	Poranda sentana	=	X0/2 X		Va	0 11	.47	********	60.7
Agena	equipment of the	natów	htton	-	10	OL	.47	********	- Passess
	The montage of	ASSESSED IN	CALUIT	*********	****	-	*********	2187080000	61
			x				.47	41	
			x				.47		
Garage — Class	Depr. 2%	3%							
CarsFlo	orWall	ls	Roof		Do	ors_			
Size x _	Age		Cost		;	x 47%			
1940	Base Cost	x	_% Depr						
				Tot	al				
REMARKS Ba	se added !	95	9						
									_
TC-74 REV. 61									_
STATE OF UTAH -	STATE TAX COMM	ISSION							

	5 ee				
Kind of	Bldg. Re 5	St.	No		
Class_3		_ Type 1 2 3 4	. Cost \$		v
Stories	Dimensions	Sq. Ft.		Totals	
1	x 16 x40	1040			Tota
	x x	1040		\$ 4092	\$
	x x				-
Att. Gar	-C.PxF	lr. Walls	Cl		
	Description o		01	Additions	Addition
Foundatio	n—Stone		v	radicions	Addition
	5/d/N9		Sills		
Roof Type	Gable	Se 540	,		
Dormers.	Small Med.	_ Mtl			102/
	all Med				(NY) a
		1		1	Too
	Front				A Vo
					40
Plantons			_@	/	
Fut Door	E-4	1	@	- /	
	Entry			alra	
	1 14 1/3 1/2 1/3 1/4	A TOTAL CONTRACTOR OF THE PARTY	oor Com	959	
		1		1/80	FA
	npt Rms			/	
Attic Room	s FinT		1	1	
Plumbing	Basin Sir Wtr. Sftr Dishwasher	Shr. St Garbage D	O.T.	650	
	H.A FA			see#1	
	as Coal P		diant	ana_	
	- Full				
Finish—Fir.	Hd. Wd	Pane	1		
Floor-Fir.	Hd. Wd	Other			
	Mantels.	/		1	
	Wainscot	/		1	
	-Wood DS	∠; Metal D.=	_ s		
Awnings —	Metal	_ Fiberglass _			
	/			1	
			- 10		
Total Addition				1789	
Year Built 1	925 Avg. 119	3/ Replaceme	nt Cost	5881	
1959 Ba	Se Age 2.	Obsolescen	ice		
nf. by Sov	ner - Tenant	Adj. Bld.	Value		
(Ne	ighbor - Record - Es	t. Conv. Fact	or	x.47	
	Replacemen	t Cost—1940	Base		
		n Column(1) 2			
		ost, Less Depre			
otal Value f	rom reverse side				
		Total Buildin	g Value	\$	



RESIDENTIAL OUT BUILDINGS	Age	Size	Area	Fac- tor	Cost	Conv. Fac.		Depr. Value
Average Year	of Con	et watio	Con			.47		
		% X				.47	29	40
		% X				.47		16
Average Year of Con				1		.47	29	56
		х	-		•	.47	*******	
		x				.47		
Cars Floor Wall Size x Age 1940 Base Cost :	x	Cost _% Depr.			x 47 %	,		
REMARKS Nowell Credit								
Busy adder	119	59					- A	
							,	
TC-74 REV. 61								



### **United States Department of the Interior** National Park Service

# National Register of Historic Places Continuation Sheet

Section number Page								
SUPPLEMENTARY LISTING RECORD								
NRIS Reference Number: 79002511	Date Listed: 3/	7/79						
Main Street Historic District Property Name	Summit <b>County</b>	Utah <b>State</b>						
Multiple Name								
This property is listed in the Nation Places in accordance with the attaches subject to the following exceptions, notwithstanding the National Park Serin the nomination documentation.  Sett Boland Signature of the Keeper	ed nomination documers or amount of the comments of the commen	mentation endments, n included						
number of the keeper		## ## ## ## ## ## ## ## ##						
Amended Items in Nomination:								
The nomination prepared in 1979 class Post Office as a contributing building								

provided by the USPS in the Multiple Property Submission for US

district nomination is therefore officially amended to reclassify

Post Offices in Utah makes it clear that the original 1921 building has lost integrity through the 1964 remodeling.

the Post Office as non-contributing.

Form No. 10-300 REV. (9/77)

# 10-300 REV. (9/77) UNITED STATES DEPARTMENT OF THE INTERIOR

### NATIONAL REGISTER OF HISTORIC PLACES INVENTORY -- NOMINATION FORM

PHO 66 823/

RECEIVED FEB 2 6 1979

DATEENTERED

MAR 9

1979

SFF II	NSTRUCTIONS IN <i>HOW T</i>	O COMPI FTF NATION	IAL REGISTER FORMS	
OLL II	TYPE ALL ENTRIES (			
NAME	$\langle \gamma \rangle$			
HISTORIC	PARK CITY MAIN STR	EET HISTORIC DISTR	ICT	
AND/OR COMMON				
LOCATION				<u> </u>
STREET & NUMBER	Park City Main Str	eet	NOT FOR BURLICATION	
CITY, TOWN			NOT FOR PUBLICATION CONGRESSIONAL DISTR	ICT
	Park City	VICINITY OF	01	
STATE	Utah	CODE 049	county Summit	CODE 043
CLASSIFIC	<del></del>	<u> </u>		
CATEGORY	OWNERSHIP	STATUS	PRESI	ENT USE
X_DISTRICT	PUBLIC	$\frac{X}{2}$ OCCUPIED	AGRICULTURE	MUSEUM
BUILDING(S)	PRIVATE	UNOCCUPIED	<u>X</u> COMMERCIAL	PARK
STRUCTURESITE	X_BOTH PUBLIC ACQUISITION	WORK IN PROGRESS	EDUCATIONAL	PRIVATE RESIDEN
OBJECT	IN PROCESS	ACCESSIBLE  _YES: RESTRICTED	_XENTERTAINMENT _XGOVERNMENT	RELIGIOUSSCIENTIFIC
	BEING CONSIDERED	XYES: UNRESTRICTED	INDUSTRIAL	TRANSPORTATION
		NO	MILITARY	OTHER:
OWNER OF	PROPERTY			
NAME	Miltiple Omenghin			
STREET & NUMBER	Multiple Ownership	)	\ . \  \ \ .	
STREET & NOW BEN				
CITY, TOWN		VICINITY OF	STATE	
LOCATION	OF LEGAL DESCR	RIPTION		
COURTHOUSE, REGISTRY OF DEEDS, E	erc. Summit County Cour	rthouse		
STREET & NUMBER				
CITY, TOWN	Coalville		state Utah	
REPRESEN	TATION IN EXIST	ING SURVEYS		
TÎTLE		HIGOORALIO		
HILE .	Utah State Histor:	ic Sites Inventory		
DATE	1972/1978		STATECOUNTYLOCAL	
DEPOSITORY FOR SURVEY RECORDS	Utah State Histori	ical_Society		
CITY, TOWN	Salt Lake City	300±0ty	STATE Utah	
	DOLL DONE LIEV		111 211	



#### CONDITION

CHECK ONE

**CHECK ONE** 

 $\begin{array}{c} -\texttt{EXCELLENT} \\ \underline{X} - \texttt{GOOD} \end{array}$ 

\_\_FAIR

\_\_DETERIORATED

\_\_UNEXPOSED

\_\_UNALTERED

X\_ALTERED

XORIGINAL SITE
\_\_MOVED DATE\_\_\_\_\_

#### DESCRIBE THE PRESENT AND ORIGINAL (IF KNOWN) PHYSICAL APPEARANCE

Park City Mining District comprises a tract lying between the steep walls and ledges that mark the crest of the mountain range on the west, and the mountain meadows of Heber, Kamas, and Parleys along the eastern foothills. Some thirty miles southeast of Salt Lake City, Park City is situated on an intermediate belt that sits upon a spur which extends from Dayton peak, in the main range, to the east, and which forms the headward portion of East Canyon, divides the Weber from the Provo, and is the link between the Wasatch Range and the Uinta uplift. 1

The Park City Main Street Historic District comprises most of the long narrow (north-south) main street that housed the town's business concerns. A portion of Heber Avenue that leads to Main is also included. In 1898, Park City's Central Business district burned in a conflagration, thus most of its present structures date from that time or after. The fire did not destroy all of Main, but was contained at a point near the top, or south, end. As such, this forms the south boundary and is justifiable both because this marked the fire's penetration, and the majority of structures to the south, on Main, were and are associated with housing (residential) and lodging.

Within the historic district are some 64 structures, of which 47 are commercial, and contributory. Three are public buildings, and five one-time dwellings, all contributory. Four buildings are "not of the historic period" (with remodeled facades and exteriors), and five "not contributory." (See the accompanying structure/site forms.) The district has two intrusions which detract from its integrity (SU-10-12 and SU-10-50A). In addition, its southern boundary is bordered by another intrusion (SU-10-42, not in the district). Several vacant lots are evident (see map) as fires and demolitions have taken place; but the presence of such lots are not intrusions since they have been a historical part of Park City's commercial district, and their existence a part of the area's development (see footnote Item 7 Page 2). The present population is approximately 4,000 individuals, but due to the city's function as a thriving recreational area, visitors, tourists, and part-time residents greatly increase this figure.

Since the commercial district dates from mid-1898, the prevalent architectural styles reflect the Victorian period. Most commercial buildings reflect the frame one-story shed-style roof and false fronts, as well as the two-story frame that functioned as business space on the first floor and offices, social halls, or residences, on the upper levels. Characteristic of these frame buildings are central indented entrances flanked by display windows. In the case of the two-story structure, an entryway leading to the upstairs is also located on the facade, either beside the front entry or separated by a window area. Transoms over doors and windows are quite common, and in one case cast iron piers mark the upper and lower facade.

(Hev. 10-74)

### UNITED STATES DEPARTMENT OF THE INTERIOR NATIONAL PARK SERVICE

### NATIONAL REGISTER OF HISTORIC PLACES **INVENTORY -- NOMINATION FORM**

RECEIVED FEB 2.6 1979  DATE ENTERED MAR 1979
--

CONTINUATION SHEET

ITEM NUMBER

PAGE

7

Brick structures followed and vary in design; most, as do the frame buildings, exhibit detailing typical of the Victorian styles (i.e. arches, segmental arches, keyways, columns, bracketed cornices, decorative Queen Anne brickwork and transoms). Later structures, built primarily in the 1920s reflect a compatability in style, but made use of various modes of detailing--primarily with concrete, such as keyways, lintels, and even entire facades. However, one building, erected in about 1905, exhibits a uniqueness in that its design is of a Mission Style, with an interior brick ceiling, composed of a series of barrel vaults.

The physical relationship of the buildings to each other and the environment most generally reflects compatability. With the exception of several structures, the scale in height is uniform (and present ordinances attempt to maintain this character). Vacant lots offer an oportunity for parks and green spaces that would compliment the district's character and allow for rest areas.<sup>2</sup> Because most of these structures have survived since their construction, few changes in scale have occurred.

Remodeling has taken place, and in the main, it has been sympathetic to original treatments. Park City continues to grow and develop, and as such, restoration and rehabilitation activities are becoming more prominent.

The district, during Park City's hey day, approximately 1890-1929, was a bustling, thriving, prosperous mining town. (See Significance.) It remains prosperous and busy due to its skiing and recreational activities. Commercial activity boomed, with saloons, mercantiles, and service shops dominating. Today, such uses still exist, but restaurants, confectionaries, and bars reflect the resort atmosphere. In general, the commercial district, which functioned and continues to function as such, can still act as a catalyst for recollections of the past, primarily because many of is business blocks and public buildings still exist, thus forming a link between past and present.

<sup>1</sup> John Mason Boutwell, Geology and Ore Deposits of the Park City District, Utah (Washington, 1912), pp. 15-16.

<sup>&</sup>lt;sup>2</sup>The desire for such a step has historical precedent as is indicated in the following excerpt taken from The Park Record, October 15, 1915: "The making of the vacant lot on lower Main Street into a city park is meeting with general favor . . . It would surely prove beneficial to the city in general, and add a tone to Main Street that would attract attention and win admiration from both visitors and residents."

PERIOD	AF	EAS OF SIGNIFICANCE CH	ECK AND JUSTIFY BELOW	
PREHISTORIC	ARCHEOLOGY-PREHISTORIC	COMMUNITY PLANNING	LANDSCAPE ARCHITECTURE	RELIGION
1400-1499	ARCHEOLOGY-HISTORIC	CONSERVATION	LAW	SCIENCE
1500-1599	AGRICULTURE	ECONOMICS	LITERATURE	SCULPTURE
1600-1699	X_ARCHITECTURE	EDUCATION	MILITARY	$ ilde{ extbf{X}}$ SOCIAL/HUMANITARIAN
1700-1799	ART	ENGINEERING	MUSIC	THEATER
X_1800-1899	X.COMMERCE	EXPLORATION/SETTLEMENT	PHILOSOPHY	X_TRANSPORTATION
<u>X_</u> 1900-	COMMUNICATIONS	INDUSTRY	X POLITICS/GOVERNMENT	$\underline{\mathbf{x}}_{OTHER(SPECIFY)}$ Mining,
	· -	INVENTION		Labor

SPECIFIC DATES

#### BUILDER/ARCHITECT

### STATEMENT OF SIGNIFICANCE

Park City's commercial historic district represents the best remaining metal mining town business district in the state of Utah, exhibiting unique historical and architectural qualities. The Park City mining district, opened in 1869, early was recognized as a top bonanza camp; and, according to one historian, ranked high 'as one of the most profitable argentiferous lead mines of the world." Consumed by a conflagration in June 19, 1898, Park City's main business district lay in ruins; and its rebuilding, through public and private support, attested to the confidence and attachment demonstrated toward the city. The present commercial district is a product of that confidence of 1898, and also of a confidence born out of the area's rebirth as a recreational center, beginning in the 1960s.

### HI STORY

Mining has played an important role in the history of Utah as well as in the history of the United States. Its contribution to industrialization, technology, and the economy is well documented. In the case of Utah, mining helped to diversify the economy by precipitating much of the area's subsequent industrial development. Additionally, many of Utah's mining ventures attracted, and provided ample profits for, numerous entreprenuers, both on a state and national level.

The early search for precious metals in Utah was promoted primarily by non-Mormon groups, especially the U.S. Army. Brigham Young had instructed church members to pursue agriculture, and warned that the lure of precious metals would cause outside infiltration into the Utah Territory. In 1862, Colonel Patrick E. Connor 1ed a force of Nevada and California volunteers into Utah to protect the overland mail route and to watch the Mormons. His men were veterans of the California and Nevada gold fields; thus, experienced miners. As a consequence, their abundance of leisure time was spent in prospecting the hills of the Wasatch and Oquirrh mountains. By 1868, Conner's men, and other prospectors, entered the area that was to become Park City.

Sources remain uncertain as to who made the first discovery, but the first claim filed in the district became the Young American lode, recorded on December 23, 1868. However, the discovery of the rich Ontario mine initiated efforts to mine lode ores and acted as the catalyst for Park City's rapid noteriety as a great silver mining camp. In 1872, shortly after the discovery, the mine was sold to George Hearst, a San Francisco 'mining man," and run by R. C. Chambers until 1901 (sold for \$27,000 and reportedly produced some \$50,000,000).

Coupled with the completion of the Transcontinental Railroad, that spurred mining development in 1869, the Ontario ignited new growth in the district of Park City. The Pinon, Walker and Webster, Flagstaff, McHenry, Buckeye, and others also shipped small amounts of ore. By 1879, the Ontario operation flourished, with homes springing up near the mine and lower down the canyon have the present site of Park City 4 A camp burgeoned.

### 9 MAJOR BIBLIOGRAPHICAL REFERENCES

See attached.

		والمراق		وبرود والمتالك المتالك
10 GEOGRAPHICAL D	ATA 🖂			
ACREAGE OF NOMINATED PROPERT				
QUADRANGLE NAME Park C	ity East, Utah	·	QUADRANGLE SCAL	<u>1:24000</u>
	4,4,9,9,4,1,0 NORTHING 4,4,9,9,4,4,0	ZONE EAST	ING NOF	19.9 4.6.0 THING 19.8 9.1.0
E[1,2] [4 5,8 1,9,0]	4,49,89,0,0	FLi L		
G		н	با ليبا	
VERBAL BOUNDARY DESCRIP Avenue, running east to 201 Street to approx. 268 Main	Heber Avenue, the (on east) then act	en south, covers	ing both sides	:).
LIST ALL STATES AND C	OUNTIES FOR PROPERTI	ES OVERLAPPING ST	ATE OR COUNTY B	OUNDARIES
STATE	CODE.	COUNTY		CODE
STATE	CODE	COUNTY		CODE
11 FORM PREPARED I		orian		
ORGANIZATION			DATE	
Utah State Historical	Society		March 14,	1978
STREET & NUMBER			TELEPHONE	
307 West 200 South, St	ite 1000		(801) 533	5-6017
CITY OR TOWN	·		STATE	
Salt Lake City			Utah	
12 STATE HISTORIC P	PESERVATION	OFFICER CE	ידי א יו דו די סיד	ON
	ATED SIGNIFICANCE OF 1			ON
THE EVALUA				
NATIONAL	STATE	<u> </u>	LOCAL	
As the designated State Historic Pre hereby nominate this property for i criteria and procedures sat forth by t STATE HISTORIC PRESERVATION OFFI	nclusion in the National Rene National Rene National Park Service.	egister and certify that		
Preservation (	III, State Histor Officer	ie <b>s</b>	DATE Jar	uary 29, 1979
FOR NPS USE ONLY I HEREBY CERTIFY THAT THIS P	ROPERTY IS INCUIDED I	N THE NATIONAL DEG	SISTER	
Charle	Qt.			タバファ
ATTEST: WEEPER OF THE NATIONAL		Bulha	DATE 3.	8.79
CHIEFOF REGISTRATION	0			

# NATIONAL REGISTER OF HISTORIC PLACES INVENTORY -- NOMINATION FORM

RECEIVED FEB 2 6 1979
-----------------------

**CONTINUATION SHEET** 

ITEM NUMBER 8 PAGE

Studies have characterized the development of mining communities as having occurred primarily in three stages: settlement, camp and town. Settlement being the initial phase, while the camp stage signified a period of population growth, promising mineral strikes, building booms (principally in wood), formation of governments, and the laying out of streets. The town phase occurred when a camp established itself as a significant location because of its mining prosperity. Architecture became more elaborate, as wood structures exhibited more elaborate detailing and were joined by more decorative stone and brick edifices. Park City appeared to have followed this mold.

As a harbinger of things to come, the city suffered a fire in December, 1882, that destroyed several of its principal buildings, including F. Fisher's Hotel, Wisemann & Clark's Jewelry, the Theriot Building (saloon), and the Park City Bank Building. In August, 1885, another fire claimed the American Hotel. Such setbacks did not scorch spirits as Park City became a "city" in 1884.

Mining operations continued to develop in the late 1880s and early 1890s. In 1885, John J. Daly formed the Daily Mining Co., and later the Daly West, with claims owners J. B. Haggin, George Hearst, R. C. Chambers, and Daly. The Daly-Judge (John Judge) Mining Co., formed in 1901, and consolidated its holdings in 1902. In 1892, David Keith, W. V. Rice, Thomas Kearns, A. B. Emery, and John Judge acquired a lease on the Mayflower claim, and while working the interior found that it extended into Silver King property. Thus, the Silver King Mining Company was incorporated for \$3,000,000. The property, well managed, quickly attained high ranking among bonanza silver lead mines. Prosperity loomed as eternal.

Financial crises, especially the Panic of 1893, dampened the flame of prosperity. Economic upturns and downturns have always affected mining regions. But the Silver King endured, as it began to produce in 1893 when most silver mines closed, such as the Daly-West and Ontario. However, it was not the depression that threatened Park City's future, but a fire that gutted the lower end of the town.

On June 19, 1898, fire raged through the Park City Commercial district. The blaze was then the greatest in Utah history. Main Street lay in ruins, with only a few gaunt walls remaining. Loss was estimated at over \$1,000,000 and some 200 business houses and dwellings perished. Park City and its future appeared dead.<sup>8</sup>

Residents, merchants, and concerned citizens responded with incredible speed. The Park Record, the local newspaper set up shop in a tent, and a Women's Relief Committee, headed by the wives of prominent mine owners, organized on June 20. Merchants began to rebuild almost immediately, a sign of the confidence in Park City's future.

# NATIONAL REGISTER OF HISTORIC PLACES INVENTORY -- NOMINATION FORM

FOR NPS USE ONLY
FEB 2 6 1979
RECEIVED
MAR 9 1979
DATE ENTERED

CONTINUATION SHEET ITEM NUMBER 8

PAGE

3

As mentioned, Park City began to develop as did other mining communities, from settlement to camp, to town. Several fine brick and stone structures perished in the blaze. For example, City Hall, the Park City Bank, and the Grand Opera House, exhibiting fine architectural design in the use of window and entry arches, as well as elaborately detailed facades and decorative cornices. These structures, and others, represented the transition of Park City from camp to town, but the fire altered that course. Thus, Park City retreated back to a "camp" phase, at least in terms of its physical character.

Frame buildings sprang up quickly. These structures (some remaining) exhibited architectural styles of typical Victorian period mining town commercial buildings-one and two story structures, some with flat roofs, others with gable roof and false fronts, and most often wood cornices (some bracketed). Facades generally had central indented entrances flanked by display windows and transoms over windows and doors. Two story blocks also contained an entrance, either next to the ground floor entry or to the side, for access to the upper floor. Some contained porches and second story balconies (elements that are reappearing in restoration projects). By August, 1898, E. D. Sutton and Co., Meats and Grocery, had erected the largest building (remaining) since the blaze. 10

Stone and brick followed, however, with new commercial buildings using similar door and window placements as the frame, but adding decorative detailing, such as door and window arches, Queen Anne brick work, and piers (all elements remaining). M. A. Hancock, a local contractor who rebuilt many of the structures, was given the contract to rebuild City Hall, which reached completion in November 1898. Architect Fred A. Hale, Salt Lake City, designed a fine brick structure to house the First National Bank of Park City, and the Silver King Mining Co. office. The building remains, invoking the memory of David Keith, Thomas Kearns, W. V. Rice, and James Farrel, prominent entrepreneurs of Park City and the state. Likewise the Rocky Mountain Bell Co. hired Richard Kletting, Utah's foremost architect, to design their brick office (remaining) and in 1905 the Utah Independent Telephone Co. housed itself in a most unique brick structure fashioned in the Mission style of architeture complete with a curvilinear gable roof line. The interior brick ceiling is composed of a series of barrel vaults (the structure remains and was named "The Alamo").

Main Street was rebuilt. The <u>Salt Lake Tribune</u> lamented the way in which mining camps were laid out. Specifically, that mines were often located at the head of a ravine, in the direction of the prevailing winds, and streets set in that direction, with buildings on either side. Despite the concern, Park City's Main Street remained the same in direction, but different in content. Building commenced in frame, but between approximately 1904 and through he 1920s stone and brick appeared more often. The town phase of development appeared complete.

Form No. 10-300a (Hev. 10-74)

UNITED STATES DEPARTMENT OF THE INTERIOR NATIONAL PARK SERVICE

### NATIONAL REGISTER OF HISTORIC PLACES **INVENTORY -- NOMINATION FORM**

	Access to the Control of the Control	CONTROL OF THE SECOND S
FOR NPS USE	A3 4 W.	
THE THE PLANT I INCH. C		2006 - 10 전 10 10 10 10 10 10 10 10 10 10 10 10 10
		8.6% (%) 11年 (基本語句表) 2.7 (3)
I compare the	A A AASIA	- No. 2 1 = 1286 VO 2 11
The state of the s	7 12 14 14 14 1	
■ 1 1 1 1 1 1 1 1 1 1 1 1 1 1 1 1 1 1 1	C. ER 623 B 22	
	26 1979	S. 18 1 1 1 1 1 1 1 1 1 1 1 1 1 1 1 1 1 1
<ul> <li>6, 8,0 ; so at \$4000k, \$600 4000, 775.</li> </ul>		% 15/2° - 11 % 11 11 11 11 11 11 11 11 11 11 11 1
	THE PROPERTY OF STREET STREET,	Steen I all the St.
RECEIVED	JA BARKET - K. KAMP - J. MAKA WARAKETA "PAK : 1	(株)(株)(大)(**(**(**(**(**(**(**(**(**(**(**(**(**
2. NO. 1987 The APPENDING STATE AND 19.	イスを付金とされるようには、1980年の1980年度に、「発送	6 (8) (200° ) (3) (4) (4) (4) (4) (4)
■ 169788, 9991 5 8115 \$298,00 5 12 12 1	<ul><li>1、 11、20と23年代で、60数2管理学なりとファビー</li></ul>	9639486 satur (52 - 41e
	THE RESERVE THAT THE PARTY OF T	Section was a section of the section
<ul> <li>Best Country to the country of the cou</li></ul>	イニスピットで表別と発送ない。ペダイクのファントは、バスス	83 - 125 - 125 - 125 - 125 - 125 - 125 - 125 - 125 - 125 - 125 - 125 - 125 - 125 - 125 - 125 - 125 - 125 - 125
■ 1 1 1 1 1 1 1 1 1 1 1 1 1 1 1 1 1 1 1	5 1 5 7 1 1 1 1 1 1 1 1 1 1 1 1 1 1 1 1	多サラ10 mm   0   表   1   1   1   1   1   1   1   1   1
■ 2000 200 200 200 200 200 200 200 200 2	さんわいき こくたんがく みがくり ごこくべ	表了《Supplied State
	医巨刀的复数形式的 医橡胶 普通经验 化硫化二烷化	
INATE EXITEDED		20 - 10 - 10 - 10 - 10 - 10 - 10 - 10 -
DATE ENTERED	SERVICE OF THE SERVIC	1070
	The state of the s	the same of the sa

CONTINUATION SHEET

ITEM NUMBER

PAGE

4

The Park City commercial district contained numerous businesses, as well as various social halls and meeting places, public buildings and at the base the Union Pacific Railroad Depot (built in 1885, withstanding the 1898 fire, and remining). A scrutiny of Utah business directories reveals that in 1892-1893, 112 businesses (including physicians and lawyers, but not mining companies) existed; while in 1903-1904, approximately 136 concerns operated in Park City. By 1918-1919, the number had declined to 87, and in 1920-1921, 75.13 All facets of daily living were embodied in the district, and while the situation has changed, Park City's present recreational emphasis still finds Main Street as a vital link in every day life.

City Hall, the Post Office, and a W.P.A. War Memorial Building helps to document public life. Labor strife and discontent in 1916 led to the jailing of members of the Industrial Workers of the World (I.W.W.), or Wobblies. Documenting this event is an insignia, dated August 8, 1916, burned on the wall of the communal cell in the basement of City Hall, which remains. The jail area itself stands in fair condition. In addition, City Hall functioned as a territorial jail for Utah Territory. The W.P.A. War Memorial Building, built in 1939, served the community as a recreational facility. 14

Social halls, saloons, and a theater remain as reminders of Park City's The I.O.O.F., Masonic, and Elks buildings help to document the existence of numerous fraternal and secret societies that flourished in most mining towns, and who comprised a major thread in the town's social fabric. Rasband's Hall, now the Young Apartments, functioned as a dance hall, with fine dances and orchestras well remembered in its confines. Constructed in 1926, by John Rugar, the Egyptian Theater, which replaced the Dewey Theater, remains as the only such structure, and is remembered as the first movie house in Park City having sound movies. 15

Thus, the significance of the Park City commecial district lies in the areas of commerce, politics, government, social, transportation, labor and mining; as well as signifying the contributions made by prominent and well-known members of the community (i.e. David Keith, Thomas Kearns, W. V. Rice, James Farrel, E. D. Sutton, Mrs. C. V. Hodgson, to name a few). As mentioned, the area functioned and continues to function as an important element in daily life in Park City. A low ebb was reached in the city in the 1950s, but the area's rejuvination as a recreational community in the 1960s has prompted a surge; thus an increase in commercial activity. Such a condition has heightened the community's awareness of Park City's mining town character and heritage. As such, a Land Management Code, delineating historic districts and instituting preservation ordinances, was passed in 1976. Street merchants seem especially desirous of restoring and preserving these structures, which truly form one of Park City's key assets in documenting both its own history as well as that of the mining era in the state of Utah.

# NATIONAL REGISTER OF HISTORIC PLACES INVENTORY -- NOMINATION FORM

		And the second s	(\$5000 CONTA-A-5 CO. S. S. L. S. L. S. S.	36.00 St. 25.00
	A 1 1 1 1 1 1 1 1 1 1 1 1 1 1 1 1 1 1 1	A CONTRACTOR OF THE PARTY OF TH	SHOWN THE THE PARTY AND A PARTY	S for being the mate
THE REPORT A LINE OF	7 1 EQ 1 Y	APERSON NO.	2 5 20 William / Salar . S	30: 70
FOR NPS USE		ARCHIO 2 4 40 MET 100 KIST 1 AND 1	THE STATE OF THE S	· White was a second
	ST SERVICE AND ADDRESS OF THE PARTY OF THE P	80.00000 - 50°-7 SESSO 500.0		47. 3 %
the state of the s		THE RESERVE AND ADDRESS OF THE RESERVE AND ADDRE	1 2 2 2 3 3 3 3 3 3 3 3 3 3 3 3 3 3 3 3	
CALCON CONT. 100 CO. 1	A ALC LANDY OF THE ALLEY AND A CANADA	- A 125 C. S. W. W. C. 1995	T 80 1 7 90 1 1 1 1 1 1 1 1 1 1 1 1 1 1 1 1 1 1	
The same of the sa		28 3.466 (50.00.00.00.00.00.00.00.00.00.00.00.00.0	C. Carrier Strains	196 for 1
RECEIVED FI	MISSES REPORT STORY AND STORY AND ADMINISTRATION OF THE PARTY OF THE P	ACX X 780.65 > 25 V G. A. C. 280	@5.7/28 Y"V "@7" ( "57	
		60 SHIGHWAN AND AND AND AND AND AND AND AND AND A	The state of the said	
The state of the s		** CO. C. S.	C.S.M. 8 . 4 . 7 . 7	SE 27 1 1 1 1 1
The tar on the second of the s		STATE OF THE PARTY	CROS ALLES	7.5
		And the second s	SK. 2 WEEKS 44.4.	V 2
		A 5.5. NOW PARTY OF ANY A	Date of the second	200
	T 70 Y 1 A 1 Y 2 Y 2 Y 2 Y 2 Y 2 Y 2 Y 2 Y 2 Y 2 Y	the production with the state of the state o	ACTUAL DESIGNATION OF THE PARTY	950
The state of the s	TO THE PERSON OF		20 M. S. 188 Co	
Experience Control of the Control of		. T. C.	Company of the compan	* %
5 2 5 8 2 3 4 8 9 7 1 1 3 1 K C C C C C C C C C C C C C C C C C C	SEASON TO THE SECURITION OF THE SECURITIES.	the many has the season of the season of	20 7 J. J. L. S. W. W. W. W.	
A 1 1 1 1 1 1 1 1 1 1 1 1 1 1 1 1 1 1 1		ST STREET TO STREET AND A STREET	8 . 9 9 W. W	Annah .
	CONTRACT TO SERVICE AND A SECURITY OF THE PROPERTY OF THE PROP	C-AND CARL TRANSPORTER	2 (S. AN) 95-0465	\$200 a day
TO A STANDARD CONTRACTOR OF THE PARTY OF THE		MA.		<b>A</b> *-₹3.2
		<ul><li>(2)</li></ul>	STATE OF THE PARTY	3
TO CONTRACT THE PROPERTY OF TH	AND THE RESERVE AND THE PROPERTY OF THE PARTY OF THE PART	A STATE OF THE PARTY OF THE PAR	Street and Street Book and the Street	90h
THE RESERVE AND A STATE OF THE STATE OF	C C C C C C C C C C C C C C C C C C C	- 400 mm	NOVA TANKS AND THE PARTY	Marie San
				The #
DATE ENTERE	\$20 Sask 11 405 72 76 1809 COM	and the boundary of the first of the	Man Take the same of the	
				Marine Contract of the Park

CONTINUATION SHEET

ITEM NUMBER 8 PAGE 5

<sup>1</sup>Leonard J. Arrington, "Abundance from the Earth: The Beginnings of Commercial Mining in Utah," <u>Utah Historical Quarterly</u>, 31, 3 (Summer 1963), p. 212.

<sup>2</sup>Leonard J. Arrington, Great Basin Kingdom, An Economic History of the Latter-day Saints, 1830-1900, Bison Book (Lincoln, 1970), pp. 203-204, 241-243.

<sup>3</sup>John Mason Boutwell, <u>Geology and Ore Deposits of the Park City</u> <u>District, Utah</u> (Washington, 1912), p. 19; <u>George A. Thompson & Frasu Buck</u>, <u>Treasure Mountain Home</u>, A Centennial History of Park City, <u>Utah</u> (Salt Lake City, 1968), p. 5.

<sup>4</sup>Ibid, p. 20, Early history of Park City can also be found in Dean Franklin Wright, "A History of Park City, 1869 to 1898," M.S. Thesis, University of Utah, 1971; and William M. McPhee, The Trail of the Leprechaun: Early History of a Utah Mining Camp (Hicksville, N.Y., 1977); the H.W.B. Kanter, A Handbook on the Mines, Miners, and Minerals of Utah (Salt Lake City, 1896).

<sup>5</sup>C. Eric Stoehr, <u>Bonanza Victorian Architecture and Society in Colorado</u> Mining Towns (Albuquerque, 1975), p. 10.

6Thompson and Buck, Treasure Mountain Home, p. 21; Graham, The Utah Directory 1883-1884, p. 271.

<sup>7</sup>Boutwell, Park City District, pp. 145, 149, 156, 179. See also Don Maquire, Utah's Great Mining Districts (Salt Lake City, 1899).

8The Salt Lake Tribune, June 20, 1898; June 21, 1898; The Park Record, June 25, 1898.

<sup>9</sup>The Park Record, Octoer 15, 1898, The Women's Relief Committee disbanded October 4, 1898.

10 The Park Record, August 27, 1898; Park City, Utah, the Past, Present, Future, Souvenir Edition, 1902, Compliments of The Park Record, pp. 4-5.

Form No. 10-300a (Hev. 10-74)

### UNITED STATES DEPARTMENT OF THE INTERIOR NATIONAL PARK SERVICE

# NATIONAL REGISTER OF HISTORIC PLACES INVENTORY -- NOMINATION FORM

FOR NPS USE ONLY
RECEIVED FEB 2 6 1979
MAR 9 1979
DATE ENTERED

**CONTINUATION SHEET** 

ITEM NUMBER 8

PAGE 6

\_\_\_\_\_\_

<sup>11</sup> The Salt Lake Tribune, June 22, 1898.

<sup>12</sup> Park City, Utah, pp. 4-5.

<sup>13&</sup>lt;u>Utah Gazetteer</u>, 1892-1893; <u>Utah State Gazetteer and Business</u> <u>Directory</u>, 1903-1904, pp. 251-254; 1918-1919, pp. 156-158; 1920-1921, pp. 195-161.

<sup>14</sup> Interviews with Bea Kummer, March 7, 1978. Interview with Frazer Buck and Nan McPolin, March 8, 1978.

<sup>15</sup> Ibid.

# FOR NPS USE ONLY RECEIVEREB 2 6 1979 DATE ENTERED MAR 9 1979

# NATIONAL REGISTER OF HISTORIC PLACES INVENTORY -- NOMINATION FORM

CONTINUATION SHEET

ITEM NUMBER 9

PAGE 2

- Arrington, Leonard J. Great Basin Kingdom: An Economic History of the Latter-day Saints, 1830-1900. Lincoln, 1970.
- Arrington, Leonard J. "Abundance from the Earth: The Beginnings of Commercial Mining in Utah," Utah Historical Quarterly, 31, 31 Summer, 1963.
- Boutwell, John Mason, Geology and Ore Deposits of the Park City District, Uath. Washington, 1912.
- Buck, Fraser and McPolin, Nan. Private interview, March 8, 1978.
- Goodwin, Samuel H. <u>Freemasonary in Utah, Uintah Lodge Nol. 7</u>, Educational Bulletin, No. 8, 1930.
- Graham, The Utah Directory, 1883-1884.
- Kanter, H.W.B., A Hand Book on the Mines, Miners, and Minerals of Utah, Salt Lake City, 1896.
- Kummer, Bea. Private interview, March 7, 1978.
- Maguire, Don. Utah's Great Mining Districts, Salt Lake City, 1899.
- McPhee, William M. The Trail of the Leprechaun: Early History of a Utah Mining Camp. Hicksville, N.Y. 1977.
- Mewbold, Noal C. and Kummer, Bea. Silver and Snow, the Story of Park City. Salt Lake City, 1968.
- Park City, Utah, The Past, Present, Future, Souvenir Edition, 1902.

  Compliments of the Park City Record.
- The Park Record, 1898-1926.
- Price, Raye Carleson. <u>Digging and Doings in Park City</u>, Second edition, Salt Lake City, 1972.
- Red and White, Park City High School, May 1915.
- The Salt Lake Mining Review, June 30, 1922.

# NATIONAL REGISTER OF HISTORIC PLACES INVENTORY -- NOMINATION FORM

FOR NPS USE ONLY

RECEIVED

FEB 2 6 1979

DATE ENTERED

MAN 1979

**CONTINUATION SHEET** 

**ITEM NUMBER** 

PAGE

9

The Salt Lake Tribune, 1898-1923.

Sanborn Maps, Park City, Utah, 1889, 1900, 1907.

- Stoehr, C. Eric. Bonanza Victorian Architecture and Society in Colorado Mining Towns, Albuquerque, 1975.
- Summit County Recorder and Assessor Records, Summit County Courthouse, Coalville, Utah.
- Thompson, George A. and Buck Frazer. Treasure Mountain Home, a Centennial History of Park City, Utah. Salt Lake City, 1968.
- Utah Gazetteer and Business Directory, 1892-1893, 1903-1904, 1912-1913, 1914-1915, 1918-1919, 1920-1921.
- Wright, Dean Franklin. "A History of Park City, 1869 to 1898. M.S. Thesis, University of Utah, 1971."

<b>5</b>	Q (	5 6 6 8 5 6 6 7 6 6 6 6 6 6 6 6	D: CONSTRUCTION DATE #: STONIFICANCE	1
5	, men and and the	RCHER: Paidin I Notairanni	P.C.304 SITE NO. SU-10-02	-
):	DATE:		Demolition Date:	3
)3	DALL.			· }
)=-			11) K3	i - Z
)5		STRUCTURE/SITE INFORM	ATION FOR	·* 3
) -	E I			•
)1 ja	5	Street Address: Wain	PlatPCS Block 23 Lot 4-7	
) Series	14.77	Present Owner: Park its Municipal	Name of Structure: Lity Hall	
) 18	DENTIF	Owner Address: Park Little	Original Owner: Para city	
OF S		V.	1998	72
) 'ई !		Date of Construction: 1884; Robuict		REGISTER
ج آ . خ	123	Present Use: Single family residential	Public Industrial Vacant	过的
Ora D	/us		Park	SULV
	ĮO,	Original Use: Public Lity Hall	Future Planned Use: City Offices	
)is	. in	Adjacent Land Uses: Commercial	Occupants:	11
) in	8	Building Condition:	Para Kity Municipal	( C )
Dis		Integrity: 1 X 2 3	رهنمي.	600
Dn				2
0		Bibliographical References: (books, articles, records	, interviews, old photographs and maps, letc.)	
o .	· =	- 13 guesta Court Recorder of Di	sesson Records, dummin	: 
Ö	arranton	Louis Louisanne, Coalville 2) Danbon maps, Para Ci		
0		3) Les Port Rocard, Cure, 2	5, 1898; Lug. 20, 1898; Mor. 19, 1898.	
0	DOCUM		, , ,	
0	ä		•	
0				_
0	l a	SLIDES 1	BLACK & WHITE PHOTOGRAPHS	
0 ,	PHOTO RECORD	Parte of slides Oct. 1977  Views: Front X Side X Rear Other	Views: Front X Side Rear Other	
0	2 2		Areas of Significance	-
0		Category: District X Building Site	Aborizinal Americans	
0		Molti-Russuce	Agriculture X Architecture	l
0		Significance: S(GN)F(CANT X Contributory	The Arts Commerce	
O.	i i	Not Contributory	Conservation Conservation	
0	1 5	Register Status:	Education Exploitation/Settlement Industry	
0	141	National State	Mulitary Mining	I
0	CLASSIFICATION	Century Local	Vinority Groups  Y Political	
0	ן ז	Funding: les to	Recreation Religion	
0		Type:	Science Socio-Autanitarian	
0		Public Accessibility: Yes X No Limited	Transportation  MAY 5 1076	
~ _# 		Mapped File	MAY 5 1978 :	 

Architect/Builder: m. a. Hancock, Loutents Building Type/Style: Victorian Building Materials: Brief, Stone, Wood Restoration Potential: Excellent Description of structure's physical appearance and significant architectural features (include additions, alterations, ancillary structures, and landscaping if applicable)

alies stone died attention in the Victorian organ common to low vineteens + early twentieth conting mining towns. The building has commental alelies over the three entry ways on the main level, wielf brosed set in againego archamin sect ant clara wa flowed with pilateria. The five slower tower E (added prior to 1907) Acts between lity Hall da one story evice building to the north, now the city flibrary ( Duilt ica, 1893).

with Hall has been altered to home the police exno sour transport with all such transport which spanned the entry way have been removed,

command placethe to huse soil while somewhat altered hemains the same to be soil and a little some the same to be soil and a set when permain including some remaining woll shockers.

Statement of Historical Significance: The Park the Hook, flict built - west a sand solved in 1898, seved as a territous joil as well as the home for city gover sout temans were the same + still Short totally destroyed in the great fire contractor m. a. Hancock and completed in Movember, 1898. Sources Indicate that between 1900-1907 a wood fire alarm tower was added while remaining. Oficetey to the south exists a one story bried building that somed as a tailor and houses shop in 1900, and a aist timesof the . 5091 mi soth suting structure serves as the Fach Lity Public Filmy (reportably dating from the 1910s),

Q	D: 0057710	TION DATE E: SIGNIFICANCE
<u> </u>	P.C. 301A	SITE NO. SU-10-03
RESE	EARCHEEL Thanks	Demolition Date:
DATE	E: <u>maica 1978</u>	
•	•	
	TATTOTAL TON SORT	
مرسد	STRUCTURE/SITE INFORMATION FORM	
CATION	man and material material	Block 24 Lot 3
S	Street Address: 510 no. main PlatPCS	tructura:
24	Present Owner: Gold Cool Stone St. Name of S.  Owner Address: By 531, Paulity, Ut.	C more
DEHI	Owner Address: By 531, Parketty, ut.	Owier -
		•
	Date of Construction: La. 1900	
	Present Use: Single family residential Public Correctal	Industrial
1350	Multi-family residential Correctal & Park Park	
8	Die do Peternica ruma Pi	anned Hee. P
oxibrexon/use	Original Use: Possibly the Post Office Future Pl	anned use the majorities of
l is	Adjacent Land Uses: Pullic / Lommercial Occupants	Summit Lounty "Lites"
)	Building Condition:	
	Integrity: 1 2 X 3	Sharp Gallows."
		i maragraphe and rans term.)
	Bibliographical References: (books, articles, records, interviews, old	or Records, duminis
5	touthouse, touthouse,	
N.	2) Sanborn maps, Paracity, Ut.	1900 4-1907
	á l	
NO CLOS		
1 2	3	
	SLIDES )	THE PHOTOGRAPHS
PHOTO	Date of slides Oct. 17	Front Side Rear Other
Ha	Views: Front Side Rear Other Views:	
	Category: District X Building	Areas of Significance
	Site	Aboriginal Americans Agriculture
	Multi-Resource	Architecture The Arts
	Significance: Contributory X	Commerce Communication
	Not Contributory	Conservation Education
	Register Status:	Exploitation/Settlemen Industry
	National State	Military Mining
	Not Contributory  Register Status:  Lanchark National State Century Local Fotential No. Tax Reform Act	>tinority Groups Political
- 1	Funding: les	Recreation Religion
M. Technology	Type:	Science Socio-Hamanitarian
	Public Accessibility: Yes X No Limited	Transportation
		10.70
I	Mapped File	<b>河 八 1978</b>

Architect/Builder: Waroww Building Materials: Wood

Building Type/Style: Victorian -Restoration Potential: Recently hamolule

Description of structure's physical appearance and significant architectural features (include additions, alterations, ancillary structures, and landscaping is applicable)

belief grand allow brite grand grand of chambles continue a double continue as contained and the center of the continue and their characters of the centers and the florate ball of the court cycle brinds court all one topped with segment are the area down with segment are seen area area.

the north side of the building Ross on walls was leading to affice at the see. I show the from a structure from a lead from a description.

Statement of Historical Significance: The Duilding Alved so on early Rose Lity Post Office, later became a duelling, and finally a commercial structure, representing a variety of uses on the city's commercial district.

David C. We Loughlin. In 1900 the building was mapped as a Postoffice in the front section with an office to the rear. How-ever big 1907 it served as a cluelling.

RCHITECTURE

HISTORY

5	Q (		D: CONSTRUCTION DATE E: SIGNIFICANCE
,	DESEA	RCHER: PROPSE Matarianie	P.C. 301 SITE NO. SU-10-04
12	DATE:	A	Demolition Date:
)3	DAIE.	The state of the s	I.M.
):-		•	<b>ก</b> บร
)5;		STRUCTURE/SITE INFOR	ATION FOR
)،	76		
)7'	T. V	Street Address: 506 main	Plat PCS Block 24 Lot 2
) S	FEC	Present Owner: Wtah Power + Light	Name of Structure:
) KIR	DENTYFI	Owner Address: Para Lity, Ltt	Original Owner:
) F	ē	10000 cong 1 - com	
) ş		Date of Construction: 20, 1926	
)		Present Use: Single family residential	Public Industrial
) <sub>13</sub> .	USE	Multi-family residential	Park Vacant
D#	OIVUSE	vitter men	
Dis		Original Use: Lommunial	Future Planned Use: Lommorcial
Ji.	:0	Adjacent Land Uses: Lommercial	Occupants Wtal Power 4
)17	ΰ.	Building Condition:	Fight to.
81C		- Integrity: 1 2 X 3	
PIC			
0	NEATTON	Bibliographical References: (books, articles, record - ) Jumnit Lounty Rocardon Lounty	e, lit.
0			
0	BOCUME		and the second of the second o
0			
O			BLACK & WHITE PHOTOGRAPHS
O,	0 20	SLIDES	Date of Photos Ct. 1977
0	PHOTO	Views: Front Side Rear Other	Views: Front Side Rear Other
0		Category: District X	Areas of Significance
O		BuildingSite	Aboriginal Americans
O		Molti-Resource	Agriculture Architecture
0		Significance: Contributory	The Arts Commerce
O.	l g	Not Contributory	Commication Conservation Education
O	1 14	Register Status:	Exploitation/Settlement
()	CLASSIFICATION	National State	Industry Mulitary Mining
, O ,	(58)	Centrury	hinority Groups
0	CL	Potential Tax Reform Act	Political Recreation
O		Type:	Religion Science
0	7	Public Accessibility: Yes X No Limited	Socio-Accanitarian Transportation
$\sim$	1	way a	9 19/ <b>8</b>
O	į	Macped File	

Architect/Builder: Unanown

Building Type/Style: Commercial

Building Materials: Brich Restoration Potential: \_\_\_

Description of structure's physical appearance and significant architectural features (include additions, alterations, arcillary structures, and landscaping if applicable)

desiral a lette suttent haid quete out desiral desperants aboard att go bene cretie no weig after surful, algorinago croberius out ash abasad assertal entranca anistral entranca desirad animal after another could continue out animal entrance and lower took, which and lower againsgo crobally covers another animals.

Statement of Historical Significance: offe letal Power and dight to building represents the firm establishment of a major utility in the town of Park City.

Dropett ownership went from Edward

Bropetty ownership went from Edward Levery, Marsac Silver Mining Frilling Co. to the Daly mining No., and after Several other transactions, to both Powerd Light Co. in September, 1926.

Merch

,	Q C		D: CONSTRUCTION DATE E: SIGNIFICANCE F
		C: TOWN	SITE NO. SU-10-05
	RESEA	March 1978	Demolition Date:
2	DATE:	March 1978	
3	-		\\\\\\\\\\\\\\\\\\\\\\\\\\\\\\\\\\\\\
<b>-</b>		mental leave	INFORATION FORM
\$	7	21knClaxe/211E	***************************************
L	FICATION		Plat PCSBlock 23 Lot 13-16
. 夏	2	Street Address: Wow	Impression of Structure: Part 00000
, VIIII		Present Owner: (Portal Dark)	Original Owner:
, Kis	DENT	Owner Address: Washington, P	Original Owner: U.S. Hout.
່ ö		Date of Construction: 1921 - New	Oddition 1975.
`.₹ }		Present Use: Single family residential	Public X Industrial 5
)13 ·	SE	Multi-family residential	Commercial Vacant 17/10/10/10/10/10/10/10/10/10/10/10/10/10/
);.		Agricul usal	
Dig	3,1	Original Use: Post Office	Future Planned Use: Public
) 1.	OJIDITT OIL/USE	Adjacent Land Uses: Commercial	Occupants: M. L. Post Office 1
)17	ŭ	Building Condition:	
sıC		· Integrity: 1 23	۾ جي ان جي
PIC		Bibliographical References: (books, articles	records, interviews, old photographs and ,maps,; etc.)
0 .		Bibliographical References: (3005, 1105)	de faces of Records Summet
0	E	County Court ouse, Cool	٠٥٥٥ ليخ
0	Trarton	Louisia Louisiali, acom	Leren, Fostmosters, Mare 27,
O		2) Interview wood you	
0	DOCUME:	1978.	att 2 - 1921.
0		3) also Fara Recordy	Coord A
0			BLACK & WHITE PHOTOGRAPHS
0	GTO	Date of slices	Date of Photos [977]  Views: Front Side Rear Other
0	PHOTO	Views: Front X Side Rear Other	Areas of Significance
Ö		Category: District \( \forall \) Building	Aboriginal Americans
0		Sita Molti-Resours	Agriculture Architecture
0		Significance:	The Arts Comperce
0	1 2	Contributiv	Conservation
O	NOLL	Register Status:	Education Exploitation/Settlement
0		Landmark	Industry Military
0	1 -		Mining Minority Groups
0	1007 10	local Potential Yes to Tax Reform	Act Political Recreation
C		Funding: Yes No No	Religion Science Socio-inmaniturian
C		Public Accessibility: Yes X No Limite	d Transportation
C		Mapped File	MAY 5 19 3

Architect/Builder: Landown

Building Type/Style: Victorian Street

Building Materials: Restoration Potential Restoration Building Materials: Restoration Potential: Potential: Description of structure's physical appearance and significant architectural features (include additions, alterations, arcillary structures, and landscaping if applicable) one stone from fact hoof and and

comice. Le original structure was remodeled in about 1965, and in 1975 an addition was comalt vog trans. slyte wi walinit buttle Reigner (which is somewas), the bimedings is apold Boissemmose create at slitte mi relimine install settent.

Statement of Historical Significance: Por Little post effice. Perhapa most significant is the G. S.a.'s approval for Park lity to Rive its "own)" mother son design the additions. The original building was exceed on Be sil south boots bad since south orient [1898 ( Land Dedg.).

$\phi$	j å f å	<b>`</b>	<u> </u>						
	C: TOWN			,	P.C.39	SITE	un 511-1	0-04	•
RESEA	RCHER: PR			٠,	<b>(, , , , , , , , , , , , , , , , , , , </b>		olition	•	
DATE:	ma	35.61.00x	3		•	Den	OTTCIOIL	Date.	
•							•	• .	
		•	· .	NA POR ANY	warm cody				
		<u>, , , , , , , , , , , , , , , , , , , </u>	TRUCTURE/S	TTE INFOR	ATION FORM			· · · · · · · · · · · · · · · · · · ·	
FICATION	1				0.00		2 Tat	17	
5	Street Addre	ess: 446 7	J" Moo	<b>~</b> > , to	PlatPCS_		34 4	~ · ^ 1.	
11	Present Owne	er: Jampar	t Edah	० गाः	Name of Storiginal (	inestic	المحملة	للاستمني	Q
苦	Owner Addres	ss: Parais	بنعم	Otros	Original (	)wher:	ن عب ه مر	andre	د.
2				£, 3700	U				-
Γ	Date of Cons	struction: \8	398					•	
	Present Use:	Single family	residential	-	Public	1	industrial _		
USE		Multi-family r Agricultural	esidential	<del></del>	Commercial A	. '	acant		
ON/USE			-	•			,	•	<b>^</b>
	Original Use	e:Lommer	الاستعمد	وعمستشميد	Future Pla	anned Us	e:./om	مبتبعبم	دو
<u>=</u>	Adjacent La	nd Uses: Low ndition: Hot	لمنعبسم	0	Occupants	"Lans	Do Ha	بد لامد	4
8	Building Co	ndition:	of Joan	support o	aroad ,		4	-	
	Integrity:	12_	× 3		en e e	"Min		د جمهناله	
4					_	نكاع	5000 T	32000	,
ration	Bibliograph.	ical Reference	es: (books, a	reicles, record	±,	1900 \$	-1907		,
DOCUMENTATION	Bibliograph.  1) du  2) du  2) du  3) "F	ical Referenc	es: (books, a	reicles, record	±,	1900 \$	-1907		,
DOCUMENTATION	Bibliograph.  1) du  2) du  2) du  3) "F	ical Reference  Countries  Countr	es: (books, a	reicles, record	t, 12000000000000000000000000000000000000	1900 \$	-1907		,
MODOR	Bibliographs  1) du  2) de  3) "F	ical Reference  Countries  Countr	es: (books, a	reicles, record	to Rosen	1900 \$ b, 4ut Record	-1907 we." -		,
MODOR	Bibliographs  1) du  2) de  3) "F	ical Reference  Countitions  Co	es: (books, a	reicles, record	BLACK & WHI	1900 de la constante de la con	-1907 iwe." -s Li.	loweni 7	3
MODOR	Bibliographs  1) du  2) de  3) "F	ical Reference  Countitions  Countitions  Countitions  Countitions  Para City  1902. Low	es: (books, a	reicles, record	BLACK & WHI	1900 de Huito Recond	-1907 iwe." -s Li.	loweni	بد
	Bibliograph:  2)  3)  Column  SLIDES  Date of slides  Views: Front	ical Reference  County Low  County  Low  1902. Low  Oct. 1977  Side Rea	es: (books, a	reicles, record	BLACK & WHI	1900 de la constante de la con	-1907	loweni 7	بد
מסכתא	Bibliographs  1) du  2) de  3) "F	ical Reference  Counting	es: (books, a	reicles, record	BLACK & WHI	1900 de la constante de la con	- 1907  is	Rear Other	3.
מסכתא	Bibliograph:  2)  3)  Column  SLIDES  Date of slides  Views: Front	Oct. 1977  Side Rea	es: (books, a	reicles, record	BLACK & WHI	1900 de la constante de la con	- 1907  is	Rear Other Significance in Line sectors	3.
מסכתא	Bibliograph:  2)  3)  Column  SLIDES  Date of slides  Views: Front	Cal Reference Counting Countin	es: (books, a	reicles, record	BLACK & WHI	1900 de la constante de la con	- 1907 Liv.  is	Rear Other Significance in American ture ture	3.
PHOTO RECORD DOCUM	Bibliograph:  2)  2)  Calcidon  SLIDES  Date of slides  Views: Front  Category:  Significance:	District X Building Site Molti-Resource	es: (books, a	reicles, record	BLACK & WHI	1900 de la constante de la con	Areas of Aboring Archit The Ar Commen	Rear Other Significance in American ture to the state of	3
PHOTO RECORD DOCUM	Bibliograph:  2)  2)  Calcidon  SLIDES  Date of slides  Views: Front  Category:  Significance:	District X Building Site Molti-Russus Contributory Not Contributory	es: (books, a	reicles, record	BLACK & WHI	1900 de la constante de la con	Areas of Aprica Archit The Ar Consen Consen Educat Explo	Rear Other Significance in American Iture schure ts te nication vation its	3.,
PHOTO RECORD DOCUM	Bibliograph:  2)  2)  Calcidon  SLIDES  Date of slides  Views: Front  Category:  Significance:	Oct. 1977  Side Rea  District Mulding Site Molti-Resource  Contributory Not Contributory Not Contributory National	es: (books, a	reicles, record	BLACK & WHI	1900 de la constante de la con	Areas of  Aborig Agrica Archit The Ar Conner Conner Educat Exploi	Rear Other Significance in American Iture schure ts the significant reation reation its tion (settle try ary)	3.,
PHOTO RECORD DOCUM	Bibliograph:  2)  2)  Calcidon  SLIDES  Date of slides  Views: Front  Category:  Significance:	Oct. 1977  Side Rea  Contributory  Not Contributory  Not Contributory  Not Contributory  State  Century	es: (books, a	reicles, record	BLACK & WHI	1900 de la constante de la con	Areas of  Aborig Agrica Archit The Ar Conner Conser Educar Explo Indus Malit Whinin	RearOther Significance inal American liture ts te nication vation ion itation/Settl try iry iry iry Groups	3.,
PHOTO RECORD DOCUM	Bibliograph:  2)  2)  Calcidon  SLIDES  Date of slides  Views: Front  Category:  Register State	Oct. 1977 Side Rea  District X Building Site Molfi-Russuu  Landmark National State Century Local Potential	es: (books, a	Tricles, record	BLACK & WHI	1900 de la constante de la con	Areas of  Aborig Agricu Archi The Ar Conner Conser Exploi Indus: Milinin Polit Recre	RearOther Significance inal American lture station vation vation itation/Settl try iry iry ity Groups ical action	3.,
MODOR	Bibliograph:  2)  2)  Calcidon  SLIDES  Date of slides  Views: Front  Category:  Significance:	Oct. 1977 Side Rea  District X Building Site Molfi-Resour  Contributory Not Contributory Not Contributory National State Century Local	es: (books, a	reicles, record	BLACK & WHI	1900 de la constante de la con	Areas of  Areas of  Areas of  Archit  Archit	Rear Other Significance inal American tree scatteres to the station tration its from the station of the station ical action ical action ical	3
PHOTO RECORD DOCUM	Bibliograph:  2)  3)  Calcidence:  SLIDES  Date of slides  Views: Front  Category:  Significance:  Register State  Funding:	Contributory Not Contri	res: (books, a cook of the coo	Tricles, record	BLACK & WHI	POLONE PHOTOGRAPS Fronte X	Areas of  Aborig  Agricu  Archit  The Ar  Conser  Conser  Educat  Exploi  Indus:  Milit  Minor  Polit  Recre  Relig  Scien	Rear Other Significance in American lature to the sector of the sector o	3 25
PHOTO RECORD DOCUM	Bibliograph:  2)  3)  Calcidence:  SLIDES  Date of slides  Views: Front  Category:  Significance:  Register State  Funding:	Countries  Oct 1977  Side Rea  District X  Building Site  Molti-Russus  Contributory Not Contributory Not Contributory Landmark National State Century Local Potential Yes No	res: (books, a cook of the coo	Tricles, record	BLACK & WHIT Date of Views:	POLONE PHOTOGRAPS Fronte X	Areas of  Aborig  Agricu  Archit  The Ar  Conser  Conser  Educat  Exploi  Indus:  Milit  Minor  Polit  Recre  Relig  Scien	Rear Other Significance inal American tree scatteres to the station tration its from the station of the station ical action ical action ical	3

Architect/Builder: Under Building Type/Style: Visition Building Materials: Amount of Restoration Potential for Description of structure's physical appearance and significant architectural features (include additions, alterations, ancillary structures, and landscaping if applicable)

One Attack Structure of the original owner, and find for the Common of the Commo

One thoughter dividing to and his the name of the original owner, and his of business, still exists on the upper portions of the facade. Pleasantly, the building has one indented extrance flanked by two display windows, heeping in the mold of Victorians mining-town commercial structures. However, mining-town commercial structures. However, and a change since a 1902 photographs on the sound at four on entrance on the sound and a four sectioned display.

Statement of Historical Significance: The Frank Andrew Furniture
And Hardware Inilding stands as significant,
In the commercial flatory of Paractay, Buiet
in the Local of 1898, often the diest this, the
britished further attented to the confidence in
Para lity by a local merchant, especially since
stands for the distribution of stone and briefs.

Ethora andrew was a prominent Park lity
merchant, His Dusiness, established in 1892
hereare a leading hardware and house furnish
ling emporium.

STOW

1 4	2 3 4 5 7 8 9 10 11 12 1 2	D: CONSTRUCTION DATE E: SIGNIFICANCE
	C: TOWN	P.C. 296 SITE NO. SU-10-07
RESE	ARCHER: Paidip & Motoriani	
DATE	: March 1978	Demolition Date:
	STRUCTURE/SITE IN	FORMATION FORM
ā		
ATI	Street Address: 440 main	Plat PCS Block 23 Lot 11
FIC	Present Owner: Wight, June	Name of Structure: - Park Rita
H	Owner Address: 1387 - 13.13.	Original Owner: Yarrety Atom
	S.L. C. Lit.	-
	Date of Construction: 1900	
1.		Public Industrial
ш	Present Use: Single family residential	Commercial X Vacant
100	Agricultural	Park
ojipirtion/use		Future Planned Use: Lownsein Q
l in	Original Use: Lommorcus C	Occupants:
8	Adjacent Land Uses: Lonnario Q	[-0-40 Katana
	Building Condition: Fair Chatter	40- pero
	Integrity: 1 2_X3	lue to five)
		incoming old propographs and mas (erc.)
	Bibliographical References: (books, articles,	records, interviews, old photographs and maps, (etc.)  Low-Acceptance Records, sommit  Wille, Let.,  190041907.
ě	Delimination to the coal	wiele, lite
	32 la On withous Par	2 Lity, 1400 4 1907.
	. •	
No Car		
8		
	SLIDES	BLACK & WHITE PHOTOGRAPHS -
PHOTO	Date of slides Och 1977	Date of Photos Ct. 1977
РИОТО	Views: Front Side Rear Other	Views: Front Side Rear Other
	Category: District	Areas of Significance
	Building Site	1978 Aboriginal Americans
-	Molti-Resoure	MAY 5 1978 Agriculture Architecture
	Significance: Contributory	The Arts Commerce
3	Not Contributory	Commication Conservation
1 5	Register Status:	Education Exploitation/Settlement
	National	Industry Mulitary
	State	Mining Minority Groups
	local Potential	Political
1	Funding: Yes No Tax Reform Ac Type:	Religion Science
	name was V va Timitad	Socio-heranitarian
	Public Accessibility: Yes X No Limited _	Socio-meaniturian Transportation
	Public Accessibility: Yes X No Limited  Mapped File	Socio-meanitarian Transportation

Architect/Builder: Under Building Type/Style: Victorian Building Materials: Wood Restoration Potential: Mood Description of structure's physical appearance and significant architectural features (include additions, alterations, ancillary structures, and landscaping if applicable)

One story frame with common living on the body

(include additions, alterations, ancillary structures, and landscaping is applicable)

Dre story frame with common bireth on the body

float hoofy and a brackated torrise. Lucher

windows fareas the entrance and

displays areas. The above features were common

to Wittsian mining town commodical builds

inplo.

Statement of Historical Significance: A commercial Attractive, built after 1898, forming part of the Park Lity. Commercial district.

one graped set 3P81 mi test cross statells

By Ano Slanetta Ntait E set at Legnaled noticeup

ett PP81 nl. Asnyt. Chritan pett stab

James and cot see seen statetin alnot

incotanish aftis Alos wi serve proporty agras

como ot seal 50P1 mi serve pais N.V. Wat at meet

map as an office.

In the 1940s secondordow the occupantary the Fara city Various Store, a well semembered

ARCHITECTURE

WETOTEY

4.	. Q. (		D: CONSTRUCTION DATE	E: SIGNIFICANCE
$\dashv$		C: TOWN	P.C. 295 SITE HO. SU	-10-08
		RCHER: Paioint Materianie	Demolition	•
,	DATE:	Marca 1978		LW
-	•			) USE
ş		STRUCTURE/SITE INFO	WATION FORM	
	CALION		ma Net Dinal 27 Int	
7 범	5	Street Address: 438 M. Main	Plat PLS Block 23 Lot Name of Structure: —	
, ICUK	141	Present Owner: Don Millicam	Original Owner:	
SIGNI	DENTI	Owner Address: Vannal, Mt.	Original omici.	
00	-	Date of Construction: co. 1900 - F	Zemodeled in 197.	3-74
· 불		Present Use: Single family residential	Public Industrial .	Wallet
)13 113	ES ES	Multi-fimily residential	Comercial Y Vacant	
'i⊃ );÷		Agricultural	Park	
)ıs	cojibirrioii/USE	Original Use: Commercial Clandy	Future Planned Use: Som	J Downson
16	e e	Adjacent Land Uses Commercial	Occupants: Can 19	Rostament
)17	Ö	Building Condition:		
$\mathcal{E}_1$		Integrity: 1 X 2 3		
<u>) 19</u>		Bibliographical References: (books, articles, reco	rds, interviews, old photographs and gaps,	(etc.)
)		La	grossen Kocorgn, ann	mmerconnig
ر م	ate.	Couranne, Loobville, tet.	11t 1900 \$ 1907	
<i>ጋ</i> ጎ ' '	eltration	2) Sanborn Map, Para Lie	mmer, March 7, 197	8
) )	DOCUM	2 To the second of the second	Buch + nan McPo	Zin mara 8.
o O	2		Parrow - 6	
0		1978.		
0	1 2	SLIDES	Black & WHITE PHOTOGRAPHS	77
O	PHOTO	Date of slides Ort. 1977 Views: Front X Side Rear Other	Views: Front X Side	RearOther
0	a. c		MAY 'es 1978 Areas of	Significance
O		Category: District	Avri	iginal Americans culture
0		Molti-Resoure	X Arch	itecture
0	_	Significance: Significance: X Contributory		unication
0	O	Not Contributory	Educ	ervation ation oitation/Settlement
0	MASSTETCATTON	Register Status: Lanchark National	Indu	ortacion/Sectionent Stry Stary
O	er e	State	₩ Mini	ng prity Groups
Ō	1 45	Potential Tax Reform Act	Pali Rea	itical reation .
0		Funding: Yes No Isk Reions No Type:	Scie	igion ence
O		Public Accessibility: Yes X No Limited	Soc Tra	io-itaznitarian nspórtation
0		Mapped File		
			,	

Architect/Builder: Wanner Building Materials: Work materials

Building Type/Style: Vitting -Restoration Potential: Restoration

Description of structure's physical appearance and significant architectural features

(include additions, alterations, ancillary structures, and landscaping if applicable). The uppartition of the structures four brinds opening the structure of t Core-tuo-one), flanced by six columns. ofta contrappeared ona 1907 map, andies 1973-74 this facade was uneswood during remotaling. also, sometime was doned upper and lower facade. asser judgeth jud bedrald "innotine dostner De . Oursburiel barrag-carotement with

The Victorian style of commercial arealiticature no bessergya yeldiniv at court priming and

this similare.

Statement of Historical Significance: The Attention represents And post of the ritis commercial distinct. Kemodeling Ras emplosized the buildings Victorian detailing. An early (1907) map indicates grittage + sporting served as a condy + sporting goods stone. Records also saw that in the 1940's the lower floor served on the Orange Blossom? E Confectionary, with rooms on the Second floor.

19405 - Orange Bearen Longie. Of Dem on 2nd blee. 1897, Margaretta V. Rogers, 1901, M.V. Rogers to George E. Barton, then sever of tomostrain to etal Commercial & Lavings Banks (Motherson)

2	Q (		D: CONSTRUCTION DATE E: STONIFICANCE	ــــــــــــــــــــــــــــــــــــــ
2	RESEA	C: TOWN  RCHER: Pailip & Violationne	P.C. 294 SITE NO. SU-10-09  Demolition Date:	
3	DATE:	maria 1978		6; N
4-	•			SSO CEN
*		STRUCTURE/SITE INFOR	MATION FORM	
IZ NICE	YFICATION	Street Address: 436 Main  Present Owner: Molva Ataxia	Plat Pcs Block 23 Lot N9 Name of Structure: -	-
STONTE		Owner Address: Hayward, Lol. 94	Original Owner: _	
) (a)		Date of Construction: 20. 1900		
) ië	USE	Present Use: Single family residential	Park Industrial Vacant	01000
),, .	/1101		Future Planned Use:	ľ
)15	orr	Original Use: Lommercial Adjacent Land Uses: Lommercial	Occupants:	t
] (c )17	සි	Building Condition: Hose	"Rosies Delicatesen"	
S.C		Integrity: 1 2 X 3		
Dn		Bibliographical References: (books, articles, record	interviews, old phytographs and maps, (etc.)	1
С	25	Bibliographical References: (books, articles, records)  1) Summit County Rocade  County Country County Rocade  County Country County Rocade  Country Country County Rocade  Country Country County Rocade  Country Country Country Rocade  Cou	2 of assessor Records, sommet	
) 1	ENTANTON	County Courtone Coobille	, Ut.	
ე ე :		2) Sanborn Maps, Para L	A 1 1 1 1 1 1 1 1 1 1 1 1 1 1 1 1 1 1 1	
D D	DOCUM			
O	Ä			
0			BLACK & WHITE PHOTOGRAPHS .	
0	220	Date of slides Octo 1977	Date of Pintos Oct 1977	
0	PHOTO	Views: Front Side Rear Other	Views: Front X Side Rear Other	}
0		Category: District X Building	Areas of Significance	
0		Site Malti-Russus	Aboriginal Americans Agriculture	
0			Architecture The Arts Commerce	
Ο	i i	Contributory	Y 5 1978	
0	ATY	Register Status:	Education Exploitation/Settlement	_
0	110	Landmark National State	Industry Military	
O	CLASSIFICATION	Century	Hining Hinority Groups Folitical	· _
0	V1.5	Funding: Yes No Tax Reform Act Type:	Recreation Religion Science	<b>-</b>
0	70114	Public Accessibility: Yes 🗶 No Limited	Socio-ideanitarian Transportation	•
-	_}	Mapped		

Architect/Builder: Undown

Building Type/Style: Viita

Building Materials: Coods

Restoration Potential: Hoods

Description of structure's physical appearance and significant architectural features

and of tall stive smart years en a brackted cornère. Large diplay window on north with the entrance on south. Above comoanant nevela era contient sitte

grinen naisotel formamos araagga elette all town rommercial architecture.

Statement of Historical Significance: Representative commercial district

Ownership seconds about that in 1902 the property owner was one Kharles H. Deers; and luys 1903 it went to the Henry Wagner Brewing Lo. Residents recall the structure as Oblado

5-10-25 4 Store, with the motto " Wothing over \$1.50"

	Y,	C: TOWN	D: CONSTRUCTION DATE	E: SIGNIFICANCE
٤.	RESEA DATE:	RCHER: Paro of Notationne	P.C.300 SITE NO.SU-	· · ·
3 4 2 2 7 INTERMEDIATION	WIFICATION	Street Address: 434 N. Mains Present Owner: Ronald & Halala &	PlatPcs Block 23 Lot Name of Structure: Roca. Original Owner:	ne Office
A: AREA OF STO	/use ror	Para Line 198  Date of Construction: 1898  Present Use: Single family residential	Park Tribu. Ba  Industrial  Vacant  Park	H: AEGISTER STATUS
);; );; );; );;	CCNDITION	Original Use: Leptona Office Adjacent Land Uses: Lommacial Building Condition: Lood Integrity: 1 2 X 3	Future Planned Use: Low Occupants: Leather	-
) ) ) ) )	BOCUMENTATION	Bibliographical References: (books, articles, record Recorded Reco	2, lit., 1900 +1907 Les 3,10,1898: Oct	
0000	PHOTO RECORD	SLIDES	Black & White Photographs  Date of Photos Oct. 1977  Views: Front X Side	Rear Other
00000000000	P P CLASSIFICATION R	Category: District	Aboris Agrico Agrico Archi The A  Comme Conse Educa Explo Indus Mulit Minim Atinor Polit Recre Relig Sciet Societ	rce nication rvation tion itation/Settlement try ary si ity Groups rical pation pion ke p-idmanitarian
0		Public Accessibility: Yes X No Limited	Tran	sportation

ŧ

Architect/Builder: Richard Klatting

Building Type/Style: Vittoin Restoration Potential:

Building Materials: Building

Description of structure's physical appearance and significant architectural features (include additions, alterations, ancillary structures, and landscaping if applicable)

contact openings (double seminade control); condition control openings (double semination control countries on the first window one four settoned picture windows. The flood, and one strange and she flood. The picture window hower hours attend side.

a primary architectural flature is in the buildings architect, Richard Klotting. Klotting is considered total's foremost architect, having adesigned numerous residences, commercial blocks, as well as parks.

the briefing has recently been sand blasteds

Statement of Historical Significance: The Rocky Intro. Bell Helphone office building stands as dignificant in the obes of communication in a burgeoning mining towns of communication in a burgeoning mining towns the brich structure, built after a devoatating fire in June, 1898, also represented the confidence buy Rocky Intro. Bell purpose having been designed by Kletting. as well as having been designed by Kletting. Bell purposed the property from medical two wilson, when the property from medical two williams.

July, 1898, the structure was extend during destanded—October, 1898, In 1911 mountain the destanded the building. Its use thought and retained the building. Its use

ARCHI

>	Q C		0 0 0 0	D: מאסהערוני	N DATE	:: SIGNIFICACE
1		RCHER: Philip & Motarian March 1978	~~	P.C. 293	Demolition Da	
13	DATE:	WW WAS CONTROL			·	LW
) <del>4-</del> _	·			, .		n use
)s _		STRUCTURE	/SITE INFORM	TICH FOR		rii en e e e e
) 4	X .			Die+ Cer R	lock 23 LotN	7-58
)ı , <u>Ş</u> ,	5	Street Address: 430 n. MA	مدور	Name of Str	·	1=0
) SITI	TITE	Present Owner: Eugene a.	المحمد	Original Ow		
STON	Hand Hand	Owner Address: Poule Lity	+1.Ltt.			=
្រ ) ន		Date of Construction: 1898				EG.
)。" (·含	ŀ	Present Use: Single family residential		ublic	Industrial	— SIER
) <sub>13</sub>	띯	Multi-family residential Agricultural		Park	Vacant	טואוט
)#·	rrxon/use			Future Plan	and Use:	
Dis	121	Original Use: Lommering C.	Joseph Re	Occupants:	lied osciloman	veral f
) i.	atto	Mujaccite hand do to John Miles	ine	<del>-</del>	<u>د</u>	- [
717		Building Condition:			ma Lever	
) iš		Integrity: 1 23_			Restaurant	
019	1	Bibliographical References: (books	, articles, records	, interviews, old pr	notographs and mans, etc	ا د سسد
0	=	- 11 dumint tourity	recorder.			
0	Ark	2) Lower map	s. Para	المثلا يتخ	100 -1907.	
Ö.		2) London Map 3) Le Porte, Record 4) "Forth lity, Litali Edition, 1902. Complim	سفحفد ر	Deer 24,1	<b>398.</b>	
0	BOCONE	3) 100 100 1000	The Pas	ty Present	مستسعد"	Jouveney
0	A	Elitima 1902. Complim	ente of	Ago Jones	Karai.	
O.				BLACK & WHITE		
0	0 5	Date of slides Oct. 1977		Date of I	Photos Oct. 1977	
0	PHOTO	Views: Front Side Rear Othe	T	Views: F	ront X Side Re	arOther
0		Category: District X			Areas of Si	enificance -
0		Site			Agricult	
0		Molti-Resoure	/ Milit	1978	Architec The Arts	
0	-	Contributory &			Commence	ation
Ö	CLASSIFICATION	Register Status:			Educatio	
O	TCA	LandwarkNational		:	Industry Mulitary	•
0	SSI	State Century				K Gronds _
0	CI A	Iocal Potential Yes No Ta	x Reform Act		Politic Recreat	ion =
0		Funding: Yes No 1:			Religion Science Socia-H	
O		Public Accessibility: Yes X No	Limited	•	Transpo	rtation
O	Jen and	Mapped File				
	The second lives the second					

Architect/Builder:

Building Type/Style: Y

Building Materials: Restoration Potential: Restoration Potential: Description of structure's physical appearance and significant architectural features

One stary frame, measuring 18 × 65 feet, with flat rook and indented entrance flanked by two display window areas. Atyle in typical of mining town architecture

Statement of Historical Significance: A Lommercial Attuctive, part of the Park lity Commercial districts, briefs efter the fire of 1898, and aiding in the documentation of Hommercial activity in a mining town. est 00:01 mi hatt staribore agard moduodo structure functioned as a drug store, while in 1907 it served as a ligar and news shop. Wort E notecaly, the briefing was later orough by g.E. [ Jankine, proprietors of the "Pop Jenke See Crosm" shop. A sign located on the south side of en sist of obsta sutents act

2	-0		ם: משקדוערון	ON DATE E: STONIFICANCE
3	·····	C: TOWN	P.C. 288A	SITE NO. SU-10-12
12		RCHER: PAIGN & Vistoriamic		Demolition Date:
)3	DATE:	maria 1978		
):-	•			ขา บระ
)5		STRUCTURE/SI	TE INFORMATION FORM	
).4.	ã,			
)7 🔛	5	Street Address: Main		Block 23 Lot 3
) 8	141	Present Owner: Sarafand or Ali	Name of Str	
SIGNIFICANCE	IDENTI PICATION	Owner Address: Miletin By 80	Original O	
) b	11	Post of Construction: 1000	Lea Decombe	Quality-SU-10-13)
Ares C				Industrial
ا جز	딿	Present Use: Single family residential	Cormercial X	Vacant
Э:3 Э#	n A	Agricul anal	Park	
Dis	1.10	Original Use:	Future Plan	nned Use:
716	condition/use	Adjacent Land Uses:	Occupants:	11.0
017	3	Building Condition:	II.	Wilettie Staliano Restaurant"
Ois	AV *	Integrity: 1 2 3		Kestawant"
019		Bibliographical References: (books, ar	ricles records interviews old p	notographs and maps, etc.)
0		Bibliographical References: (W.S. a.		
0	BOCUMENTATION			
0	N AT		ing distribution of the second se	
0			•	
O	) g			
0				
0.	_ 6	SLIDES	BLACK & WHITE	Photos Oct. 1977
0	PHOTO	Date of Slides Oct 1977 Views: Front Side Rear Other	Views: 1	Front Side Rear Other
0	a a			Areas of Significance
0		Category: District A		Aboriginal Americans Agriculture
0		Molti-Resource -	MAY 5 1918	Architecture The Arts
0		Significance: Contributory	Will &	Commerce
0	MASSICATION	Not Contributory		Conservation Education
0	, T	Register Status:  Landzark  National		Exploitation/Settlement = Industry Mulitary
0	77.7	State		Mining Minority Groups
0	A A	Iccal Potential Tax Re	form Act	Political Recreation
O	1.	Funding: Yes No Tax Re		Religion Science
0		Public Accessibility: Yes No L	mited	Socio-Humanitarian Transportation
0		Mapped File		
			*	

Building Type/Style: Architect/Builder: Restoration Potential: Building Materials: Description of structure's physical appearance and significant architectural features (include additions, alterations, ancillary structures, and landscaping if applicable) Statement of Historical Significance:

Architect/Builder: Un Anoism

Building Type/Style: Vittorian.

Building Materials: Wood

Restoration Potential:

e 🖟 Line (Legisle et et et et et et e

Description of structure's physical appearance and significant architectural features (include additions, alterations, ancillary structures, and landscaping if applicable)

One story framewith nu-dap and mother siding; and folse front with a constable block found thon. Gereathetwooly, in Rooping with mining. town remeded and the a second colored againego crobain grota borosed totte mi (novonarem Blave been modified, and in 1907 the brieding Eraden wood pores extending to the sidewalls.

Statement of Historical Significance: Contribution to the Roch tity commercial district as a commercial structure built after the 1898 fire.

calibration property owned lay Charles M. Wilson, 1898, and In 1907-05 to Miss. mary E. Parton. Map references indicate that
the building served as a soloon in 1900 having
been enlarged in 1907 (including a basement).
Jote 1920s, purchased by streeting, sold to

Dr. H.J. Lordin.

		C: TC/N		
		RCHER: Paioint Marianie Marca 1978	P.C. 286 SITE No. SU-10-14  Demolition Date:	
3	DATE	1710000 1718	· · · · · · · · · · · · · · · · · · ·	2
4				asu a
۶.	·	STRUCTURE/STIE IN	FORMATION FORM	
	rre		Plat Pcs Block 23 Lot 1-2	
NCE .	2	Street Address: An. 400 moins		
SIGNIFICA	DENTA	Owner Address: 157 do. 8th.	Original Owner: —	
A OF		Date of Construction: (900-0)		T R
A CE	,	Present Use: Single family residential	Polic Industrial	GIST
) <sub>13</sub>	1SE	Multi-family residential	Compercial X Vacant	R STA
) j.	ogroter voly/use	Agricultural	Park	S
)ıs	III	Original Use: Lommercial (Soloon		
) 1tm	o (T)	Adjacent Land Uses: Lommerica	Occupants: "Cafe Ritz"	H: 0
)17.		Building Condition:		120
81(		Integrity: 1 2 x 3		) A
)11		Bibliographical References: (books, articles, r	records, interviews, old photographs and maps, (etc.)	+
). · ·	75	1) Summit County Record	records, interviews, old photographs and maps, (etc.)  Les + Alexander Recording Allemania  "Lit.  Lit. 1900 + 1907	
<b>)</b>	I.V.	2) Landoin maps, Park	Cay, Ut., 1900+1907.	
5	日			
C	DOCUM			
)				
)	<b>)</b>			
$\gamma$			SLACK & WHITE PHOTOGRAPHS	
) )	mo coro	SLIDES 1 Date of slides Oct. 1977	Date of Fhotos Oct. 1977	
C C	PHOTO RECORD		Views: Front X Side Rear Other	
	PHOTO	Date of slides Oct. 1977  Views: Front Side Rear Other  Category: District X	Date of Fhotos Oct 1977  Views: Front X Side Rear Other  Areas of Significance	
Ö O	PHOTO	Date of slides Oct. 1977  Views: Front Side Rear Other  Category: District X  Building Site	Date of Fhotos Oct. 1977  Views: Front X Side Rear Other  Areas of Significance  Aboriginal Americans  Agriculture	
0 0	PHOTO	Date of slides Oct. 1977  Views: Front Side Rear Other  Category: District Ruilding Site  Molfi-Russus  Significance: District Significan	Views: Front X Side Rear Other  Areas of Significance  Aboriginal Americans Agriculture Architecture The Arts	
0 0 0 0		Date of slides Oct. 1977  Views: Front Side Rear Other  Category: District X  Building  Site  Molti-Russau	Views: Front Side Rear Other  Areas of Significance  Aboriginal Americans Agriculture  Architecture	
0 0 0 0 0 0		Views: Front Side Rear Other  Category: District Ruilding Site  Malfi-Russu  Contributory X	Views: Front Side Rear Other  Areas of Significance  Aboriginal Americans Agriculture Architecture The Arts Commence Communication Conservation Education Exploitation/Settlement	
0 0 0 0 0 0 0		Date of slides Oct. 1977  Views: Front Side Rear Other  Category: District Ruilding Site  Molfi-Russu  Contributory Not Contributory  Register Status:  Landmark  National  State	Views: Front Side Rear Other  Areas of Significance  Aboriginal Americans  Agriculture  Architecture  The Arts  Commerce  Comm	
000000000		Views: Front Side Rear Other  Category: District Building Site  Molfi-Riseau  Significance: Contributory X  Not Contributory  Register Status:  Landmark National State Century Local	Views: Front Side Rear Other  Areas of Significance  Aboriginal Americans Agriculture Architecture The Arts Commerce Communication Conservation Education Exploitation/Settlement Industry Military Mining Mining Mining	
0000000000	CLASSIFICATION RECORD	Views: Front Side Rear Other  Category: District Ruilding Site  Mulding Site  Multi-Russia  Contributory Not Contributory  Register Status:  Landmark  National State  Century  Local  Potential  Funding: Yes No Tax Reform Act	Views: Front Side Rear Other  Areas of Significance  Aboriginal Americans Agriculture Architecture The Arts  Commerce Communication Conservation Education Exploitation/Settlement Industry Mulitary Mulitary Mining Minority Groups Folitical Recreation Religion	
000000000000		Views: Front Side Rear Other  Category: District Ruilding Site  Mulding Site  Mulding Site  Mulding Site  Mulding Site  Contributory Not Contributory  Register Status:  Landmark  National State  Century  Local Potential Formulation  Funding: Yes No Tax Reform Act  Type:	Views: Front Side Rear Other  Areas of Significance  Aboriginal Americans Agriculture Architecture The Arts Commence Communication Conservation Education Exploitation/Settlement Industry Mulitary Mining Mining Minority Groups Folitical Recreation Religion Science Socio-Humanitarian	
0000000000		Views: Front Side Rear Other  Category: District Ruilding Site  Mulding Site  Multi-Russia  Contributory Not Contributory  Register Status:  Landmark  National State  Century  Local  Potential  Funding: Yes No Tax Reform Act	Views: Front Side Rear Other  Areas of Significance  Aboriginal Americans Agriculture Architecture The Arts Commerce Communication Conservation Education Exploitation/Settlement Industry Mulitary Mining Minority Groups Folitical Recreation Religion Science	

Architect/Builder: Worknown
Building Materials: Bich

Building Type/Style: Victorian - Restoration Potential:

Description of structure's physical appearance and significant architectural features (include additions, alterations, amillary structures, and landscaping if applicable) Remoderal 1962.

affect one opening of the control of the control of the control of the control opening of the control of the co

Statement of Historical Significance: A contribution structure to Para title commercial district - one Duilt affair the greatifical 1898.

Destrata indicate that the building on lots 1+2 went to P. + C. of itspatich in 1900. a 1900 map shows a saloon and coller shop on the site. By 1907 the saloon building was enlarged and a second setten built of the enlarged and a second setten built of the south with a metal somice commetting the two settens. Both sides functioned as saloons.

Best remembered occupant was Hulbrita. Drug store.

STOTA

)	Q	C: TOWN:	D: CONSTRUCTION DATE E: SIGNIFICANCE
	RESE/	RCHER: Pailip 4. Votationnie	SITE NO. SU-10-15
٤	DATE		Demolition Date:
3 4-		· .	TYAD C
5		STRUCTURE/SITE IN	FORMATION FORM
٠٤	HOI		
17: . [3]	5	Street Address: 368 No. Main	
SIGNIFICA	DENTIF	Owner Address: 2311 Lonnacticut O	Original Owner:
ib id		Date of Construction: La. 1907	, REG
) 'A'	USE	Present Use: Single family residential	Public Industrial ST Commercial Vacant ST
);;		Agricultural	Park
)15	oyipirrion	Original Use: Lommercial	Future Planned Use: Nommercial
110	8	Adjacent Land Uses Lommerical Building Condition:	Occupants:
)17 )18		Integrity: 1 2 X 3	
)13			4
)		Bibliographical References: (books, articles, r	and the second with the second
<u>)</u> ~	ioit		
ر م ر	ENTA	2) Landon Mapa, Par	1 mil 1 mil 1 1 1 1 1 1 1 1 1 1 1 1 1 1 1 1 1 1 1
5	MOCENT	3) "Park City, Lotal. The	Part, Present, Lutture. "Louveneur
C	B	Estition, 1902. compliments	of the talk Record.
C			BLACK & WHITE PHOTOGRAPHS .
) )	PHOTO RECORD	SLIDES	Date of Photos Oct. 1977
o O	움필	Views: Front Side Rear Other	Views: Front Side Rear Other
С		Category: District X Building	Areas of Significance Aboriginal Americans
9		Site Multi-Resource	MAY D Agriculture Architecture
0		Significance: Contributory	The Arts Commerce Communication
0	I SOL	Not Contributory Register Status:	Conservation Education
O	CLASSIFICATION	Landmark National	Exploitation/Settlement Industry Mulitary
0.4	SSI	State Century Local	Mining Hinority Groups
0	CLA	Funding: Yes No Tax Reform Act	Political Recreation
0		Type:	Religion Science Socio-Humanitarian
0		Public Accessibility: Yes No Limited	Transportation
	1		

Architect/Builder: Junganian

Building Type/Style:

Building Materials: Buch

Restoration Potential: Handi

Description of structure's physical appearance and significant architectural features (include additions, alterations, ancillary structures, and landscaping if applicable)

One stary studens, face bisch walls was a flat rook. The upper facade contains a hadangular space, for the business" name which is subounding by protuding brica. Word. On the south end of the structure is a state leading to a lower land that Elevisins a restaurant. Originally the Inteling had a pouce, but now that is modified by a partial extension off the front watering is considered sache saingles.

Statement of Historical Significance: The structure adds to Para tities commercial district, especially that it dates from slowt 1907 and illustrates the trand of post-fire building from wood to المعتدي.

the state of the same that in 1898 the property was granted to John J. Kearns, trustee, big the Elanciant Order of United Workman Hall associa Etwow, In 1899 it went to J. C. Weiler Lumber 20, to Henry Shields; then to Mary M. Kondon in 1901, and in 1904 from allest # Laher to

Additionally, a 1900 map shows the side only as a foundation, left from the 1898 fire. In 1907 the building appears on the site us a commercial enterprise - that of Julius Frankel, owner of a men & longs elothing store, and well known Park lity merchant.

)	o õ	0 0 0 0 0 0 0 0 0 0 0 0 0 0 0 0 0	D: CONSTRUCTION DATE E: SIGNIFICANCE
3		CHER: Philip of Notationne	P. C. 283 SITE NO. SU-10-16
) z	DATE:	marca 1978	Demolition Date:
)3	DAI		
)4-			-rou =004
)5		STRUCTURE/SITE INFORMAT	ILLY FOR
) 6	CATTO	2 - 1 - 2 - 2 - 2 - 2	Plat PCS Block 22 Lot 14
77		Piteer yaaras. Oo - L. 1401 1.	Name of Structure:
) SIFIC	121	Present Owner: Jon Winte	Original Owner: —
) SIG	IDENTA	Owner Address: Para City Ut.	
្គ ទ	I	Date of Construction: co. 1907	
ج. C	1 -	Liegette ope. Studie marth leatesurer Tra	olic Industrial Vacant Vacant
Dia	ASD/	Will C-Laulity Lealings	Irk,
4:C	TOIL		Future Planned Use: Lommerica
O15	1 200	Original Use: Commercial Adjacent Land Uses: Commercial	O
O17	2	Building Condition: Lord Detail	" godt ted stenedo"
Ois	3 1	Integrity: 1 2 X 3	"Ever geone is affings"
019	1 1.		and more and more and mans (etc.).
0		Bibliographical References: (books, articles, records, i	1,000
0	HOTICAL	continue de consider	27 let.
O :	1 -2 1	2) Danboin maps, Park	, we., 1900 4.407.
0	DOCUME		
0	DOC		
Ö			
0	e	SLIDES	Date of Photos Oct. 1977
O	PHOTO RECORD	Date of slides Oct. 1977  Views: Front X Side Rear Other	Views: Front Y Side Rear Other
0	P		Areas of Significance
		Building	Aboriginal Americans  Agriculture
0		Molti-Resours MA	Architecture The Arts
0		Significance: Contributory X	Commerce Communication
0	OI.	Register Status:	Conservation  Education  Exploitation/Settlement
O	TCA	Landnark	Industry Military
Ö	CLASSIFICATION	State Century	Mining Windrity Groups
O	CLA	Funding: Yes No Tax Reform Act	Folitical Recreation Religion
O		Type:	Science Socio-Heranitarian
0		Public Accessibility: Yes X No Limited	Transportation
0	Į	Mapped File	

Building Type/Style: Vittimian Architect/Builder: Junhnown Building Materials: Wood

Restoration Potential: Pandle Description of structure's physical appearance and significant architectural features

(include additions, alterations, ancillary structures, and landscaping if applicable)

the front - a become story added with South bond - with book sout substance as a second sout still sout sout second as a substance as windows.

The building has been remodled and somewhat altered but nevertheless fits into the style of mining town commercial webiteture. Originally, the building had a pouce attached it is a structure (maple Hall) on the North, Deus odditions (no dote) have been solded to the southwest. The second story has also been added.

Statement of Historical Significance: Also sontilutous to Peracitys main commercial district Records + maps illustrate that nostructure papeased on the site in 1900, but that in 1904 a mostgage on a solven building on the site was transfered to Dan mc Polin, operation E 1907 map shows the one stony framebuild-

coorded is so poil

Dan McPolin was a well known local marshaut.

)	o o		D: CONSTRUCTION DATE E: STONIFICANCE
	DESEA	RCHER: Faile of Motationnie	P. C. 282 SITE NO. SU-10-17
2	DATE:	March 1978	Demolition Date:
-3			LW
14-	-		S. S
15.	×	STRUCTURE/SITE IN	ORGANICA FURA
) 6 \7	ori	The same of the sa	Plat PCS Block 22 Lot N-12
ANCE.	FIC	Street Address: 350 Main Present Owner: 122ma Ressign	Name of Structure: L. Odo Rule
) NIFIC	II.I	Owner Address: 5 960 Moral Louis	
> STG	2	S.L.C. Ut. 84121	==
) (g		Date of Construction: 1909	A Part of the second se
) · ~	171	Present Use: Single family residential	Public Industrial 5
)13	/use	Multi-family residential	Park
)#	101	Original Use: Lommercial	Future Planned Use:
)15 )14	Light	Adjacent Land Uses: Commobia	Occupants:
)17	8	Building Condition:	"Pays market"
D18		Integrity: 1 2 X 3	A CONTRACTOR OF THE PROPERTY O
Dia		,	
$\overline{C}$		Bibliographical References: (books, articles, re	Carrottorio tropogramment
С	ioi	Par Chimal Color	22, 200
<b>D</b>	Mration	2) Sanborn Maps, Faraci	ty, Ut., 1900 +1907.
) n	DOCUME	3) was state bagettee	wand Business Divertory
ე ე	ğ	1912-1913, p. 184.	
0		1112-1113) Pilist.	
Ö	0	SLIDES	BLACK & WHITE PHOTOGRAPHS
0	PHOTO RECORD	Date of slides Oct. 1977  Views: Front Side Rear Other	Views: Front Side Rear Other
0	4 5		Areas of Significance
0		Category: District X Building Site	Aboriginal Americans
0		Molti-Resource -	Agriculture Architecture The Arts
0		Significance: Contributory	Commerce Commication
0	No.	Not Contributory	Conservation Education
0	ICAT	Register Status: Landmark National	Exploitation/Settlement Industry
0	SIF	State Century	Military Mining
0	CLASSIFICATION	Local Potential	Political Recreation
0		Funding: Yes No lax Resond ALL Type:	Religion Science
0		Public Accessibility: Yes X No Limited	Socio-Huranitarian Transportation

Architect/Builder: Undnown

Building Type/Style: Communical

Restoration Potential: House

Description of structure's physical appearance and significant architectural features

(include additions, alterations, ancillary structures, and landscaping if applicable)

One story eonorste bridding having aflotingly and a fediment. Window openings have been altood; and anoluminum owning nowexists and front.

**ARCHITECTURE** 

Statement of Historical Significance: Also a rontifluting commercial attricture. This structure functioned as the
folden Rule Store - the early relain of rises
owned by J. C. Penney, and precursor to the
J. C. Penney and Company:

Durie Anown past manager of the company was at P. Brand, who in 1912-1913 managed the

E romesme with W. H. Farther.

1	O O	0 0 0 0 0 0 0 0 0 0 0 0 0 0 0 0 0 0 0 0	D: CONSTRUCTION DATE	E: SIGNIFICANCE
}	1 -	C: TONS	P.C. 279 SITE HO	SU-10-18
3	RESEARC	HER: Paio's 4. Wolatianne		inian Data
2	DATE:	march 1978	Deliot	
13				תאח (
)4-		•	mumrat cath	USE
)'s		STRUCTURE/SITE INFO	KALLUI FORM	
)-	NE I	1.0	Block 22	_ Lot 7-8
)7 🔐	CATTON	treet Address: Main Ather	Plat Structure	authan
	EL D	resent Owner: Library Real Entry	Oniginal Owner:	ella de la
) "	DENTA	wner Address: Run Lity \$4060	Original owier.	Q
) R			•	
Q. C	1 1	ate of Construction: 1926	Tend	ustrial
) . Č	, ,	Present Use: Single family residential		ant
Dia	350,	Agricultural	Park	_
#C	ONDITTON/USE	1 0 140 and	Future Planned Use	c
(Dis	E	Original Use: Commercial (Hasti	Occupants:	tomorphism of
Or	\ \\\\\\\\\\\\\\\\\\\\\\\\\\\\\\\\\\\\	Adjacent Land Uses: Commercial	Occupants:	el thester"
017		Building Condition:	30000	
Ois		Integrity: 1 2_X 3		
019		Bibliographical References: (books, articles, rec	ords, interviews, old photographs a	nd maps,; etc.)
O	1 . 1_			dimmit
0	BOCUNENTAY FOH	County Courtains, Cooline	وي للت.	
0		2) Be Park Record.		
0	밀		•	
0				• •
0				•
0			BLACK & WHITE PHOTOGRASHS	
0	oro	Date of slides Ost 1977	Date of Photos OC	51977
0	PHOTO	Views: Front Side Rear Other	Views: Front	كالمناة فأحضانها وخضاها المهاجي والمساحل والمحاج والمناه والمناط والمناط
O		Category: District X	MAY 5 1978	Areas of Significance
0		Category: District Building	WAL O 193	Aboriginal Americans Agriculture
0		Molti-Resours -	•	Architecture The Arts
0		Significance: Contributory		Commerce Commication
Ò	ક	Not Contributory	•	Conservation Education
0	ATI	Register Status:		Exploitation/Settlement Industry
0	CLASSIFICATION	National State		Military Wining
9	SSI	Century	en de la companya de La companya de la co	Itinority Groups Folitical
0	Cira	Potential Tax Reform Act		Recreation Religion
0		Funding: Yes NO	•	Science Socio-Humanitarian
C	)	Public Accessibility: Yes X No limited _		Transportation
C		Mapped File		
	d			

)

Architect/Builder: Whoman Building Type/Style: The Building Materials Present Building Materials Present Building Materials Present Building Materials Potential: Mostly Description of structure's physical appearance and significant architectural features (include additions, alterations, arcillary structures, and landscaping if applicable)

One story present Lines Structure and Lines

One story pressed brich structure with our fight Egyptions. The Egyptions with a lerousiele mother trace formed with a lerousiele painted structor. Originally the interior son-tained replicas of Egyption artifacts (.I.e., Phasoch butter, etc.).

ARCHITECTU

Statement of Historical Significance: The Egyptian Heater served as the Devery of Peaters which collapsed due to a Reaver snow, and become the list "sound movie" theater in Poul lity. The building was built by John Rugars and records show ownership under the Poul Motion Theater show ownership under the Poul Motion Theater Sompany."

Ita styla senderes the briefing unique

in Para lity

Y		
RESE	ARCHER: Paido of Votationin	P.C. 278 SITE NO. SU- 10-19
DATE	march 1978	Demolition Date:
سييد	STRUCTURE/SITE IN	FORMATION FORM
101		
5	Street Address: 320 Main	PlatPCS Block 22 Lot 5-6
I E	Present Owner: P. R. & Many	Name of Structure: -
1	Owner Address: Accu	Original Owner:'
8	Park tity, ut.	
	Date of Construction: 1900	
re 3	Present Use: Single family residential	Public Industrial
ns.	Multi-family residential	Connercial
) is	Agricultural	Park
ITI	Original Use: Lommanal	Future Planned Use: Commercial
ONDITION/USE	Adjacent Land Uses Lommanua	Occupants Rad Barjo Pizzai
G,	Building Condition:	"Kad Isanjo I wojes
	Integrity: 1 2 💢 3	
	, and the second	•
TLYON	Louising Kousthouse, Kooliille	Hassesson Records, Summit
DOCUMENTANTON	1) demint louity Recorder Louity Kousthouse, Koolville 2) Danborn Mapo, Park	Hassesson Records, Summite ey Ltt., Lity, Ut., 1900 +1907.
DOCA	1) dumint louity Recorder Louity Kousthouse, Koolville 2) Darborn Mapa, Parle K 3) duterier with Lasau 9 1978.	Hassesson Records, Summit
DOCA	1) dennit louity Recorder Louity Kousthouse, Koolville 2) Danborn Mapa, Park L 3) duteriers with Lane 9 1978.	Hassesson Records, Summite ey Ltt. Lity, Let., 1900 +1907. Buch + Nan Werolin, March 8.
DOCA	1) dumint louity Recorder Louity Kousthouse, Koolville 2) Darborn Mapa, Parle K 3) duterier with Lasau 9 1978.	HASSESSON Pacondo, Summite e, Lt., Lity, Let., 1900 +1907. Buck + Nan McPolin, March 8 BLACK & WHITE PHOTOGRAPHS.
PHOTO  DOCUMENTANTON	1) demnit louite Recorder Louise Cousthouse Cooliele 2) Slandom Mapa, Park L 3) districted with Frank 1978.  SLIDES Date of slides Oct 1977 Views: Front Side Rear Other	Hassesson Pacondo, Summet  1 1th.  1 1900 + 1907.  Bush Nan Werolin, Marel 8  BLACK & WHITE PHOTOGRAPHS  Date of Photos Oct 1977  Views: Front & Side Rear Other
DOCA	1) direct fourth Recorder  Louist Courthouse, Lordwill  2) Standown Mapa, Park (  3) direct with Haran (  1978.  SLIDES	HASSESSON Parada, Summet  1 1th.  1 14. 1900 + 1907.  Bull + Nan WePolin, March 8  Black & WHITE PHOTOGRAPHS  Date of Photos Oct. 1977  Views: Front Y Side Rear Other  Areas of Significance
DOCA	1) demnit louity Recorder  Louity Louthouse, Loodwill  2) Alarborn Mapo, Park L  3) Interieur with Frank 1978.  SLIDES Date of slides Oct. 1977  Views: Front Side Rear Other  Category: District X	HASSESSED PROCESSED STATES APPEARS  BLACK & WHITE PHOTOGRAPHS  Date of Photos Oct 1977  Views: Front & Side Rear Other  Areas of Significance  Aboriginal Americans  Agriculture
DOCA	SLIDES Date of slides Oct. 1977 Views: Front X Side Rear Other  Category: District X Building Site Molti-Resona  Significance: Exercise Section of the Significance: Exercise Significance: Exercise Section of the Significan	BLACK & WHITE PHOTOGRAPHS  Date of Photos Oct. 1977  Views: Front Y Side Rear Other  Areas of Significance  Aboriginal Americans Agriculture Architecture The Arts
PHOTO RECORD DOCU	SLIDES Date of slides Oct 1977 Views: Front X Side Rear Other  Category: District X Building Site Melti-Russia.	Areas of Significance  Areas of Significance  Apriculture  Architecture  The Arts  Commerce  Communication
PHOTO RECORD DOCU	Date of slides Oct. 1977 Views: Front Side Rear Other  Category: District Building Site Molti-Risona  Significance: Contributory Not Contributory Register Status:	Areas of Significance  Areas of Significance  Aboriginal Americans  Agriculture  Arts  Conservation  Education
PHOTO RECORD DOCU	SLIDES Date of slides Oct. 1977 Views: Front X Side Rear Other  Category: District X Building Site Molti-Risona  Significance: Contributory X Not Contributory  Register Status: Landmark National	Areas of Significance  Aboriginal Americans Agriculture Architecture The Arts  Comperce Communication Conservation Education Exploitation/Settlement Industry
PHOTO RECORD DOCU	SLIDES  Date of slides OCL 1977  Views: Front X Side Rear Other  Category: District X Building Site  Molhi-Risona  Significance: Contributory  Not Contributory  Register Status:  Landmark  National  State  Century	Aboriginal Americans Agriculture Architecture The Arts Commerce Communication Conservation Education Exploitation/Settlement Industry Mulitary Mining
DOCA	SLIDES  Date of slides Oct 1977  Views: Front X Side Rear Other  Category: District A Building Site Molti-Russia  Significance: Contributory Not Contributory Register Status:  Landmark National State Century Local Potential	Areas of Significance  Areas of Significance  Areas of Significance  Aboriginal Americans Agriculture Architecture The Arts  Conservet Conservation Education Education Exploitation/Settlement Industry Military Mining Mi
PHOTO RECORD DOCU	SLIDES Date of slides Oct. 1977 Views: Front Side Rear Other  Category: District Building Site Molti-Russia  Significance: Contributory Not Contributory Register Status:  Landmark National State Century Local	Areas of Significance  Areas of Significance  Architecture The Arts  Commerce  Commication  Conservation  Education  Education  Exploitation/Settlement  Industry  Mining  Minority Groups  Folitical  Recreation  Religion
PHOTO RECORD DOCU	SLIDES  Date of slides Oct 1977  Views: Front X Side Rear Other  Category: District X Building Site Molti-Resource  Significance: Contributory Not Contributory Not Contributory Register Status:  Landmark National State Century Local Funding: Yes No Tax Reform Act Type:	BLACK & WHITE PHOTOGRAPHS  Date of Photos Oct 1977  Views: Front Y Side Rear Other  Areas of Significance  Aboriginal Americans Agriculture Architecture The Arts Commerce Communication Conservation Exploitation/Settlement Industry Mining Minority Groups Folitical Recreation Religion Science Socio-itemanitarian
PHOTO RECORD DOCU	SLIDES Date of slides Oct 1977 Views: Front X Side Rear Other  Category: District Results Building Site Molti-Resource  Contributory Not Contributory Register Status:  Landmark National State Century Local Potential Funding: Yes No Tax Reform Act	Areas of Significance  Aboriginal Americans Agriculture Architecture The Arts Commerce Communication Conservation Education Exploitation/Settlement Industry Mining Minority Groups Folitical Recreation Religion Science

Architect/Builder: Whaten Building Materials: Wood

Building Type/Style: V Lommerical Restoration Potential: Remolecul

Description of structure's physical appearance and significant architectural features (include additions, alterations, ancillary structures, and landscaping if applicable)

One story from with shed stille works. The brilding was semalled in 1963 and tortains on ernste wood comice with ative wood arches on the support facade floride and reparted by woodens pieces. Or "fenced" forthe extends out own the sideralle, supported by four posts. Two entry and done our flanded by four points, always and containing twenty-four paner of glass Commendat out of character from period commercial الاوسنلمانس

Statement of Historical Significance: A contributory, Communication of the Faulta main business جانتكتنفك

Recordandow the land owner in 1899 as Mile. Mary Mc Look, In 1900 the structure housed as soloon in the north Rolf, and a conflictionary war moder att, 7091 gill ibne selom war stiel in existence, while see south holy was المنتو ت

mile danfantts, a Die businesman, is well rembered as the owner of the soloon in later representation of different ethnic groups as muchants in Paul رختي.

) 3	9	C: TOWN  D: CONSTRUCTION DATE  E: SIGNIFICANCE	
)1	RESE	EARCHER: PRINS # Motorianic P.C. 276 SITE NO. SU-10-20	F
)2	DATE		G
)3			MA
)5		STRUCTURE/SITE INFORMATION FORM	שכט ל
) =	ĕ	STRUCTURE THIORESTED FORM	
)7 円	CARTON	Street Address: 303-12 Main Platics Block 22 Lot 34	
SIGNIFICANCE	TIFE	Present Owner: Joseph House Mine of Structure:	
SIGN	DENTIF	Owner Address; Original Owner: - Oalvin young. By 534, Pouls Lity, Lt.	
vies of		Date of Construction: 1926	Ì.
) <del>'</del> \f{\frac{1}{2}}		Present Use: Single family residential Public Industrial	
Dia	USE	Multi-family residential Commercial Vacant	27 077
A(C	GADITION/USE		Š
Dis Ti	ridi	Original Use: Communication Future Planned Use: Communication	L
) n. On	200	Adjacent Land Uses: Commercial Occupants:  Building Condition: Con	1:
)13		Integrity: 1 2 × 3	37.46
On			7.7
D		Bibliographical References: (books, articles, records, interviews, old photographs and mans, etc.)	Γ
0	ENTANTON	Louite Louithouse, Coolièle lit.	
0	2210	2) Laterieu with Bea Kummer, March 7, 1978.	
0	DOCUM	3) dutorien with Llaser Burk & Man Mc Polin, March 8,	
0	ä	1978.	
0			
0 -	PHOTO RECORD	SLIDES BLACK & WHITE PHOTOGRAPHS  Date of slides Oct. 1977  Date of Photos Oct. 1977	
0	PHOTO RECOR	Views: Front Side Rear Other Views: Front Side Rear Other	
0		Category: District Areas of Significance Building	Ť
0		Site Aboriginal Americans Malti-Resource Agriculture	l
Ο.		Significance: The Arts	
0	JO.	Contributory Not Contributory Conservation Conservation	l
0.	ICAT	Register Status: Education Exploitation/Settlement	-
Ô	CLASSIFICATION	National Industry State Mulitary Century Mining	
0	CLA	Local Potential Political	
0.		Funding: Yes No Tax Reform Act Recreation Religion Science	-
0		Public Accessibility: Yes X No Limited Socio-Humanitarian Transportation	-
		Mapped File	F
ì			

Architect/Builder: Junganowa

Building Type/Style: Lownward

Building Materials: Building

Restoration Potential:

Description of structure's physical appearance and significant architectural features (include additions, alterations, ancillary structures, and landscaping if applicable)

-- askis discharge and post-baid grotecouts flat hoof. Concrete hereway over the fire upon story winder openings. The central entrance is flanded en eiter side buj four eiget-pared

Statement of Historical Significance: A latin period communical structure, happasenting their clines fication of Auga buildings on Park City's main estration.

Ownership in 1925 was little as Dominis Eliseomor, en Italian; and also illustrates the presence of various ethnic groups in Park lity.

	C: TOWN		De anni	
	EARCHER: TO		P.C. 275 A SITE NO. SU-10-2	1
DATI	E: YY	1978	Demolition Date:	
	-	,		
		emulement lem	E INFORMATION FORM	Ē
3	•	SIRUCIAKE/SII	E IMPOSSITION FOR	
FICATION	Street Addre	se: 3 - 1. 3aa-	PlatPCS Block 22 Lot 1-2	
7		ss: 304 main		
DENT		s: Davisa theo	Original Owner: —	
	Owner Addres	90 motherede"	, Bx 497, Passility, let	• •
•	Date of Const	truction: La 1900		·
-,	Present Use:	Single family residential	Public Industrial	
SE		Multi-family residential	Commercial X Vacant	
S S		Agricultural	Park	
ONDITION/USE	Original Use:	commence Labol	Future Planned Use:	0
O. C.	Adjacent Land	d Uses: Biogonalau)	Occupants:	عب
S	Building Cond	lition: Loss	"the motherode"	
•	Integrity:	1 2 🔀 3	"B-G Lustoms Ecotos	. 4
TATOR.	Bibliographic	mit Lounty Rec	les, records, interviews, old photographs and maps, etc.)  Les techniques to the condense of t	
DOCUMENTATION	Bibliographic  () Sum  Louis 1  2) San	mit Lounty Rec	les, records, interviews, old photographs and maps, etc.)  pulse + Assession Records, dumna  wille, Ut.,  Land 1900-1907	
	Bibliographic  () Sum  Loumby L  2) Lan	mit Louty Recourty Recourt Court Court ouse, Loal Born Mapo, Pa	les, records, interviews, old photographs and maps, etc.)  Les tecords, interviews, old photographs and maps, etc.)  Les tecords, descended, demandable, demandabl	
DOCE	Bibliographic  1) dry  2) Lan  3) dry	mit Louty Recounty Recount Court Cou	les, records, interviews, old photographs and maps,: etc.)  Les tables of Records, dumn  ville, Ut.,  Later 1900-1907  Exercise White PHOTOGRAPHS.	
DOCE	Bibliographic  1) dry  2) Lan  3) dry	mit Louty Recounty Recount Court Court Court Recounty Recount Recounty Reco	les, records, interviews, old photographs and maps, etc.)  Les & Assessed Records, Shaper  Litty, Lettin, 1900-1907  Exercises, March 7, 1978.  BLACK & WHITE PHOTOGRAPHS  Date of Photos Octo. 1977	
DOCE	Bibliographic  County	mit County Recounty Recount Count County Cool Cool Cool Cool Cool Cool Cool Coo	les, records, interviews, old photographs and maps, etc.)  All Assess of Percords, diving wills, Ut., 1900-1907  Exercised, March 7, 1978.  BLACK & WHITE PHOTOGRAPHS  Date of Photos Oct. 1977  Views: Front X Side Rear Othe	
DOCE	Bibliographic  () Sum  (2) Som  (3) Shipes  Date of slides (1) Views: Front  (Category: If the state of the s	Det 1977  Side Rear Other	BLACK 5 WHITE PHOTOGRAPHS  Date of Photos Oct 1977  Views: Front X Side Rear Othe  Areas of Significance	· ·
DOCE	Bibliographic  () Arm  (2) Jon  (3) Jon  (5) Jon  (6) Views: Front  (6) Category:  (7) Category:  (8) Category:	Jet 1977  Side Rear Other	BLACK 5 WHITE PHOTOGRAPHS  Date of Photos Oct 1977  Views: Front X Side Rear Othe  Areas of Significance  Apriculture	· ·
	Bibliographic  County  County  County  County  County  County  County  SLIDES  Date of slides  Views: Front  Category:  Significance:	Det 1977  Side Rear Other  District Anilding  Site  Welti-Resoure	BLACK & WHITE PHOTOGRAPHS  Date of Photos Oct.  Views: Front X Side Rear Othe  Areas of Significance  Apriculture  Architecture  The Arts	· ·
PHOTO BOCUI	Bibliographic  County  County  County  County  County  SLIDES  Date of slides  Views: Front  Category:  Significance:	Jet 1977  Side Rear Other  District A  Shilding  Site  Multi-Resoure	BLACK & WHITE PHOTOGRAPHS  Date of Photos Oct 1977  Views: Front X Side Rear Othe  Areas of Significance  Apriculture  Arts Commerce  Communication	· ·
PHOTO BOCUI	Bibliographic  Category:  Register Status:	Det 1977  Side Rear Other  Ontributory & your Contributory	BLACK & WHITE PHOTOGRAPHS  Date of Photos Oct 1977  Views: Front X Side Rear Othe  Apriculture  Apriculture  Apriculture  Areas of Significance  Apriculture  Areas  Commerce  Commerce  Commerce  Conservation  Education	is .
PHOTO BOCUI	Bibliographic  () Arm  (2) Jon  (3) Jon  (3) Jon  (5) Jon  (6) Views: Front  (7) Category:  (8) Significance:  (8) Register Status:	Jet 1977  Side Rear Other  Contributory  Vational	BLACK & WHITE PHOTOGRAPHS  Date of Photos Oct. 1977  Views: Front Side Rear Othe  Apriginal American  Apriculture  Architecture  The Arts  Commerce  Communication  Conservation  Exploitation/Settle  Industry	is .
PHOTO BOCUI	Bibliographic  () Arm  (2) Jon  (3) Jon  (3) Jon  (4) SLIDES  Date of slides (1) Views: Front  Category: In the series of the se	Jet 1977  Side Rear Other  Contributory  Vot Contributory  Landmark  Vational  State  Century	BLACK & WHITE PHOTOGRAPHS  Date of Photos October 1977  Views: Front Side Rear Othe  Apriculture  Architecture  The Arts  Commence  Commence  Conservation  Education  Exploitation/Settle  Industry  Military  Mining	is .
DOCE	Bibliographic  County  County  County  SLIDES  Date of slides  Views: Front  Category:  Significance:  Register Status:	Det 1977  Side Rear Other  Contributory  Vot Contributory  Landmark Vational State  Century  Local Potential	BLACK & WHITE PHOTOGRAPHS  Date of Photos Oct 1977  Views: Front Side Rear Othe  Aboriginal American Agriculture Architecture The Arts Commerce Commication Conservation Education Exploitation/Settle Industry Mulitary Mining Alinority Groups Folitical	is .
PHOTO BOCUI	Bibliographic  County  County  County  SLIDES  Date of slides  Views: Front  Category:  Significance:  Register Status:  Funding:	Det 1977  Side Rear Other  Contributory  Vot Contributory  Vational  State  Century  Local	BLACK 5 WHITE PHOTOGRAPHS  Date of Photos Oct. 1977  Views: Front Side Rear Othe  Areas of Significance  Aboriginal American Agriculture Architecture The Arts Commerce Comminication Conservation Education Exploitation/Settle Industry Mining Minority Groups Political Recreation Religion	is .
PHOTO BOCUI	Bibliographic  (1) Arm  (2) Arm  (3) Arm  (3) Arm  (4) SLIDES  Date of slides  Views: Front  Category:  Significance:  Register Status:  Funding:	Det 1977  Side Rear Other  Contributory  Wort Contributory  Landmark Vactional  Contributory  Local  Potential  Fores  No	les, records, interviews, old photographs and maps, etc.)  Low Lasses of Records, Characteristic May 1978.  BLACK 5 WHITE PHOTOGRAPHS  Date of Photos Oct. 1977  Views: Front Side Rear Sthe  Areas of Significance  Apriculture  Architecture  The Arts  Commerce  Conservation  Education  Exploitation/Settle  Industry  Mining  Mi	is .

Architect/Builder: Unhansun

Building Type/Style: Victorian -

Building Materials: Wood

Restoration Potential:

Description of structure's physical appearance and significant architectural features

One story frame with a folice front (golderfor duos entron set no eno, assumtes outs, Laparated by piers. again, typical of ining

town commercial structures.

Statement of Historical Significance: Significant as a parish وه ۱ ه ۹۶ مند الله م

The building in 1900 and 1907 functioned de a soloons; and in 1900 the northwest come homed a borber shop (now a summe leather

Ownership was seconded to Daniel McPolin (bottle words owner) in 1902; sold ata tax sale in 1921; and in 1936 picked up by Joan Daviel, when it became "offe Evill." David, a douth blow, represented yet another etanic group in Paul lity.

) 3	Ŷ	O O O O O O O O O O O O O O O O O O O			
)3	RESEARCHER: PRIO 4 VOIDION SITE NO. SU-10- DATE: March 1978  Demolition Date:				
O C C C C C C C C C C C C C C C C C C C	IDENTIFICATION	STRUCTURE/SITE INFORMATION FORM  Street Address: 268 main PlatPCS Block 21 Lot 16  Present Owner: Always & Young St. Name of Structure:  Owner Address: Margaret Miacoma Original Owner: "Pashanda Naco"	ND USE		
O O O O O O O O O O O O SIG	ONDITION/USE IDE	Date of Construction: 20.1898  Present Use: Single family residential Public Industrial Vacant Agricultural Park  Original Use: Commercial Future Planned Use: Commercial	college Maicions		
017 018 019	ineo.	Adjacent Land Uses: Communical Occupants: Description Occupants: Description Occupants: Polyments Occupants Occupants: Polyments Occupants O	TI CATEGORY		
000000	DOCUMENTATION	Bibliographical References: (books, articles, records, interviews, old photographs and maps, etc.)  1) Summit Loweth Records & Assessance Records, Allement Loweth Loweth Land Land Records, Mark Land Land Land Land Land Land Land Land			
000	PHOTO RECORD	SLIDES   SLACK & WHITE PHOTOGRAPHS    Date of slides Oct 1977   Date of Photos Oct 1977  Views: Front Side Rear Other   Views: Front Side Rear Other	. d		
0000000000	CLASSIFICATION	Category: District Mailding Site Aboriginal Americans Agriculture Agriculture Agriculture Architecture The Arts  Contributory Communication Conservation  Register Status: Endmark National State Century Local Potential Century Type:  Funding: Yes No Tax Reform Act Public Accessibility: Yes No Limited Accessibility: Yes No Limited Accessibility: Yes No Limited Aboriginal Americans Advances of Significance Aboriginal Americans Advances of Significance Aboriginal Americans Agriculture Agriculture Agriculture Architecture The Arts Communication Conservation Conservation Education Exploitation/Settlement Industry Mining Mining Mining Advances Agriculture Agriculture Architecture The Arts Communication Conservation Conservation Exploitation Settlement Industry Mining M			
0		Mapped File	L		

Architect/Builder: Unbnown
Building Materials: Wood

Building Type/Style: Notice Hace Restoration Potential: Hood

Description of structure's physical appearance and significant architectural features (include additions, alterations, ancillary structures, and landscaping if applicable)

dure stary gold frame with folse front, and shuminum sidings as a result of heart remodeling. The facal has a small golded heater on the rental upper potton. Assitus have also been added (out of classitus), with aluminum window frames. Brief faing on in about 1950s.

Statement of Historical Significance: of this structure represents
a remaining dance half, best Ansun as
Rasboul's Hall; and aids in the documentation
as Para ling social life.

Many socials were held at Rasband's Hall. Organizations like the Ellis Much held dance there prior to the brieding of their own solls.

HISTORY

Alestrat - ADUW Hall Cersoe. Lo Z. W. Lawie, -John a. Machund. John J. Keem, Truste, 1897 - Diew d in zone ob Keem, 1895, Deef. Herry Lhelde , 1599, Julius Frankel, Juc, 1923

ь	1	C: TOWN D: CONSTRUCTION DATE
1 2	RESE DATE	EARCHER: Paioi p 24: Y Demolition Date: Demolition Date:
13	-	C C C C C C C C C C C C C C C C C C C
15	. ===	STRUCTURE/SITE INFORMATION FORM
)7 ( E	CATION	Street Address: 305 main Plat PCS Block 11 Lot 2
STANFICA	DENTER	Owner Address: K. Weyer Original Owner: Bank. 3 203 Upland D., S.L.C. Ut. 8 4109
NEA OF		Date of Construction: \898
) 213 )44	on/use	Present Use: Single family residential Public Industrial Multi-family residential Commercial Vacant Vacant Park
)is	orri(	Original Use: Communical Charles Future Planned Use: Communical
) ru )17	Colli	Adjacent Land Uses Communication:  Building Condition: Excellent  Occupants:  "Mayor dollary"
) is	-	Integrity: 1 X 2 3
)	Taylon	Bibliographical References: (books, articles, records, interviews, old photographs and maps, etc.)  1) Summit Louity Rocardord Assessar Rocards, education Courthouse, Louiside, 1tt.  2) Southour Maps, Park Lity, Let., 1900 + 1907.
)	Ö	3) 200 Para Record, July 2, 1898; August 13, 1898;
) )	מסכו	October 29, 1898. Without Site, Ittal. & Pact, Pleasent, France. "alouvenier Colition, 1902. Compliments of the Park Record.
) )	PHOTO RECORD	SLIDES   BLACK & WHITE PROTOGRAPHS   Date of Slides Oct 1977   Date of Photos Oct 1977   Views: Front X Side Rear Other   Views: Front X Side Rear Other   Cher
)		Category: District Areas of Significance Building
) )		Site  Malia-Russus  Significance:  Significance:  MAV 5 1978  Apriculture  Architecture  The Arts  Contributory
) )	CLASSIFICATION	Not Contributory  Register Status:  Landwark  Communication  Conservation  Education  Exploitation/Settlement
) )	ASSIFI	National Industry State Mulitary Century Mining Local Minority Groups
) 5	ยี	Potential Political Political Funding: Yes No Tax Reform Act Recreation Type: Religion
Э ···   Э		Public Accessibility: Yes X No Limited Socio-Humanitarian Transportation
: }		

Architect/Builder: Land. Hale Building Materials: Brich

Building Type/Style: Restoration Potential: Cheelleuit

Description of structure's physical appearance and significant architectural features (include additions, alterations, antillary structures, and landscaping if applicable)

stand wind autita assel beeserg geroter and. Dried cornice, glat rook. Her facale contains six Caralo bariata betititalis sona steined alaca). Two of the weles, one on the south and one on the north, cover entry ways. The building was, and is, divided into two sections into Etrovios. Originally, the front was along with france plate gloss. The foundation is constructed from store.

Statement of Historical Significance: 12. First National Bond and Librar King Mining Co. block represented one of the first brie structures buiet apari the 1898 fire. In - Dued alt still lettersoas at gulblind ailt, mitalba. ing, mining, + general business activity of prominent tital mining entraphenus David Ketta En Thomas Kearnes, W.V. Rice, + James Farrell, High Dignificant june 29, 1898 loto 1+2 were given overto E the Silver King mining Co. + the think nothing Bank of Fork lity (chartered in 1891) by Ella E. Hen-Caribbind set no mosel son 8981, tanguant. Graser Consider of the old Nescont House, which was town down July 9, 1898. By november, both concerns une engaged in business in the new Desas.

Architect/Builder: Un Anoun

Building Type/Style: Louisial

Building Materials: Building

Restoration Potential:

Description of structure's physical appearance and significant architectural features (include additions, alterations, ancillary structures, and landscaping if applicable)

duo story flat rod. Upper story extraor has one compaleris son xis out julianole senotes latinas upper entry, and a sement begins about the door, He south services the commercial establishments on the flist floor, while a north entrance, also adanad by a rement heybray, leads to the upper living quarters. The ground level has two entrances; one on adorned by a coment herway, leads to the upper

Statement of Historical Significance: That In Disconsider that saved as medical office for William J. Bardsley, a Pash lity physiam.

The building functioned both as Dr. Bardely's Office and residence. During, bations years in the 1950s, at Park Nitige low also, the E building was vacant; while in 1968 records.

C: TON	
ARCHER PO '0': 4	P.C. 166 SITE NO. SU-10-45
	Demolition Date:
- Arthread	
STRUCTURE	SITE INFORMATION FORM
Street Address: 317 No. M	ain Plat PCS Block 11 Lot 4-5
	Name of Structure:
Owner Address. Waldman	Original Owner: Entroplishments
Box 863 P.	- C. Rite Let.
Date of Construction:	
Danage and II as	
Spidia ramph tealmential —	
Agricultural	Park
Option of White	Protesson Diagnosi Hann
	Future Planned Use:
•	Occupants:
•	
Integrity: 1 2 3	
Bibliographical References: (500%, a	erticles, records, interviews, old photographs and maps, etc.)
•	
	•
SLIDES	BLACK & WHITE PHOTOGRAPHS
Date of slides Oct. 1977	Date of Photos Oct. 11977
Views: Front X Side Rear Other	Views: Front Side Rear Other
Category: District	Areas of Significance
Site	Aborigimal Americans
	Agriculture Architecture
Contributory	The Arts Commerce
	MAY 5 1978 Conservation
Lancark	Education Exploitation/Settlement
State	Industry Mulitary
Century Local	Mining Minority Groups
Potential Tax Re	Form Act Political Recreation
Type:	Religion Science
	The state of the s
Public Accessibility: Yes No Li	Transportation
	Street Address: 317 No. M  Present Owner: Donald + RC Owner Address: Waldmann  Boy 863 Pc  Date of Construction: Con 196  Present Use: Single family residential Multi-family residential Agricultural  Original Use: Adjacent Land Uses: Building Condition: Integrity: 1 2 3  Bibliographical References: (books, a bibliographical References: (books, a bibliographical References: Cooks, a bibliographical References: Cooks

Architect/Builder:

Building Type/Style:

Building Materials:

Restoration Potential:

Description of structure's physical appearance and significant architectural features (include additions, alterations, ancillary structures, and landscaping if applicable)

Statement of Historical Significance:

HISTORY

ARCHITECTURE

<u> </u>	Q					
3		C: TOWN		P.C. 167 51	TE HO_ SU-10-45	A
PE-	SFARCH	ER PROPE You	ianni		Demolition Date:	. 5
1	TE:	Marg 1978				
D:	٠ ساد شار				•	15
	•	•			•	
		S	TRUCTURE/SITE INFO	PATION FORM		
	×					
	St.	מרני	7000100	Platecs Bloc	k 11 Lot 6	Į
ti.	3 St	reet Address: 323	6, man	Name of Struct	aire:	•
3	Pr	esent Owner:	Mary		"Misa allam	}
STONIFICACE	O. O.	Address Day		· Olignma o	II may vocaw	
STC		mer Address.	tu, lut.		• .	-
5	Da	te of Construction:	926	• •		
:론			residential	Public	Industrial	
7		Multi-family	midneil —	Comprehat A	•	
3	2	Agriculumal	*	Park		
+	ᅙ		· · · · · · · · · · · · · · · · · · ·	Future Planne	d Use: Commerce	لكمن
is		riginal Use: Lommo		Occupants:		•
11.	号 A	djacent Land Uses	marina		hangmane.	ges
17	B	uilding Condition:	rode	como	Sandivish &A	way."
13	). <sub>T</sub>	ntegrity: 12	<u>X</u> 3	•	•	
Ì	·					
) 19 🚦						
	B	ibliographical Referen	Ces: (books, articles, re	cords, interviews, old protocol	evila, dumin	<del>خ</del> ر
	.  _	ibliographical Referen	ces: (books, articles, re	cords, interviews, old proto 4. Common P.	eodo, dum	せ
	.  _	1) Lummite Mar	and Sandwille	م معالی ا		*
	.  _	1) Lummite Mar	and Sandwille	م معالی ا		± 1978,
)	HEAT TO	ibliographical Reference  1) Summit Court  Louis Court  2) Anterview with	and Sandwille	م معالی ا		** 1978,
	HEAT TO	1) Lummite Mar	and Sandwille	م معالی ا		æ 1978,
	.  _	1) Lummite Mar	and Sandwille	م معالی ا		** 1978,
	HEAT TO	1) Lummite Mar	and Sandwille	ea + Man Ma	Polin, Marca 8,	** 1978,
	BOCUNEMEATION C	Method Kourthaus Method Kourthaus Me meinsetink (2	and Sandwille	La + Man Ma	Polin, Mores 8,	× 1978,
	DOCUNEATATION C	1) Lummit Mon Muchteness Louis Muchteness Louis Muchtenes	Lookville	BLACK & WHITE FO	Polin, Marca 8,1	4978,
	DOCUNEATATION C	SLIDES	and Sandwille	BLACK & WHITE FO	Polin Marca 8, 1  OTOGRAPHS  OTOGRAPHS  At X Side Rear	Other
	HEAT TO	SLIDES	Lookville	BLACK & WHITE FO	Polin, Marca 8, 1  OTOGRAPHS  OTO OCA 1977  oto Oca 1977  oto Side Rear  Areas of Significa	Other
	DOCUNEATATION C	SLIDES	Lookville	BLACK & WHITE FO	Polin Morea 8, 1000 Oct. 1977  at X Side Rear  Areas of Significa	Other
	DOCUNEATATION C	SLIDES	es Coolville  Hear Steel	BLACK & WHITE FO	Polin Morea 8, 1000 Oct. 1977  at X Side Rear  Agriculture  Architecture	Other
	DOCUNEATATION C	SLIDES	es Coolville  Hear Steel	BLACK & WHITE PRODUCE OF PROVIEWS: Fro	Polin Morea 8, 1000 Oct. 1977  at Side Rear  Areas of Significa  Aboriginal Aber  Agriculture  The Arts  Comerce	Other
	PHOTO DOCUMENTATION RECORD	SLIDES  Date of slides Oct. 1977  Views: Front X Side  Category: District X Building Site Molin-Russau  Significance: Contributory	eatOther	BLACK & WHITE PO	Poli Morea 8, 1000 Oct. 1977  Areas of Signification Agriculture  Architecture  The Arts	Other
	PHOTO DOCUMENTATION RECORD	SLIDES  Date of slides Oct. 1977  Views: Front X Side  Category: Distric: X Building Site Molfin-Russau  Significance: Contributory Not Contributory	eatOther	BLACK & WHITE PRODUCE OF PROVIEWS: Fro	Aportgiral Aber Agriculture Architecture The Arts Conservation Conservation Education	Other
	PHOTO DOCUMENTATION RECORD	SLIDES  Date of slides Oct. 1977  Views: Front X Side  Category: District X Building Site Molin-Russau  Significance: Contributory	eatOther	BLACK & WHITE PRODUCE OF PROVIEWS: Fro	Polim Morea 8, 100000000000000000000000000000000000	Other
	PHOTO DOCUMENTATION RECORD	SLIDES  Date of slides Oct. 1977  Views: Front X Side  Category: District X Building Site Molfi-Russau  Significance: Contributory Not Contributory Not Contributory Not Contributory Not Contributory Not Contributory National	eatOther	BLACK & WHITE PRODUCE OF PROVIEWS: Fro	Polity Works 8, 100 Oct. 1977  Areas of Signification Agriculture Agriculture Architecture The Arts Comerce Committee The Acts Comerce Conservation Exploitation/S Industry Military Mining	Other
	PHOTO DOCUMENTATION RECORD	SLIDES  Date of slides Oct. 1977  Views: Front X Side  Category: District X Building Site Molfit-Russau  Significance: Contributory Not Contributory Not Contributory Not Contributory Not Contributory Not Contributory Not Contributory Contributory Not Contributory Not Contributory Not Contributory Not Contributory Not Contributory Not Contributory National State Century	eatOther	BLACK & WHITE PRODUCE OF PROVIEWS: Fro	Polity Works 8, 1000 Oct. 1977  Areas of Signification Agriculture Architecture The Arts Comerce Commication Conservation Exploitation/S Industry Military Mining M	Other
	PHOTO DOCUMENTATION RECORD	SLIDES	Coolville  Lear_Other	BLACK & WHITE FOR Date of From Wiews: From	Areas of Signification  Aboriginal Americature  Apriculture  Architecture  The Arts  Commerce  Commication  Conservation  Education  Exploitation/S  Industry  Mining  Mining  Mining  Political  Recreation	Other
	DOCUNEATATION C	SLIDES	eatOther	BLACK & WHITE FOR Date of From Wiews: From	Political  Political  Apriculture  Architecture  The Arts  Commerce  Commication  Education  Exploitation/S  Industry  Mining  Minority Group  Political  Recreation  Religion  Science	Other
	PHOTO DOCUMENTATION RECORD	SLIDES	Coolville  Car Other  Tax Reform As	BLACK & WHITE FOR Date of From Wiews: From	Political Recreation Religion Religion Religion Religion Science Science Science Religion Religion Science	Other
	PHOTO DOCUMENTATION RECORD	SLIDES	Coolville  Ceat Other  Tax Reform As  No Limited	BLACK & WHITE FOR Date of From Views: From	Political  Political  Apriculture  Architecture  The Arts  Commerce  Commication  Education  Exploitation/S  Industry  Mining  Minority Group  Political  Recreation  Religion  Science	Other
	PHOTO DOCUMENTATION RECORD	SLIDES	Coolville  Car Other  Tax Reform As	BLACK & WHITE FOR Date of From Views: From	Political Recreation Religion Religion Religion Religion Science Science Science Religion Religion Science	Other

Architect/Builder: Mulhown

Building Type/Style: Commercial
Restoration Potential: Good

Building Materials: Bich Restoration Potential: Blood

Description of structure's physical appearance and significant architectural features

(include additions, alterations, ancillars structures, and landscaping if applicable)

One starty bright thrusture with float hoof. One
industral authorize on the Aouth is floated on the
North Dynadisplay window over coloud several

ARCHITECTURE

Statement of Historical Significance: Alato commercial block constructed in the main district, representing the building that took place on Park Kity's main street during the 1920s.

in one care, and got its fine rugs.

remark

1057- milie Both. Ely

Architect/Builder: Manual Building Materials: Wood

Restoration Potential: Novel

Description of structure's physical appearance and significant architectural features (include additions, alterations, arcillary structures, and landscaping if applicable)

before the witter stock a book out of which a way and the witter with the color stock and with a set of walustered wind and water at walustered as set of settered as set of. Consent set wi assop is exited as set of services and set of. Consent set wi assop is exited as consent and set of set of

building route. In 1907 it was somewhat altered building route. In 1907 it was somewhat altered in Alape, but remained basically the same.

Statement of Historical Significance: Originally adulling, bird after the 1898 fire, and most probably used by muchouts who occupied the building north (and show the same coming).

The exterior appears to have changed little

TOTAL TOTAL

ł		3 4 5 6 7 8 7 8 7 8	D: CONTROLLING BALE
	*****	C: 200X	SITE NO. SU-10-46(2)
	RESEA	RCHER: Pailing Totalismie	
	DATE:	maria 1978	Demolition Date:
,	DATE:	THUSAN	
٤.	•	•	
_		รางบรางจริ/รถ	TZ INFORMATION FORM
	==		
-	1 21	2 =	Plat Block Lot
i 	र्घ ।	Street Address: 357 main	
101	CHTYFI	Present Owner come as place	Original Owner:
) K	[ ]	Owner Address:	Original owner.
) 2	2		
) 百		Date of Construction: Law 1898	
・ <b>え</b> }		Present Use: Single finily residential	Palic Industrial
્ર સ ) <sub>!3</sub>	땅	Multi-family residential	Correction Similar
	3	Agricultural	Park
)# 	0,	Original Use: Commouse ()	Future Planned Use:
)is	opirrron/use	Adjacent Land Uses: Comme	Occupants: Commoncia
) r <b>.</b>	i i	Adjacent Land Uses:	Occupants:  "This do a Shady Place"  Lampi Shadasi
$r_1$		Building Condition:	Landerschafter
81C		Integrity: 1 2	
'nĊ			riches records interviews, old photographs and maps, etc.)
O		Bibliographical References: (books, ar	eticles, records, interviews, old photographs and maps, etc.)  order + Assessor Records, dummits
0	1 5	1) Summit Sounds Har	policies Ut.
0	1 3	Country Courtemal,	رکند ایک ا
-	ENTRANTON	2) Landon Maps, Pe	5. 6 2 may Polin, march 8, 1972.
0			
O	DOCUN	4) Antoniew with BOA	Kummer, Massar 7, 1978.
O			
0	1		BLACK & WHITE PHOTOGRAPHS
O	0 0		The Continue of the continue o
$\sim$	1.12.0	SLIDES O-L 1977	Date of Fhotos
$\circ$	6		Date of Photos Other
0	PHOTO	Views: Front Side Rear Other	Date of Photos Other
: O	PHO	Views: Front Side Rear Other  Category: District X	Date of Photos  Views: Front X Side X Rear Other  Areas of Significance  Aboriginal Abericans
0	PHOT	Date of slides Oct 1977  Views: Front Side Rear Other  Category: District X  Building Site	Date of Photos  Views: Front Side Rear Other  Areas of Significance  Aborngiral Abericana  Agriculture
0		Date of slides Oct 1977  Views: Front Side Rear Other  Category: District Suilding Site  Molfi-Russu	Date of Front Side Rear Other  Views: Front Side Rear Other  Areas of Significance  Aboriginal Americana  Agriculture  Architecture  The Arts
0 0 0		Date of slides Oct. 1977  Views: Front Side Rear Other  Category: District Ruilding Site  Molfi-Russe  Significance: Contributory	Date of Fhoms  Views: Front X Side X Rear Other  Areas of Significance  Aboriginal Abericana  Agriculture  Architecture  The Arts  Commerce  Commication
00000		Date of slides Oct. 1977  Views: Front Side Rear Other  Category: District Ruilding Site  Molfi-Russe  Significance: Contributory	Views: Front Side Rear Other  Views: Front Side Rear Other  Areas of Significance  Aboriginal Abericans  Agriculture  Architecture  The Arts  Commerce  Commerce  Conservation  Education
0 0 0		Date of slides Oct. 1977  Views: Front Side Rear Other  Category: District Ruilding Site  Molfi-Russe  Significance: Contributory	Date of Fhoms  Views: Front Side Rear Other  Areas of Significance  Aboriginal Abericans  Agriculture  Architecture  The Arts  Commerce  Commication  Conservation  Education  Exploitation/Settlement  Industry
00000		Date of slides Oct. 1977  Views: Front Side Rear Other  Category: District Ruilding Site  Molfi-Russe  Significance: Contributory	Views: Front X Side X Rear Other  Views: Front X Side X Rear Other  Areas of Significance  Aboriginal Abericans Agriculture Architecture The Arts Commerce Communication Conservation Education Exploitation/Settlement Industry Mulitary
000000		Date of slides Oct. 1977  Views: Front Side Rear Other  Category: District Ruilding Site  Molfi-Russe  Significance: Contributory	Date of Front X Side X Rear Other  Views: Front X Side X Rear Other  Areas of Significance  Apriculture  Apriculture  Architecture  The Arts  Commerce  Commication  Conservation  Education  Education  Industry  Military  Mining  Mining  Mining
000000		Date of slides Oct.  Views: Front Side Rear Other  Category: District Ruilding Site  Multi-Russe  Contributory Not Contributory  Not Contributory  Register Status:  Landmark  National State  Century  Local  Potential  Tax R	Date of Froms  Views: Front X Side X Rear Other  Areas of Significance  Apriculture  Apriculture  Architecture  The Arts  Commerce  Communication  Conservation  Education  Exploitation/Settlement  Industry  Military  Military  Minority Groups  Folitical  Recreation
00000000		Date of slides Oct.  Views: Front Side Rear Other  Category: District Building Site Molfi-Russu  Contributory Not Contributory Register Status: Landmark National State Century Local	Date of Fhoms  Views: Front X Side X Rear Other  Areas of Significance  Apprignal Adericans  Agriculture  Architecture  The Arts  Commerce  Commication  Conservation  Education  Exploitation/Settlement  Industry  Mining  Mining  Minority Groups  Folitical  Religion  Science
000000000		Date of slides Oct. 1977  Views: Front Side Rear Other  Category: District Ruilding Site  Molfi-Russia  Significance: Contributory  Not Contributory  Register Status:  Landmark  National  State  Century  Local  Potential  Potential  Funding: Yes No Tax R	Date of Fhoms  Views: Front X Side X Rear Other  Areas of Significance  Aboriginal Abericans  Agriculture  Architecture  The Arts  Commerce  Communication  Conservation  Education  Exploitation/Settlement  Industry  Mining  Mining  Minority Groups  Folitical  Recreation  Religion  Science  Socio-Attentiturian
000000000000000000000000000000000000000		Date of slides Oct. 1977  Views: Front Side Rear Other  Category: District Ruilding Site  Molfi-Russia  Significance: Contributory  Not Contributory  Not Contributory  Register Status:  Landmark  National  State  Century  Local  Potential  Funding: Yes No Tax R  Public Accessibility: Yes X No L	Views: Front X Side X Rear Other  Areas of Significance  Aboriginal Abericans  Agriculture  Architecture  The Arts  Commerce  Commication  Conservation  Education  Exploitation/Settlement  Industry  Mulitary  Mining  Mining  Minority Groups  Folitical  Recreation  Religion  Science  Socio-Humanitarian
000000000		Date of slides Oct.  Views: Front Side Rear Other  Category: District Building Site Molfi-Russu  Significance: Contributory Not Contributory Not Contributory  Register Status: Lancmark National State Century Local Potential Funding: Yes No Tax R  Public Accessibility: Yes X No L  Mapped File	Date of Fhoms  Views: Front X Side X Rear Other  Areas of Significance  Aboriginal Abericans  Agriculture  Architecture  The Arts  Commerce  Communication  Conservation  Education  Exploitation/Settlement  Industry  Mining  Mining  Minority Groups  Folitical  Recreation  Religion  Science  Socio-Attentiturian

Architect/Builder: Whanswin

Building Type/Style:

Building Materials: Wood

Restoration Potential:

Description of structure's physical appearance and significant architectural feature≡ (include additions, alterations, ancillary structures, and landscaping if applicable)

due story frame wire sand tyle hoof, and soft some six attenness took sinds book so building to the south. The upper facade has comes soit server; anobring grup selves out has one central display was flanked by two entrances. The south entry "have period. Look, whereas see north entrance, leading evering set been about, changing doors and instradios glass.

Between 1900 and 1907 an addition was adde to the real one section wood and the others stone

Statement of Historical Significance: A contributory commercial respondent to the main street district. Exetta often the 1898 fire, the structure, along with other frame buildings of that time, stands as asymbol of the confidence of menhants in the Poil district.

The building began as a jewelry thous is all speed office. The stone addition, to the stank could Rove functioned as a sofe.

- (	)		D: COSTRU	TEN DATE
	RESEA DATE:	RCHER: Philips Motorian March 1978	in the second	SITE NO. Su-10-47 Demolition Date:
THE RESTORES OF STORES OF STORES	IFI.	Street Address: 359 Wain  Present Owner: Jame of pro Owner Address: (SU-10-46)  Date of Construction: Ca. 18  Present Use: Single family residential Multi-family residential Agricultural  Original Use: Lommanial Condition: Joseph Suilding Condition: Joseph Suildin	Name of S Original  Paris Paris Paris Occupants	Industrial Second Secon
	DOCUMENTATION	County Continouse,	Coolville Itt.  Para City, I	tt., 1900+1907. m Merch 8,1978
	PHOTO		Date	of Photos Oct. 1977 s: Front X Side Rear Other  sreas of Significance
0000000000		Category: District Moulding Site Molin-Resource: Contributory Mot Contributory Not Contributory Register Status: Landmark National State Century Local Fotential Funding: Yes No Tax Type:  Public Accessibility: Yes X No Mapped File	MAY 5 1978  Reform Act  Limited	Aboriginal Americans Agriculture Architecture The Arts  Commerce Commication Conservation Education Exploitation/Settlement Industry Mulitary Mining Mining Minority Groups Political Recreation Religion Science Socio-Ameritarian Transportation
		•		000000000

Architect/Builder: Undnown

Building Type/Style: Victorian

Building Materials: Wood

Restoration Potential: Hack

Description of structure's physical appearance and significant architectural feature (include additions, alterations, ancillary structures,

atwo story frame building with a shed style roof, and wood comice. The upper focade has two evindon openings each having two double hung, windows. The lover facade contains andudente entry way flanded by display windows. Any addition was added Nonetime between 1900 and 1907.

Statement of Historical Significance: Another frame attended est oct abstratta Late 8 1898 give soft water seine sonfidence in the town of Para. Early records indicate that the burling first housed a millimety.

'	C: TOWN	D: CONSTRUCTION DATE	E: SIGNIFICANCE
RESE	EARCHER: Pailie at Notainini	P.C. 178 SITE NO.	50-10-48
DATE			ion Date:
			W. :
	manual of lower KAP		TO USE
¥6	STRUCTURE/STTE IN	FORMALION FUND	
Arr	Street Address: 361-363 No. Mai	₩ PlatPCS Block [ ]	ot 16-17
TOWC:	Present Owner: James W. + Carol		
IENTFICME	Owner Address: C. 15000m	Original Owner: Hodg	son's Danely
5 10 1	Park lity, let,		
Ę I	Date of Construction: \898  Present Use: Single from the midwish		
, E	Fiesellt USE. Single family residential Multi-family residential	Public Industri	<u>al</u>
n/N	Agricul arral	Park	าได้เปร
ondition/use	Original Use: Lommarine Ganel	Future Planned Use: L	ommercial !
axo	Adjacent Land Uses: Communical	Occupants:	н
	Building Condition: Very Stool	"Blooms"	Benearly 13
	Integrity: 1 2 X 3	•	\$ 60 P
	Bibliographical References: (books, articles, rec	tords, interviews, old photographs and mag	s.;etc.)
15	- 1) lumi of lour te Recon	der totasession kee	timule, who a
UMENTATION	Louis Couttone, Koolvil 27 Sanborn Maps, Par	ale, suo.	41907
ENT	3) Interview with Bea		
DOCA	4) Interview with the		
	1978. 5) litale State Gazetter + 1	2 . 10	
		والمراقات والمستودين والمستوان الأمران والمراق والمراوي والمستول والمستوان والمستوان والمستودي والمستوان والمستول والمستوان والمستوان والمستوان والمستوان والمستوان والمستوان وا	18-1919, 1920-1921.
PHOTO RECORD	SLIDES	BLACK & WHITE PHOTOGRAPHS . 2	
PH PH	Views: Front X Side Rear Other	Views: Front X Side X	Rear_Other
	Category: District X Building	Areas (	of Significance
	Site Molti-Resoure	MAY 3 19/9 Agr	riginal Americans Culture
	Significance:	Arc.	litecture Arts
To I	Contributory X Not Contributory	Com-	amication servation
CAT	Register Status:	Exp.	Tation loitation/Settlement
CLASSIFICATION	National State	Indi Mr.1:	itary
LAS	Century Local Potential	Nin Stin Pal	ung Prity Groups itical
J	Funding: Yes No Tax Reform Act	Rec Rel	reation =
	Public Accessibility: Yes X No Limited	Sci.	ence io-Accenitarian
	Mapped File	Tra	nspórtation
7			

Architect/Builder: Manown

Building Type/Style: Victorian
Restoration Potential: Dominarias

Building Materials: Dood

Restoration Potential: Restoration

Description of structure's physical appearance and significant architectural features

(include additions, alterations, ancillary structures, and landscaping if applicable)

Livottory frame with thad style roof and wood coming. The upper level contains two windows openings with an entry way almost in between (the north window opening has been altered). The lower level has an indented entrance (with two doors— originally leading to different sections of the structure). These doors are flanked by display windows.

gge building, har been secentry semodeled and sectored. The wood forch is although extending out further, was sectored from the original. A wooden sailing sussounds. The parch on the upper story.

Statement of Historical Significance: A restored frame Romemercial Significance: A restored frame Romemercial Significance: A restored frame Romemercial Significance: A restored frame Romestate position and the Hodgson's flevely,
a prominent and exclusive shopping area. Who,
litaly the proprietor for many years, was
a well-known. For City merchant.

**ISTUTY** 

		C: TOWN		D: CONSTRUCTION DAT	Ξ	#: STONIFICANCE	F
	RESE DATE	EARCHER: Philipt Notation Example 1978	nie		TE No. <u>SU</u> - Demolition I		6 (
		•					: LWB H
	#	STRUCTURÉ/	SITE INFORMA	TICH FORD			USE &
•	enti pi cati on			<b>-</b>			2(
ANCE	FIC	Street Address: 405 main		Plates Block			2(
NIFIC	HTA	Present Owner: Don L. + Bon Owner Address: William	ine fi.	Name of Structu Original Owner:	Para s	12androff	-(
OF STC	101	% Michael E.	moss, 172	5 n. Pros	pect du	e.#109	<u>π</u> γ(
אובא (		Date of Construction: 191	7 m	luousee, l	Diac. 53	3207	· · · ·
۲	17.1	Present Use: Single family residential		blic V	Industrial	· · ·	RECESTER +
}	sn/ı	Nulti-family residential	_	mercial X	Vacant		STATUS
	CLOY	Original Use: Lommercial	(B = a 2)	Future Planned	lica: (		1
	oybittion/use	Adjacent Land Uses: Commercial		Occupants:	036. <b>0007707</b>	WWC CONS	H-(
7	2	Building Condition:	No.	-	e Estat	z doles!	5 20
3		Integrity: 1 2 X 3	organismos	•		•	6.00
9							12 +
	===	Bibliographical References: (books, a	Recorder	بان ممعمم ال	hs and maps, etc. Roscoudo	.) Summit	=
	Syte	Country Court tours, Me	roleville,	Succe,			1
	UHENKADYON	2) Interview with at	نظر بعيممير.	uch thank	rePolin,	march 81	
		1978.		)	•		
	. 00	3) was Sazatter + B	ر موسسمه	mactory, 19	18-1919.		
į							
	5 88 88 88	SLIDES 1  Date of slides Oct. 1977		Bate of Photos			Ī
	PHOTO RECORD	Views: Front Side Rear Other		Views: Front		r Other	-
		Category: District X Building			Areas of Sign	uficance	Ť
		Site Molti-Resoure -	na i	Y 5 197.	Aboriginal	l Americans	
		Significance: Santa		Y 5 19/0	Architects The Arts		
	.No	Contributory X Not Contributory			Communication Conservation		1
	CAT	Register Status: Landrark	•		Education	ion/Settlement	
	CLASSIFICATION	National			Industry Military	· ·	İ
	LASS	Century Local Potential X			X Mining	Groups	
	Ü		Form Act		Political Recreation Religion	nt `	
			aited .		Science Socio-Ham	anitarian	1.
		Mapped File			Transport	ation	
				00000	0000		1
			, () () () (	1 (1 () () () ()	(4) (1) (1) (	1.11 (1 ( ) (	

Architect/Builder: Muhamourn

Building Type/Style: Lommercial

Building Materials: Buch

Restoration Potential: \_

Description of structure's physical appearance and significant architectural features (include additions, alterations, ancillary structures, and landscaping if applicable)

Leo blood good toll sind grate out decorative comice, both on the upper and midgarade levels. The upper level has four arched And Benittio as strue agained auch detailing following the width of the facade. Below is an indented entrance flanked by two display windows (each containing some 70 hisher, (Damigero est mort beauta -- esalo Bocerns), which is at a state out yell bearalf era court will bearalf era up<del>atai</del>n.

Statement of Historical Significance: A lotar brich business.
block, illustrating the prosperity of the mid-1910s, with the introduction of a new bank in Park aty. The property in question went from Henry Fores, local merchant, in 1916, to John E. durter, to the State Bank of Park lity in 1917. First Security Bank later took over the

Architect/Builder: Unanous

Building Type/Style: Commercial

Building Materials: Building

Restoration Potential:

Description of structure's physical appearance and significant architectural features (include additions, alterations, ancillary structures, and landscaping if applicable)

(abicates) El as) unottibba deira priota outa. hisher griblind smart grates out to at babbo is now your the wird white has the work ai openings on the upper level with an indented porten entrance flomandly display aleas on the ground level.

Statement of Historical Significance: A contributory commercial attractive, representing the addition to a prominent. Para lity saloon.

the frame structure was built in about 1899. In 1904 it went from Morse maranda to James wooks and c. H. Spriggs. Prooks was also the owner of a soloon in Europa E Catinte Mining District ) known as the Oxford, and his ownership of a timilar business in Park City illustrated the commitments some muchants ". sucrot grimm" sucrious "mining towns."

"The Oak" added the addition in 1922. In 1974 Paid tity experienced a fire that destroyed structures in the 2 lots 3-4, block 10, including the frame structure, or rection, of "The Oak."

RESEARCHER: Palipt Make and Demolition Date:  DATE: Wach 1978  STRUCTURE/SITE INFORMATION FORM  Street Address: 421 Yo. Main Plat PCS Block 10 Lot 6  Present Owner: John D. Frandson Original Owner:  Owner Address: 90 Alan D. Frandson Original Owner:  Date of Construction: 1967  Present Use: Single family residential Comercial Vacant Agricultural Park  Original Use: Future Planned Use:  Occupants:  Building Condition:  Integrity: 1 2 3  Bibliographical References: (books, articles, records, interviews, old photographs and, taps, rece.)	)	Q C		D: CONSTRUCTION DATE E: SIGNIFICANCE	F
STRUCTURE/SITE INFORMATION FORM  STRUCTURE/SITE INFORMATION FORM  STRUCTURE/SITE INFORMATION FORM  STRUCTURE/SITE INFORMATION FORM  Fresent Coner: State Address: 421 Yo, Main Plat PCS Block 10 Lot 6  Some Address: Goldan D. Structure:  Owner Address: Goldan D. Structure	à		C: 7001	1. L., 147 SIJE 110. 30-10-307	
STRUCTURE/SITE INNORMATION FORD  Street Address: 421 Yo. Main Plat PCS Block O Lot 6  Present Owner: Louna, Mane of Structure:  Owner Address: 4000 A. Anadrean Original Owner:  366	z		RCHER: The Post of the Parameter of the	Demolition Date:	
STRUCTURE/SITE INFORMATION FORM  Stroet Address: 421 No. Month Plat PCS Block 10 Lot 6.  Present Owner: John D. Strondson Original Owner:  Owner Address: 900 ob. St. Sulling Individual Present Use:  Significant Individual Present Use:  Significant Individual Present Use:  Significant Integrity: 1 2 3  Bibliographical References: Cooks, articles, recents, interviews, old photographs and page of Form Other Views: Front Wise:  Front Use:  Significant Integrity: 1 2 3  Bibliographical References: Cooks, articles, recents, interviews, old photographs and page of Significants  Category:  Disconding Original Abertance  Name of Structure:  Category:  Disconding Condition:  Category:  Disconding Original Abertance  Name of Significants  Areas of Significants  Contributory  Register Status:  Register Status:  Register Status:  Register Status:  Register Status:  Register Status:  National State Cooks  Public Accessibility: Yes _ No _ Linited	3	DATE:	1 march 11 m	W.	)،
STRUCTURE/STRE INFORMATION PLATE PROCESSION OF LOT OF STRUCTURE STRUCTURE Present Owner: John O. Structure:  Owner Address: 421 Yo. Main Plat PCS Block O Lot 6.  Name of Structure:  Owner Address: 760 A. St., S. L.C., U.S., Date of Construction: 965 A. St., S. L.C., U.S., Date of Construction: 965 A. St., S. L.C., U.S., Date of Construction: 965 A. St., S. L.C., U.S., Date of Construction: 965 A. St., S. L.C., U.S., Date of Construction: 965 A. St., S. L.C., U.S., Date of Construction: 965 A. St., S. L.C., U.S., Date of Construction: 965 A. St., S. L.C., U.S., Date of Construction: 965 A. St., S. L.C., U.S., Date of Construction: 965 A. St., S. L.C., U.S., Date of Construction: 965 A. St., S. L.C., U.S., Date of Construction: 965 A. St., S. L.C., S. L.C., U.S., Date of Construction: 965 A. St., S. L.C., S. L.C., Date of Construction: 965 A. St., S. L.C., S. L.C., Date of Construction: 965 A. St., S. L.C., S.		•		USE	ع ر
Street Address: \$\frac{1}{2}\$ \text{No. Main} \text{Plate PCS Block } \text{O lot 6} \text{ same of Structure:} \\  \text{Owner Address: } \frac{1}{2} \text{No. Main} \text{Owner:} \text{Name of Structure:} \\  \text{Owner Address: } \frac{1}{2} \text{Oolan D. Advandam Original Owner:} \\  \text{Date of Construction: } \text{14 Construction:} \\  \text{Date of Construction: } \text{14 Construction:} \\  \text{Date of Construction: } \text{14 Construction:} \\  \text{Date of Flotts Oct.} \	)5		STRUCTURE/SITE INFOR	OWITCH LOUN	
Date of Construction: 1967 Present Use: Single family residential Commercial Vicant Matter Planted Use:  Natic family residential Agricultural Park  Original Use: Future Planted Use:  Adjacent Land Uses: Occupants:  Original Use: Occupants:  Dis Dis District Selection of Park  Dis District Selection of Park	) <b>.</b>	E		j i	٠,
Date of Construction: 1967 Present Use: Single family residential Commercial Vicant Matter Planted Use:  Natic family residential Agricultural Park  Original Use: Future Planted Use:  Adjacent Land Uses: Occupants:  Original Use: Occupants:  Dis Dis District Selection of Park  Dis District Selection of Park		5	Street Address: 421 No. Main	Name of Structure:	Ç+ i
Date of Construction: 1967 Present Use: Single family residential Commercial Vicant Matter Planted Use:  Natic family residential Agricultural Park  Original Use: Future Planted Use:  Adjacent Land Uses: Occupants:  Original Use: Occupants:  Dis Dis District Selection of Park  Dis District Selection of Park	FIC. (	- 2	Present Owner: down, June,	Name of Structure.	
Date of Construction: 1967 Present Use: Single family residential Commercial Vicant Matter Planted Use:  Natic family residential Agricultural Park  Original Use: Future Planted Use:  Adjacent Land Uses: Occupants:  Original Use: Occupants:  Dis Dis District Selection of Park  Dis District Selection of Park	) ISI	E	Owner Address: 4000000 1. A. S. L. C. L. C.	Lut.	; <b>}</b> **
Original Use:  Adjacent Land Uses:  Building Condition:  Integrity: 1 2 5	, P.	=	Pate of Construction: 1977	REG	<b>!</b>
Original Use:  Adjacent Land Uses:  Building Condition:  Integrity: 1 2 5				Public Industrial III	ŧ
Original Use:  Adjacent Land Uses:  Building Condition:  Integrity: 1 2 5	46	S	· · · · · · · · · · · · · · · · · · ·	Commercial Vacant	Ŀ
Building Condition:  Integrity: 1 2 3  Bibliographical References: (books, articles, records, interviews, old photographs and page, etc.)  Bibliographical References: (books, articles, records, interviews, old photographs and page, etc.)  Bibliographical References: (books, articles, records, interviews, old photographs and page, etc.)  Bibliographical References: (books, articles, records, interviews, old photographs and page, etc.)  Bibliographical References: (books, articles, records, interviews, old photographs and page, etc.)  Bibliographical References: (books, articles, records, interviews, old photographs and page, etc.)  Bibliographical References: (books, articles, records, interviews, old photographs and page, etc.)  Bibliographical References: (books, articles, records, interviews, old photographs and page, etc.)  Bibliographical References: (books, articles, records, interviews, old photographs and page, etc.)  Bibliographical References: (books, articles, records, interviews, old photographs and page, etc.)  Bibliographical References: (books, articles, records, interviews, old photographs and page, etc.)  Bibliographical References: (books, articles, records, interviews, old photographs and page, etc.)  Bibliographical References: (books, articles, records, interviews, old photographs and page, etc.)  Bibliographical References: (books, articles, records, interviews, old photographs and page, etc.)  Bibliographical References: (books, articles, records, interviews, old photographs and page, etc.)  Bibliographical References: (books, articles, records, interviews, old photographs and page, etc.)  Bibliographical References: (books, articles, records, interviews, old photographs and page, etc.)  Bibliographical References: (books, articles, records, interviews, old photographs and page, etc.)  Bibliographical References: (books, articles, records, interviews, old photographs and page, etc.)  Bibliographical References: (books, articles, records, articles, records, articles, records, articles, arti		3	Agricul um al		€
Building Condition:  Integrity: 1 2 3  Bibliographical References: (books, articles, records, interviews, old photographs and page, etc.)  Bibliographical References: (books, articles, records, interviews, old photographs and page, etc.)  Bibliographical References: (books, articles, records, interviews, old photographs and page, etc.)  Bibliographical References: (books, articles, records, interviews, old photographs and page, etc.)  Bibliographical References: (books, articles, records, interviews, old photographs and page, etc.)  Bibliographical References: (books, articles, records, interviews, old photographs and page, etc.)  Bibliographical References: (books, articles, records, interviews, old photographs and page, etc.)  Bibliographical References: (books, articles, records, interviews, old photographs and page, etc.)  Bibliographical References: (books, articles, records, interviews, old photographs and page, etc.)  Bibliographical References: (books, articles, records, interviews, old photographs and page, etc.)  Bibliographical References: (books, articles, records, interviews, old photographs and page, etc.)  Bibliographical References: (books, articles, records, interviews, old photographs and page, etc.)  Bibliographical References: (books, articles, records, interviews, old photographs and page, etc.)  Bibliographical References: (books, articles, records, interviews, old photographs and page, etc.)  Bibliographical References: (books, articles, records, interviews, old photographs and page, etc.)  Bibliographical References: (books, articles, records, interviews, old photographs and page, etc.)  Bibliographical References: (books, articles, records, interviews, old photographs and page, etc.)  Bibliographical References: (books, articles, records, interviews, old photographs and page, etc.)  Bibliographical References: (books, articles, records, interviews, old photographs and page, etc.)  Bibliographical References: (books, articles, records, articles, records, articles, records, articles, arti		or I	Original Use:	Future Planned Use:	 '
Building Condition:  Integrity: 1 2 3  Bibliographical References: (books, articles, records, interviews, old photographs and page, etc.)  Bibliographical References: (books, articles, records, interviews, old photographs and page, etc.)  Bibliographical References: (books, articles, records, interviews, old photographs and page, etc.)  Bibliographical References: (books, articles, records, interviews, old photographs and page, etc.)  Bibliographical References: (books, articles, records, interviews, old photographs and page, etc.)  Bibliographical References: (books, articles, records, interviews, old photographs and page, etc.)  Bibliographical References: (books, articles, records, interviews, old photographs and page, etc.)  Bibliographical References: (books, articles, records, interviews, old photographs and page, etc.)  Bibliographical References: (books, articles, records, interviews, old photographs and page, etc.)  Bibliographical References: (books, articles, records, interviews, old photographs and page, etc.)  Bibliographical References: (books, articles, records, interviews, old photographs and page, etc.)  Bibliographical References: (books, articles, records, interviews, old photographs and page, etc.)  Bibliographical References: (books, articles, records, interviews, old photographs and page, etc.)  Bibliographical References: (books, articles, records, interviews, old photographs and page, etc.)  Bibliographical References: (books, articles, records, interviews, old photographs and page, etc.)  Bibliographical References: (books, articles, records, interviews, old photographs and page, etc.)  Bibliographical References: (books, articles, records, interviews, old photographs and page, etc.)  Bibliographical References: (books, articles, records, interviews, old photographs and page, etc.)  Bibliographical References: (books, articles, records, interviews, old photographs and page, etc.)  Bibliographical References: (books, articles, records, articles, records, articles, records, articles, arti		ig.	<del></del>		. –
Bibliographical References: (books, articles, records, interviews, old photographs and apps, etc.)  Bibliographical References: (books, articles, records, interviews, old photographs and apps, etc.)  SLIDES   SLIDES   Date of Slides Oct. 1977   Date of Photos Oct. 1977   Date of Photos Oct. 1977   Views: Front X Side Rear Other   Ot		2		¥ 6	
Bibliographical References: (books, articles, records, interviews, old status and status	sıC			, s	
SIDES   SLIDES   SLID	PIC			-ds interviews, old protographs and maps,:etc.)	-
SLIDES   SLI	O		Bibliographical References: (3008, Actual)		
SLIDES   SLI		101			
SLIDES   SLI		Z Z			
SLIDES   Date of slides Crt. 1977   Date of Photas Oct. 1977   Date of Photas Oct. 1977   Views: Front X Side Rear Other   Views: Front X Side Rear Other   Areas of Significance   Comparison   Areas of Significance   Areas of Significance   Areas of Significance   Areas of Significance   Comparison   Areas of Significance   Areas of Significance   Comparison   Areas of Significance   Areas of Significance   Comparison   Areas of Significance   Areas of Significance   Areas of Significance   Comparison   Areas of Significance   Comparison   Areas of Significance   Comparison   Areas of Significance   Comparison   Areas of Significance   Areas of S				•	
SLIDES   Date of slides Crt. 1977   Date of Photos Ort. 1977   Date of Phot		) g			
SLIDES   Date of slides   Catalog					
Date of slides Oct. 1977  Views: Front Side Rear Other  Category: District Ruilding Site Rear Other  May 5 1:78  Areas of Significance  Aboriginal Americans  Agriculture Architecture  The Arts  Commerce Commication  Conservation  Conservation  Education  Funding: State State  Contributory Ruiling  Funding: Yes No Tax Reform Act  Public Accessibility: Yes No Limited Transportation  Transportation			er mes	BLACK & WHITE PHOTOGRAPHS	
Category: District   Areas of Significance    District   Aportiginal Americans    Apriginal Americans    Apriculture   Apriculture    Apriculture   Apriculture    Apriculture   Apriculture    The Arts   Commerce    Commerce   Communication    Conservation   Education    Equipment   Education    Education    Education    Equipment   Education    Edu		5 2	Date of slides Octo 1977		
Category: District   Building   Aborigimal Abericans   Site   Agriculture   Architecture   Comtributory   Communication   Conservation   Education   Conservation   Education   Education   Education   Epoloization/Settlement   Industry   Military   Mining   Mining   Mining   Mining   Mining   Mining   Mining   Mining   Minority Groups   Political   Potential   Potential   Conservation   Epoloization/Settlement   Industry   Mining   Mining   Mining   Minority Groups   Political   Recreation   Religion   Science   Science   Science   Science   Conservation   Epoloization/Settlement   Industry   Mining		E E	Views: Front X Side Rear Outs		-
Site Melk-Risona MAY 5 1278  Agriculture Architecture The Architecture The Architecture The Architecture The Architecture Commication Commication Commication Commication Commication Education Education Exploitation/Settlement Industry Military Mining Min			Category: District X		
Significance: Contributory  Communication  Conservation  Conservation  Conservation  Education  Education  Exploitation/Settlement  Industry  Mining  State  Century  Local  Fotential  Funding: Yes No Tax Reform Act  Public Accessibility: Yes No Limited  Transportation  Transportation  Transportation	0			Agriculture	
Not Contributory    Conservation   Education   Exploitation/Settlement   Industry   Industry   Military   Military   Mining   Min	0		Significance:	The Arts Connerce	
O Type:  O Public Accessibility: Yes No Limited Religion Science Science Socio-Humanitarian Transportation	0	· ~		Conservation	E
O Type:  O Public Accessibility: Yes No Limited Religion Science Science Socio-Humanitarian Transportation	0	ATT	Register Status:	Exploitation/Settlement	Ī
O Type:  O Public Accessibility: Yes No Limited Religion Science Science Socio-Humanitarian Transportation	0	212	National	Military	
O Type:  O Public Accessibility: Yes No Limited Religion Science Science Socio-Humanitarian Transportation		192	Century	Minority Groups	
O Type: O Public Accessibility: Yes No Limited Science Socio-Humanitarian Transportation			Funding: les	Recreation	_
C 1 1 2 2 2 2 2 2 2 2 2 2 2 2 2 2 2 2 2			Type:	Science Socio-Humanitarian	
Mapped File				Transportation	
· · · · · · · · · · · · · · · · · · ·			Mapped File		_

STATE

) 8	<u> </u>	C: TOWN  C:	F
)3 )5 )1	RESE DATE	ARCHER: Philipst. Natariannie R.C. 153 SITE NO. SU-10-51  Demolition Date:	ر ان ان ان
5	To.	STRUCTURE/SITE INFORMATION FORM	LAND USE
OF STENIFICANCE	DENTIFICATION	Present Owner: Summit Sounty Name of Structure: War Votages Owner Address: Coslville, Ut.  Plat PCS Block 10 Lot 8-12  Name of Structure: War Votages Original Owner: December 10  December	7 6 1 2. H:
A: AREA C	on/use	Present Use: Single family residential Public X Industrial	REGISTER STATUS
)15 )10 )17 )18	condition/use	Original Use: Public Future Planned Use: Fublic  Adjacent Land Uses: Commercial Occupants: Park lity  Building Condition: Fall (Extellant)  Detailing)  Thurwipol Corp.	TI CATEGORY
	Documentation	Bibliographical References: (books, articles, records, interviews, old photographs and, maps, etc.)  1) Summit Lounty Recorder + assessor Records, Summit Lounty Louthouse, Loolville, Ut.  2) Anterview with Bea Kummer, March 7, 1978.  3) Anterview with Laser Buck + Man McPolin, March 8, 1978,	
	PHOTO RECORD	SLIDES	_
) )		Category: District Areas of Significance  Building Site Aboriginal Americans Agriculture Agriculture Architecture The Arts Contributory	
	CLASSIFICATION	Not Contributory  Not Contributory  Register Status:  Landmark  National  State  Century  Military  Mining	
	CLAS	Local   Minority Groups   File   Minority Groups   Folitical   Folitical   Folitical   X   Recreation   Religion   Science   Socio-Humanitarian   Transportation   File   Public Woods	
		7.0000000000000000000000000000000000000	

Architect/Builder: W.P.A.,
Building Materials: Loncoto

Building Type/Style: Out Deco -Restoration Potential: Good

Description of structure's physical appearance and significant architectural features (include additions, alterations, ancillary structures, and landscaping if applicable)

duo story concrete building representing the front Out Deco of the front out of the front of the front of the foods decided and are typical of hard and are typical of hard and are typical of the count of the characteristic of the Deco and risible in this attribut is a stopped or set - back facade.

Statement of Historical Significance: A. W.P.A. building exerted in honor of war veterano. The structure has somed as a community center since its constitution, its style represents that ofter particular period, and offer particular places in Face little later development.

**IISTORY** 

, i	C: TOWN	D: מעשהערדום	N DATE	E: SIGNIFICINCE
RESE	NRCHER: Paio of Motorio	mic P.C. 154	SITE NO. SU	1-10-52
DATE	: march 1978		Demolition	Date:
	STRUCTURE	ISITE INFORMATION FORM		
TOT	•	anner de la companya de la completa de la companya		Ì
FICATION	Street Address: 449 70.7	noin Plat Pcs BI	lock 10 Lot	13_
مدة مدة مدم	Present Owner: Halen E. T		icture:	Independent
DENT	Owner Address: % Robert D	ean Original Owf	Fraguero	
	Date of Construction: 1903	<del>G</del>	*	
••	Present Use: Single family residential _		Industrial	
'USE	Multi-family residential		Vacant	
cognitute on the E		Park	• •••	
DIT	Original Use: Commoveral Co	•		
Ö	Adjacent Land Uses: Commission	Occupants:	"Tre âle	: V(
	Building Condition:		alla rucc	mo
	Integrity: 1 × 2 3		•	
	Bibliographical References: 1000ks.	articles, records, interviews, old phot	ographs and maps,:e	te.)
X D	1) Summit Kounty Re	condent Classica	Racondo, a	dummos
UNENTLAYTON	County Couttoure, & 2) Lanborn maps,	Para lite 145. 19	100 1 190	,
重				
מסכת	3) the Face Record,	June 10, 1905; Augu	ust 12,190	5;
	Deptember 30, 1905; Jan	mary 13, 1906.		٠
_		BLACK & WHITE PH	americas de la constantina della constantina del	
PHOTO	SLIDES	Date of Pho	cos Oct. 197	
PH FE	Views: Front Side Rear Other	Views: From	: X Side R	earOther
	Category: District X Building		Areas of S	ignificance
	Site Malti-Resource	MAY 5 1978	Agricult	ml Americans Ture
	Significance: CIGNIFICANT X	•	Architec	iture
70	Contributory Not Contributory		Commerci	cation
LASSIFICATION	Register Status:		Conserv	on
(F10	Landrark National State		Industr Mulitar	stion/Settlement *
	1 State		X Mining	I
-	Century		יי ביינאת זו	v Grows
CLAS	Century Local Potential	eform Act	Politic	
CLAS	Century Local Potential A	eform Act	Politic Recreat Religio Science	al ion I
CLAS	Century Local Potential K Funding: Yes No Tax Re		Politic Recreat Religio Science	al ion I manitarian
CLAS	Century Local Potential Funding: Yes No Tax Re Type:		Politic Recreat Religio Science Socio-H	al ion n manitarian
CLA	Century Local Potential K  Funding: Yes No Tax Re Type:  Public Accessibility: Yes No L	mited	Politic Recreat Religio Science Socio-H Transpo	al ion I Imanitorian rtation

Architect/Builder: Whilmown Building Materials: Brich

Building Type/Style: Clements all Wission Revival

Restoration Potential: Hood

Description of structure's physical appearance and significant architectural features (include additions, alterations, ancillary structures, and landscaping if applicable)

One story brick structure combining elements Obita mission Style, of Westorigen, and decrosince Queen anne Dichword. A central entrance flambed by two window openings, are all topped with segmented orches. The troop line is to cumulinan gabla.

Of particular importance architecturally in that the railing is composed about the brich barrel voulte running the length of the interior.

Statement of Historical Significance: The structure is suchitational by unique in Park tity, and represents the office of the Utak Independent delephone to, a rival telephone exchange, which marged with Rocky mountain Bell in 1911. Highly significant.

Property ownership went from M. S. Ascherm Merc. Co. (owners of a large store where the Memorial [ Building now stands) to the Utal Independent Telephone Co. in 1905.

	Y '	3 + 5 + 7 8 9 10 11 12 1 2 3	D: משהתעכרד	TON DATE	#: SHUNIFICANCE	F
	RESEADATE:	ARCHER: Pairip & Notationnie : March 1978	P.C. 155	SITE NO. St Demolition		6 0 0 0
		STRUCTURE/SITE INFO	EVATION FORM			asn dwri :
	苦.	DIRECTORE VILLE	Parities to a		•	•C
	CATION	Street Address: 453 No. Main	Plat Pro	Block 10 Lot	14	3-C
WOB	71.0	Present Owner: Joseph Buchler st	Name of St	micture:		~C
TIPTO	N.F.I.	Owner Address: Box 812	Original O	M.771 (A.77* *	e King	-0
31C	100	Park Lity, Lit.		Kest	awart'	_ <u>_</u> = ⊬C
TO VII	Ì	Date of Construction: 1898		•		.gvC
, <del>2</del>		Present Use: Single family residential	Public	Industrial	· ·	isi +C
3	JSE	Multi-family residential	Cornercial	Vacant	Processing	STATUS
4	ZNS	Agricul caral	Park	• ••		g e(
5	coxpirtion/use	Original Use: Lommer and (Restaura	سند) Future Plan	nned Use Low	mercial	40
12.	oxio	Adjacent Land Uses: Commercial	Occupants:			H-(
17	٥	Building Condition:		الله يدسمار"	جوير المحاد	¥ 4(
8		Integrity: 1 2 X 3				( a (
19					_	- (
\$ 	1	Bibliographical References: (books, articles, recor 1) Summit Lountry Recordent Lountry Rountrough, Loadvill	rds, interviews, old pr	inotographs and pages, i accorda, Li	ecc.)	
1	ğ	1) Summit louning Roalvill	le, litte	•		(
	TAN TAN	2) Sanborn Waper, Park di	ا ، الخلار يعد	200+1907.		
1	UNENTATON	3) Santoniew with Frame B	Such 4 No	in markolin	"morrael"	
•	DOCU	19.78				1 '
	A	4) utal State Lagetter & Bu	amous Disa	etary, 1903	-1904,	
	!	3) The Park Records, Ruguest	2 15, 17103			
,	0 8	SLIDES	BLACK & ARIVE Date of F	Photos Oct. 197	7	
<b>)</b>	PHOTO RECORD	Date of Slides Oct. 1977 Views: Front X Side Rear Other	Views: F	ront X Side	RearOther	_
)	2 2		and the state of t		Significance	
;		Category: District X. Building			giral Americans	
)		Malin-Rumua	MAY 5 1978	ısirıgA	ilture	i
)		Significance:		The Ar	rts .	
)	ह	Not Contributory		Comman	nication rvation	ľ
)	CLASSIFICATION	Register Status:		Educat		
)	12	National		Indust Milit	try	1
)	issi	Century		X Mining		
)	CTV	Potential X  Funding: Yes No Tax Reform Act		Politi	ical ation	
)		Funding: Yes No lax Reform ALL	And the second s	Religi Scient	Ce	
)		Public Accessibility: Yes X No Limited		Socio	-Amanitarian portation	
)		Mapped File	÷		*	
	-		0000	00000		
`			$\alpha \alpha \alpha \alpha \alpha$	() () () ()	3 ( ) ( ) ( ) ( )	<u> </u>

Building Type/Style: Victorian-Architect/Builder: Unknown Building Materials: Wood

Restoration Potential: Communication

Description of structure's physical appearance and significant architectural features (include additions, alterations, ancillary structures, Flat-roofed one story framebuilding with a wood comine. The entry way is located on the north end, with the display area on the south Remodeling has made use of redar shingles on and overhangs above the display windows, as well as wood "vertical" siding below. In 1907 the building thosed the same wood parch with the two buildings to the nota. Statement of Historical Significance: Dis commercial thatie erected in wood after the 1898 five, Ras long. Silver King Restawant," Property owner were listed as W.W. armstrong (1906), and prior, J.W. Bircumshaw and Frank MeEwan, Residents later remember the structure as fach Jensen's cafe; and a radio shop in the 1950s.

	i	C: TOWN	D: CONSTRUCTION DATE	RESIGNIFICNCE F
£ ;	RESE DATE	ARCHER: Philipst Notationine Provide 1978	P.C.156 SITE NO. SU Demolition	
1-				)+ E
s		STRUCTURE/SITE INFOR	HATION FORM	380
٤.	101			e(
7 22	3	Street Address: 455 No. Main	Plat PCS Block 16 Lot	14 3
Section	) Jaj	Present Owner: L.J. Hernon	Name of Structure: —	· (o)
NIFI	IDENTIFICÁTION	Owner Address: Park Kity, ut.	Original Owner: _	-(
15 40	9			= P(
REA (		Date of Construction: Las. \900	•	REG
7;		Present Use: Single family residential	Public Industrial _	ister +
13	isi	Multi-femily residential	Commercial X Vacant	
34.	) No	Agricul cural	Park	STATUS STATUS
15	oxbirton/use	Original Use: Lommercial (Saloon)	Future Planned Use:	
11-	ž.	Adjacent Land Uses: Lommercial	Occupants:	nerval H-
117	ដ	Building Condition: Lood	"The Kley	2
:12		Integrity: 1 2 x 3		, c
113				· A
)		Bibliographical References: (books, articles, records	, interviews, old photographs and maps.:e	tc.)
, [	ŧ	- 1) Summit Lounty Recorder	+ assessmi kecorda,	ssummet
<b>,</b>	UNENTANTON	Country Courthouse, Coalville	-	
)	EN	2) Souloun Maps, Four &	10 4 70 - 70 P. 0	boo. 0 5
)	S	3) Interview with France Bu	THE STATE OF THE S	Marca 8,
)	Dog			
)				
)	· A	SLIDES	BLACK & WHITE PHOTOGRAPHS	
,	PHOTO RECORD	Date of slides Oct. 1977	Date of Photos Oct. 197	•
)	준변	Views: Front Side Rear Other	Views: Front Side R	earCther
)		Category: District X Building		ignificance
)		Site	5 19/8Aborigi	nal Americans
7		Molti-Resoure -	Archite The Art	cture
,		Significance: Contributory X	X Consperc	e .
,	2	Not Contilbutory	Conserv	ation -
)	Š	Register Status:	Educati Exploit	ation/Settlement
~ }		National State	Industr Militar	7
) )	CLASSIFICATION	Century	Mining   Minorit	y Groups
) )	1 . 5	Funding: Yes No Tax Reform Act	Politic Recreat	ion .
) )		Туре:	Religio Science	
シ。 : )		Public Accessibility: Yes X No Limited		tranitarian rtation
ر ا		Mapped File		
			00000000	

Architect/Builder: Unlesson

Building Type/Style; Victor

Building Materials: Wood

Restoration Potential: Wood

Description of structure's physical appearance and significant architectural features

Two story norrow frame building with shed style roof and ornote wood cornice. The upper story window opening, containing two double Aung windows, has a bracketed woods lintel. Below, the main entrance is located. to the south with the display area to the E note.

Statement of Historical Significance: Lours indicate that this structure has slevays functioned as a baloon. Known formany years as "The Ilule", it was built in the site of a tin shop.

The name of J.W. Bucumshaw, of Bucumshaw and Welman, is associated with this structure.

	Y	C: TOWN	D: CONSTRUCTION DATE R: STONIFICANCE F
	RESE DATE	ARCHER: Pailip # Votationnie :: March 1978	P.C. 157 SITE NO. SU-10-55  Demolition Date:
	KO	STRUCTURE/SITE INFORMA	ATICN FORD
OF SIGNIFICANCE	IBENTIFICATION	Street Address: 463,465 No. Wain  Present Owner: Howard & Ellen L.  Owner Address: Anderson  Park Lity, Ut.	Plat PCS Block 10 Lot 15-16  Name of Structure: Original Owner: E-D. Sutton 4 lo.
A: AREA	oxbrrron/use	Multi-family residential Co	redic Industrial Fig. 4  STATE STATE  TREE
5 ?	combirt	Original Use: Longue (meat + Adjacent Land Uses: Longue (Meat + Building Condition: Lod Integrity: 1 2 3	Occupants:  Condense (pts.)  Course love - Lamily  Services Lamily
	BOCOMENTATION		Auerson Recorde, Summits, lett., 1900+1907. Present, France. "Souvenier
	PHOTO RECORD	SLIDES  Date of slides O(t) 1977  Views: Front Side Rear Other	Bate of Photos Oct. 1977 Views: Front X Side Rear Other
	CLASSIFICATION	Category: District  Building  Site  Melli-Resour  Contributory  Not Contributory  Register Status:  Landmark  National  State  Century  Local  Potential  Funding: Yes No Tax Reform Act  Type:	Areas of Significance  Aboriginal Abericans Agriculture  Architecture The Arts  Commerce Commication Conservation Education Education Exploitation/Settlement Industry Military Military Mining Phinority Groups Political Recreation Religion Science Socio-ideanitarian Transportation
,		Mapped File	Transportation
ŧ			

Architect/Builder: Junganous

Building Type/Style: Vic

Building Materials: Wood

Restoration Potential: Nood

Description of structure's physical appearance and significant architectural features

(include additions, alterations, ancillary structures, and landscaping if applicable)

Other Story from tomorphism the line of the emerging roof peak on the original section (north portion) of the buildings. An addition, Constructed between 1900 and 1907, has the some cornice line of the original. Scolloped shingles adolan the front gabled section. Windows openings on the upper facade vary in hoight -- higher on the original portion. The lower level of the original section has a rentral entry, flanded by display windows between two entries.

Statement of Historical Significance: La commercial Attucture wo run By E.D. Sutton & Long - time Poulite merchants. In addition, the original portion of button's (30 x 83 feet) was the largest structure briter directly after the 1898 fire (July), 1898). the upper story of the building originally Dervedible Masone or wallow atten societies.

E.D. and W.D. Sitton, who were earlier employed at the Ontain mine, established their meat and growy business in 1890. In 1898 the business incorporated with E.D. Sutton, pres. W.D. Sutton, treasurer-manager; and wide miss W.D. Suttons, work E.D. Sutton, and D.D. Suttons Board of Diestore.

A nouspaper account put the cost of

· •	Ųζ	2 2 7 3 6 7 8 9 10 11 11 1	D: CONTROLLON DATE PROSPERITOR DATE	
!		C: 70%	STATE SID CITY TO F	-
	necest	March 1978	SITE NO. SU-10-56	,
,	火にクログ	200 1978	Demolition Date:	<u>.</u>
		Maren		
,	•			いり
4.		to the second se	TE INFORMATION FORM	tn
5		STRUCTURE/SIL	2 hardwaren ton	
i L	8	1 -	0 1 nt 1 Q 10t 6-3	
)7	ES	Street Address: 509 main	Plat Rcs Block 9 Lot 5-3	<b>.</b>
, E	21	Present Owner: Summit Lour	Name of Structure:	<u></u>
, DE	77	Present Owner.	Original Owner: "Old Country	1
) 18	DENYYFI	Owner Address: Coolville, Utt	south office	} ∓
) s		1605		, R
) 道		Date of Construction: 405		Si
) ·		Present Use: Single family residential	Public Industrial Vacant Vacan	5
Dia ~	SE	Multi-family residencial	Park	1 2
);; );;		Agricul carol .		
	0,1	Original Use: Longuered	Future Planned Use: Commercial	-
);s	okotrtok/use	Adjacent Land Uses:	2 Occupants:	1:
) is	3	Adjacent Land 0505.	Para Lity Chambrer Co	
()17		Building Condition	Commerce	15
O13		Integrity: 1 2 × 3		-1:
()19			nicles, records, interviews, old photographs and maps, letc.)	.
0	7	Bibliographical References: (books, and	econder of Marcosch, Records, dumini Dille, Ut.	平
O	1 5	Deluminity Country K	0-2000 114	١
0	rranton	County Courtouse, Loal	2004 (1907.	ŀ
0	一旦	2) January May 1, 10		١
$\bigcirc$				
0	Bocun			Į
0				
0			BLACK & WHITE PROTOGRAPHS .	- <del></del>
O		SLIDES	Date of Fratos Oct. 1977	
0	PHOTO	Silver Market 1977	in its cids from Other	
-	물	Views: Front X Side Rear Other	Areas of Significance	
0		Category: District X		
0	l	Site	Agriculture	
O		Molti-Russia	MAY 5 1978 Architecture The Arts	
O		Significance: Contributory X	Commerce Communication	
O			Conservation	-
Ö		Register Status:	Education Exploitation/Settlemen	:t
_		Register Status Lanchark National	Industry Hilitary	
C		State	X Mining	
C		Register Status:  Lanciark National State Century Local Potential	>tinority Groups Political	
C		Potential Tax Re	Recreation Religion	_
C	)	Type:	Science Socio-Amanitarian	
(		Public Accessibility: Yes X No Li		
		File		
	- 1	Masped		

Building Type/Style: Vitto Architect/Builder: Undinown Restoration Potential introd Building Materials: Wood Description of structure's physical appearance and significant architectural featur (include additions, alterations, ancillary structures, and landscaping if applicable) One story frame with wool comice; and an entry to the north flanked by a display . Crobiniue Statement of Historical Significance: The structure, built ind about 1905, sowed for many years as the dumint country shariffs Office.

, ] (	Ò Õ.	3 7 -	8 9 1, 11	2 3 +	ם: מאפונים מו	N DATE	#: SIGNIFICA	
		C: TON			P.C. 123	SITE HO	50-10-57	
	RESEARCH	R: Pagot	Molariam	ٺ	Lives image		ion Date:	_
,	DATE:	march	1978				ga-natina.	
3								i em
-		•			and want		•	USE.
)5			STRUCTURE/ST	te informat	िएस हाराज		•	
).	ä.						2-1-	
),	CATTON	reet Address: 5	1 mains		Plat Pcs B	lock $\underline{\mathcal{L}}$	.ot_ <u>3-1-</u>	Į.
		resent Owner: W	endell Po	سامعس	Name of Str	ucture: -		<b>{</b> _
( )	DENTIFI O	mer Address: 2	10 8 6 5 2	0.	Original Ow	ner: -		
STATFICAGE	A O	mer Address:	, Heorge, LT	bai _				
) b		ate of Construction			-			
) §	1				olic	Industr	ial	
) <u>*</u>	,	resent use. Single	faulty residential family residential	C:	mercial X	Vacant	- 4 <del></del>	
Dia	/us		aloral —	.?3	- x	• • • • • • • • • • • • • • • • • • • •	•	13
C/	101		a) a! a 0.		Future Plan	nned Use: 🙏	monarca	el
D15	ojidirroll/use	riginal Use: 🎾	manuelle of the	n O.	Occupants:		•	
0 %	· is A	djacent Land Uses	· somme		ILD.	Q Kithy &	10 mas 14	1
017		Building Condition	:2(0000		700	the major		}
Ois		integrity: 1			•	· ·	•	
On_		Sibliographical Re	Commence throis at	ticles, records,	interviews, old p	hotographs and	maps, etc.)	<b>A</b>
0	F	sibliographical Re	ferences: (books, ar	edu-tou	reason t	proved	, Dumme	~ :
O			Charles 1		1.44. 10		J 17 x	
Ο,	MATATION	2) Lanbour	Maps, Pas	& titty		- m. P.	sein, mas	48,
0	屋	3) Intervie	mapa, Past	asel to	COR-T I		•	
0	DOCUME	978.						
0	B					•		
0			•	The second residence of the second	-		7	
0		SLIDES			Date of	Photos Oct	1977	
0	HOTO	· nite of slides Oct	. 1977 Sear Other		Vie*s:	Front X Side	RearO	ther
0	PHOTO	Views: Front X Side					es of Significant	
-		Category: Distri	<u> </u>			T	Aboriginal Aberic	
0		Site					Agriculture Architecture	
0			Resure		ing a second	~	The Arts	
O		Significance: Contra	butory X		1978	<i>→</i>	Communication Conservation	_
O	<u> </u>		meributary			المساوية المساوية	Education	et lanen
O	AT	Register Status:	ark		·		Exploitation/Set Industry	
0	CLASSIFICATION	Natio State	nal			X	Military Mining	
0	SSI	Centu Local	ry				Political	
0	I A	Poten		lefora Act	and the second s		Recreation - Religion	
- ( 0	1	Funding: Yes Type		er e			Science Socio-Humanitan	ian
0		public Accessibilit	y: Yes X No	Linited	•	-	Transportation	
0		Mabbeq	File					
_	1	ما الما الما الما الما الما الما الما ا						

)

Architect/Builder: United Building Type/Style: Victorian Building Materials: Wood Restoration Potential: Wondel Description of structure's physical appearance and significant architectural feature (include additions, alterations, ancillary structures, and landscaping if applicable)

One story frame, shedratyle hoof, with a wood bracketed cornice. The central indented entrance is flanded by display windows.

RCHITECTURE

Statement of Historical Significance: a contributing period com-

Josel residents recall the restociation of a Dr. Sheehan with the brinding.

(KSTONY

	ROBER: Philip of Motoriannie	P.C. 12-4C	SITE NO. SU	
	The same of the sa			
DATE:	march 1978		Demolition	n Date:
	· · · · · · · · · · · · · · · · · · ·	ALLEGE MANS		
*	STRUCTURE/SITE INFO	EHOT POLITAGE		
DENTIFICATION	. 0+ 0	DI - A PCC 1	Block 9_Lot	د لا_ ت
51	Street Address: 515 Main St.	Plat ILS	PIOCK T LOC	Story
d I	Present Owner: Edwin & Rosseyn & Owner Address: Box A	Name of St.	+ Spocery	) <sup>14</sup> ,
KA	Owner Address: Box A	Original O	witer.	
=	Pail Lity, Ut			
Ì	Date of Construction: 1898			•
ing.	Present Use: Single family residential	Public Commercial X	Industrial Vacant .	granden tepperaturation
/us	Agricultural	Park		
condition/use		Future Pla	nned Use:	•
i	Original Use: Commercial Adjacent Land Uses: Commercial	Occimants:	Com	Doniem
8	Building Condition: Lood		ritique 80	
		<i>M</i>	ritique of	~ <del>b</del>
ľ	Integrity: 1 23		•	
<b>BOCUMENTANION</b>	2) Landown Maps, Fara 1 3) The Salt Jake Stribun	e, Januar	भु।, <i>।</i> ४११.	
		BLACK & WHITE	PHOTOGRAPHS	
PHOTO RECORD	SLIDES 1	Dite of	Photos <u>Oct. 19</u>	.77 Rear Other
목표	Views: Front Side Rear Other	A16421		
	Category: District X Building		<del> </del>	F Significance
	Site Molti-Resoure		Agri	iginal Americans culture
			The	itecture Arts
-	Contributory X	WWA E 1118	Cons	unication
	Register Status:		Educ	stion
I CA	lanchark National		Indu	stry ·
SIL	State		X Mini	ng crity Groups
1 4	Local Potential Tax Reform Act		Poli Reci	tical reation
	Funding: Yes No Tax Resolution Type:		Scie	igica ince
2.	Public Accessibility: Yes X No Limited	<u>.</u>	Sec	io-Hemnitarian Espórtation
1	File			•• •
CLASSIFICATION	Register Status:    Landsark	MAY 5 1978	Comme Constant Consta	erce unication ervation ation oitation/Settlement stry tary nrity Groups stical reation

Architect/Builder: Manowww
Building Materials: Wood

Building Type/Style: Commercia

Restoration Potential: Restored

Description of structure's physical appearance and significant architectural features (include additions, alterations, arcillary structures, and landscaping if applicable)

one story frame, 32 × 73 feet, folie front with a bracketed counire. Founde has been let model (xa. early 1970s). The entrance is located on the south end, vert to a large display window. The north section of the birding old window. The north section of the birding old contains a large picture glass window with four transmis located olove.

Statement of Historical Significance: Exected shortly after the 1898 fire this intimuture served as smiths butcher shop representing another commercial shurture shop representing another commercial shurture in Tark city's main business district.

Later, Hearge Smith entered business with Alongo as. Brims; thus, "Smith and Brim" meats were located in the building.

Meats were located in the building.

Leange Harrer and Walds Thompson theory that I are identified with the seven merchants later identified with the

ARCHITECT

0	Q		D: CONSTRUCTION DATE F: SIGNIFICANCE
)1 )2 )3	RESEARCHER: Pricipt, Malain DATE: March 1978		P.C. 125 SITE NO. <u>SU-10-59</u> Demolition Date:
)* )* )*	*	STRUCTURE,	SITE INFORMATION FORM
C C C C C ST STORTE	IDENTIFICATION	Street Address: 523 No. M. Present Owner: Kandall V. V. Owner Address: 90 Nicholas Park Lity	Jack Ost Name of Structure:
	candition/use	Date of Construction: 1898 Present Use: Single family residential Multi-family residential Agricultural  Original Use: Communication Adjacent Land Uses: Communication Building Condition: Stood Integrity: 1 2 X 3	Public Industrial STATES  Commercial Y Vacant  Park  Future Planned Use: Commercial
	DOCUMENTATION	1) Summit Country Re	erticles, records, interviews, old photographs and maps, etc.)  condend Assessor Recorder, Summitte  Conhulle, Ut.,  Paga Lity, Ut., 1900 4-1907.
0 0	PHOTO RECORD	SLIDES	Bate of Photos Oct. 19.77  Views: Front X Side Rear Other
00000000000	CLASSIFICATION	1	Areas of Significance  Aboriginal Americans Agriculture Architecture The Arts  Commerce Communication Conservation Education Exploitation/Settlement Industry Military Military Military Mining Minority Groups Political Recreation Religion Science Socio-Humanitarian Transportation
			200000000000000

Architect/Builder: Unlinown

Building Type/Style: Kommowal

Building Materials: Wood

Restoration Potential: Rectored

Description of structure's physical appearance and significant architectural features (include additions, alterations, ancillary structures, and landscaping if applicable)

al emilling General Commencial Commende Commende with a upper facade contains a centrally located windows opening with two double Aung windows, lopped with a decrotine lintel. The main level has an indented entrance flanked by two display wear, topped with transoms. the structure has been remodeled serently (1970s).

Statement of Historical Significance: A frame structure limbte after the 1898 fire, and again, illustrating the confidence of merchants in the Park lity district. Some residents associated one Fred Halmon

with the bireding.

00000000000000

addition, added in 1971.

Statement of Historical Significance: The buildings forcade, son those in 1977, fits into and enhances the late vinotanth & early twentieth century character of Park Tity-

**ISTURY** 

•	o o	03 0 05 0 0 0 0 0 0 0 0 0 0 0 0 0 0 0 0	D: COSTRUCTION DATE	E: SIGNETONGS
		C: TON	P.C. 126 SITE :	10_ SU-10-61
	RESEARC	HER Parint Yourannie	Demo	olition Date: @
	DATE:	marca 1978		CMT
	•			D USB
		STRUCTURE/SITE INFOF	KRO7 KOJTAK	
	ã.		0 0	
7	CATTON	Street Address: La. 527 No. Wain	Plat PCS Block O	Lot 8
80%	77	Present Owner: Longo + Mary Lasp	Name of Structure	
21	CHILL	Owner Address: 1060 Rail ave.	Original Owner:	ome!
SICNIE		Park City, Lity		
	1	Date of Construction: 1972		
, See		Present Use: Single family residential	: "Dille"	Industrial
' <del>'</del> ?		Multi-family residencial	Contestial A	Scare "
$\mathcal{E}_{\mathbf{i}}$	n)	Agriculumil	Park	
)**	condition/use	Original Use:	Future Planned Us	
)15	io	Oliginal use.	le Occupants Park	situ !
) r.	8	Adjacent Land Uses: Building Condition: Hacade Proposition	Jan So	الالانتسام
)17 		Integrity: 1 2 x 3	<b>3</b>	
SiC	t . ).	111.008-11-1		
PIC -	1	Bibliographical References: (books, articles, tecc	ords, interviews, old photographs	and maps, (etc.)
O	1 1 -	Bibliographical References: (5508, arters, 1500)	nd assessor b	cecords.
0	NTATTON	1) Summer to the first		:
O	N ST			
0			b	
O	DOCUME			
O ·	1 -1		•	· · · · · · · · · · · · · · · · · · ·
$\bigcirc$			BLACK & WHITE PROTOGRA	FES :
O	0 5	SLIDES	Date of Photos C	kt.1977
0	PHOTO	Views: Front Side Rear Other	Views: Front	
0	- C	The state of the s		areas of Significance
0		Category: Bistrict A Building Site	BANN #	Agriculture
О		Molti-Recovers	MAY 5 1978	X Architecture The Arts
O		Significance: Contributory	A STATE OF THE STA	Commerce Communication
0	3		iodi	Conservation Education
O	ATT	Register Status:  Lanchark	•	Exploitation/Settlement Industry
0	CLASSIFICATION	National		Mulitary Mining
0	SSI	State		Folitical
- O	I	Local Potential No Tax Reform Act		Recreation Religion
. 0	1	Funding: Yes No lax Reform Aug.		Science Socio-Homenitarian
0		Public Accessibility: Yes \ No Limited		Transportation
C	i	Mapped File		
	77			

Architect/Builder: Whanoww

Building Type/Style:

Building Materials: Wood

Restoration Potential

Description of structure's physical appearance and significant architectural feature (include additions, alterations, ancillary structures, and landscaping if applicable)

One story frame and rement block building, and a flect hoof laving a pediment on the Gonta wood railing entends around the front overlaving (on top) at the attic level. a central: entry is flanded by two window openings; buth numbers window panes. The building also has a poich-type mokens below the onerlang.

Statement of Historical Significance:

trouble de limboling was built in 1972, its styling, scale, etc. are comparable within the district.

HISTORY

The second second second second	C: TOWN	D: CONSTRUCTION DATE	F: STONTETONCE
RESE	EARCHER: Philip & Motorianin	P.C. 127 SITE NO.	SU-10-62
DATE	man and a second control of the cont		tion Date:
		•	
	·		
	בודעכדשאבֿ/בוו	TE INFORMATION FORM	
201	No. de presentant de la constant de		
S	Street Address: 539 Main &	t. Plat PCS Block 9	Lot10-11
21	Present Owner: Lineater Park C	ty lo. Name of Structure:	
DENT	Owner Address: Ban 39	Original Owner:	d'Palace
	Park lity, let	C.,	Meat & Thrung)
1	Date of Construction: 1966 (A	Linder Block - gold	20)
	Present Use: Single family residential	Public Indusc	1
Sn	Multi-family residential	Commercial X Vacant	
20	Agricultural	Park	·
oxbittion/use	Original Use:	Future Planned Use:	
Cox	Adjacent Land Uses: . 2 am		a Alassie
	Building Condition - Facade	tar T	returnes"
	Integrity: 1 23		,
	Bibliographical References: (books, artic	•	
TO.	1) Summit Country Record	land Assessor Records,	Summit
}~~ 1	1 .		
27	Country Couttoure, Loslo		
MENTS	Country Couldonse, Look		
30CUNENTATION	Country Couldonse, Look		
DOCUMENTA.	Country Couldonse, Loole		
DOCUMENTA	hounting houthouse, hooli	ele, lit.	
ODE G	SLIDES	ele, lut.	
DOU DOC		ele, lit.	1977
DOE G	SLIDES	Black & WHITE PHOTOGRAPHS Date of Photos Oct.  Views: Front Side	1977 Rear Other
DOU DOC	SLIDES	BLACK & WHITE PROTOGRAPHS	1977 Rear Other of Significance
DOE G	SLIDES	SLACK & WHITE PROTOGRAPHS  Date of Photos Oct.  Views: Front Side  Areas  MAY 5 1978 Ab	1977RearOther of Significance original Americans
PHOTO RECORD BOO	SLIDES  Date of slides () (9.77)  Views: Front Side Rear Other  Category: District Building Site Malin-Reare  Significance:	BLACK & WHITE PROTOGRAPHS  Date of Photos Oct W  Views: Front Sida  Areas  MAY 5 978 Ab  X Ar	A977 RearOther  of Significance  original Abericans riculture chitecture e Arts
PHOTO RECORD BOO	SLIDES  Date of slides () (1777)  Views: Front X Side Rear Other  Category: District Ruilding Site Malhi-Risance  Contributory Not Contributory	BLACK & WHITE PHOTOGRAPHS  Date of Photos Oct.  Views: Front Side  Areas  AAA  AAA  AAA  Co	RearOther of Significance original Americans riculture chitecture e Arts
PHOTO RECORD BOC	SLIDES  Date of slides () (977)  Views: Front X Side Rear Other  Category: District Building Site Malin-Resource: Contributory Not Contributory Register Status:	SLACK & WHITE PHOTOGRAPHS  Date of Photos Oct V  Views: Front X Side  Areas  Areas  Areas  Areas  Areas  Areas  Areas	Rear Other  of Significance  original Americans  riculture  chitecture  se Arts  marrication  mservation  ducation
PHOTO RECORD BOO	SLIDES  Date of slides () (977)  Views: Front  Side  Rear Other  Category: District  Building  Site  Malin-Risaue  Significance: Contributory  Not Contributory  Not at the Automate National	SLACK & WHITE PHOTOGRAPHS  Date of Photos Octor  Views: Front Side  Areas	Rear Other  of Significance  original Americans  riculture  chitecture  e Arts  mannication  mservation  ucation  ploitation/Settlement  dustry
PHOTO RECORD BOO	Date of slides () (977)  Views: Front  Side  Rear Other  Category: District  Building  Site  Malin-Russus  Significance: Contributory  Not Contributory  Not Contributory  Register Status: Landwark  National  State  Century	SLACK & WHITE PHOTOGRAPHS  Date of Photos Och W  Views: Front Side  Areas  Areas  Areas  And  And  And  And  And  And  And  An	Rear_Other  of Significance  original Americans  original Am
DOU DOC	SLIDES  Date of slides () 1977  Views: Front X Side Rear Other  Category: District Building Site Malin-Russus  Significance: Contributory Not Contributory Not Contributory Register Status:  Landwark National State Century Local Potential	SLACK & WHITE PHOTOGRAPHS  Date of Photos Oct.  Views: Front X Side  Areas  Are	Rear Other  Of Significance  original Americans riculture chitecture is Arts imperca imminisation inservation inservation inservation ploitation/Settlement idustry
PHOTO RECORD BOO	SLIDES  Date of slides (1977)  Views: Front  Side  Rear Other  Category: District  Building  Site  Melin-Risaue  Significance: Contributory  Not Contributory  Not Contributory  Not at the Automate  National  State  Century  Local  Potential  Funding: Yes  No  Tax Reform	SLACK & WHITE PHOTOGRAPHS  Date of Photos Oct W  Views: Front X Side  Areas  Ar	Rear Other  Of Significance  original Americans riculture chitecture e Arts manication mervation ploitation/Settlement dustry litary ming mority Groups plitical creation cligical
PHOTO RECORD BOO	SLIDES  Date of slides ( ) ( ) ( ) ( ) ( ) ( ) ( ) ( ) ( ) (	SLACK & WHITE PHOTOGRAPHS  Date of Photos Oct W  Views: Front X Side  Areas  Ar	of Significance original Americans riculture chitecture e Arts manication mervation ploitation/Settlement dustry litury mority Groups olitical creation

Architect/Builder: Malenown

Building Type/Style: Commercial

Building Materials: Wood

Restoration Potential: Remodeled

Description of structure's physical appearance and significant architectural feature (include additions, alterations, ancillary structures, and landscaping if applicable)

Wood facade with central entry, arched flowhad by two window openings containing forty- right panes of glass (somewhat out of character of the period). A sloping canopy extends from the facale out over the side-swolks.

Statement of Historical Significance:

The old "Palace Meat thouse partially evellapsed in ca. 1966 (69) and its walls were behindt with romeste block. In 1977 Sunn Classic Pittues "leased" the structure and semodeled the facade, which fits into the Rharader of the town.

W.C.L.

RESE	ARCHER: Paidis & Watarianie	P.C. 130 SITE NO. 5U-10-63
DATE		Demolition Date:
	STRUCTURE/STTE IN	FORMATION FORM
TOT	Name and a second	
5	Street Address: 541 No. Main &	the Plat PC Block 9 Lot 12
A	Present Owner: Jess W & Velma M. W	Name of Structure:
IDENTI	Owner Address: Box 702 Partility 1 Ut. 84	Original Owner:
	Date of Construction: Law. 1908	
Ira	Present Use: Single family residential	Prolic Industrial
/usi	Multi-family residential Agricultural	Comercial X Vacant
TON	A	
coudition/use	Original Use: Commercial Adjacent Land Uses: Commercial	Future Planned Use: Commercial
3	Building Condition:	Occupants: "Silver drouglake
	Integrity: 1 2 3 X	Kuta
		7
	Bibliographical References: (books, articles, rec	cords, interviews, old photographs and maps, etc.)
****	Summit lounty Kecond	la + Assessor Récorde, Summit
	Louis Louis Volume	
23	Tail Para	Lite Lite 1907.
五百五	2) I am man tain	State 1901.
ocumentation	2) Sanborn Moop , Fach. 3) Saturier with these ?	Such + non mc Polin, March 8,
DOCUMENTA	3) Landon Woop , Fach 3) Laterier with those P 1978. 4) Latel State Lagotteer o	Such + non mc Polin, March 8,
מסכת	2) Sanborn Moop , Fara 3) Satoview with Flacer P 1978. 4) Litaly State Stagetteer of 1921, P. 160.	Lity, Mts., 1901. Buck & March 8,
מסכה	3) Landon Woop , Fach 3) Laterier with those P 1978. 4) Latel State Lagotteer o	Such + non mc Polin, March 8,
	2) Sanborn Moop), Fara 3) Saturier with Flaser ( 1978. 4) Istali State Stagotteer of 1921, P. 160.	Such & MITE FOTOGRAPHS
מסכה	2) Sunborn Mop! Fach.  3) Statewiew with these I [978.  4) Ital State Logottee & [977]  SLIDES	Business Dieday, 1920- BLICK & WHITE PHOTOGRAPHS
מסכה	2) Sanborn Moop , Fara.  3) Statemen with these I [978.  4) Litaly that Logother of [977.]  SLIDES	Business Dieday, 1920-  Business Dieday, 1920-  BLACK & WHITE PHOTOGRAPHS  Date of Photos Oct., 1977  Views: Front X Side Rear Other  Areas of Significance  Aboriginal Apericans  Agriculture
מסכה	2) Sanborn Woop Tank  3) Starview with these Tolder  1978.  4) Italy that Lagottee S  1921, p. 160.  SLIDES  Date of slides Ort. 1977  Views: Front X Side Rear Other  Category: District X  Building  Site  Molfi-Resource:	Areas of Significance  Aboriginal Apericans  MAY 5 1978 THE PROTOGRAPHS
PHOTO RECORD DOCU	2) Sanborn Moff, Fara.  3) Stateview with Hazel 5 1978.  4) Letal Hate Lagotteev of 1921, p. 160.  SLIDES Date of slides Oct. 1977  Views: Front X Side Rear Other  Category: District X  Building Site  Molti-Ressure	Such tran McPolin, March 8,  Business Dieday, 1920-  Black & WHITE PHOTOGRAPHS
PHOTO DOCU	2) Sunborn Woof Tank  3) Substitute with the set of 1978.  1978.  1978.  1978.  State State Substitute of 1977  Views: Front Side Rear Other  Category: District X  Building Site  Molfi-Resource  Contributory X  Not Contributory  Register Status:	Business Dieday, 1920-  Business Dieday, 1920-  Black & MHITE PHOTOGRAPHS  Date of Photos Oct., 1977  Views: Front X Side Rear Other  Areas of Significance  Aboriginal Americans  Agriculture  Architecture  The Arts  X Commerce  Commication  Conservation  Education
PHOTO DOCU	2) Surboun Woof Touch  3) Statemen with these 1  1978.  4) Lital State Security  1921, P. 160.  SLIDES  Date of slides Oct. 1977  Views: Front X Side Rear Other  Category: District X  Building  Site  Molfi-Resource  Contributory  Not Contributory  Register Status:  Landmark  National	Business Dieday, 1920-  Business Dieday, 1920-  Black & MHITE PHOTOGRAPHS  Date of Photos Oct., 1977  Views: Front X Side Rear Other  Areas of Significance  Apriculture Architecture The Arts X Commerce Commication Conservation Exploitation/Settlement Industry
PHOTO RECORD DOCU	2) Sunborn Woof Touch  3) Statemen with these 1  1978.  4) Lital State Accounce of 1977.  Place of slides Octa-1977  Views: Front X Side Rear Other  Category: District X  Building  Site  Molfi-Resource  Contributory  Not Contributory  Register Status:  Landmark	Such tran McPolin, Warch 8,  Business Disclary, 1920-  BLACK & MHITE PROTOGRAPHS
מסכה	2) Surborn Woof Tank  3) Surborn with Share 1  1978.  4) Lital State State Societies of 1977  Views: Front Side Rear Other  Category: District Suilding Site  Melti-Resoure  Significance: Contributory  Not Contributory  Register Status:  Landbark  National State  Century  Local  Potential State  Funding: Yes No Tax Reform Act	Business Disclory, 1920-  Business Disclory, 1920-  Black & WHITE PHOTOGRAPHS  Date of Photos Oct 1977  Views: Front X Side Rear Sther  Areas of Significance  Aboriginal Aftericans  Agriculture  Architecture The Arts  Commerce Commication Conservation Education Education Exploitation/Settlement Industry Malitary Mining Mining Mining Mining Mining Mining Folitical Recreation
PHOTO RECORD DOCU	2) Sanborn Woof touk  3) Shirten with these 1  1978.  4) Ittal that Sanotten of 1979.  SLIDES  Date of slides Oct. 1977  Views: Front Side Rear Other  Category: District X  Building  Site  Molfi-Resoure  Significance: Contributory  Not Contributory  Register Status:  Landmark  National  State  Century  Local  Funding: Yes No Tax Reform Act  Type:	Business Disclary, 1920-  Business Disclary, 1920-  Black & WHITE PHOTOGRAPHS  Date of Photos Oct. 1977  Views: Front X Sids Rear Other  Areas of Significance  Aboriginal Americans  Agriculture Architecture The Arts  Connerce Commication Conservation Education Exploitation/Settlement Industry Military Military Mining Minority Groups Folitical Recreation Religion Science
PHOTO RECORD DOCU	2) Surborn Woof Tank  3) Surborn with Share 1  1978.  4) Lital State State Societies of 1977  Views: Front Side Rear Other  Category: District Suilding Site  Melti-Resoure  Significance: Contributory  Not Contributory  Register Status:  Landbark  National State  Century  Local  Potential State  Funding: Yes No Tax Reform Act	Business Disclary, 1920-  Business Disclary, 1920-  Black & WHITE PHOTOGRAPHS  Date of Photos Oct. 1977  Views: Front X Sids Rear Other  Areas of Significance  Aboriginal Americans  Agriculture Architecture The Arts  Connerce Commication Conservation Education Exploitation/Settlement Industry Military Military Mining Minority Groups Folitical Recreation Religion Science

Architect/Builder: Junganowa) Building Materials: Wood Restoration Potential: Conmercial

Description of structure's physical appearance and significant architectural features

Building Type/Style: Vittoria

(include additions, alterations, ancillary structures, and landscaping if applicable)

wood bracketed cornice. Remodeled in about the early 1970s, the structure now has oluminum siding with two aluminula out still golden wood shutton on the upper florade. Below the main entrance is situated between two display windows, having stone extending from

Statement of Historical Significance: Locatilutory ferrod remmercial structure. the building housed in the 1920s, the residence and bareeshop of Williams WX Youghton.

į.	C: TOW	D: CONSTRUCTION DATE
RESE DATE	ARCHER: Paid of Motorianie : March 1978	P.C.131 SITE NO. SU-10-64  Demolition Date:
		Information form
DENTIFICATION	Street Address: 551 No. Main Present Owner: AttauV. Du Owner Address: Para Lity, ut.	
N/USE	Date of Construction: \898  Present Use: Single family residential  Nutri-family residential  Agricultural	Public Industrial Commercial Vacant Park
COMPLETON/USE	Original Use: Commonwell for Adjacent Land Uses: Commonwell Building Condition: South The Integrity: 1 2 X 3	Occupants:  " Wain Future Planned Use: Communical Occupants:  " Wain Futural and Hardware"
DOCUMENTANTOR	Bibliographical References: (books, articles  1) Summit Lounty Record  Lounty Louthouse, Kook  2) Landron Waps, Poul  3) La Paul Record, Octo  4) The Solt Lake Kill	et + assessor kecolas, communication, later. Little, later. 1900 + 1907. Lew 15, 1898.
PHOTO	SLIDES	Black & White Photographs
吳思	Views: Front Side Rear Other	Views: Front Side Rear Other
_	Views: Front Side Rear Other  Category: District Building Site Molli-Recover.  Significance: Side Rear Other	Views: Front Side Rear Other  Areas of Significance  Abordginal Americans Agriculture Architecture The Arts Commerce
_	Views: Front Side Rear Other  Category: District Building Site Molti-Resource:  Contributory Not Contributory  Register Status:  Landwark National State Century	Areas of Significance  Aboriginal Americans Agriculture Architecture The Arts Commerce Communication Conservation Education Education Endustry Mulitary Mulitary
CLASSIFICATION REC	Views: Front Side Rear Other  Category: District Building Site Molti-Resource:  Contributory Not Contributory  Register Status:  Landwark National State	Areas of Significance  Aboriginal Americans Agriculture Architecture The Arts Commerce Communication Conservation Education Education Exploitation/Settlement Industry Mulitary Mulitary Munical Minority Groups Political

Architect/Builder: Jl. Q.

Building Type/Style: Victoria

Building Materials: Wood Restoration Potential: Wood

Description of structure's physical appearance and significant architectural feature

(include additions, alterations, antillary structures, and landscaping if applicable

Levo story frame commercial building with a shed style roof and broshotals wood comice a ten foot wide (about holpto height ) shuter-( exected at about the same time) Sits to the mouth and forms apart of the building. The main section has a southon entry to the main section has a moderate entry beview that upper story and another entry window ward fourth display window to the south to the second to the second and windows of the first floor. The second level and two window openings.

Statement of Historical Significance: Built approximately four months often the 1898 fire this structure served as a confectionary with the second story functioning as the Odd Hellows Hall. The building, known by local residents are the "hundred foot hall" E because of I.O.O.F. Hall the structures length), was westers In October 1898 by Thomas Light. The one story section to the north rewed on the office, and the building was a confectionary and social Roll. In 9907, the first floor was vacanty while the upper story continue as a social gothering place. Eventually the entire structure served in this capacity.

,	Q	C: TOWN  D: CONSTRUCTION DATE  E: SIGNIFICANCE  /	۶
	RESEADATE:	P.C.132 SITE NO. SU-10-65  Demolition Date:	-( •(
SIGNIFICANCE	IDENTIFICATION	STRUCTURE/SITE INFORMATION FORM  Street Address: 557-559 No. Main Plat PCS Block 9 Lot 15	P()
* ~ A: Aiea of	condition/use	Date of Construction:	b t in
118	Coxpl	Original Use: Lommorcial  Adjacent Land Uses: Lommorcial  Building Condition: Pool  Integrity: 1 2 3 %  Future Planned Use: Uncontain  Occupants: Vacant.	1 H H T
)	Documentation	Bibliographical References: (books, articles, records, interviews, old photographs and caps, etc.)  1) Summit Lounty Recorder + Assessor Records, Summit  Lounty Courthouse, Loalville, Ut.  2) Sanborn Maps, Parkelity, Ut., 1900 41907.	
)	PHOTO RECORD	SLIDES	
	CLASSIFICATION	Category: District	
illa	1	d	

Building Type/Style: Victorian Architect/Builder: Unknown Building Materials: Wood Restoration Potential: Pool Description of structure's physical appearance and significant architectural features (include additions, alterations, ancillary structures, and landscaping if applicable) One story frame building with a flat rook and destatine wood comine. The structure is command has there, unother out other babinib an entry flanded by a display window topped by six transoms. curently the structure is in pools Boyard. physical sondition and a potential public Statement of Historical Significance: Contributory as a commerce structure; also, having served as a station fourtere Salt Lake tity Stage line. In 1900 the building functioned as a baloon in the rotte lection, and as solven in the south Dalp. By 1907, the build-Eling was lengthened, and the north part [Downed a Dand Doundry, while the south end Round a develling-

Don Haut

Architect/Builder: g. H. Warchal, contracts Building Type/Style: Hital
Building Materials: Build
Restoration Potential:

Description of structure's physical appearance and significant architectural features (include additions, alterations, ancillary structures, and landscaping if applicable)

The front section protected adjue with a float hoop.
The front sections protected out from between two others sections. Various detailing includes bracketed comice, segmental arches, donic columns, who he will and open air ventatlet align with the window boys and which are outlined by a brick boarder.

Statement of Historical Significance: Le Mew Park Hotal replaced the old Farks lity Hotal subside bruned in July 1912. Sources indicate this building the built by Lace "people" of Park lity. The Henry Springes Commercial Club raised money for the structure of the structure ferminates with Henry Brain heading the very of plastoons. Henry Brain heading the very of plastoons. 1913 and managed by Miss mail O'Keefe Lotal root is purt at \$22, 455.

HSTORY

1766 - New Pare 1947 - Par Con.

	ì	2 3 4 5 6 7 8 9 10 11 12 1 2 3 1 C: TOWN	D: CONSTRUCTION DATE R: SIGNIFICANCE
:		ARCHER: Failest. Votationni	P.C. 134 SITE NO. SU-10-67
.   ]	DATE	: march 1978	Demolition Date:
-	•		œw.i
		STRUCTURE/SITE INFORM	
	No.	Variable and the control of the cont	C.
· E	CAT	Street Address: La. 583 No. Main	Plat PCSBlock 9 Lot 19-21
FICAN	ENTIFI	Present Owner: Don. L. Willecam	Name of Structure: _ Za-Zg o
OF SICNI	IDEN	Owner Address: Law, 191  Perfe Lity, 1ets,	Original Owner: -
(SE)		Date of Construction: La. 1900	1.
	ᄄ	• • • • • • • • • • • • • • • • • • • •	white Industrial II
	Sn S	•	Park Vacant X
	110	Original Use: Possibly a Dwelling	Future Planned Use: Jinanoum)
	OXDITION/USE	Adjacent Land Uses: Lonnovial	Occupants:
	Ö	Building Condition: 4	Vacanti (?)
-		Integrity: 1 2 3 X	S. C. O.A.
	Ī	Bibliographical References: (books, articles, records,	interviews, old photographs and mamps.:etc.)
	ē		Assessor Records, Summit
	MENTANTON	Lounty towithouse, Coalm	ele, Uti
İ	百	2) biterview with Fraser	Burk + nan McPolin,
	מפכו	march 8, 1978.	
		3) Sanborn Maps, Park	Lety, Ut., 190041907,
-	, 2	SLIDES	BLACK & WHITE PHOTOGRAPHS
PHOTO	RECORD	Date of slides Oct. 1977  Views: Front X Side Rear Other	Date of Photos Oct. 1977  Views: Front X Side Rear Other
	- 1	Category: District X	Areas of Significance
		Building Site	Aboriginal Americans
			MAY 5 1978 Agriculture Architecture
	2	Significance: Contributory  Not Contributory	The Arts Commerce Communication
	ATTC	Register Status:	Conservation - Education
	CLASSIFICATION	Landrark National	Exploitation/Settlement Industry
	4SSI	State Century Local	Military  Mining  Minority Groups
-	נו	Potential X Tax Reform Act	Political Recreation
	-	Type:	Religion Science
		Public Accessibility: Yes X No Limited	Socio-Humanitarian Transportation
_	-	Mapped File	
<b>L</b>	$\sim$	000000000000000000000000000000000000000	nnnnnannnand

Architect/Builder: Undnown

Building Type/Style: Victorian --

Building Materials: Wood Restoration Potential: Period

Description of structure's physical appearance and significant architectural features (include additions, alterations, amillary structures, and landscaping if applicable)

One story frame with flat roof and wood comice. The side facing main has two saturate aties, agained whenthe it painted pind, and with the shutters, its appearance falls out of character.

Statement of Historical Significance: A develling contributory the residence for man street merchants. 9591 two un totte staribur avoit 1929 My + moss. Hofstein resided in the dwelling, no goda welsterd a go exerciso sever dua the east side of main.

ر. [ ت	Ó. (	ō ở ở ổ ổ ở ổ ổ ổ ổ ổ ổ ổ ổ	O O O O O O O O O O O O O O O O O O O	C F
); ; ; ; ; ; ; ; ; ; ; ; ; ; ; ; ; ; ;	RESEA DATE:	RCHER: Filip of Motorianie March 1978	Demolition Date:	GIVI 19
)4 )5		STRUCTURE/SITE INF	ORMATION FORM	use 6
) 6	<b>3</b> 1	The state of the s		-
)7	E S	Street Address: 591 Main	PlatPCS Block Q Lot Co. 2	-1
) §	IAI	Present Owner: Diele Doty	Name of Structure: -	
STOVE	DENTIFICATION	Owner Address: Para Lity, lit.	Original Owner:	- .≓1
) (3)		Date of Construction: La. 1899; Re	Quiet in 1972 (see next page)	REGISTER
ا". C	ŀ	Present Use: Single family residential	Ralic Ladistrial	Eg -
Оіз	OJIDITTON/USE	Multi-family residential	Conservated Vacant	SULVES
#C	101.	Original Use: Communical Coloron	?) Future Planned Use:	-
)is	iri	Adjacent Land Uses: Commorting	Occupants:	H
J ic	S	Adjacent Land Uses:	"The Lamily Jewels"	T. C
O17		Building Condition: Lord	90	25.24
Si C		Integrity: 1 2 X 3		Įž.
<u> </u>		Bibliographical References: (books, articles, rec	cords, interviews, old photographs and maps, etc.)	-
0		- D & Reco	del d'assessor Records	
0	Traston	1) Stemmes stored	and loodville lite.	
0	TA	Summer Country Court Don	0 (4 11+ 190041907	
0	말	2) Sanborn Waps, Par	12 may, mos. 11100-11101.	
0	BOCUME	sacto still wind the total	ser Bucked Noon McPolin	
Q				
0		4) Utah State Historical dois	ety Putting Silvary.	$\dashv$
0	0.2	SLIDES	Date of Photos Oct. 1977	
0	PHOTO RECORD	Date of slides Oct. 1977 Views: Front X Side Rear Other	Views: Front X Side Rear Other	- [
0	12 8		Areas of Significance	1
0		Category: District X Building	MAY 5 1978 Aboriginal Americans	
0		Site Molti-Resource	Agriculture Architecture	ı
O		Significance: Contributory	The Arts  Commerce	
0	7		Communication Conservation	
0	ATI	Register Status:	Education Exploitation/Settlement	1
0	CLASSIFICATION	Landwark National	Industry Military	ł
0	SSI	State	Mining Mining Windrity Groups	
O	Y I	Local Potential  Yes No Tax Reform Act	Recreation	
0		Funding: Yes No Tax Reform Act	Religion Science	
0		Public Accessibility: Yes X No limited	Socio-Heranitarian	
0	. ]	Mapped File		
* * 1. POP-14-14	1			=

Architect/Builder: Whown

Building Materials: Wood

Building Type/Style: Lower

Restoration Potential: Storal

Description of structure's physical appearance and significant architectural features—
(include additions, alterations, ancillary structures, and landscaping if applicable)

One story frame with botten siding and in flat rook. Remodeling (1972) Ras mains compatable.

the upper facade has thee window bays, while the lower contains an entry. On the house window openings central on the north end, and an entry to the on that the north services the upper story. Single doire columns flands the north entry, and have probably added later (2013).

Statement of Historical Significance: This commovial Abuiltuse

Derved as an early post-1898 fire soloon.

Its later owner were members of various Park lity otheric groups.

In the 1920s the Hold falsel Clubs

Rooms," owned by W.J. Kappuss, occupied the

structure. Sam De Angela, an Italian business.

Theehs.

it nevertheless appears compatable unte the Rictoric district.

STORY

Researcher: Date:

## Utah State Historical Society Historic Preservation Research Office

## **Structure/Site Information Form**

IDENTIFICATION =	Street Address: 591	main	· · · · · · · · · · · · · · · · · · ·		Plat <b>₹</b> s B	31.9 Lot = 23
	Name of Structure:	mily Jews	20		T. R.	S
F	Present Owner: Rice	Lazal E &	mary J	Joughty D	UTM:	
IDE	Owner Address: P.O.	130x 1476,	Para Cit	0 4	60 Tax #: 17	1-136A
2	Original Owner:			on Date: 1972.		n Date:
AGE/CONDITION/USE	Original Use: Lom	meinl				
	Present Use:				Occupa	nts:
<u> </u>	☐ Single-Family	□ Park	□ Vacant			
<u></u>	☐ Multi-Family ☐ Public	<ul><li>☐ Industrial</li><li>☐ Agricultural</li></ul>	□ Religiou □ Other	S		
Ö	⊈_Commercial	_ / igilouitatu.				
GE/(	Building Condition:		Integrity:			
∢	□ Excellent	□ Site	☐ Unaltered			
		□ Ruins	☐ Minor Alterate ★ Major Alterate			
3	Preliminary Evaluation:			Final Register S	Status:	
STATUS <b>Q</b>	□ Significant	00,000,000	الملاه	☐ National Landmark		
ATL	© Not Contributory June	eligolde fo	,	<ul><li>□ National Register</li><li>□ State Register</li></ul>	☐ Multi-Resource☐ Thematic	
ST	□ Intrusion	~~~~~~~~~~~~~~~~~~~~~~~~~~~~~~~~~~~~~~		- State Hegister	2 Mematio	
4	Photography:					
	Date of Slides: \0 77	2.04	Date of	Photographs: \0/7	7	
DOCUMENTATION	Views: Front ☐ Side ☐ Rear ☐	Other L	views:	Front Side Rear I	Utner L	
ΤΑΤ	Research Sources:	<b>.</b>				
N N	☐ Abstract of Title  □ Abstract of Title	☐ Biographical Encycle	onediae	<ul><li>□ LDS Church Arc</li><li>□ LDS Genealogic</li></ul>		
2	X Plat Map	☐ Obituary Index	opedias	¬ <b>p</b> CU of U Library	al Godlety	
၀	Tax Card & Photo	County & City Histor	ies	□ BYU Library		
Ω	☐ Building Permit	Personal Interviews		□ USU Library		
	□ Sewer Permit Sanborn Maps	Newspapers Utah State Historical	Society Library	□ SLC Library □ Other		
	Samborn waps	Otali State Historical	Society Library	Li Ottlei		
	Bibliographical Referen	Ces (books, articles, reco	ords, interviews, old	photographs and maps,	etc.):	
	Bibliographical Referen	Ces (books, articles, reco	ords, interviews, old	photographs and maps,	etc.):	

See proceding form

1	5	)
	ARCHITECTURE	

5	Architect/Builder:							
	Building Materials:	В	uilding Type/Style:					
ARCHITECTURE	Description of physical appearance & significant architectural features:  (Include additions, alterations, ancillary structures, and landscaping if applicable)							
ARCF	Lee pre	uding for	M					
6	Statement of Historic	al Significance:						
HISTORY (	<ul> <li>□ Aboriginal Americans</li> <li>□ Agriculture</li> <li>□ Architecture</li> <li>□ The Arts</li> <li>□ Commerce</li> </ul>	☐ Communication ☐ Conservation ☐ Education ☐ Exploration/Settlement ☐ Industry	☐ Military ☐ Mining ☐ Minority Groups ☐ Political ☐ Recreation	☐ Religion ☐ Science ☐ Socio-Humanitarian ☐ Transportation				

Dee peciding form

	0	0 0 0 0 0 0 0 0 0 0 0 0	D: CONSTRUCTION DATE E: SIGNIFICANCE
	T 2	C: TOWN	P.C.319 SITE NO. SU-10-69
	RESEAR	CHER: Pailipt, Violatianni	Demolition Date:
2	DATE:	margo 1978	
3	•	• •	AD UST
5-		STRUCTURE/SITE	Information form
5	<b>=</b> .		1
17	di l	street Address: 628 no. Mai	Plat PCS Block 25 Lot 5-8
	Ja T	Present Owner: What + Helen A	lucicz Name of Structure:
SIGNIFICANCE	DENTIFICATION	Present Owner: Watt + Helen a Owner Address: Paul City, ut	Original Owner:
OF SIC	<b>)</b>	Fact tity , and	
) (3		Date of Construction: 1962	Industrial
) ·ຼື	11.3	Present Use: Single family residential	Park
Оіз	/USE	Agricultural	Park
₩C	ogibirrion/	o : tuel Heat	Future Planned Use:
SiG O		Original Use: Adjacent Land Uses:	Occupants:
() r.	9	Building Condition:	"The Lypsy's Umi" Restaurant
Oiz Oiz		Integrity: 1 2 3	Radaulant
Oia			es, records, interviews, old photographs and maps, etc.)
0		Bibliographical References: (books, article	
O	tranton		
О	Z Z	•	
0	是		•
0.	BOCOMEN		
0			
0		SLIDES	BLACK & WHITE PHOTOGRAPHS
0	PHOTO	Date of slides Oct. 1977  Views: Front X Side Rear Other	Views: Front Side Rear Other
0	PH		Areas of Significance
0		Category: District X Building	MAY 5 1978 Aboriginal Americans
0		Site Multi-Resoura	Architecture The Arts
0		Significance: Contributory	Commerce
0	2		Conservation Education
0	4,	Register Status:	Exploitation/Settlement Industry Mulitary
0	,,,,,,,,,,,,,,,,,,,,,,,,,,,,,,,,,,,,,,,	National State	Mining  Minority Groups
<u> </u>	. 1 3	Century Local Potential	Folitical Recreation
	16	Funding: Yes No Tax Refo	Religion Science
. (	1 .		Socio-Hermitarian Transportation
		Miblic Accessionary	
*	_	Mapped FILE	

Architect/Builder:

Building Type/Style:

Building Materials:

Restoration Potential:

Description of structure's physical appearance and significant architectural feature (include additions, alterations, ancillary structures, and landscaping if applicable)

RCHITECTURE

Statement of Historical Significance:

STORY

	9 (		D: CONSTRUCTION DATE E: SIGNIFICANCE	F
	RESEA	ARCHER: Pailip of Notarianni	P.C.317 SITE NO. SU-10-70	
2 1	DATE:	<u> </u>	Demolition Date:	છ. મ
3	•		·	0.00 ₩
\$	ı	*** ****** *****	אינותיים וגאיים אוני מיים אוני	use e
5		STRUCTURE/SITE IN	FORMITCH PURM	=
SIGNIFICANCE	DENTIFICATION	Street Address: 614 No. Whain Present Owner: Harry F. Road	PlatPCS Block 25 Lot 3-4 Name of Structure: - Original Owner: -	7 6
	HIA	Owner Address: Park Lity, Ut.	Reportably Water Dame	=1
, 19 19 19 19 19 19 19 19 19 19 19 19 19		Date of Construction: Low. 1927 (J.		. 23.
) ;; );3	cognitation/use	Present Use: Single family residential	Public Industrial Vacant Park	RECESTER STATUS
)# )is	T10	Original Use: Description	Future Planned Use:	
) rs	ie.	Adjacent Land Uses: Lommouse	Occupants:	H.
)17	ü	Building Condition:	"Skyline Realty"	O AND
Si C		Integrity: 1 2 X 3		OAX OAX
)18		Bibliographical References: (books, articles, re	ecords, interviews, old photographs and maps, etc.)	}
	DOCUMENTANTOM	1) Summit Lounty Rec	me I as a la sosse un Karonda.	
O		·		+
0	PHOTO RECORD	SLIDES	BLACK & WHITE PHOTOGRAPHS  Date of Photos  Views: Front Side Rear Other	_
0 0 0 0	CATION	Category: District Building Site MolHi-Resource: Contributory Not Contributory Register Status: Landmark	Areas of Significance  Aboriginal Americans Agriculture Architecture The Arts Commerce Commission Conservation Education Education Industry	
0000	CLASSIPICATION	Funding: Yes to Type:	Religion Science Socio-itanitarian	
0		Public Accessibility: Yes No Limited Mapped File	Transportation	1
	-3		•	4

Architect/Builder: Junhammer
Building Materials: Wood

Building Type/Style: Residential
Restoration Potential:

Description of structure's physical appearance and significant architectural features (include additions, alterations, ancillary structures, and landscaping if applicable)

Atrano dwelling with hip roof. Some attention has taken place in thebrildings conversion to a commercial property. The interior has been significance, allows.

Statement of Historical Significance: The dwelling, in the context of the distinct, its contributory as a muchante residence Walter Dane, reportedly the first Sofaway manager in Park lity, built the thursture.

Mus. Emily Wilde, local resident, lived in the structure until several years

HYSTON

	Q (	9 9 9 10 11 12 1 2	D: CONSTRUCTION DATE	E: STORIFICNCE	<u> </u>
	-	C: TOWN	P.C.472 SITE NO. SU	-10 73 1	<u> </u>
- Carlotte	RESEA	RCHER: Pailing Motarianni			w
	DATE:		Demolition	Date:	ë.
3					e en
۴.				,	350 9
5		STRUCTURE/SITE IN	HFORMATICH FORM	•	a.
<b>4</b>	76			• -	1
7		Street Address: Helenane.	Plat PCS Block 56 Lot	<u>1-2</u>	<b>1</b> 3
ÿ	01	Present Owner: Havy & + Sydne	Name of Structure: —	•	0
SE SE	E	Owner Address: Road	Original Owner: —		-
SIGNIFICANCE	E I	Owner Address: Road Park Kity, let	_		]=1
6		1 = 6 6		•	i.g.
1.質		Date of Construction: 1899			cisi
)		Present Use: Single family residential	Public Industrial Commercial Vacant		Si Si
£1(	USE	Multi-family residential	Park	•	SPLV.
)*	1		n n n n n n n n n n n n n n n n n n n	4	1""
)15	ogipirton/use	Original Use: Develoing Adjacent Land Uses: Communication	Future Planned Use:	mercial .	-
) II.	.E.	Adjacent Land Uses: Commercial	Occupants:		HIC
)17	8		mendet) Ski Shop	•	3 14
)ia		Integrity: 1 2 3 X		•	OR.
) 19 ) 19		· .			
<u> </u>		Bibliographical References: (books, articles,	records, interviews, old photographs and maps,	اوند.) م	
_	=				
C	2	The second secon		<b>₩</b>	
0	Enrayton	2) Sandon Maps,	Park city Uton 19	00+1907	•
0	불	2) sanson 1 aprol			
0	NO COL		•		
O				·	
0			BLACK & WHITE PHOTOGRAPHS . 2		╬.
0		SLIDES	hate of Photos Auri 10	177	
0	PHOTO	Date of slides Other Other	Views: Front X Side X	RearOther	_
0	d		Areas of	Significance	+
0		Category: District X Building		ginal Americans	
Ō		Site Molti-Resource	MAY 5 1000 Agric	ulture tecture	
0			The A	lrts	
	_	Significance: Contributory X		mication	
0	2	Not Contributory	Educa	ervation ation	
0	1	Register Status:	Explo Indu	oitation/Settlement stry	٤
0		Register Status:  Landmark National State Century Local Potential  Tax Reform A	Muli W Mini	tary	- 1
0		Century	Mino	rity Groups tical	-
O	.	Potential Tax Reform A	Recr	ration	
O	• •	Funding: Yes No Isak Relocation Type:	Scie		
0		Public Accessibility: Yes X No Limited	Soci	o-Muanitarian Ispórtation	
0		Mapped File		-	
	_				
	3				

Architect/Builder: Manown
Building Materials: Wood

Building Type/Style: Residential
Restoration Potential: Houle

Description of structure's physical appearance and significant architectural features (include additions, alterations, ancillary structures, and landscaping if applicable)

duo story frame with a goble hoof and a back portion tracted with a hip soof. the front has a bour window (attired), with a downer on the west portion of the home. I do note front pouch has been removed and substituted with wow. A pouch that existed on the last has been completely hemoved.

Statement of Historical Significance: A dwelling, londishutary to the district, Raving housed molekants.

In 1887 about show the property belonged to the luminest Jumber Lo. In 1911, lot 2 was the property of the Kimbrale Bross.

STUTE

O

 $\circ$ 

O O 0

Architect/Builder: White Building Type/Style: Victorian —
Building Materials: Wood

Restoration Potential Hood

Description of structure's physical appearance and significant architectural feature

Good eleta bear their smart grate and land brackette Towner. One control indented containe between two windows. office lower. portion of the facole Row been united with à ceramic tile (ca,1940s). a smaller frame E stratue de attached to the north and seves es and seves es and seves es and seves es estate de front.

Statement of Historical Significance: dans "soloon," Raing saved as one ofrom 1907, still stands as the chains ofta Ontario mine in February 1978.

. 1	0 0	5 0 0 0 0 0 0 0 0 0 0 0 0 0 0 0 0 0 0 0	D: CONSTRUCTION DATE E: STONIFICANCE F
	ĭ	C: TOWN	Su-10-72
1	DESEA!	RCHER: Paie of Yorking	P.C. 312 SITE NO. 5U-10-73
	DATE:	- 10 m 03	Demolition Date:
3	DAIL.		# DEPT.
٠.			Seriou consid
5		STRUCTURE/SITE INFORM	ATICA FORA
۲.	Hei	W. A. C.	PlatPCS Block 24 Lot 9-22
7 EU	CATTON	Street Address: 588 Wain	
ICANO	27	Present Owner: Oppin Monthship	Name of Structures of Richards
) in	DENTA	Present Owner: Opin monthship Owner Address: To Daniel m. Willand Owner Address: By 263, Park Ling,	ut.
OF SI		120.6	AEC.
) . j		Date of Construction: 1898	Industrial
۶ (	173	UTDSAIL LINE . Clasta engity restrantial	Public Industrial Vacant Compercial Vacant
) <sub>13</sub>	/usi	Agricultural	Park
J*	TO I	Original Use: Commercial (Mottraly)	Future Planned Use: Commercial
)15	oķid <b>itio</b> il/usē	Adjacent Land Uses: Communical	Occupants: Kindersport "- Shi
	8	Building Condition:	10 Maria 10 10
717 217		Integrity: 1 2 X 3	Shop of "Mach Donita"
Ois Ois		f',	
	-	Bibliographical References: (books, articles, record	s, interviews, old photographs and mays, eff.
0 0	1 5	1) Junior Louisia maria	h 1.4-
0	TATTON	Louis Courtsoner Coolvill	day let., 1900 + 1907.
0	1 ==	2) Sanbour Maps, Paraco	& Business Directory
0	EI-MOOG	3) state dageties	10:50 145
O	8	1903-1904, p. 254; and 1914	70191919191
0		3) State State Sacotteen 1903-1904, p. 254; and 1914 4) Fre Fore Record, Novem	THE TOTAL STATE OF THE STATE OF
0	1 2		Date of Photos Oct 1977
0	PHOTO	Date of slides Oct. 1977  Views: Front Side Rear Other	Views: Front Side Rear Other
0	à		Areas of Significance
0		Category: Building	MANY 5 1079 Aboriginal Americans Agriculture
0		Molti-Resoure	MAY 5 1978 — Agriculture Architecture The Arts
0		Significance: Contributory	Commerce
0	3	and the same of th	Conservation Education
0		Register Status:	Exploitation/Settlement Industry
0		National	Mulitary Mining
C		Register Status:  Lanchark National State Century Local Fotential  No Tax Reform Act	Hinority Groups Political Recreation
C	•	Funding: 165	Recreation Religion Science
	•	Type:	Science Socia-Humanitarian Transportation
	1	Public Accessibility: Yes X No Limited	itabjotuseus
(		Mapped File	

Architect/Builder: Unlasum

Building Type/Style: Vittoiau

Building Materials: Restoration Potential: Sommittees

Description of structure's physical appearance and significant architectural featur

smark Groth and as done groth out it grate out appear tooks). Apost outerin buildings to the north, have Drasherde chase) againego encharie court series saimos Laving two double hung windows) on the exper facale. La lower portion has two entite ways flanking a display area. Alle northern entry leadsuptitus while the Double main floor. inistras, Comos al sustante Grate enogo fine garages, to the hear. The facade how Bean Kemodeled (ca, 1960s) and Ros three window openings, and an entrance on the و لکشمی

Statement of Historical Significance: La Thirdia Janed as sof phil dust me transactes quilitatelens una many years, leginning in about 1907, and hamaine the only building that function وتعميمين

In 1900 the building was the delicates Army Realquotines. By 1907 it become an undetablis parlow. Has struttere to the south appeared later, and was enlarged, as at pass it contains five garages. Fasidents especion recall Williams D. Kichardson Crossilly solate to originators Jacob & Richardson), archer, land agen,

-	Q (	2 3 4 5 7 8 9 10 11 12 1 3 3	D: CONSTRUCTION DATE	E: SIGNIFICANCE	F
	·	C: TON	P.C. 309 SITE NO. SI	· · · · · · · · · · · · · · · · · · ·	
	RESEA	RCHER: Palis F. Working			w(
	DATE:	maile 1978	Demolition	Date:	3. (
š	•	· .			14 EN 3
1-		•			350
5		STRUCTURE/SITE INFO	PLATICAL FORM	•	} .
6.	HO!				4(
7	II.	Street Address: 566 M. Moin	Plat PCS Block 24 Lot		2(
ANGE	FICATION	Present Owner: James W. Low	Name of Structure: Rad	8- Dug	000
TFIC		Owner Address: 1300	Original Owner: Wo	تمقد	1 -
S1G	DENT	Para Ling, ut.	•		±Ψ
V 03	1	Date of Construction: 1922	•	•	닭 남
ं स्			Public Industrial	· ·	REGISTER
' ≒	m	Present Use: Single family residential	Commercial X Vacant	-	
) 13 -	1 3	Agricultural	Park	•	STATUS
); <u>+</u>	compression/use	Original Use: Communical	Future Planned Use:	* ~	1
)15	pir	Adjacent Land Uses Commoula	Occupants:	imercial	H-
) :-	Š	Adjacent Land Uses So would be		N.	Ů,
)17		Building Condition: 2000	"Doelys"	•	23.34
Bil		Integrity: 1 2 × 3			12.
)19	_	Bibliographical References: (books, articles, recon	rds, interviews, old photographs and maps,	:etc.), &	-
)			J. W. Contractor I. I.	timmite, d	3
C	l g			•	
C	Eltration				
) ·		3) Interview with Head Bu	ead ran me Polins, Y	nouls,	
С	DOCU.	3)		. 1027.192	1.4.1
С	A	1978. 4) litaly State Hazottoey and 5) The Poil Record, novem	& Business & Milotoli	371920-11	1
0		7) The Para Record, novem	0.1922.	<del></del>	
Ο.		SLIDES	BLACK & WHITE PHOTOGRAPHS	77	
0	PHOTO	Date of slides Oct. \977	Views: Front X Side	_ Rear Other	_}
0	표	Views: Front Side Rear Other		Significance	
0		Category: District X Building	**		I
0		Site Malii-Russau	MAI U IU Agric	ginal Americans ulture	
0	}		The		ł
0		Significance:		unication	Į
0	Į Ó	Not Contributory	Educ	ervation ation	
	1 5	Register Status:	Indu		٦
0		National	— Mili V Mini	tary ng	
0	TASSIFICATION	Century Local	>tino	rity Groups tical	- [
0.	- 5	Funding: Yes No Tax Reform Act	Recr	eation gion	. • .
0		Type:	Scie	ence lo-itmanitarian	l
O		Public Accessibility: Yes X No Limited		sportation	.
O		Mapped File			
				0000	

Architect/Builder: Building Materials: Wood

Building Type/Style: Victorian

Building Materials: Wood Restoration Potential: Good

Description of structure's physical appearance and significant architectural feature

(include additions, alterations, ancillary structures, Levo story frame with shed style hoof and a bracketed wood earnice. The upper facade has one central double hung window between two window openings each having two double Rungs windows. Elle lower facade has a central indented entrance blanked by two displays E industral entrance Glanked by two displays .

Statement of Historical Significance: Q paid commercial to this country and of anitalities against aliterate lova in style and function. Jocal maidents serall this structure lesse an the Duriners of Walter J. Raddom, Delving martines and due worder. The upper stary was erandor and seigness

and the second of the second o

<u>з</u>	Q	Q Q Q Q Q Q Q Q Q Q Q Q Q Q Q Q Q Q Q	( _1
); ); ); );	RESE.		1
)s			ig en
0.	E I		a
O O O C SIGNIFICANCE	IDENTIFICATION	Street Address: 558 Main  Plat RCS Block 24 Lot 14-15  Present Owner: Mame of Structure: —  Owner Address: Bull 939  Original Owner: —	7 &
0 g	=	Data of Companyation, here	<u>ب</u> ا
O 157 O 157 O 157 O 157	ONDITION/USE	Date of Construction:  898  Present Use: Single family residential   Public   Industrial   Vacant   Park	REGISTER STATUS
015	I	Original Use: Commercial (Sodging) Future Planned Use:	4
0 % 017	Coxin	Adjacent Land Uses: Commercial Occupants:  Building Condition: Hood "Bucket Rooming"	
018 019		Integrity: 1 2 X 3	+ n . , , o V
0		Bibliographical References: (books, articles, records, interviews, old photographs and maps, etc.)	† 
0	×	1) Summit Lounty Recorder Lanceson Records, assuments Lounty Loun	
0	entapton	lounty Courtitionse, Controlle, Lt.	
0		2) Sanborn Maps, Park Lity, Ut., 1900 +1907.	
0	MODOR	~39 <del>4</del>	
0	Д	1978. Was state Sazotteen and Business Diestry, 1914-	
0		1915, p. 163; 1918-1919, p. 138; and 1120-1921, p.	
0	PHOTO RECORD	Date of slides Oct. 1977	
0	PHOTO RECOR	Views: Front X Side Rear Other Views: Front X Side Rear Other	
0		Category: District Building Site Multi-Russace Agriculture Areas of Significance Aboriginal Americans Agriculture	
0	×	Significance: MAY 5 1978  Contributory MAY 5 1978  Commerce Commerce Communication	
0	CLASSIFICATION	Register Status:  Register Status:  Landmark National State Conservation Education Exploitation/Settlement Industry Mulitary Century Mining	
0	CLAS	Local Potential Potential Funding: Yes No Tax Reform Act Recreation Type: Religion Science	
0		Public Accessibility: Yes X No Limited Socio-Huranitarian Transportation  Mapped File	
	ŧ	4	

Architect/Builder: Unanow

Building Type/Style: Vittorian -

Building Materials: Restoration Potential Re

and good give small Grote out front pouch, Toppal Dy a pediment, the sipper facale has three evenly spaced window Godes, while the lovel portion has one and flanded by two windows, topped with transans. Except for the Tailing on the posses, the structure appears much to be a did solver. transoms). Except for the railing on the set laur aragga soutents set, lang

Statement of Historical Significance: This shuttue has basicology functioned, and contitues to function, as a Podging Rouse. In 1900 the building was labeled on a Lambon map as a frame dwelling and office; however, en 1907 it was a lodging house only. In 1914-1915, she business was known as "The E annex" hun by mrs. Lucy Penny, advertising tul , sann Asst sanound sotta acut ti 1591 mus Lydia stanley became the proprietors (also known on the "Stanley Rooming) House").

O	Ą		D: CONSTRUCTION DATE E: SIGNIFICANCE	(
); ); );	RESE DATE	ARCHER: Philip & Notacianni : March 1978	P.C. 307 SITE NO. SU-10-76  Demolition Date:	G: LWD
). ).	×.	STRUCTURE/SITE IN		USE
O O C C O	IDENTIFICATION	Street Address: 552 Mains Present Owner: Low + Bornia Moto Owner Address: 2311 Lower Commercial Wash., D.C. 200	Original Owner: _	H.
0 0 0 0 0 0 0 0 0 0 0 0 0 0 0 0 0 0 0	coantron/use	Date of Construction: La. 1910  Present Use: Single family residential	Public Industrial Vacant Park  Future Planned Use: Lonnard Occupants:  "La Paint Buchet"	REGISTER STATUS TI CATE COAY
0000000	DOCUMENTATION	Bibliographical References: (books, articles, re- 1) Summit Country Recorded to Country Country Recorded to Country Country Recorded to Country Country Recorded to Co	anossor Rocorda duminita	
000	PHOTO RECORD	SLIDES V Date of slides Oct. 1977 Views: Front Side Rear Other	BLACK & WHITE PHOTOGRAPHS  Date of Photos Oct 1977  Views: Front X Side Rear Other	
00000000000	CLASSIFICATION	Category: District   Building   Site   Malped   File    Building   Site   Malped   Fil	Religion Science	

Architect/Builder: Landrage
Building Materials: Landrage

Building Type/Style: Normanical Restoration Potential: Normanical

Description of structure's physical appearance and significant architectural features (include additions, alterations, ancillary structures, and landscaping if applicable)

Chook elita bead, smart gurota eno Chooking anita atta, esimos la come atriumenolog Con Chosoggo Genolinu orute, terebine ace atriumenolog costine out elibur, level sitto est tashasaf est estassaf evenas ast etilgmos Guobiniu out crosseed

ARCHITECT

Statement of Historical Significance: Applied commercial Aturing to the character of Fark Citys main luminous district.

Residents tecall the bireding Romaing a barbashop, with an area in an atte for living space.

**STORY** 

O 3	Q	O O O O O O O O O O O O O O O O O O O	
ō ö ö o+	RESE DATE		G: LAND USE
O۶		STRUCTURE/SITE INFORMATION FORM	SE.
٥,	Į į		:
O <sub>7</sub>	3	Street Address: No. main Plat PCS Block 24 Lot 11-12	
SIGNIFICANCE	TIF	Present Owner: B.P.O.E. Elles #734 Name of Structure: B.P.O. Elles	
	IDEHTUFICÁTION	Owner Address: Para Kity, Lut. Original Owner: #734	
O O		Date of Construction: 1922	H: RE
0 .		Present Use: Single family residential Public Industrial	RECISTER
O13-	'usē	Multi-family residential Commercial X Vacant Vacant Agricultural Park Vacant _	R STATUS
O#	YOH,		SOL
Ois	CONDITION/USE	Original Use: Nociol - Home Future Planned Use: Mentain	
O r.	Ŝ	Adjacent Land Uses: Commorcial - Social Occupants: 3.P.O.E. 800 0 4734	¥.
017 018		Building Condicion:	CATEC
On		Integrity: 1 2 X 3	ORY
0		Bibliographical References: (books, articles, records, interviews, old photographs and maps, etc.)	-
0	<b>X</b>	Downit Rounty Recorder & assessor Records, Summit Lounty Lourthouse, Coolinge, Ltt.	
0	HTATION	lounty touthouse, toolivele, let.	
0	NEW TEN	2) 420 Fera Record, July 25, 1922; August 4, 1922; January 12, 1923.	
0	DOCUME	January 12, 1923.	
0	-	3) Interview with Fraser Buck + Wan Mx Polin, March 8,	
0	٠	1978.	<b>.</b>
0	PHOTO RECORD	SLIDES BLACK & WHITE PHOTOGRAPHS Date of Photos Oct 1977	
0	PHOTO RECOR	Views: Front X Side Rear Other Views: Front X Side Rear Other	į
0		Category: District Areas of Significance Building	-
0		Site Aboriginal Americans Molti-Resource Agriculture	ĺ
0		Significance: MAY 5 1970 Architecture  The Arts	
0	No	Contributory Commication	
0	AT.	Register Status: Education	
0	[FIC	Landmark	
0	CLASSIFICATION	Century Local Mining Mining Mining Mining	
0	덩	Potential Political Political Recreation	ĺ
0	•	Type:  Religion Science	
0		Public Accessibility: Yes X No Limited X Socio-Humanitarian Transportation	
		Mapped File	-

Architect/Builder: Undrown
Building Materials: Convide

Building Type/Style:

Description of structure's physical appearance and significant architectural features (include additions, alterations, ancillary structures, and landscaping if applicable)

person allow aging returned quests south on the sold is a set in deteror of the sold of the sold of the sold of the sold of the sold of the sold of the sold continue sold colories on the sold colories one and sold colories of the sold word of the sold of the

beind with rechange continues the coming of main string again

Statement of Historical Significance: The mosting and becominad

hold four the Park litty lodge of the Ellie slub.

Such groups were important to the area backer environment.

Not only the mosting place fourther place fourth Eaks,

but the structure also functioned asser backer

gottoing place four establish, who recall dances

there entitled, the "Miners and Muchers" Ball.

the Elle entertained quite frequently, some
times at Rasbands Hall, and their new last

added a now demansion to their rocial functions.

ARCHI

S O	Q.		D: CONSTRUCTION DATE E: SIGNIFICANCE	С - F
); ); );	RESE DATE	ARCHER: Philip 4. Marianin Maria 1978	P.C.305 SITE NO. SU-10-78  Demolition Date:	-( ) () () () ()
A COOO OO  COMPLETION/USE IDENTIFICATION	Multi-family residential Co	Plat P.C.S. Block 24 Lot 10 Name of Structure: Original Owner:  Industrial Vacant  Future Planned Use: Commercial Occupants:	THE SECURITY STATES OF THE PARTY OF THE PART	
	DOCUMENTANTON	Bibliographical References: (books, articles, records,  1) Lumanit County Records to  Lounty Countrouse, Coolwille  2) Jamuel H. Hoodwin, Fred  Educational Bullet	interviews, old photographs and maps, etc.)  Assessor Records, elements, etc.)  Commission of the little and the little and the little and the little and the little and the little and the little and the little and little	+
0	PHOTO RECORD	Category: District X Building	BLACK & WHITE PHOTOGRAPHS	
000000000	CLASSIFICATION	Site Molfi-Resource  Significance:  Contributory Not Contributory  Register Status:  Landmark National State Century Local Potential Funding:  Yes No Tax Reform Act Type:	Aboriginal Americans Agriculture Architecture The Arts Commerce Commission Conservation Education Exploitation/Settlement Industry Mulitary Mining Mining Mining Minority Groups Political Recreation Religion Science Socio-Mumanitarian	1
0		Public Accessibility: Yes No Limited  Mapped File	Transportation	

Architect/Builder: E.g. Beogle
Building Materials: Wood

Building Type/Style: Restoration Potential: Execution

Description of structure's physical appearance and significant architectural features (include additions, alterations, ancillary structures, and landscaping if applicable)

Edward out to the lower former with such and a second about of the Condition of the Conde of the

Statement of Historical Significance: This structure once sourced now the Maconie Hall for Mintoh Godge #7, if, a.m., haping to document the history of platernal and secret societies in Paul lity. Instand groups played a significant sole in the social fabric of a mining town.

Egg Para lity masonic association was organized June 26,1878, and originally met at the
Ontorio school home. Fetter meeting-places Included the E. D. Button 4.00. building (1898-1908),
and finally its own boll in 1908. Thetatatatae
and einolly its own foll in 1908. E.J.
Beggs, contratas. 1908(ca, april - June) by E.J.
Beggs, contratas. Hotel cost of the fall came
to \$6,088.18, with the Building Committee composed of Henry Hughes, John Kelly, and John

.

)	Q (	2 3 4 5 4 7 8 9 10 11 12 1 2 3 4	D: CONSTRUCTION DATE	E: SIGNIFICANCE	F
3		C: TOWN	P.C.113 SITE NO. SU	-12-79	· -
12		RCHER: Philip & Notationne Marca 1978	Demolition	· •	ุ ด
)3 -	DATE:	ynace IIIs			- V
)4-	•				ນ <del>?</del> ເຮ
)5		STRUCTURE/SITE INFORM	ATTON FORM	-	11, 21
) [	81	Special angles of the control of the			٠
)1	CATION	Street Address: 628 Para Aue.	Plat RCS, Block 8 Lot		1
Civica	I PT(	Present Owner: Kinderdous Sai	Name of Structure:	<b>;</b>	<u>_</u>
S C	DENTIF	Owner Address: Park City, ut.	Original Owner:		
O O O O				•	E.
D ig		Date of Construction: ea. 1970[?]			REGISTER
C C	,,,	Tropolite open Single limity internal man	Public Industrial Comercial Vacant "	-	Q Fs
O13	asn,	PRICE TURELLY TODAMINATION	Park		STATUS
O#	OXDITION/USE		Future Planned Use:		
<b>O</b> 15	DIT	Original Use:	Occupants:		H
O 11-	l S	Adjacent Land Uses:	z z		1
017		Building Condition: Integrity: 1 2 3	•		CATEGORY
Q13		integrity.		د ما الما الما الما الما الما الما الما ا	1/2
On		Bibliographical References: (books, articles, records	, interviews, old photographs and maps,	(etc.)	
0	=				
0	TENTANTON		: •		}
0	一品				
0	DOCUM		•		
0	8	·			
0		•		holykalliteraturatur frinsy er syn armen er syntakreter er syntakreter er syntakreter er syntakreter er syntak	1
0	1 2 5	SLIDES	BLACK & WHITE PHOTOGRAPHS	Profession .	
0	PHOTO	Date of slides Other	Views: FrontSide	RearOther	-1
Ο	d		Areas of	Significance	
0		Category: District Mulding Site	Abori	giral Americans	
0		Molti-Resours	Archi	ulture itecture	j
0		Significance: Contributory	MAY 5 1978 The	erce	
0	5		Conse	mication ervation ation	
0	Į,	Register Status:		oitation/Settlement	: 1
0	NOTTACTETORY	National State	Mili Mili Mini	tery	
0		Century	)tino	rity Groups tical	
0	1	Funding: Yes No Tax Reform Act	Recr	eation gion	$\cdot$
0		Type:	Scie		
0		Public Accessibility: Yes No Limited		sportation	
0		Mapped File			
	1			0000	

Description of structure's physical appearance and significant architectural features

(include additions, alterations, ancillary structures, and landscaping if applicable)

Statement of Historical Significance:

Architect/Builder:

Building Materials:

Building Type/Style:

Restoration Potential:

O <sub>3</sub>	Q	C: TOWN  D: CONSTRUCTION DATE  E: SIGNIFICANCE	
_; ; ; ; ; ; ; ; ; ; ; ; ; ;	RESE DATE	ARCHER: Philip F. Motatianni  SITE NO. SU-10-80  Demolition Date:	G: LVII
Os		STRUCTURE/SITE INFORMATION FORM	) USE
0.	X O		
O O O O O O	IDENTI FICATION	Street Address: 638 Parlane.  Plat Block Lot  Present Owner: William Kimball Name of Structure:  Owner Address: 70Kimball Outs Lenter, Original Owner: Kimball Hanga  Parl City, Ut.	π:
O O O *	okbition/use	Present Use: Single family residential Public X Industrial Multi-family residential Connectal Vacant Agricultural Park Database	REGISTER STATUS
O15 O16 O17 O18	соярги	Original Use: Nommercial Future Planned Use: Some Occupants:  Building Condition: Front Remodeled Fundamental Future Planned Use: Some Occupants:  Building Condition: Front Future Planned Use: Some Occupants:  Building Condition: Front Future Planned Use: Some Occupants:  Building Condition: Front Future Planned Use: Some Occupants:  Building Condition: Front Future Planned Use: Some Occupants:  Building Condition: Front Future Planned Use: Some Occupants:  Building Condition: Front Future Planned Use: Some Occupants:  Building Condition: Front Future Planned Use: Some Occupants:  Future Planned Use: Some Occupants: Occupants: Future Planned Use: Some Occupants: Future Planned Use: Future	H: CATEGOR
0 0		Bibliographical References: (books, articles, records, interviews, old photographs and maps, etc.)	Ĺ
0	F	1) duminitation Recorder & assessor Records,	
00000	DOCUMENTATION	2) Utal Hazotteen & Business Directory, 1892-1893; + 1920-1921. 3) Landrown Maps, Park City, Ut., 1900+1907.	
0 0 0	PHOTO RECORD	SLIDES	
000000000	CLASSIFICATION	Category: District Building Site Aboriginal Americans Agriculture Architecture  Significance: Contributory MAY 5 1978  Register Status: Education Education Exploitation/Settlement Industry Mational State Century Local Potential Potential Potential Type:  Funding: Yes No Tax Reform Act Recreation Science  Report Significance Aprical Americans Agriculture Architecture	
0		Public Accessibility: Yes X No Limited Socio-Humanitarian Mapped File	

Architect/Builder: Unanown Building Materials: Wood

Building Type/Style: Lown Cuil Restoration Potential: Remodeled)

Description of structure's physical appearance and significant architectural features

One story frame structure; altered in . cetres etch un etabomossa et 1975-1976 Las intolow has been significantly altored; will the extension, while changed, herembers the original appearance.

Statement of Historical Significance: This Atte Access the Kindrell Brow. Livery, a long satoblished business in Para lity, occupying this same "corner" for many years.

In 1929, the Kimboll Harage (the entreaded saturations soul, Constitutes trusses the shift from horses to automobiles -- "
a shift most livery enterprises mosle. Bater,
the business became "Electe Storage."

In 1975-1976 "Le Kimence Outo Kenter" remodeled the building, and its present ythinmmos sign talk atmender ern

the every Kinerele Brook livery was most significant improviding residents and miners

ξ <u>.</u>	Q Q	9 '	D: CONSTRUCTION DATE	E: STONTETONICE	F
		C: 104%	SITE NO	SU-10-81	÷.
):	RESEA	CHER: Philip & Notationnie		· •	·
)	DATE:	marca 1978	Demol	ition Date:	8
)3	<i>D.</i> (11.)	- A standard and a st			C 25 4
)4-		,			13.13 13.13
)5	•	STRUCTURE/SITE INFOR	KAROA MOJTAK		3.
) .	76				Î
7	TT)	Street Address: Helm One, at Main	Plat Block	Lot	
	2	Present Owner: W. Addian Wight,	Manie of Deracearo.	man county.	9 0
SIGNIFICANCE	I I	present Owner. W. Marian Oscilla	Original Owner:	J.P. Daports	4 -
O C	IDENTIFICATION	Owner Address: 457 E. 300 &o.	•		1 =
Ö	<b> </b>	Date of Construction: \886		•	156
O É			Public Indi	estrial	Sign
0 .	£13	Present Use: Single family residential Multi-family residential	Corporcial X Vac	int "	Six
$O_{13}$	Sa/	Agricultural	Park	<del>-</del> -	S
O#	ONDITION/USE	Original Use: U.P. Raiload Dopo	Future Planned Use:	( man and real	
O15	1 1	Original Use: Original Use:	Occupants:	No work	1:
On	·iš	Adjacent Land Uses: Commercial	Magust	any aparemen	Ő
Ö17		Building Condition: Local	Jones	i- Vacant	
Ois		Integrity: 1 × 2 3			上
019	] }	Bibliographical References: (books, articles, recor	da interviews, old photographs an	d maps, (etc.)	+-
0		Bibliographical References: (books, articles, recording to the standard Matternation of the standard Ma		ha.	
0	ğ	The started Nati	mad Kegesta	~ nomence	
0	Eltraston	Harry Harry		•	3×
0	面	Two Casa			Ì
0	BOCUM				
0	8		•		
				. •	
0		·			
0	Q		BLACK & WHITE PHOTOGRAPHS		
O	Yro CORD	SLIDES	BLACK & WHITE PHOTOGRAPHS Date of Photos		
0	PHOTO RECORD	SLIDES	BLACK & WHITE PHOTOGRAPHS Date of Photos Views: FrontS	ide Other	
0	PHOTO	SLIDES Date of slides Views: Front Side Rear Other Category: District	BLACK & WHITE PHOTOGRAPHS Date of Photos Views: FrontS	ide Rear Other creas of Significance	
0 0 0	PHOTO	SLIDES  Date of slides  Views: Front Side Rear Other  Category: District Suilding Site	BLACK & WHITE PHOTOGRAPHS  Date of Photos  Views: FrontS	ide Rear Other reas of Significance Aboriginal Americans	
0 0 0 0	PHOTO	SLIDES  Date of slides  Views: Front Side Rear Other  Category: District Building  Site  Molfi-Russes  SIGNIFICANT	BLACK & WHITE PHOTOGRAPHS Date of Photos Views: FrontS	ide Rear Other	
0 0 0 0		SLIDES  Date of slides  Views: Front Side Rear Other  Category: District Building Site  Molfi-Ready  Significance: Contributory	BLACK & WHITE PHOTOGRAPHS Date of Photos Views: FrontS	ide Rear Other  Treas of Significance  Aboriginal Americans  Agriculture  Architecture  The Arts  Commerce Commication	
0 0 0 0 0		SLIDES  Date of slides  Views: Front Side Rear Other  Category: District Building Site  Molfi-Ready  Significance: Contributory	BLACK & WHITE PHOTOGRAPHS Date of Photos Views: FrontS	ide	
00000000000		SLIDES  Date of slides  Views: Front Side Rear Other  Category: District Building Site  Molfi-Ready  Significance: Contributory	BLACK & WHITE PHOTOGRAPHS Date of Photos Views: FrontS	ide	t
000000000		SLIDES  Date of slides  Views: Front Side Rear Other  Category: District Building Site  Molfi-Ready  Significance: Contributory	BLACK & WHITE PHOTOGRAPHS Date of Photos Views: FrontS	ide	t
00000000000		SLIDES  Date of slides  Views: Front Side Rear Other  Category: District Building Site  Molfi-Ready  Significance: Contributory	BLACK & WHITE PHOTOGRAPHS Date of Photos Views: FrontS	ide Rear Other	t
000000000	PHOTO PROTO	SLIDES  Date of slides  Views: Front Side Rear Other  Category: District Building Site Molfi-Resses Significance: Contributory Not Contributory Not Contributory Register Status: Landmark National State Century Local Potential	BLACK & WHITE PHOTOGRAPHS Date of Photos Views: FrontS  MAY 5 1978	ide Rear Other  Treas of Significance  Aboriginal Americans Agriculture Architecture The Arts Connerce Communication Conservation Education Exploitation/Settlement Industry Mining Mining Mining Political Recreation	
0000000000	ri Asstrication	SLIDES  Date of slides  Views: Front Side Rear Other  Category: District Building Site  Molfi-Result  Significance: Contributory  Not Contributory  Register Status:  Landmark  National  State  Century  Local  Potential	BLACK & WHITE PHOTOGRAPHS Date of Photos Views: FrontS  MAY 5 1978	ide	
0000000000	NOLLYSTATON	SLIDES  Date of slides  Views: Front Side Rear Other  Category: District Building Site  Molfi-Resolut  Significance: Contributory  Not Contributory  Register Status:  Landmark National State Century Local Potential Funding: Yes No Tax Reform Act Type:	BLACK & WHITE PHOTOGRAPHS Date of Photos Views: FrontS  MAY 5 1978	ide Rear Other  Treas of Significance  Aboriginal Americans Agriculture Architecture The Arts Connerce Communication Conservation Education Exploitation/Settlement Industry Mining Mining Mining Mining Political Recreation Religion	
00000000000	r ASSIFICATION	SLIDES  Date of slides  Views: Front Side Rear Other  Category: District Building Site  Molfi-Reseas  Significance: Contributory  Not Contributory  Register Status:  Landmark National State Century Local Potential  Funding: Yes No Tax Reform Act	BLACK & WHITE PHOTOGRAPHS Date of Photos Views: FrontS  MAY 5 1978	ide	t

Architect/Builder:

Building Type/Style:

Building Materials:

Restoration Potential:

Dbscription of structure's physical appearance and significant architectural features (include additions, alterations, ancillary structures, and landscaping if applicable)

[ See Attached Horm]

Statement of Historical Significance: West dipropleant.

[ See attached forms]

STORY

O	0		D: CONSTRUCTION DATE E: SIGNIFICANCE	F
			SITE NO. SU-10-82, A.B	-(
)		Mara 1978	Demolition Date:	<b>\$</b> -(
)*	DATE:	Maria	. WI	*
) -			53	Ý
) z		STRUCTURE/SITE INFORMA	TICH FORD MAY 5 1978	31.
) ·	81			•
)1 <sub>10</sub>	8	Street Address: Hele & Wain	PlatPCS Block 50 Lot 10-13	-1
그 월	524	Present Owner: Litto Coalt Jumbas	Name of Structure:	<b>(</b> (1)
	DENTIFICATI	Owner Address: Rastowant Inc Parakity, let.	Original Owner: movies fundaj	
S S			HOLD I	: Y
E C		Date of Construction: 1925	المانية مانية مانية	1
. C	띴	July 10 shilly and the same.	blic Industrial (5	! ?u
O13	20./1		ark	: : : (
O# 	ONDITION/USE	Original Use: lommerial (Sumber	Future Planned Use: Lommoural	•
Ois O	ròri	Adjacent Land Uses: Commonco	Occupants:	
0 r. 017	8	Building Condition:	"was coal & Jumbers"	)
O18		Integrity: 1 2 X 3	Restamant 19	
O.8			The state of the s	
0		Bibliographical References: (books, articles, records,	interviews, old photographs and maps, etc.)	
0	ă	Bibliographical References: (books, articles, records,	The second secon	
0	HEATTON			
0	品	ue reverte etim minoral	25 7 100 10 11 12 10 10 10 10 10 10 10 10 10 10 10 10 10	
0	DOCUME	1978.		
O	A			
0				
0	0 2	SLIDES 2	Date of Photos Call 1977	
0	PHOTO	Date of slides Oct 1977 Views: Front Side Rear Other	Views: Front Side Rear Other	
0		Catecory: District	Areas of Significance	,
0		Category: District Building Site	Aboriginal Americans	
0		Molti-Resource	Agriculture Architecture The Arts	
0		Significance: Contributory	Commerce Communication	
0	l õi	Not Contributory	Conservation Education	
0	CAT	Register Status: Lanchark	Exploitation/Settlement Industry	į
0	SIF	National State	Mulitary Mining	i
0	CLASSIFICATION	Century Local Potential	Minority Groups Political	ĺ
0	5	Funding: Yes No Tax Reform Act Type:	Recreation	
0			Science Scrio-Humaniturian	
0		Public Accessibility: Yes X No Limited	Transportation	
granium allumba				1

Architect/Builder: **Unlessen**Building Materials: **Uood** 

Building Type/Style: Lemmanial
Restoration Potential:

Description of structure's physical appearance and significant architectural features (include additions, alterations, ancillary structures, and landscaping of applicable)

One story frame structure with exposle hoods when focall front. The upper focall and folia front. The upper focall and when the cool of Lumber printed upon it. The lower section has a central entry flanded by window openings. There is cleo a side entrance as well as serveral window openings on the same side (south). The other two structures (824 + 82 B) are one story frame buildings used as storage areas when they served as a lumber yord.

Statement of Historical Significance: a significant statuture
In the same as having functioned as
a lumber yord, providing supplies and
building materials to Park they residents
and businesses.

Driginally the morrison of Merrice Lumber of and. the original Attack Coslet Supply co. was located across the stratest the Atta of the Hypsyl Arm restaurant.

STURY



## HISTORIC SITE FORM

UTAH OFFICE OF PRESERVATION

## **1 IDENTIFICATION**

<u>TIDENTIFICATION</u>							
Name of Property: Cement Stor	rage Building,						
Address: 199 Heber Avenue (also 201) Twnshp: Range: Section:							
City, County: Park City, Summit County				UTM:			
Current Owner Name: Union Squ		USGS Map Name & Date: Park City East, UT 1955			y East,		
Current Owner Address:		Ta	x Numbe	r: PC 428	- A		
Legal Description (include acreage	):						
2 STATUS/USE							
·							
<u>Property Category</u> x building(s)	Evaluation eligible/contributing	<u>Use</u> Original U	ga: Indu	strial Stores	ra (camant)		
<u>x</u> building(s) structure	eligible/contributing _x_ineligible/non-contributing	Original U	se. mau	surai Storag	ge (cement)		
site	out-of-period	Current Us	e: Vaca	ınt			
object							
3 DOCUMENTATION							
<u>Photos: Dates</u> <u>x</u> slides: 2006 <u>x</u> prints: 2006 <u>x</u> historic: various	Research Sources (check of the contract of title of tax card & photo of the public of the contract of the cont		x city/co	ounty histor nal interviev	ies		
Drawings and Plans	_ sewer permit <u>x</u> Sanborn Maps		USHS	Preservation Architects I	File		
measured floor plans <u>x_</u> site sketch map	<u> </u>			amily Histo	<i>ry Library</i> k City Histori	cal	
Historic American Bldg. Survey	census records	ee13		ciety and M		cai	
_ original plans available at:	_ biographical encyclope	edias	<u>x</u> univers	sity library(	ies): Marriot		
_ other:	<u>x</u> newspapers		Lil	brary, Unive	ersity of Utah		
<u>Bibliographical References</u> (books, Attach copies of all research	articles, interviews, etc.) a notes, title searches, obituaries, a	and so forth.					
Carter, Thomas and Goss, Peter. Graduate School of Arcl	Utah's Historic Architecture, nitecture, University of Utah, and				•		
Corcoran, Brent D. <i>Park City U</i> Signature Books, 1995.	Corcoran, Brent D. Park City Underfoot: Self-Guided Tours of Historic Neighborhoods. Salt Lake City: Signature Books, 1995.						
Hampshire, David, Martha Sonntag Bradley and Allen Roberts. <i>A History of Summit County</i> . Utah Centennial History Series. Utah State Historical Society and the Summit County Commission. Salt Lake City: Utah State Historical Society, 1998.							
Newbold, Noal C. & Bea Kumm Publications, 1968.	er. Silver and Snow: The Story	of Park Cit	y. Salt L	Lake City:	Parliament		
Structure/Site Information Form	. Utah State Historical Society.	Historic Pr	eservatio	on Researc	h Office.		
Researcher/Organization: Bea	trice Lufkin – Dina Blaes / Park	c City Munic	ipal Corp	oration	Date:	2006	

## 4 ARCHITECTURAL DESCRIPTION Cement Storage Building, 199 Heber Avenue, Park City, UT p. 2

Building Style/Type:	Twentieth Century Con	nmercial / Wareh	ouse	No. Stories:	1
Foundation Material:_	None	Wall Material(s):	Wooden siding: o	other	
Additions: none _x_	minor _ major (describe be	elow) Alterations:	none <u>x</u> minor	major (describe be	low)
Number of associated o	outbuildings <u>0</u> and/or s	structures <u>0</u> .			
	ncipal building, additions or	alterations and their de	ates, and associated	outbuildings and s	tructures.
Use continuation sheets	s as necessary.				

The Cement Storage Building is a one-story frame, gable-roofed, false-fronted structure that faces an alley to the west, "Easy Street," running to the north of Heber Avenue. The historic Union Pacific Depot is across the alley to the west. The adjacent buildings are retail shops, restaurants or hotels. The cement storage building was constructed as part of a complex of outbuildings serving the <sup>1</sup>lumber yard, most likely between 1907 and 1929. At the time of the survey (spring 2006) it was the only remaining lumberyard outbuilding.

The west-facing façade has a false front, concealing the medium pitch gabled roof. A smooth sign panel section at the top has ghosts of previous commercial signs. The projecting cornice is simple and narrow. The bottom section is clad with wooden "waterfall" siding, commonly used for outbuildings in the first quarter of the twentieth century. Two recently<sup>2</sup> cut window openings<sup>3</sup> have a single fixed panel in each with salvaged Victorian wooden window casing with patera at the top corners.

The site slopes slightly down from the east to the west and has a short concrete retaining wall on the west side of the building. There is a parking lot to the east side of the building. A rectangular lean-to addition is attached on the south side. 4 It has a concrete foundation and glass doors opening to a stone/gravel patio to the south. The addition is clad with wooden shiplap siding and has no openings on its west elevation. The east elevation of the addition has double doors. (Note: on a 5/17/06 visit to the site the addition had been removed and the remaining building wrapped in plastic.) The north side has a single wooden sash window in a horizontal rectangular opening on the wooden waterfall siding-clad wall. The close eaves are open with exposed rafter tails, typical of architecture of the era. The east or rear elevation has a single central entrance door and a lean-to addition on the south (containing the restroom).

The interior is open consisting of a room in the main section and a large doorway with two stairs with iron handrails leading up into the lean-to addition to the south. The interior walls of the larger room in the gable section are stacked lumber. The lean-to additions on the east and south have smooth plastered (or wallboard) wall surfaces.

During site visit in November of 2006 the building was found to have been moved across the street to the west and stored to the south of the depot building. All of the shed additions have been removed. A poster of the completed development shows the building moved back to close to its original site in the completed project.

The building has an ineligible/noncontributing status because of the post-1977 addition of the two large window openings on the façade.

<sup>3</sup> The openings were cut since a 1977 photo.

<sup>&</sup>lt;sup>1</sup> At the time of the 1907 Sanborn Insurance Company map the area was used as a feed yard and a lumber yard was located further to the north. The 1929 Sanborn shows the Morrison-Merrill Lumber Company buildings, including the Cement Storage Building, labeled as such, in its contemporary location.

<sup>&</sup>lt;sup>2</sup> The only opening on the façade at the time of the 1977 survey was the central door.

<sup>&</sup>lt;sup>4</sup> The addition is visible in photos from the 1977 survey although not in the 1941 Sanborn Insurance Map.

Architect/Builder: Unknown Date of Construction: between 1907 and 1929

ed to this property with "S	S''' or $C'''$ ( $S = significant$ , $C'''$	'=contributing).
s)		
Economics	Industry	Politics/
Education	Invention	Government
Engineering	Landscape	Religion
Entertainment/	Architecture	Science
Recreation	Law	Social History
Ethnic Heritage	Literature	<u>C</u> Transportation
Exploration/	Maritime History	Other
Settlement	Military	
Health/Medicine	Performing Arts	
	s)EconomicsEducationEngineeringEntertainment/ RecreationEthnic HeritageExploration/ Settlement	EconomicsIndustryEducationInventionEngineeringLandscapeEntertainment/ ArchitectureRecreationLawEthnic HeritageLiteratureExploration/Maritime HistorySettlementMilitary

Write a chronological history of the property, focusing primarily on the original or principal owners & significant events. Explain and justify any significant themes marked above. Use continuation sheets as necessary.

The Cement Storage Building was constructed as an outbuilding for the Morrison & Merrill Lumber Yard c. 1925. It provided lumber, building supplies and materials to support construction in Park City and was located adjacent to the railroad line. The Morrison & Merrill Lumber Yard built a single-story false-fronted frame structure with two smaller storage buildings, of which the Cement Storage Building was the westernmost.

In 1929 the Morrison & Merrill Lumber Company operated a lumber yard on the site with a main building housing hardware, paint, and sash storage and three outbuildings; one with building materials and an electric saw (demolished), the cement storage building, and a long narrow lumber shed (demolished). The configuration remained the same in 1941 although the name of the company was listed as the Tri-State Lumber Company. The building was still used for cement storage as late as 1940.<sup>5</sup>

Albert Smith purchased the property c. 1948 and changed the name to the Utah Coal and Lumber Company. Smith expanded the range of products sold to include hardware and alcoholic beverages. Later when the city elevated Heber Avenue he raised the main building and placed a basement under it.

The Cement Storage Building was most recently used as a restaurant. The site is currently (December 2006) undergoing development as The Sky Lodge Resort Club Residences and a poster of the completed project shows the Cement Storage Building moved back to its original position on the property.

\_

<sup>&</sup>lt;sup>5</sup> Sanborn Isurance Company Map, 1940.





