HISTORIC SITE FORM - HISTORIC SITES INVENTORY

PARK CITY MUNICIPAL CORPORATION (10-08)

1 IDENTIFICATION							
Name of Property: John C. Wee	eter Hou	ıse					
Address: 843 NORFOLK AVE			AKA:				
City, County: Park City, Summit	County,	Utah	Tax Number: SA-142				
Current Owner Name: MC REY Current Owner Address: PO BC	OX 68072	23, PARK CITY,					
Legal Description (include acreage): SUBD: SNYDERS ADDITION BLK 14 BLOCK: 14 LOT: 11 PLAT: 0S 16 T 2S R 4E THE NORTH 22.07 FT OF LOT 10 & ALL OFLOT 11 BLK 14 SNYDERS ADDITION TO PARK CITY. ALSO BEG AT NE COR LOT 11 SD BLK,TH S 54}01' W ALG N'LY BLK LN 75.0 FT; TH N 35}59' W 4.00 FT, TH N 54}01'E74.90 FT; TH S 37}21' E 4.00 FT TO POB. BAL 0.09 ACRES 318-622-624 489-771903-268, 0.09AC							
2 STATUS/USE							
Property Category ☑ building(s), main ☐ building(s), attached ☐ building(s), detached ☐ building(s), public ☐ building(s), accessory	□ Sign □ Not I	lmark Site ificant Site Historic	Reconstruction Date: Permit #: □ Full □ Partial	<u>Use</u> Original Use: Residential Current Use: Residential			
☑ structure(s)			istoric Places: □ ine 04 - Mining Boom E	ligible ☑ eligible ra Residences Thematic District)			
3 DOCUMENTATION		,	•	,			
Photos: Datos		Doggarah Sau	roop (abook all pours	as consulted whether useful or not)			
Photos: Dates ☑ tax photo: ☑ prints: □ historic: c.		□ abstract of ti☑ tax card□ original build	tle ding permit	es consulted, whether useful or not) ☑ city/county histories ☐ personal interviews ☐ Utah Hist. Research Center			
□ sewer permit □ USHS Preservation Files □ measured floor plans □ obituary index □ LDS Family History Library □ site sketch map □ city directories/gazetteers □ Park City Hist. Soc/Museum □ Historic American Bldg. Survey □ census records □ university library(ies): □ original plans: □ biographical encyclopedias □ other: □ other: □ newspapers							
<u>Bibliographical References</u> (books, articles, interviews, etc.) Attach copies of all research notes and materials.							
Blaes, Dina & Beatrice Lufkin. "Final Report." Park City Historic Building Inventory. Salt Lake City: 2007. Carter, Thomas and Goss, Peter. <i>Utah's Historic Architecture</i> , 1847-1940: a Guide. Salt Lake City, Utah: University of Utah Graduate School of Architecture and Utah State Historical Society, 1991. McAlester, Virginia and Lee. <i>A Field Guide to American Houses</i> . New York: Alfred A. Knopf, 1998. Roberts, Allen. "Final Report." Park City Reconnaissance Level Survey. Salt Lake City: 1995. Roper, Roger & Deborah Randall. "Residences of Mining Boom Era, Park City - Thematic Nomination." National Register of Historic Places Inventory, Nomination Form. 1984.							
4 ARCHITECTURAL DESCRI	PTION &	INTEGRITY					
Building Type and/or Style: Pyra	amid hou	ıse variant		No. Stories: 1 ½			
Additions: ☑ none ☐ minor ☐] major (describe below) A	lterations: □ none	☑ minor □ major (describe below)			
Researcher/Organization: Preservation Solutions/Park City Municipal Corporation Date: 12-2008							

Number of associated outbuildings and/or structures: ☐ accessory building(s), #; ☑ structure(s), # _1
General Condition of Exterior Materials:
☑ Good (Well maintained with no serious problems apparent.)
☐ Fair (Some problems are apparent. Describe the problems.):
☐ Poor (Major problems are apparent and constitute an imminent threat. Describe the problems.):
☐ Uninhabitable/Ruin
Materials (The physical elements that were combined or deposited during a particular period of time in a particular pattern or configuration. Describe the materials.): Site: Stone retaining wall runs the length of frontage.
Foundation: Tax cards1949, 1957 & 1968indicate no foundation.
Walls: Drop siding.
Roof: Truncated hip with truncated gable - standing seam metal.
Windows/Doors: Paired double-hung with decorative glazing in the upper sash, a multi-pane fixed casement with a decorative fixed transom, paired double-hung sash, and single double-hung sash type windows. Entry door is frame-and-panel with upper rectangular light and a stained glass transom.
Essential Historical Form: ☑ Retains ☐ Does Not Retain, due to:
Location: ☑ Original Location ☐ Moved (date) Original Location:
Design (The combination of physical elements that create the form, plan, space, structure, and style. Describe additions and/or alterations from the original design, including datesknown or estimatedwhen alterations were made): The house remains a it was described in the original National Register nomination form prepared in 1983 (see form for description). No major alterations have been made and the house retains its original character.
Setting (The physical environmentnatural or manmadeof a historic site. Describe the setting and how it has changed over time.): The setting remains unchanged. A stone retaining wall runs along the street front and is interrupted only by the entry steps.
Workmanship (The physical evidence of the crafts of a particular culture or people during a given period in history. Describe the distinctive elements.): The physical evidence from the period that defines this as a typical Park City mining era house are the simple methods of construction, the use of non-beveled (drop-novelty) wood siding, the plan type, the roof form, the informal landscaping, the restrained ornamentation, and the plain finishes.
Feeling (Describe the property's historic character.): The physical elements of the site, in combination, convey a sense of life in a western mining town of the late nineteenth and early twentieth centuries.
Association (Describe the link between the important historic era or person and the property.): The Pyramid house is one of the three most common house types built in Park City during the mining era.
This site was listed on the National Register of Historic Places in 1984 as part of the <i>Park City Mining Boom Era Residences Thematic District</i> . It was built within the historic period, defined as 1872 to1929 in the district nomination, and retains its historic integrity. As a result, it meets the criteria set forth in LMC Chapter 15-11 for designation as a Landmark Site.
5 SIGNIFICANCE
Architect: ☑ Not Known ☐ Known: (source:) Date of Construction: c. 1898 ¹

¹ Summit County Recorder.

Builder: ☑ Not Known	☐ Known:	(source:)
The site must represent significant under one of	•	part of the history or architecture of the community. A site need only be as listed below:
Historic Era: □ Settlement & Minir ☑ Mature Mining Era □ Mining Decline & B	a (1894-1930)	
Park City was th	ne center of o	ne of the top three metal mining districts in the state during Utah's mining

Park City was the center of one of the top three metal mining districts in the state during Utah's mining boom period of the late nineteenth and early twentieth centuries, and it is one of only two major metal mining communities that have survived to the present. Park City's houses are the largest and best-preserved group of residential buildings in a metal mining town in Utah. As such, they provide the most complete documentation of the residential character of mining towns of that period, including their settlement patterns, building materials, construction techniques, and socio-economic make-up. The residences also represent the state's largest collection of nineteenth and early twentieth century frame houses. They contribute to our understanding of a significant aspect of Park City's economic growth and architectural development as a mining community.²

- 2. Persons (Describe how the site is associated with the lives of persons who were of historic importance to the community or those who were significant in the history of the state, region, or nation):
- 3. Architecture (Describe how the site exemplifies noteworthy methods of construction, materials or craftsmanship used during the historic period or is the work of a master craftsman or notable architect):

6 PHOTOS

Digital color photographs are on file with the Planning Department, Park City Municipal Corp.

Photo No. 1: Northeast elevation. Camera facing southwest, 2006.

Photo No. 2: North oblique. Camera facing south, 1995.

Photo No. 3: North oblique. Camera facing south, 1983.

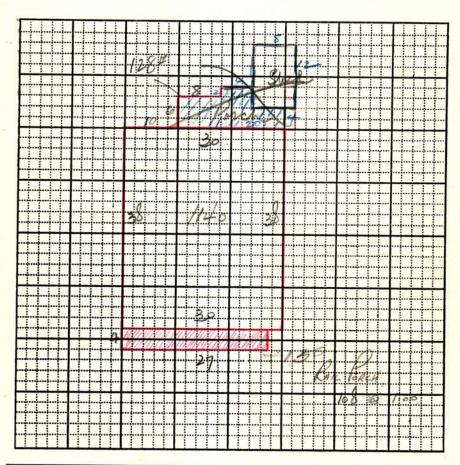
Photo No. 4: North oblique. Camera facing south, date unknown.

Photo No. 5: East oblique. Camera facing west, tax photo.

² From "Residences of Mining Boom Era, Park City - Thematic Nomination" written by Roger Roper, 1984.

SERIAL NO. RE-APPRAISAL CARD (1940 APPR. BASE)

Owner's Name				
Owner's Address	_		H-188-19-10-	
Location				
Kind of Building KES	-	reet No		
Schedule Class	Type 1 2-3-4		Actual	X%
Stories Dimensions	Cu. Ft.	Sq. Ft.	Factor	Totals
_ / x x		1140	\$	\$ 2771
x x			\$	\$
x x /			\$	\$
5 8 Batta	ndition	5000		
No. of Rooms Co Description of Buildir		Add	Deduct	
XXX X 1.15			156	
Foundation Story 6	_None/		,	
Ext. Walls SIDING				
Insulated—FloorsWalls	2000 1 1 10		100	
Roof-Type GAB Ma				
Dormers—SmallMed		10		
Bays—Small Med.	1.00	108		
Porches—Front	0 0	100		
Rear No VAL			45	
Cellar—Basm't—1/4 1/3 1/2 3/3 3/4	full-floor			
Basement Apts.—Rooms Fin.		520		
Attic Rooms Fin. Un	Trays			
Basin Sink		35		
DishwasherGarba	ge Disp	40		
Heat—Stove_H. ASteam	SBlr			
Air ConditionedIn	cinerators			
Radiant—Pipeless				
(Hd. Wd.,	Hd. Wd.		8 8	
Finish— {Fir Floors—	Conc.		125	
CabinetsMantel	s		1/2	
WallsWain	scot			
Tile— { Floors	/			
Lighting-LampDrops_/	Fix			
			1	Va.
WOOD LINED		-	100	Verca
		1/2	1-1	2000
Total Additions and Deducti	ons	663	4/6	-//-
Net Additions or Deductions		4/6	,	s+ 187
	EPRODUCTION	VALUE_	/,	: 2958
/ / l l Owner	epr. 1-2-3-4-5-6_	64/	36.9	\$
Naighborg	eproduction Val.	Minus Dep	r	\$ 1064
Remodeled Est. Cost		deling Inc.		\$
Garage—S 8CDepr. 2%	8% Obsol	escence		\$
CarsWalls		Bldgs		8
A COURSE OF STREET	Age			8
Floor Cost	555	d Value Gar	age	\$
HI NE KECO	AL	Building Va	W//	\$
Remarks //	- Country	Dunuing V		
ON OLD CARD 43 YR			1	
	-	=	//	
- Col		1	Ab 2	AJ
Appraised	194 9 By_		-	77

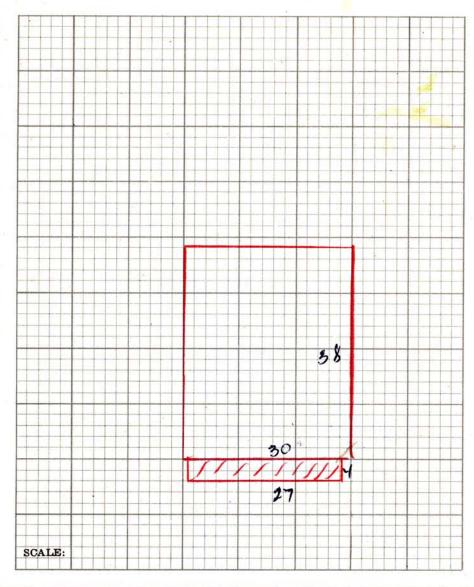


OUT BUILDINGS	Age	Size	Area	Fac- tor	Cost	Depr. Value
		x				
		x				
		x				
		x				
		1000				

RECORD OF ASSESSMENT OF IMPROVEMENTS
QA 14.2
SUMMIT COUNTY SERIAL NO. 341
COUNTY SERIAL NO.
A. Keith Buck//
OWNER'S NAME TNOTE WHITE TUING
DICH
OWNER'S ADDRESS PAYK CITY
LOCATION 6 0 to 10 & 11, B/K 14
SAPC
- 0/1./,01

Cocation
Class
Stories Dimensions Cu. Ft. Sq. Ft. Factor Totals
X
X
Description of Buildings
Description of Buildings
Foundation—Stone Conc None
Ext. Walls
Insulation
Roof Type
Dormers
Bays - Small
Porches - Front
Rear
Metal Awnings
Metal Awnings
Basement Entr.
Cellar-Bsmt. — 1/4 1/3 1/2 2/3 3/4 Full
Cellar-Bsmt. — ¼ ½ ½ ¾ ¾ Full Floor Bsmt. Apt. Rooms Fin. Unfin. Attic Rooms Fin. Unfin. 595 Plumbing Class
Bsmt. Apt.
Attic Rooms Fin.
Class
Basin
Basin
Wtr. Str. Shr. St. O.T. Dishwasher Garbage Disp. Built-in-Appliances Heat—Stove H.A. Steam Stkr. Blr. Oil Gas Coal Pipeless Radiant Air Cond. Finish—Fir Hd. Wd. Floor—Fir Hd. Wd. Cabinets Mantels Tile – Walls Wainscot Floors
Built-in-Appliances
Heat—Stove H.A. Steam Stkr. Blr. Oil Gas Coal Pipeless Radiant Air Cond. Finish—Fir Hd. Wd. Floor—Fir Hd. Wd. Other Cabinets Mantels Tile – Walls Wainscot Floors
Oil Gas Coal Pipeless Radiant
Air Cond. Finish— Fir Hd. Wd. Floor— Fir Hd. Wd Other Cabinets Mantels Tile - Walls Wainscot Floors
Finish— Fir Hd. Wd Other Cabinets Mantels Floors Floors Floors
Floor— Fir Hd. Wd Other Cabinets / Mantels Tile - Walls Wainscot Floors
Cabinets Mantels Floors
Tile - Walls Floors
Storm Sash— Wood D. — S. —; Metal D. — S.
Total Additions 1/55
Year Built Avg. / Reproduction Value \$ 3 5 5
lyc age 1949-51 Age O Obsol. or Rem. %
Owner - Tenant - Ridg Velve
Neighbor - Record - Est. Depr. Col. 12 3 4 5 6 3 6 %
Remodel Year Est. Cost Repr. Val. Minus Depr. \$ 1066
Garage - Class Depr. 2% 3% Carport - Factor
Cars Floor Walls Roof Doors
SizexAgeCostx%
Other
Total Building Value \$
Appraised 4-22- 19\(\sigma\) By \(\sigma\) 30\(\tau\)

Owners 1	Name 1	hom	00	7 Ha	inser	-			
	1	/		The second second					
	Bldg.	es		St. 1	No	_		J-1-7-7	0.0
Class	<i></i>		_ Тур	e 1 7 3 4	. Cost \$		4323		x 74
Stories	Dimensi			q. Ft.	Factor		Totals	_	Totals
1	x	x	11	40		\$	4064	\$	v
	x	x							
	x	x							
Att. Gar.	—с.р	x F	lr	Walls_	Cl				
	Des	cription (of Buil	dings			Additions		Additions
Foundatio	on—Stone _		Conc.		Sills	/			
Ext. Wal	ls 5/6	diN	9					-	
Roof Typ	e Clip	Habi	L Mt	Port					
	Small.								_
	nall								1/
Porches-	Front 4X	27		10	8015	0	1621		1 m
									1 "
									NX
					13/2007				0,0
	e. Entry								14.4
	mt. — ¼ ⅓					41110-222			0 4
	r	1 /2 /6 /							To
	-Apt	Rms.		Fin. Rr	ns.				d
	ms Fin.						375		3
11000					Trays			П	0
Plumbing	Basin _ Wtr. Sf	tr	_Shr.	St	_ О.Т				
	Dishwas	sher		Garbage	Disp		550	-	
Heat—Sto	ve H.A.	_FA	HW	Stkr	Elec.		414		
Oil	_Gas	Coal	Pipele	ess F	Radiant		414	Ш	
Air Cond.	— Full _			Zone		_			
	ir. 🗸 🛚 1								
Floor-Fi	r	Hd. Wd		Oth	er				
Cabinets		Mante	ls	_					
Tile -Wal	lls	_Wains	cot	F	loors				
Storm Sa	sh-Wood	D S.	;	Metal D.	s				
Awnings	— Metal _		F	iberglass					
2								Ш	
						_			
Total Add	itions						1501		
Year Buil	t 1898	Avg. 1	1903	Replacer	ment Cost		5565		
19681		Age 2		Obsoleso	ri-				-
		-		Adj. Bld					
Inf. by	Owner - Te Neighbor -	Record -	Est.	Conv. Fa			x.47		4
		The state of	- 37 %	Cost—194			41.21		
				-) _{2 3 4 5}	6			
			2.5					\vdash	
Total Val-	ue from reve	Control Control	se Cost	, Less De	preciation	+		\vdash	
TOTAL VAIL	ue from reve	rse side			31 ×- ·	-		+	
	EL DATE	2776		V.	ding Valu		\$ 750	1	9 1968
Appraised	1012-1	10		1968	_ By 13	3	B DÉC	7	1316
Appraised	0			19	Ву				1320



RESIDENTIAL OUT BUILDINGS	Age	Size	Area	Fac- tor	Cost	Conv. Fac.	Adj. Cost	Depr. Value
		x				.47		
		x				.47		
		x				.47		
		x				.47		
		x				.47		
		x				.47		
Garage — Class Depr. 2% Cars Floor Wall		Root	f	D	oors			
WT Verify District	ls	Cost			x 47 %)		
Cars Floor Wall Size x Age 1940 Base Cost :	ıs	Cost	To		x 47 %)		-
Cars Floor Wall Size X Age 1940 Base Cost REMARKS Average Year (Year 1898 \$ 5757 —	of Con	Cost % Depr.	n Con	tal	x 47%	6.0	603	
Cars Floor Wall Size x Age 1940 Base Cost :	of Con	Cost % Depr.	n Con	tal	x 47%	6.0	603	





Property Type:

Utah State Historical Society

Historic Preservation Research Office

Site No.	_

Structure/Site Information Form

Street Address:

843 Norfolk

UTM: 12 457730 4499530

Park City, Summit County, Utah

R.

Name of Structure: John C. Weeter House

T.

S.

Present Owner:

Thomas Hansen

Owner Address:

1317 Fourth Avenue, Salt Lake City, UT 84103

Tax#: SA 142

Year Built (Tax Record):

Effective Age:

Legal Description

Kind of Building:

Lots 10 and 11 Block 14, Snyder's Addition. Less than one acre.

_	Original Owner: John	C. Weeter	Construction Date: 1895	Demolition Dat	e: .
2 asu/sur		idence Integrity:	Present Use: Preliminary Evaluation:	Final Register Stat	us:
t.	E Excellent ☐ Site ☐ Good ☐ Ruins ☐ Deteriorated	☐ Unaltered ☐ Minor Alterations ☐ Major Alterations	☐ Significant ☐ Not of the ☐ Contributory ☐ Historic Period ☐ Not Contributory	☐ National Register	☐ District☐ Multi-Resourc☐ Thematic☐
3	Photography:	Date of Stides: 1983	Slide No.: Date of Photo	1903	noto No.:
	Views: □	Front Side Rear Other	Views: ☐ Front ☐ Sid	e Rear L Other	
DOCUMENTATION	Flat Records/Map Tax Card & Photo Building Permit	Sanborn Maps City Directories Biographical Encyclopedias Obiturary Index County & City Histories	 Newspapers Utah State Historical Society Personal Interviews LDS Church Archives LDS Genealogical Society 	☐ U of U Library ☐ BYU Library ☐ USU Library ☐ SLC Library ☑ Other Census R	ecords

Bibliographical References (books, articles, records, interviews, old photographs and maps, etc.):

Architects File, Utah State Historical Society

Park Record. April 27, 1895, p. 3.

Site No:

4

ARCHITECTURE

HISTORY C

Architect/Builder:

C. H. Campbell

Building Materials:

Wood

Building Type/Style:

Pyramid House (variant)

Description of physical appearance & significant architectural features: (Include additions, alterations, ancillary structures, and landscaping if applicable)

This house is a one and one half story variant of the pyramid house. Features of this example of the variant that are typical of the basic pyramid house are the generally symmetrical facade with a door set slightly off-center between two windows, and the low pitch hip roof porch spanning the facade. Key characteristics of the variant include a long rectangular form built deep on the lot, and a truncated hip or gable roof with a clipped gable on the facade. This house is the most elaborate example of this type of variant. What distinguishes this house from other examples of both the basic pyramid house and variants of the type is the emphasis on decorative features, standard Victorian decorative elements, which create visual variety in texture and pattern. The basic form, which is almost identical to the more austere example of the type at 539 Park, is embellished with fishscale shingles in the gable section, a gable that projects from the clipped roof section over the paired windows in the gable section, the decorative pediment with a tiny sunburst element on it that is attached to the porch over the entrance bay, the pent corners on the facade, into which windows have been set, that are decorated with lacey brackets which intersect at a spool, and the decorative elements of the porch. The lathe turned piers, spindle band and decorative brackets are typical of late Victorian design, but few distinctive examples of (See continuation sheet)

Statement of Historical Significance:

than the other two types.

Construction Date: 1895

Built in 1895, the John C. Weeter House at 843 Norfolk is architecturally significant as one of 69 extant pyramid houses in Park City, 28 of which are included in this nomination. Of the 28 being nominated, eleven are true pyramid houses and seventeen are variants of the basic type. This house is one of the variants of the pyramid house. The pyramid house is one of the three most common house types built during the early period of Park City's mining boom era, and significantly contributes to the character of the residential area. It appeared early on, but survived with variations longer

John C. and Harriet Weeter bought this property in April of 1895 and mortgaged it for \$450, indicating that they were financing the construction of a house. Two weeks later, it was noted in the Park Record that "C.H. Campbell has completed plans and specifications for an elegant new residence for J.C. Weeter... Work on same will be commenced next week." Campbell, an architect/builder, was later involved in the construction of buildings in Eureka, another Utah mining town. In addition to serving as Weeter's home, this house may have been intended as a showplace for the lumber products offered by the Weeter Lumber Company, which John owned and operated.

John C. Weeter was born in Pennsylvania in 1858 and came to Salt Lake City in 1888, where he first engaged in the real estate business. He was one of hundreds of men who were drawn to the territory by the business opportunities generated by the booming mining industry. Soon after his marriage to Harriet Towne of Massachusetts in 1892, the couple moved to Park City, where John established the Weeter Lumber Company. He later established lumber yards in other Utah locations and in Pocatello, Idaho. His lumber business in Park City became the Summit Lumber Company in the early 1900s.

(See continuation sheet)


843 Norfolk
Description continued:

this type of ornamentation are extant in Park City. The original balusters were probably replaced, but the bannisters are intact. The two windows and door on the facade have decorative stained glass banding in the transoms. One window has a broad single pane and a transom. The single pane was replaced by a multi-pane window, a change that is minor and easily reversed. The other window consists of a pair of double hung sash one over one windows. A wavy trim that may not be original was attached beneath the windows on the facade, but it, too, does not affect the building's original integrity. There is another broad single pane and transom window on the north side of the building, as well as a door and a two over two double hung sash window. In addition to the minor alterations of the porch and windows, two extensions were added to the rear of the house. Both were built to complement the existing building, and do not affect its original character. In-period rear extensions are part of Park City's architectural vocabulary. Although in many cases an extension represents a major alteration of the original house, it usually contributes to the significance of the house because it documents the most common and acceptable method of expansion of the small Park City house. The building is in excellent condition and maintains its original character.

History continued:

In 1899 the Weeters sold this house to William S. Wright, who owned it for only about three years. Other owners include James C. Martin (1902-04), Willis A. Adams (1904-08) and Francis and Hulda Andrew (1908-39).

¹Park Record April 27, 1895, p. 3. ²Architect's File, Utah State Historical Society. Very little is known about Campbell.



John C. Weeter House 843 Norfolk Park City, Summit County, Utah

View from Northeast corner

Photo by Debbie Temme, October 1983 Negative: Utah State Historical Society



United States Department of the Interior National Park Service

National Register of Historic Places Registration Form

This form is for use in nominating or requesting determinations for individual properties and districts. See instructions in *How to Complete the National Register of Historic Places Registration Form* (National Register Bulletin 16A). Complete each item by marking "x' in the appropriate box or by entering the information requested. If an item does not apply to the property being documented, enter "N/A" for "not applicable." For functions, architectural classification, materials, and areas of significance, enter only categories and subcategories from the instructions. Place additional entries and narrative items on continuation sheets (NPS Form 10-900a). Use a typewriter, word processor, or computer, to complete all items.

1. N	ame of F	Property					ing the second s
histor	ic name .	Weeter, John C	House	·····			
other	name/site	e number	-3				
2. L	ocation						
street	name	843 Norfolk		······································			not for publication
city or	r town	Park City					vicinity
state	Utah	code _	UT	county_Summit	code_043	zip code <u>84</u>	068_
ડ , ∷ ડ	As the commer	designated authority undest for determination of the control of th	nder the Nationa of eligibility meet the procedural at t meet the Natio locally (I Historic Preservation Act, is the documentation stance and professional requiremental Register criteria. I reconstitution sheet for additional sheet for additional Preservation.	as amended, I here lards for registering its set forth in 36 Cl mmend that this pro- litional comments.)	eby certify that this properties in the N FR Part 60. In my o operty be considere	ational Register pinion, the d significant
		Federal agency and b					
I hereb	y certify tha y entered in S determine Nationa determine Nationa removed Registe	Park Service Cert t the property is: In the National Register. See continuation sheet. Bed eligible for the al Register See continuation sheet. Bed not eligible for the al Register.		Signature of the	Keeper		Date of Action

Weeter, John C., House		Park City, Summit County, Utah			
Name of Property		City, County and State			
5. Classification Ownership of Property (check as many boxes as apply)	Category of Property (check only one box)	Number of Resour (Do not include previous)	int.)		
		Contributing	Noncontributing		
⊠ private	\boxtimes building(s)	1	0	buildings	
public-local district				sites	
public-State	site			structures	
public-Federal	structure			objects	
	object	1	0	Total	
Name of related multiple prop (Enter "N/A" if property is not part of a m		Number of contrib in the National Reg	uting resources previ gister	ously listed	
Residences of Mining Boom Era	Park City T.R.N.	N/A			
6. Function or Use Historic Function (Enter categories from instructions) DOMESTIC: single dwelling		Current Fu (Enter categor DOMESTIC: s	ies from instructions)		
7. Description Architectural Classification (Enter categories from instructions)		Materials	ies from instructions)		
LATE VICTORIAN: Victorian Eclect	ic	foundation	CONCRETE		
OTHER: pyramid/four square		walls	WOOD: weatherboard	<u> </u>	
			WOOD: shingle		
		roof other	METAL: standing sea	m	

Narrative Description (Describe the historic and current condition of the property on one or more continuation sheets.)

See continuation sheet(s) for Section No. 7

National Register of Historic Places Continuation Sheet

Section No. 7 Page 1

John C. Weeter, House, Park City, Summit County, UT

Narrative Description

The John C. Weeter House, at 843 Norfolk in Park City, Summit County, Utah, was previously found eligible for listing in the National Register of Historic Places (July 12, 1984) under the *Residences of Mining Boom Era Park City* thematic resource nomination, but due to owner objection was never officially listed. The current owner of the property wishes to have the owner objection removed and the building listed in the NRHP. The Utah Cultural Sites Review Committee reviewed the building on November 14, 2003, and agreed that the building retains its architectural integrity and is still eligible for listing on the NRHP.

Weeter, John C., House	Park City, Summit County, Utah
Name of Property	City, County and State
8. Description Applicable National Register Criteria (Mark "x" in one or more boxes for the criteria qualifying the property for National Register listing.)	Areas of Significance (enter categories from instructions)
☐ A Property is associated with events that have made a significant contribution to the broad patterns of our history.	ARCHITECTURE
☐ B Property is associated with the lives of persons significant in our past.	
☑ C Property embodies the distinctive characteristics of a type, period, or method of construction or represents the work of a master, or possesses high artistic values, or represents a significant and distinguishable entity whose components lack individual distinction.	
D Property has yielded, or is likely to yield, information important in prehistory or history.	Period of Significance 1895-1953
Criteria Considerations (Mark "x" in all the boxes that apply.)	Significant Dates
Property is:	1895
☐ A owned by a religious institution or used for religious purposes.	
☐ B removed from its original location.	Significant Persons (Complete if Criterion B is marked above) N/A
C a birthplace or grave.	Cultural Affiliation
D a cemetery.	N/A
☐ E a reconstructed building, object, or structure.	
☐ F a commemorative property.	Architect/Builder C.H. Campbell (architect/builder)
☐ G less than 50 years of age or achieved significance within the past 50 years.	
Narrative Statement of Significance (Explain the significance of the property on one or more continuation sheets.) 9. Major Bibliographical References Bibliography (Cite the books, articles, and other sources used in preparing this form on one or more continuation sheets.)	See continuation sheet(s) for Section No. 8
Previous documentation on file (NPS):	Primary location of additional data:
preliminary determination of individual listing (36 CFR 67) has been requested previously listed in the National Register previously determined eligible by the National Register designated a National Historic Landmark recorded by Historic American Buildings Survey recorded by Historic American Engineering Record #	State Historic Preservation Office Other State agency Federal agency Local government University Other Name of repository:

☐See continuation sheet(s) for Section No. 9

Weeter, John C., House	Park City, Summit County, Utah City, County and State
Name of Property	,
10. Geographical Data	
Acreage of Property Less than one acre(s)	_
UTM References (Place additional boundaries of the property on a continuation sheet.)	
1 <u>1/2</u> <u>4/5/7/7/3/0</u> <u>4/4/9/9/5/3/0</u> <u>Northing</u>	2 / / Zone Easting Northing
3 / / Zone Easting Northing	4 / Zone Easting / / / / / / Northing
Verbal Boundary Description (Describe the boundaries of the property.) LOTS 10 AND 11, BLOCK 14, SNYDER'S ADDITION.	
Property Tax No. SA 142	
PROPERTY AND CONSTITUTE THE LEGAL DESCRIPT 11. Form Prepared By	See continuation sheet(s) for Section No. 10
name/title Utah SHPO Staff	1.1.11
organization	
street & number <u>300 Rio Grande</u>	telephone_801/533-3500
city or town Salt Lake CIty	state_UT zip code_84101
Additional Documentation Submit the following items with the completed form:	
Continuation Sheets Maps A USGS map (7.5 or 15 minute series) indicating A Sketch map for historic districts and properties Photographs: Representative black and white photogra Additional items: (Check with the SHPO or FPO for any	having large acreage or numerous resources. aphs of the property.
Property Owner name/title Linda McReynolds	
street & number_843 Norfolk, P.O. Box 680723	telephone_435/649-6234
city or town Park City	state UT zip code 84068

Paperwork Reduction Act Statement: This information is being collected for applications to the National Register of Historic Places to nominate properties for listing or determine eligibility for listing, to list properties, and to amend existing listings. Response to this request is required to obtain a benefit in accordance with the National Historic Preservation Act, as amended (16 U.S.C. 470 et seq.).

Estimated Burden Statement: Public reporting burden for this form is estimated to average 18.1 hours per response including time for reviewing instructions, gathering and maintaining data, and completing and reviewing the form. Direct comments regarding this burden estimate or any aspect of this form to the Chief, Administrative Services Division, National Park Service, P.O. Box 37127, Washington, DC 20013-7127; and the Office of Management and Budget, Paperwork Reductions Projects (1024-0018), Washington, DC 20503.

National Register of Historic Places Continuation Sheet

Section No. PHOTOS Page 1

John C. Weeter House, Park City, Summit County, UT

Common Label Information:

- 1. John C. Weeter House
- 2. Park City, Summit County, Utah
- 3. Photographer: Cory Jensen
- 4. Date: September 2003
- 5. Negative on file at Utah SHPO.

Photo No. 1:

6. East elevation of building. Camera facing west.

Photo No. 2:

6. North & east elevations of building. Camera facing southwest.

Photo No. 3:

6. South & east elevations of building. Camera facing northwest.

