### Deer Valley Snow Park Village Petition to Vacate Public Right-Of-Way





# AGENDA

- 1. Staff Team
  - Gretchen Milliken Planning Director
  - Alexandra Ananth Sr. Planner
  - John Robertson City Engineer
  - Wall Consulting Group Jeremy Searle, City's Transportation Consultant
- 2. Applicant's Presentation 30 minutes
- 3. Public Input 90 minutes
- 4. City Council Discussion 30 minutes



### PURPOSE

Procedural issue - the City Council should consider:

 Whether the proposed changes to circulation and overall Snow Park Village project design justify the vacation of portions of Deer Valley Drive public Right-Of-Way (ROW).



# **ROW VACATION** –

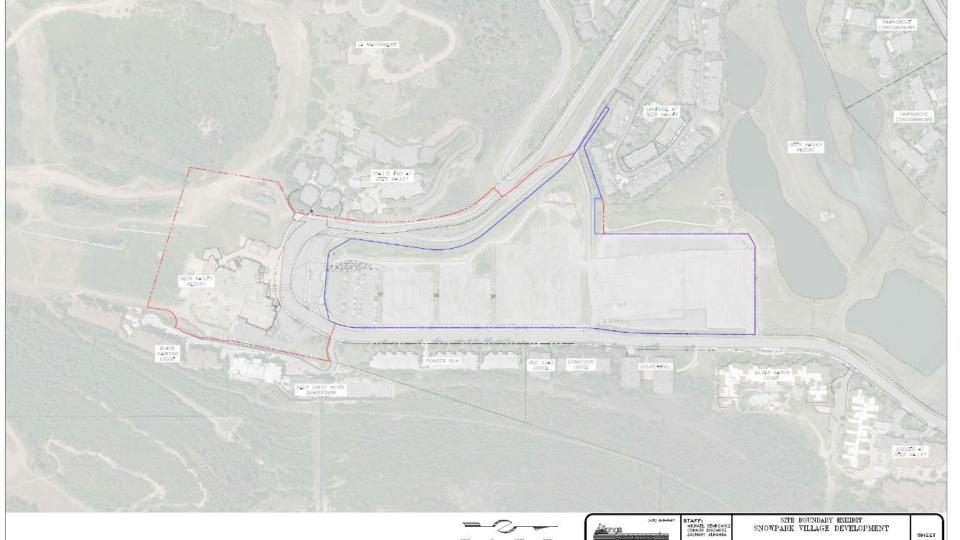
Vacation of public ROW requires findings of:

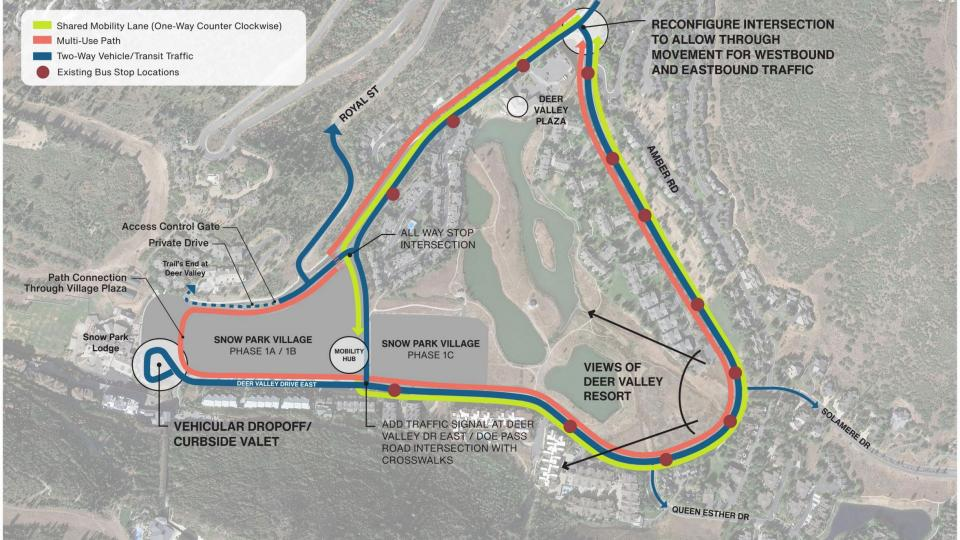
1. Good Cause for the proposed vacation; and

2. That neither the public nor any person will be materially injured by the vacation.









# **ADD'L INFO**

- See Planning Department's project webpage: https://www.parkcity.org/departments/planning/ deer-valley-2021-applications;
- Public Comments can be sent to: planning@parkcity.org



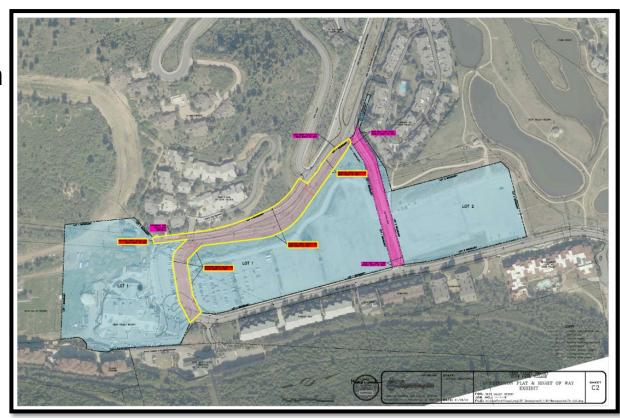
# **OTHER APPLICATIONS -**

- Amend the Deer Valley Resort Twelfth Amended and Restated Large Scale Master Planned Development Permit (MPD Permit) with a new Thirteenth Amendment (MPD);
- 2. Conditional Use Permit
  - Phase 1 including the proposed Snow Park Village Parking Structure, Transit Center, and overall Site Plan.
  - Phase 2 would consist of the South Parcel Residential and Hotel Development (future application).
  - Phase 3 would consist of the North Parcel Residential Development (future application); and



# **APPLICATIONS**

3. Subdivision **Application** including Petition for City to vacate portion of Deer Valley **Drive ROW and** for applicant to dedicate Doe Pass Road to City.



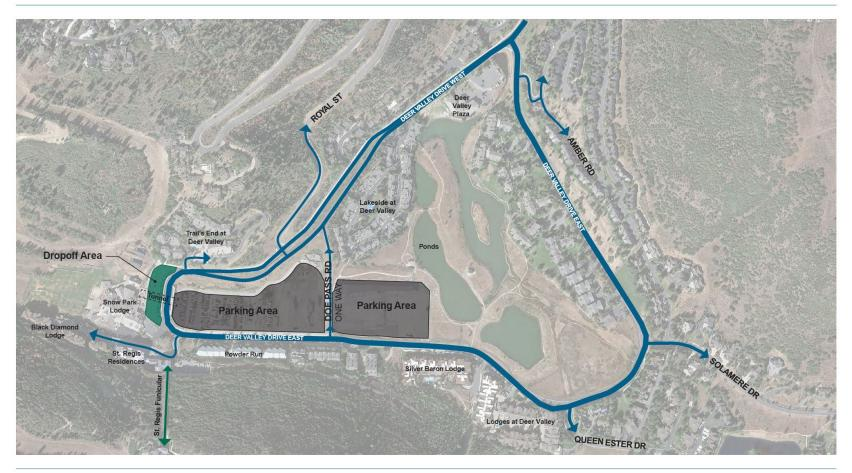
### MPD

- 1. 1977 Special Exception Permit amended 12 times most recently 2016 No approved site plan.
- 2. MPD authorizes 209.75 UE's of Density at 28-45 feet in Height, and 21,890 SF of general commercial are allowed in the Snow Park Village (442,000 SF of dev.).
- 3. LMC, City's Affordable Housing Resolution, General Plan and Adopted Transportation Plans apply.
- 4. Will adhere to LMC 25' Setbacks, 60% Open Space Req's. with Vacation of ROW.



### **TRANSPORTATION GOALS FOR SPV**

- 1. Emergency egress to US-40 (GPlan Neighborhood 8.4);
- 2. Prioritizing transit use with dedicated bus lanes between the Yintersection and the Resort (<u>15-6-5(G)(8)</u>);
- 3. New Transit Station at DVR (<u>15-6-5(G)(8)</u>);
- 4. Separated pedestrian and bike access (<u>15-6-5(G)(5)</u>);
- Paid and reservation parking as a tool to support increased transit use (<u>15-6-5(E)</u>);
- 6. Annual Review of DVRs Transportation Demand Management to produce a measurable a modal shift; (City's Adopted Transportation Demand Management Plan).

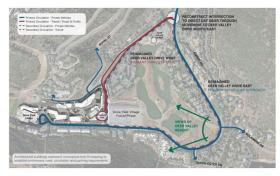




#### CIRCULATION OPTIONS History since Joint Meeting in March



#### **APRIL 2021**







**APRIL 2022** 

#### **JULY 2022**



#### PREFERRED CIRCULATION PLAN

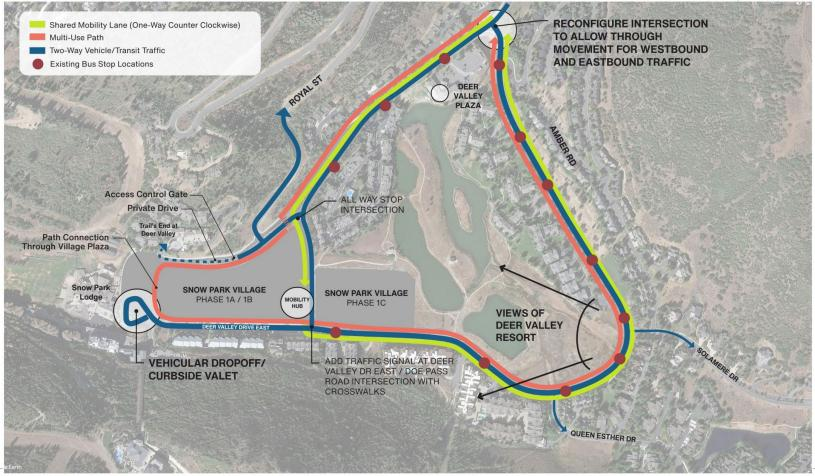


DEER VALLEY' SNOW PARK TRANSPORTATION PLAN OVERVIEW

#### PREFERRED CIRCULATION PLAN

History since Joint Meeting in March





DEER VALLEY' SNOW PARK TRANSPORTATION PLAN OVERVIEW

How will I arrive at Snow Park?



¥

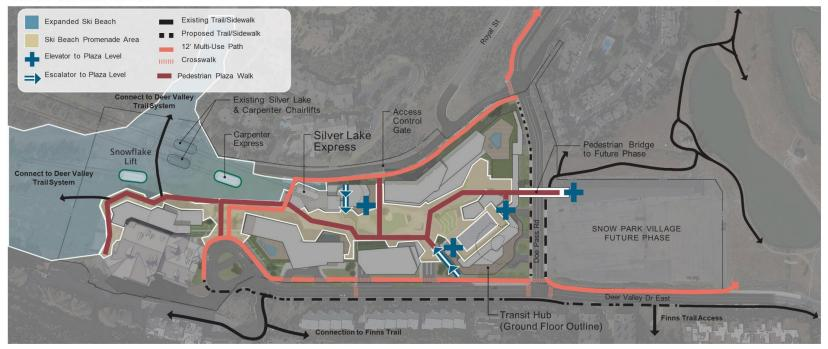
DEER VALLEY

#### DAY SKIER ARRIVAL

- Direct access to the parking garage from Doe Pass Road to P2
- Parking garage access from Deer Valley Drive East to P2 and P3
- Parking levels P2 and P3 connected internally for efficiency
- Elevators and/or escalators are provided where a grade change between the garage and the plaza occurs for direct access to lifts
- · Parking technology to identify open spaces
- 10' clear garage heights and 10' x 20' parking stalls



How will I arrive at Snow Park?



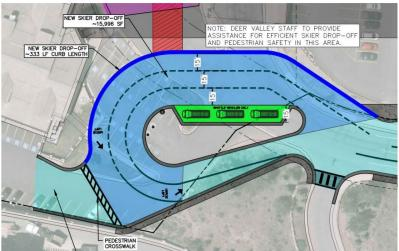
#### **MULTI-USE PATH ARRIVAL**

- 12' multi-use paths are provided around the entire Deer Valley Drive loop and will be kept clear across the new plaza
- Multi-Use paths lead pedestrians directly to the Village, where there are multiple convenient access points into the Village
- · Elevators and/or escalators are provided where a grade change between the path and the plaza occurs
- The Village plaza is a highly activated pedestrian space that connects the Village amenities and buildings directly to the resort chairlifts
- Crosswalks equipped with rapid flashing beacons making the multi-use path safer

How will I arrive at Snow Park?

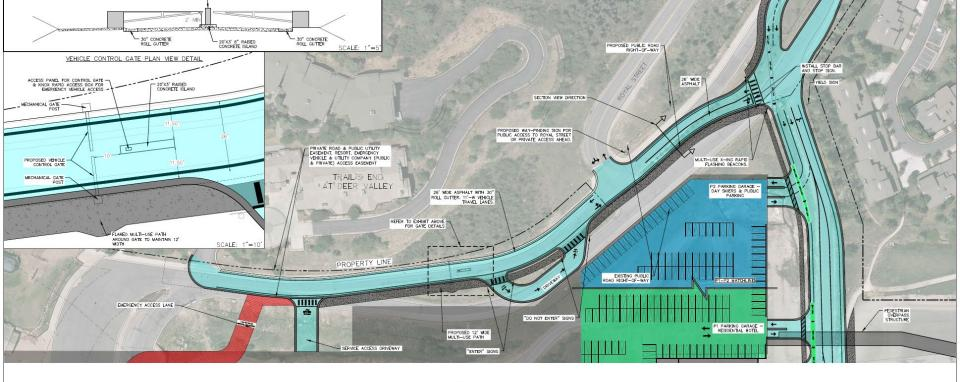





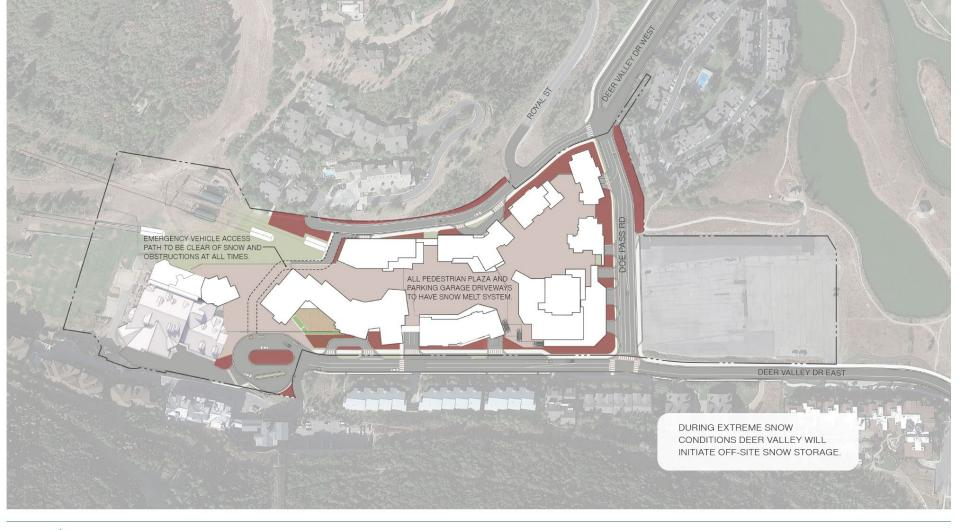


#### **DROP-OFF ARRIVAL EXPERIENCE**

- 1. Safer drop-off that eliminates the pedestrian vehicular conflict that exists today
- 2. Space for shuttles to drop-off and pickup throughout the day
- 3. Direct on grade access to ski school and lifts
- 4. An overall reduction in walking distances for all guests from arrival point to lift access



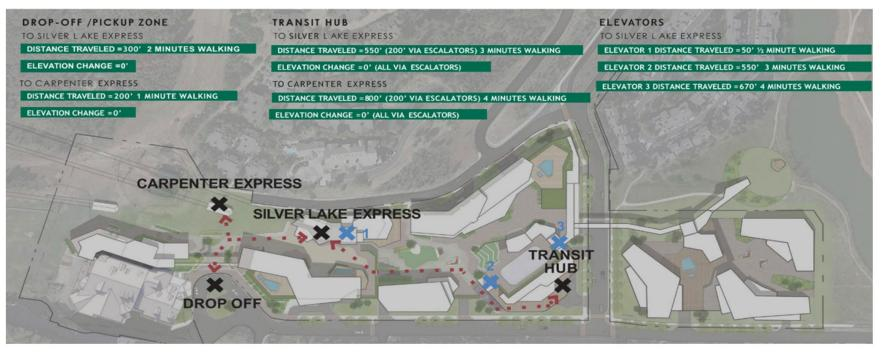






How will I arrive at Snow Park?





#### WALKING AFTER ARRIVAL EXPERIENCE

- •Carpenter Lift & Silver Lake Gondola will be about 100' closer to the drop off
- •Parking on average will be about 700' closer to the lifts
- •No more walking up hill as any grade changes are done by escalator or elevator eliminating about 12' to 70' of elevation gain.

DEER VALLEY SNOW PARK TRANSPORTATION PLAN OVERVIEW

How will I arrive at Snow Park?



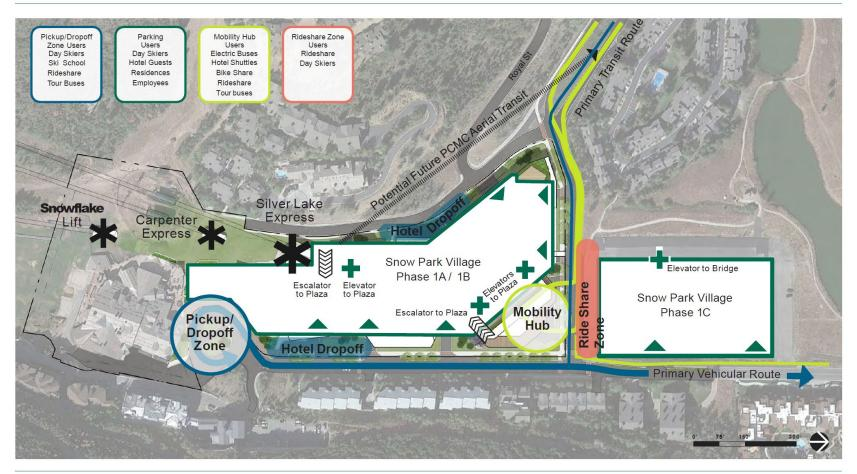
#### TRANSIT HUB ARRIVAL / DEPARTURE EXPERIENCE, THE NEW FRONT DOOR

- •Sate-of-the-art Transit Hub with room for 6 buses within a covered garage next to restrooms, waiting area, lockers, and driver facilities
- •Removes pedestrian vehicular conflict making the transit arrival experience safer
- •Transit hub connected to the shared mobility lane making buses faster
- •Elevators and/or escalators are provided where a grade change between the transit hub and the plaza occurs

DEER VALLEY\*

#### ARTISTIC CONCEPTUAL RENDERING OF FUTURE TRANSIT & MOBILITY AND EVENT CENTERS











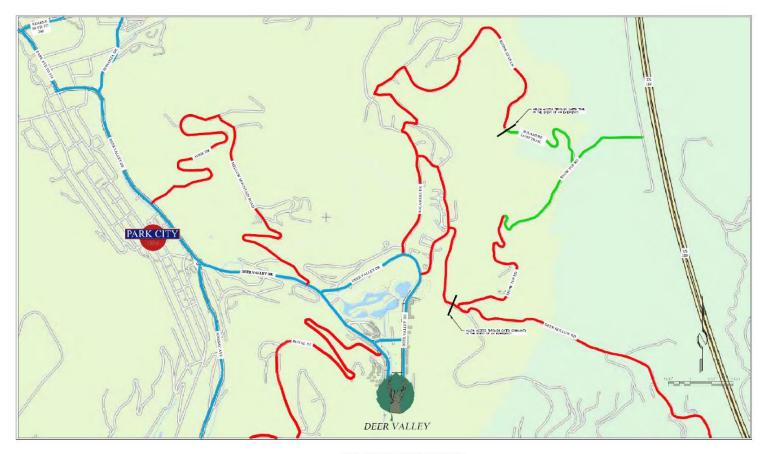
### PARKING

### Vehicle Trips Associated with Full Parking Build-Out vs. Parking Reductions

	New Daily Trips	Trips Entering	Trips Exiting	New AM Peak Hour Trips*	New PM Peak Hour Trips*
20% Parking Reduction (1810 stalls)	2,276	1,138	1,138	162	204
Fully Parked (2,262 parking stalls)	2,462	1,231	1,231	175	225
* For comparison nurnoses	,	,	,	d 812 Trips rospo	

For comparison purposes Existing AM/PM Peak Hour Trips are 796 and 813 Trips respectively.



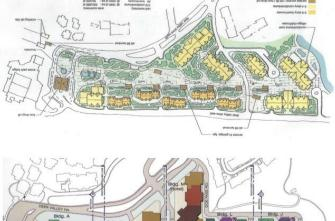


Snow Park Project Always Considered Part of DV MPD's Emergency Egress Plan



Have you looked at plans that don't include a ROW vacation?











The Proposed Plan, Checks All Boxes

- Improved safety by removing pedestrian / vehicular conflicts at the drop-off area
- ✓ Transit hub for 6 buses in a covered garage with lockers, restrooms, waiting area, and driver facilities vs 4 on street bus stops exposed to the elements
- Multi-use path that will be a safer and a better experience around the loop and across the new plaza.
- ✓ A plan that aligns with Park City Transportation Goals
- A plan that aligns with Lower Deer Valley Neighborhood General Plan
- $\checkmark$  Includes roadway improvements for transportation bikes and pedestrians
- ✓ Creates a world class resort experience