Ordinance No. 2022-33

AN ORDINANCE APPROVING THE SOMMET BLANC CONDOMINIUMS, LOCATED AT 9300 MARSAC AVENUE, PARK CITY, UTAH

WHEREAS, the owners of the property located at 9300 Marsac Avenue petitioned the City Council for approval of the Sommet Blanc Condominiums Plat; and

WHEREAS, on June 28, 2022, staff mailed courtesy notice to property owners within 300 feet, posted notice to the Utah Public Notice Website and City Website, and posted notice to the property for the Planning Commission and City Council public hearings; and

WHEREAS, on June 29, 2022, the *Park Record* published notice for the Planning Commission and City Council public hearings; and

WHEREAS, on July 13, 2022, the Planning Commission reviewed the proposed Sommet Blanc Condominiums and held a public hearing; and

WHEREAS, on July 13, 2022, the Planning Commission forwarded a positive recommendation for City Council's consideration on September 1, 2022; and

WHEREAS, on September 1, 2022, the City Council reviewed the Sommet Blanc Condos and held a public hearing; and

WHEREAS, the Sommet Blanc Condominiums Plat is consistent with the 2007 Flagstaff Development Agreement as Amended, the Pod B2 Master Planned Development as Amended, and the Conditional Use Permit for Multi-Unit Dwellings, approved by the Planning Commission on March 9, 2022;

WHEREAS, the Sommet Blanc Condominiums is consistent with the Park City Land Management Code, including Chapters 15-2.13 *Residential Development Zoning District*, and Sections 15-7.3-2 *General Subdivision Requirements* and 15-7.3-3 *General Lot Design Requirements*.

NOW, THEREFORE BE IT ORDAINED by the City Council of Park City, Utah, as follows:

SECTION 1. APPROVAL. The Sommet Blanc Condominiums is approved subject to the following Findings of Facts, Conclusions of Law, and Conditions of Approval:

Findings of Fact

- 1. The Sommet Blanc Condominium Plat proposes 3 lodges, with 49 residential units (162,000 square feet), 6 Deed restricted Units, 2 ADA Units, and 1 Restaurant (3,559 square feet).
- 2. The Condominium plat is located in the Residential (RD) Zone.

- 3. The Condominium plat is subject to the requirements of the 2007 Flagstaff Development Agreement (DA) as amended, the 2007 Empire Pass Pod B2 Master Planned Development (MPD) as amended, 14 specific technical reports, the 2017 B2 East Subdivision and the approved Conditional Use Permit for a Multi-Unit Dwelling by the Planning Commission on March 9, 2022.
- 4. On March 9, 2022, the Planning Commission approved an Amendment to the 2007 Empire Pass B-2 Master Planned Development as well as the DA and a Conditional Use Permit to review impacts of a Multi-Unit Dwelling and allow a modification to design and volumetrics, including a height exception.
- 5. On April 18, 2022, the City received an application for the Sommet Blanc condominium plat.
- 6. On May 9, 2022, staff deemed the application complete.
- 7. The proposed condominium plat memorializes density, size and configuration of proposed units and identifies areas of private and common ownership.
- 8. Multi-Unit Dwellings are a Conditional Use in the RD Zone.
- 9. Through the Flagstaff Annexation and 2007 Flagstaff DA, density was allocated to clustered developments through Empire Pass.
- 10. On March 14, 2007, the Planning Commission approved an MPD for Pod B2 at Empire Pass as an amendment to the July 28, 2004 Village at Empire Pass MPD allocating 81 multi-family Unit Equivalents (UEs) in not more than 70 condominium units.
- 11. The Applicant recorded a Development Covenant which allocates 3,600 sf of Resort Support Commercial from the maximum 75,000 sf allowed in Resolution 20-99 that granted the equivalent of a "large-scale" MPD.
- 12. On July 5, 2022 the Planning Director made a Determination of Setback Requirements for Unusual Lot Configurations pursuant to § 15-4-17.
- 13. The RD Front Setback of 20 feet for the Main Building and 25' for a front facing garage complies.
- 14. The RD Rear Setback of 15 feet complies.
- 15. The RD Side Setback of 12 feet complies.
- 16. On March 9, 2022, the Planning Commission approved an amendment to the Pod B2 MPD that modified a Condition of Approval to allow a height exception for Building A of 82 feet and an allowance of 94 feet for Building B and 106 feet for Building C above benchmarked grades (USGS 8330' for north datum point and 8380' for south datum point).
- 17. Condition of Approval (COA) #48 from the approved CUP requires a restriction that limits elevator overruns and mechanical screening to extend no more than three feet (3') above permitted Building Height as shown in plans approved on March 9, 2022.
- 18. Building A reaches a maximum USGS elevation of 8,423' 4" over a benchmark of 8,345' (max allowed USGS 8,462') and a height of 81 feet 4 inches.
- 19. Building B reaches a USGS elevation of 8,452' 4.5" over a benchmark of 8,362' (max allowed USGS 8,474') and a height of 91' 7.25".
- 20. Building C reaches a USGS elevation of 8,482' 3.5" over a benchmark of 8,376' 6" (max allowed USGS 8,486') and a height of 105' 8.25".
- 21. Per LMC §15-3, Buildings A, B and C require 142.6 off street parking spaces for

- residential and restaurant uses
- 22. Each market rate and affordable unit will have one parking stall assigned to the unit. Per Flagstaff DA, the parking stall requirement is reduced by 25% to 107.1 rounding to 107 parking spaces.
- 23. The 2007 MPD permits *up to* 75 parking spaces on the B2 East site for the benefit of Deer Valley's adjacent Fireside Dining operation in the Empire Day Lodge.
- 24. The Sommet Blanc project includes 56 tandem parking spaces within a parking deck dedicated for valet parking by Deer Valley.
- 25. Sommet Blanc Residences will provide 163 parking spaces.
- 26. Subject to the COAs of the Amended DA Materials, color samples and final design details shall be approved by staff prior to building permit issuance and shall be in substantial compliance with the elevations reviewed by the Planning Commission on March 9, 2022.
- 27.49 Market rate units are proposed for a total of 162,000 square feet or 81 UEs.
- 28. Two ADA units are proposed for a total of 1,609 square feet. These must remain Common Space.
- 29. AUEs and ADA units are not calculated in the overall residential square footage.
- 30. The Residential Accessory Use was not counted in the DA or the MPD, the applicant proposes a total of 141,660 sf.
- 31. The total On-Mountain remaining requirement for the Flagstaff DA is 4.03 Affordable Unit Equivalents (AUEs). The applicant proposes six (6) Affordable housing units (Four Studio apartments and two, two-bedroom units) for a total of 5.9 AUEs or 4,683 sf.
- 32. Affordable Units constructed on site do not count toward the Residential Unit Equivalents of an MPD and are therefore exempt from project Density.
- 33. The name Sommet Blanc Condominiums does not duplicate any existing Subdivision.
- 34. The Lot and site disturbance has been extensively reviewed by the Planning Commission and the Planning Department.
- 35. No Open Space is required at this time due to Sommet Blanc Condominiums being a development under the 2007 Flagstaff DA which had designated development pods and dedicated open space. Sommet Blanc is located in development Pod B.
- 36. The Pod B2 MPD Conclusion of Law #10 notes that the Flagstaff Annexation was not included in the Sensitive Lands Overlay.
- 37. The property is the site of the historic Mazepah mine shaft. In August of 2018, the EPA confirmed that all work performed to remediate and remove soil under an Administrative Settlement and Order on Consent for Removal Action was in accordance with EPA requirements.
- 38. The proposed structure meets the Design Guidelines within the Empire Pass Design Guidelines in effect for Empire Pass as amended by the Planning Commission on March 9, 2022and approved by the Empire Pass Design Review Board.
- 39. The proposed Condominium plat allows for reasonable driveway Access.
- 40. Through extensive Planning Commission review, a site plan creating a

- significantly smaller disturbance to the Lot, allowed for a 3.06-acre Conservation Easement.
- 41. The Sommet Blanc CUP and Amendment to the Flagstaff DA and Pod B2 MPD required 49 COAs be met.
- 42. The proposed Condominium Plat complies with Land Management Code Section 15-7.3-2, as outlined in the staff report, and conditioned below.
- 43. The proposed Condominium Plat complies with Land Management Code Section 15-7.3-3, as outlined in the staff report, and conditioned below.
- 44. The proposed Condominium Plat complies with the Conditions of Approval outlined in the Multi-Unit Dwelling Conditional Use Permit and Modifications to the Master Planned Development and Development Agreement Final Action Letter.

Conclusions of Law

- 1. There is Good Cause for this Condominium Plat because it consistent with the density and uses identified in the approved DA, Pod B2 Master Planned Development, and CUP as amended. The condominium plat allows for the sale of individual units and provides six affordable housing units on site.
- 2. The proposed Subdivision complies with Land Management Code § 15-7.3-2 General Subdivision Requirements, as outlined in the staff report, and conditioned below.
- 3. The proposed Subdivision complies with Land Management Code § 15-7.3-3 General Lot Design Requirements, as outlined in the staff report, and conditioned below.
- 4. The proposed Subdivision complies with the Conditions of Approval outlined in the Multi-Unit Dwelling Conditional Use Permit and Modifications to the Master Planned Development and Development Agreement Final Action Letter.
- 5. The Condominium Plat complies with Land Management Code Chapters 15-2.13 Residential Development Zoning District, as outlined in the staff report, and conditioned below.
- 6. Neither the public nor any person will be materially injured by the proposed Condominium Plat.
- 7. Approval of the Sommet Blanc Condominiums Plat, subject to the conditions stated below, does not adversely affect the health, safety, and welfare of the citizens of Park City.

Conditions of Approval

- 1. The Planning Director, City Attorney, and City Engineer will review and approve the final form and content of the Condominium plat for compliance with State law, the Land Management Code, and the conditions of approval, prior to recordation of the plat.
- 2. The Applicant shall record the Condominium plat at the County within one year from the date of City Council approval. If recordation has not occurred within one year, this approval will be void, unless the Applicant submits a request for an

- extension in writing prior to the expiration date and an extension is granted by the City Council.
- 3. The City Engineer shall review and approve all lot grading, utility installations, public improvements, and drainage plans for compliance with City standards is a condition precedent to building permit issuance.
- 4. Final utility and access shall be reviewed and approved by the Park City Fire District, City Engineer and City Attorney as a condition precedent to plat recordation.
- 5. The property is not located within the Soils Ordinance and therefore it is not regulated by the City for mine-related impacts. However, if the property owner encounters mine waste or mine waste impacted soils, they must handle the material in accordance with State and Federal law.
- 6. The affordable housing obligations outlined in the 2022 CUP Conditions of Approval shall be satisfied prior to City issuance of a Certificate of Occupancy.
- 7. The Applicant shall submit draft deed restrictions in compliance with the approved affordable Units for review and approval by the Planning, Housing, and Legal Departments prior to submitting the mylar. The deed restrictions shall be approved, executed, and recorded simultaneously with the condominium plat.
- 8. No Certificate of Occupancy for any market rate unit shall be issued by the City until the affordable employee units required for that phase of development are complete and deed restrictions, in a form approved by the City Attorney's Office, are recorded.
- 9. Materials, color samples and final design details shall be approved by staff prior to building permit issuance and shall be in substantial compliance with the elevations reviewed by the Planning Commission on March 9, 2022 and approved by the Empire Pass Design Review Board.
- 10. The Limits of disturbance shall not cross into the Conservation Easement except for allowances stated within the Conservation Easement, including such maintenance for the Mid-Mountain Trail and an access route for the Snyderville Basic Water Reclamation District.
- 11. The extension of the existing road and curb cut and all new utility lines shall meet compliance with all requirements as directed by the City Engineering Department.
- 12. Interior and exterior fire sprinkler systems may be required by the Park City Fire District at the time of Building Permit review.
- 13. The Applicant will record a Conservation Easement on 3.06 acres on the upper portion of the site prior to Condominium Plat recordation.
- 14. All Conditions of Approval outlined in the approval for the Multi-Unit Dwelling Conditional Use Permit and Modifications to the Master Planned Development and Development Agreement shall be completed by their specified dates noted in the Final Action Letter from March 9, 2022.
- 15. Two ADA units are proposed for a total of 1,609 square feet. These units are to remain as Common Area.
- 16. Existing 10' temporary power easement on plat must be vacated or re-located outside the building footprint prior to recordation.
- 17. CC&Rs shall be reviewed and updated to meet compliance with Affordable Unit

Conditions of Approval prior to recordation.

18. The Mid-Mountain Trailhead parking lot shall be constructed by 10/15/24.

SECTION 2. EFFECTIVE DATE. This Ordinance shall take effect upon publication.

PASSED AND ADOPTED this 1st day of September, 2022.

PARK CITY MUNICIPAL CORPORATION

Docusigned by:
Nann Worel, MAYOR

ATTEST:

City Recorder

APPROVED AS TO FORM:

Docusigned by:
Mark Harrington

R7478B7734C7490

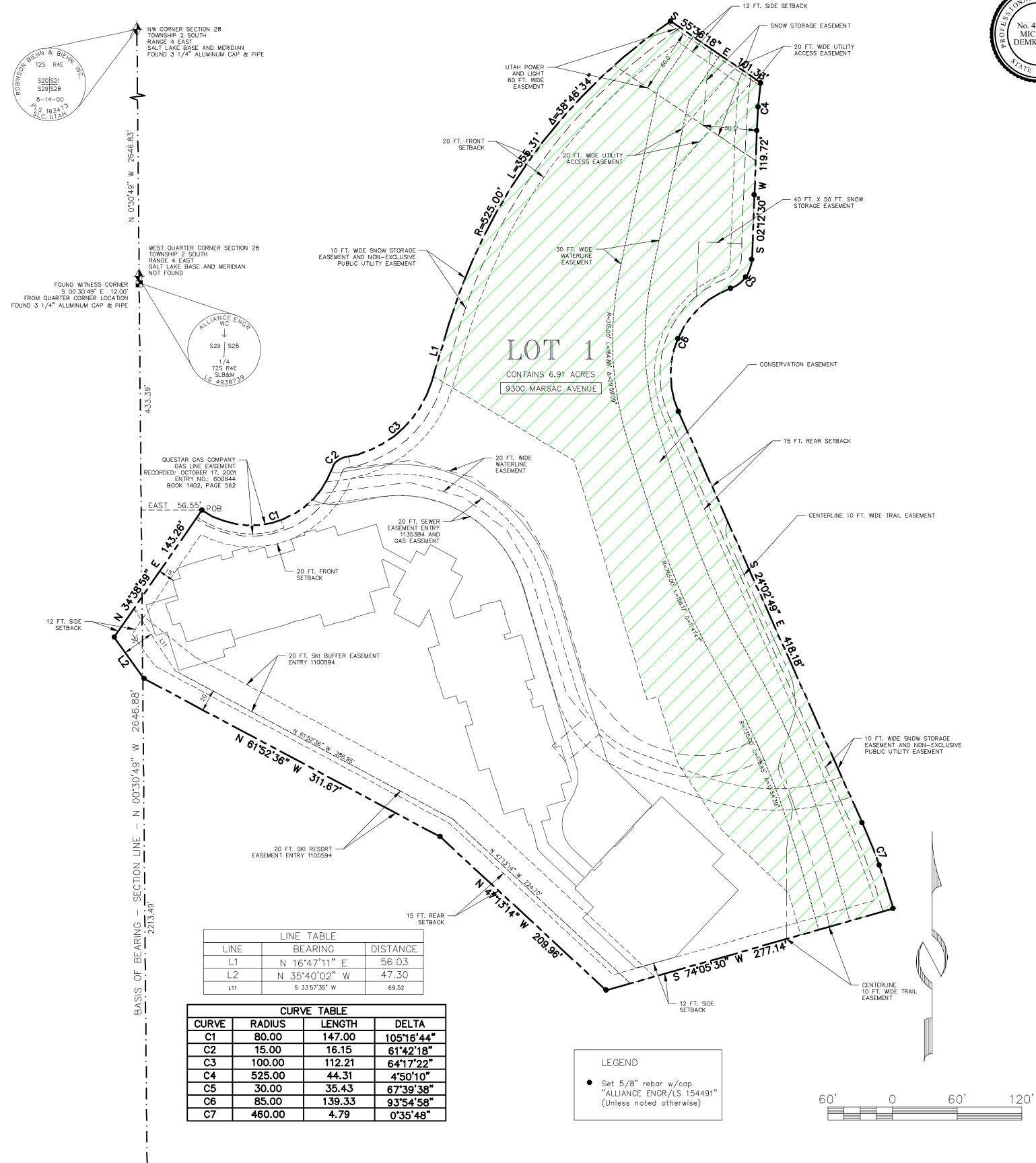
Attachment 1: Plat Map

City Attorney's Office

NOTES:

- 1. This plat is subject to the Conditions of Approval in Ordinance 2022-___.
- 2. All applicable conditions, regulations, requirements, and stipulations of the Amended and Restated Development Agreement for Flagstaff Mountain, Bonanza Flats, Richardson Flats, The 20-Acre Quinn's Junction Parcel, and Iron Mountain recorded at Summit County on March 2, 2007, as Entry No. 00806100 in Book 1850, Page 1897 (the "Development Agreement"), and associated technical reports and agreements, continue to apply.
- 3. Conditions of approval of the Village at Empire Pass Master Planned Development, approved July 28, 2004, and the Pod B-2 at Empire Pass Master Planned Development, approved March 14, 2007 as amended March 9, 2022, and the B2 East Subdivision plat recorded March 7, 2018 as Entry Number 1087538 shall continue to apply.
- 4. The dimensions of the private spaces and square footage calculations are based on drawings supplied by Olson Kundig Architects. The square footages shown on this plat are calculated in accordance with the Utah Condominium Act and the Declaration of Condominium for Sommet Blanc, a Utah Condominium Project. Such calculations typically differ somewhat from the square footage determined by the architect or others using different methods of determining unit size. It is the intent that the private ownership area of the units will be as constructed.
- 5. All areas outside of the building and within the property boundary are designated as common area unless specified otherwise as limited common area on Sheets 2 through 17 of this condominium plat.
- 6. All common structural elements are designated as Common Areas and Facilities, as described in the Declaration of Condominium.
- 7. Building ties on this sheet are from the property line to the building foundation wall as shown.
- 8. All Common Areas and Facilities are dedicated as nonexclusive easements to Park City Municipal Corporation, Snyderville Basin Water Reclamation District, Park City Fire Service District, and Summit County for the purpose of providing access for utility and drainage installation, use, maintenance, and eventual
- 9. Utility structures such as ground sleeves and transformers and other dry utility boxes must be located on the lot.
- 10. Units EMP-A, EMP-B, EMP-C1, EMP-C2, EMP-C3 & EMP-C4 are deed restricted employee/affordable housing units.
- 11. Suites A21 & B21 are part of the Common Area of the project and are designed to be accessible by persons with disabilities as required by Park City Municipal Corporation.
- 12. Wastewater service to B2 East Subdivision shall be provided by the Snyderville Basin Water Reclamation District ("SBWRD"). A Line Extension Agreement approval letter was provided by SBWRD on March 17, 2020, in connection with that certain Line Extension Agreement for Public Wastewater System dated March 16, 2020 (the "Line Extension Agreement"). The owner shall be responsible for extending the public wastewater system within the property according to requirements of the Line Extension Agreement. Easements associated with the Line Extension Agreement are depicted on the plat.
- 13. The property is located within a water source protection zone. All sewer construction must comply with State of Utah drinking water regulations.
- 14. This development is part of a common plan development and a MS4 storm water permit is required for all land disturbance activities for each separate phase of construction, prior to building permit issuance.
- 15. The Empire Pass Master Owners Association, Inc. (the "Master Association"), together with the Master Declaration of Covenants, Conditions, and Restrictions of Empire Pass (as amended the "Master Declaration") requires the membership of each lot or unit owner. Members are subject to the terms of the Master Association's articles of incorporation, bylaws, rules and regulations and other verning documents that may be established from time to time by the Mastei Association, including assessments and reinvestment fees as provided therein.
- 16. Owners and potential buyers of any parcel, unit or land within the lot or parcel depicted on this plat are given notice that they own or are buying property in a resort area in which all-season resort activities are conducted and where certain risks are present, including, without limitation, damage to property and improvements and personal injury and death caused by errant skiers, snowboarders, mountain bikers and other resort patrons, equipment, machine-made snow, heavy equipment, construction or improvements of facilities, objects or equipment falling from lifts, water runoff, drainage, heavy snow falls, wind patterns, and other conditions that may affect the properties depicted hereon. The adjacent ski resort and its facilities are not amenities of any master association but are owned by a private resort and access to such lands and facilities is governed by such owner or agreements with such owner.
- 17. This plat depicts a 3.06 acre Conservation Easement as described in the Sommet Blanc Condominium Declaration.
- 18. The upper parking level under Tower B is subject to an exclusive use easement as recorded in Entry Number _____.
- 19. Parking stalls, storage units and ski lockers designated Limited Common Area are assigned to individual units as described in the Sommet Blanc Condominium Declaration.
- 20. Two snow storage easements are hereby established in favor of trailhead parking lot on east side of Marsac Avenue.
- 21. 10 foot trail easements for public use are hereby established offset 5 foot either side of centerline of trails, as shown.

(435) 649-9467



SURVEYOR'S CERTIFICATE



I, Michael Demkowicz, do hereby certify that I am a Professional Land Surveyor and that I hold License No. 4857264 as prescribed under the laws of the State of Utah, and that I have caused to be made under my direction and by authority of the owners, SOMMET BLANC CONDOMINIUMS, a Utah Condominium project, in accordance with the provisions of the Utah Condominium Ownership Act. I further certify that, to the best of my knowledge, the information shown hereon is correct.

LEGAL DESCRIPTION

Lot 1, B2 EAST SUBDIVISION, according to the official plat recorded March 7, 2018, as Entry No. 1087538 in the Summit County Recorder's Office.

OWNER'S DEDICATION AND CONSENT TO RECORD

KNOW ALL MEN BY THESE PRESENTS that the undersigned is the owner of the described tract of land, and hereby causes the building constructed hereon to be divided into units, together with easements as set forth to be hereafter known as SOMMET BLANC CONDOMINIUMS and hereby dedicate for the perpetual use of the public trails and other areas shown on this plat as intended for public use. The undersigned owner also hereby conveys to any and all public utility companies a perpetual, non—exclusive easement over the private road and public utility easements shown on this plat, the same to be used for the installation, maintenance and operation of utility lines and facilities. The undersigned owner also hereby conveys any other easements as shown on this plat to the parties indicated and for the purposes shown hereon, and does hereby consent to the recordation of this Plat. ALSO, the owner or its representative, hereby irrevocably offers for dedication to the city of Park City all the easements and required utilities shown on the plat in accordance with an irrevocable offer of dedication.

In witness whereof, the undersigned set his hand this	_ day of, 2022.
White Summit Development A, LLC	White Summit Development C, LLC
By: Lynn Padan, Manager	By: Lynn Padan, Manager
White Summit Development B, LLC	
By: Lynn Padan, Manager	

ACKNOWLEDGMENT

State of	:
	ss:
County of	:

On this _____ day of _____, 2022, Lynn Padan personally appeared before me, whose identity is personally known to me or proven on the basis of satisfactory evidence, and who by me duly sworn/affirmed, did say he is the Manager of White Summit Devlopment A, LLC, White Summit Development B, LLC, and White Summit Development C, LLC, and that said document was signed by him on behalf of said corporations by authority of their Operating Agreement or Resolution of its Members, and he acknowledged to me that he executed SOMMET BLANC CONDOMINIUMS.

A Notary Public commissioned	in
Printed Name	
Residing in:	
My commission expires:	
Commission No	

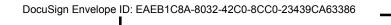
SOMMET BLANC CONDOMINIUMS

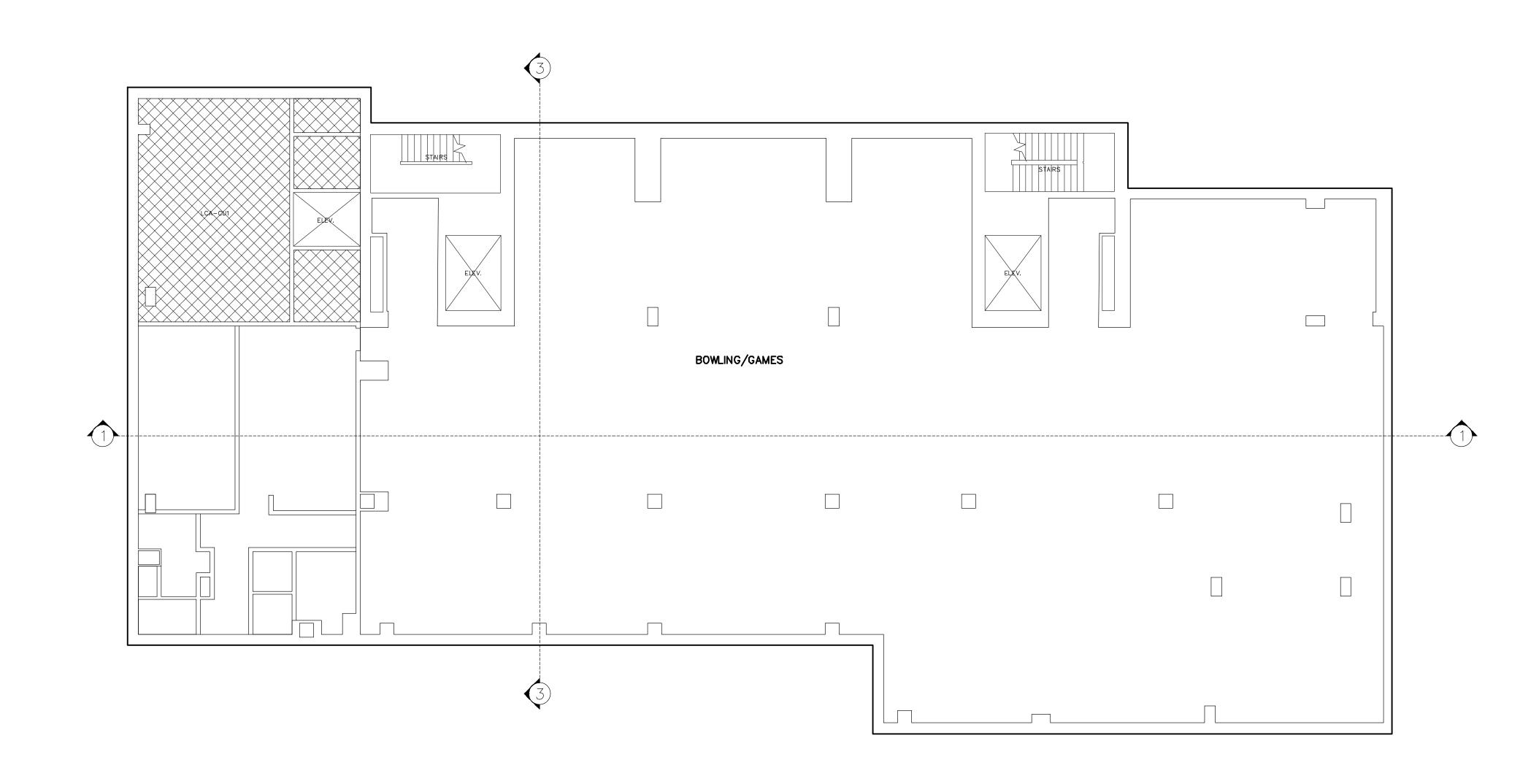
A UTAH CONDOMINIUM PROJECT

LOCATED IN THE WEST HALF OF SECTION 28 & THE SOUTHEAST QUARTER OF SECTION 29 TOWNSHIP 2 SOUTH, RANGE 4 EAST, SALT LAKE BASE AND MERIDIAN

SHFFT	1	OF	1	8

	SURVET S	SW CORNER SECTION 28 TOWNSHIP 2 SOUTH RANGE 4 EAST SALT LAKE BASE AND MERIDIAN OUND 3 1/4" ALUMINUM CAP & PIPE	PARK CITY, SUM	MIT COUNTY, UTAH			
DNSULTING ENGINEERS LAND PLANNERS SURVEYORS							SHEET 1 OF 18
Main Street P.O. Box 2664 Park City, Utah 84060—2664						08/22/22	JOB NO.: 1—11—18 FILE: X:\Empire\dwg\srv\plat2018\01118—condo plat.dwg
PUBLIC SAFETY	SNYDERVILLE BASIN WATER RECLAMATION DISTRICT	PLANNING COMMISSION	ENGINEER'S CERTIFICATE	APPROVAL AS TO FORM	COUNCIL APPROVAL AND ACCEPTANCE	CERTIFICATE OF ATTEST	RECORDED
NSWERING POINT APPROVAL	REVIEWED FOR CONFORMANCE TO SNYDERVILLE BASIN WATER	APPROVED BY THE PARK CITY	I FIND THIS PLAT TO BE IN	APPROVED AS TO FORM THIS	APPROVAL AND ACCEPTANCE BY THE PARK CITY	I CERTIFY THIS CONDOMINIUM	STATE OF UTAH, COUNTY OF SUMMIT, AND FILED
APPROVED THIS DAY	RECLAMATION DISTRICT STANDARDS ON THIS	PLANNING COMMISSION THIS	ACCORDANCE WITH INFORMATION ON FILE IN MY OFFICE THIS	DAY OF, 2022	COUNCIL THIS DAY OF, 2022	PLAT WAS APPROVED BY PARK CITY COUNCIL THIS DAY	AT THE REQUEST OF
OF, 2022	DAY OF, 2022	DAY OF, 2022	DAY OF, 2022			OF, 2022	
	BY ENGINEERING DEPARTMENT	BY CHAIR	BY	BY PARK CITY ATTORNEY	BY	BY PARK CITY RECORDER	FEE RECORDER
SUMMIT COUNTY GIS COORDINATOR	ENGINEERING DEPARIMENT		PARK CITY ENGINEER	PARK CITY ATTORNEY	MAYOR	PARK CHY RECORDER	TIME DATE ENTRY NO

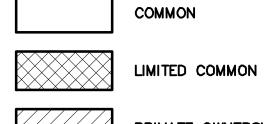





ABBREVIATION LEGEND

ELEV. = ELEVATOR S.U. = STORAGE UNIT

OWNERSHIP LEGEND



PRIVATE OWNERSHIP

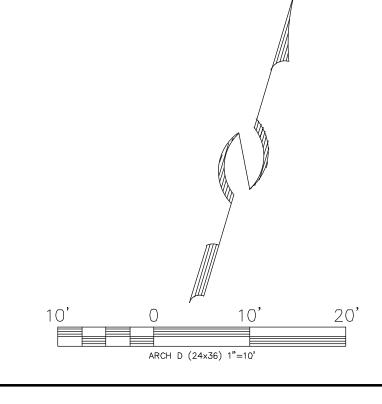


TOWER 'A' - BASEMENT / AMENITY

SOMMET BLANC CONDOMINIUMS

A UTAH CONDOMINIUM PROJECT

LOCATED IN THE WEST HALF OF SECTION 28 & THE SOUTHEAST QUARTER OF SECTION 29 TOWNSHIP 2 SOUTH, RANGE 4 EAST, SALT LAKE BASE AND MERIDIAN PARK CITY, SUMMIT COUNTY, UTAH



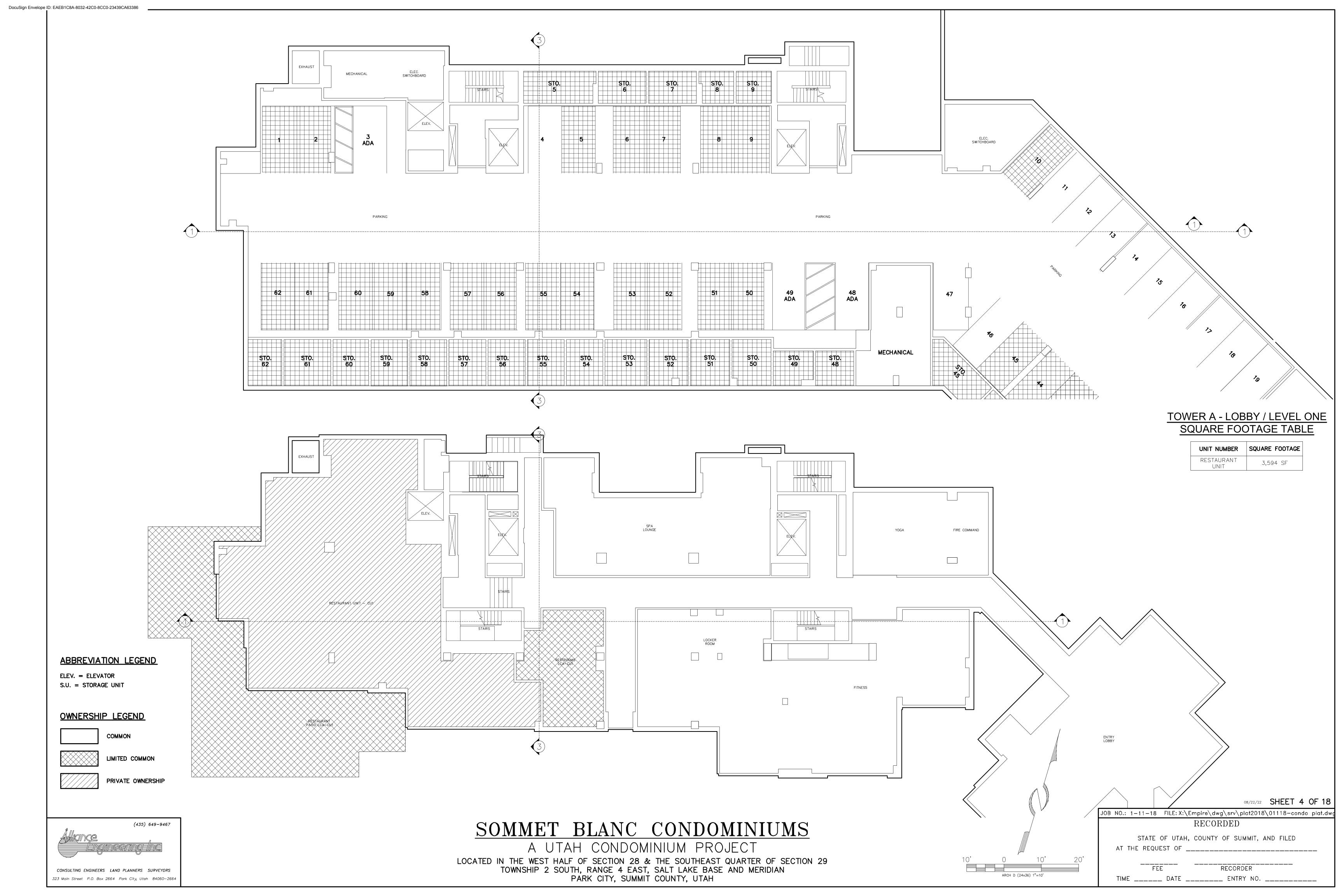
JOB NO.: 1-11-18 FILE: X:\Empire\dwg\srv\plat2018\01118-condo plat.dwg

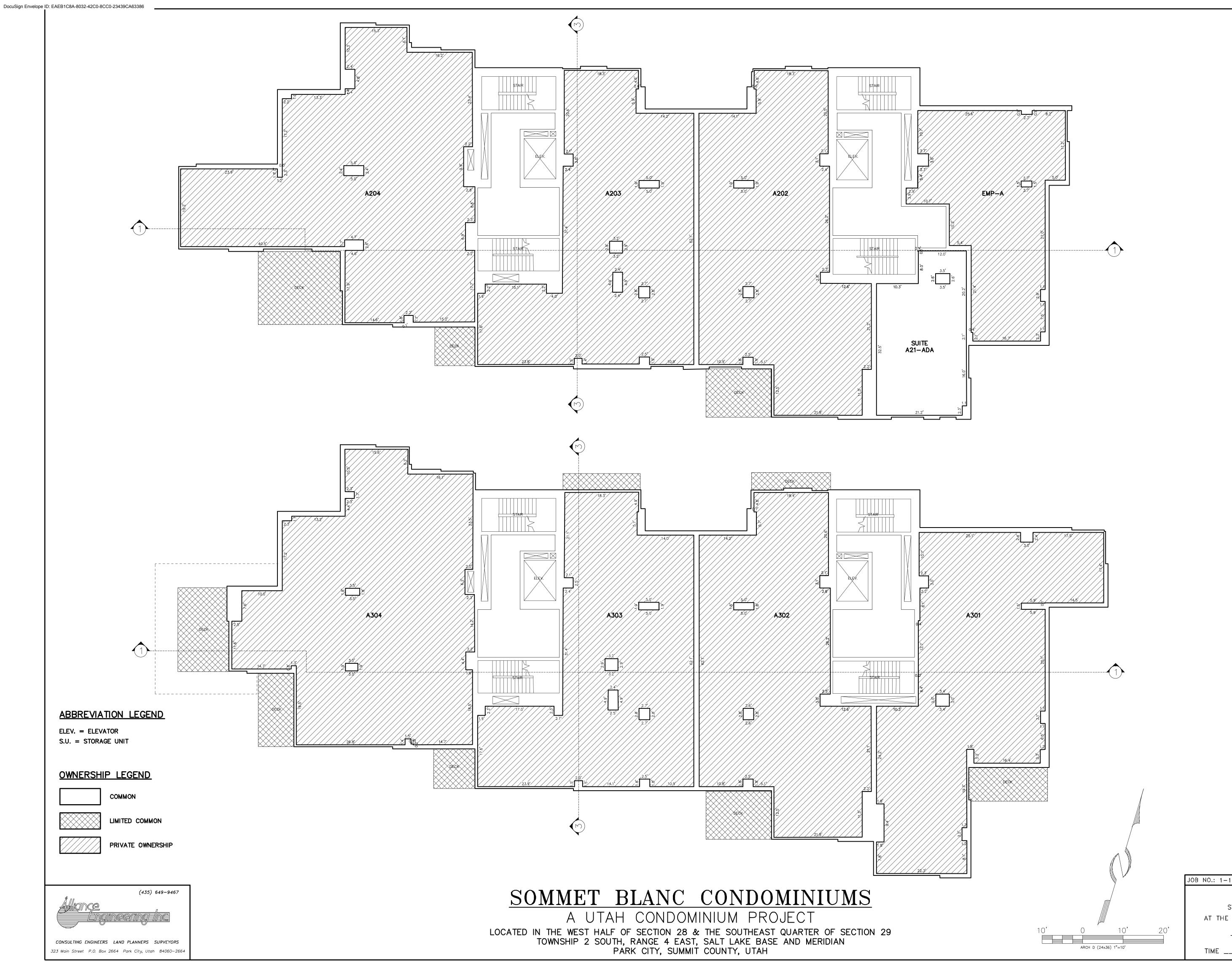
RECORDED

STATE OF UTAH, COUNTY OF SUMMIT, AND FILED

AT THE REQUEST OF ______

FEE RECORDER
TIME _____ DATE _____ ENTRY NO. _____





TOWER A - LEVEL TWO SQUARE FOOTAGE TABLE

UNIT NUMBER	SQUARE FOOTAGE
EMP-A	1,473 SF
A202	2,640 SF
A203	2,547 SF
A204	3,208 SF

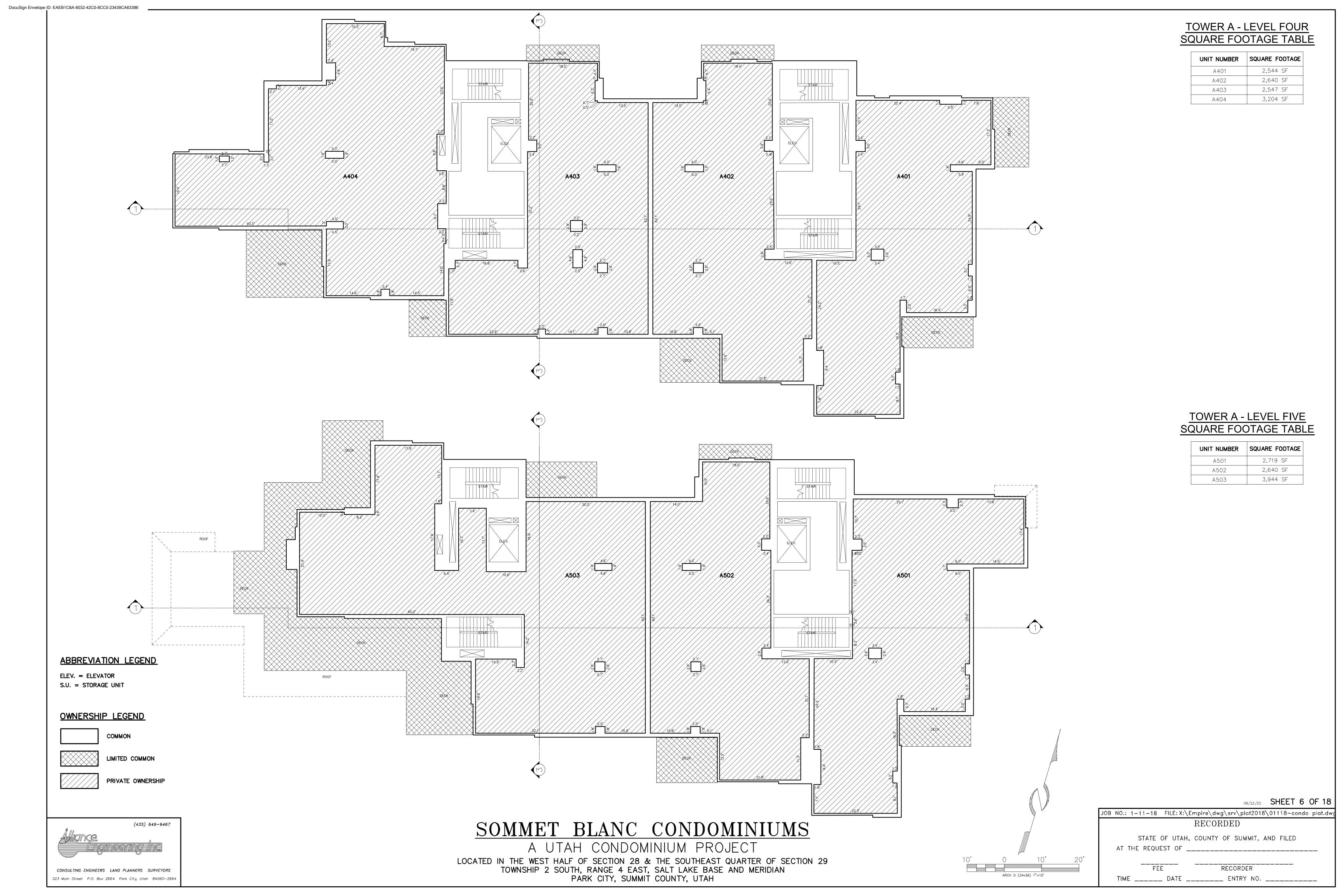
TOWER A - LEVEL THREE SQUARE FOOTAGE TABLE

UNIT NUMBER	SQUARE FOOTAGE
A301	2,714 SF
A302	2,640 SF
A303	2,547 SF
A304	3,200 SF

08/22/22 SHEET 5 OF 18

JOB NO.: 1-11-18 FILE: X:\Empire\dwg\srv\plat2018\01118-condo plat.dwg RECORDED

FEE RECORDER
TIME _____ DATE _____ ENTRY NO. _____

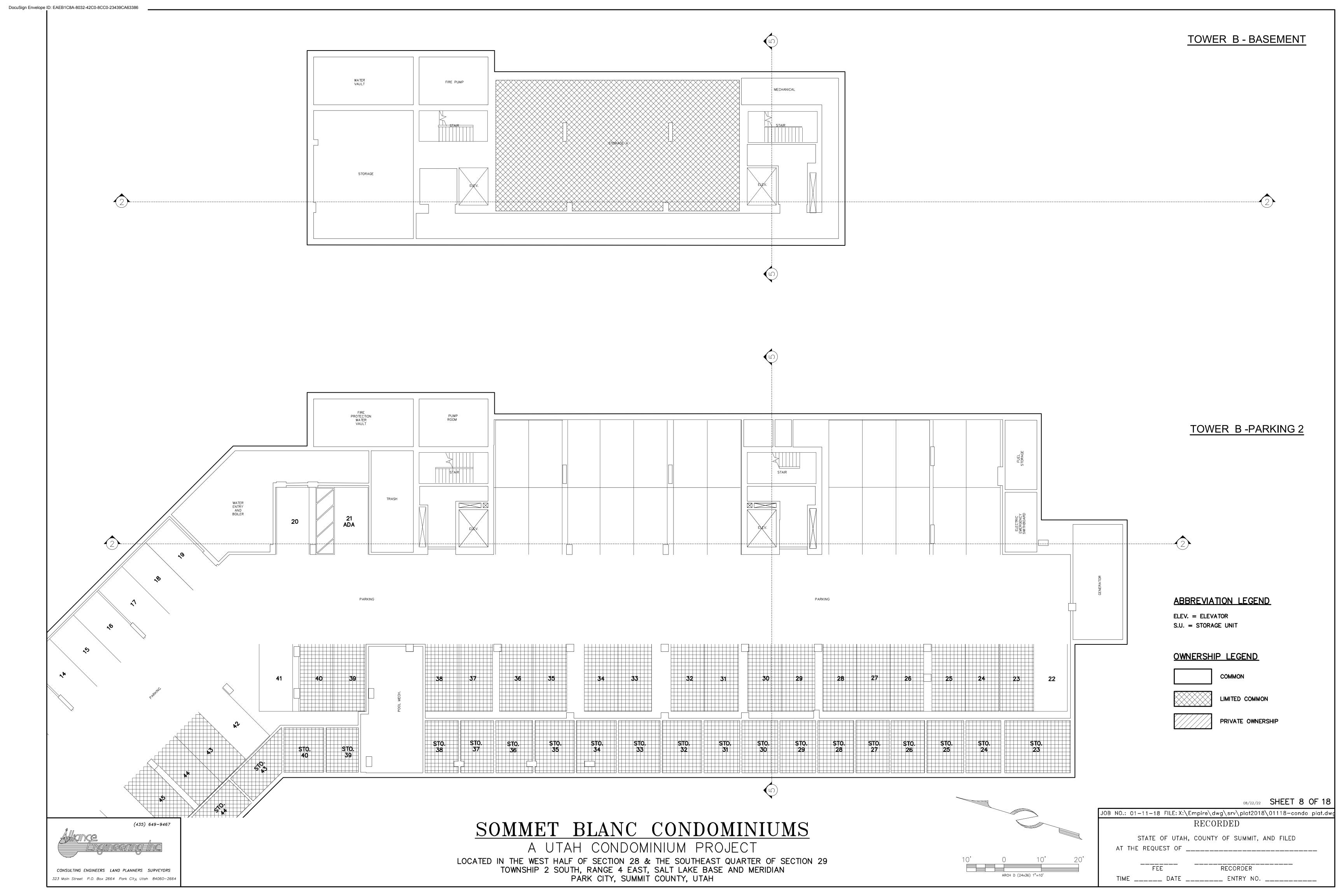


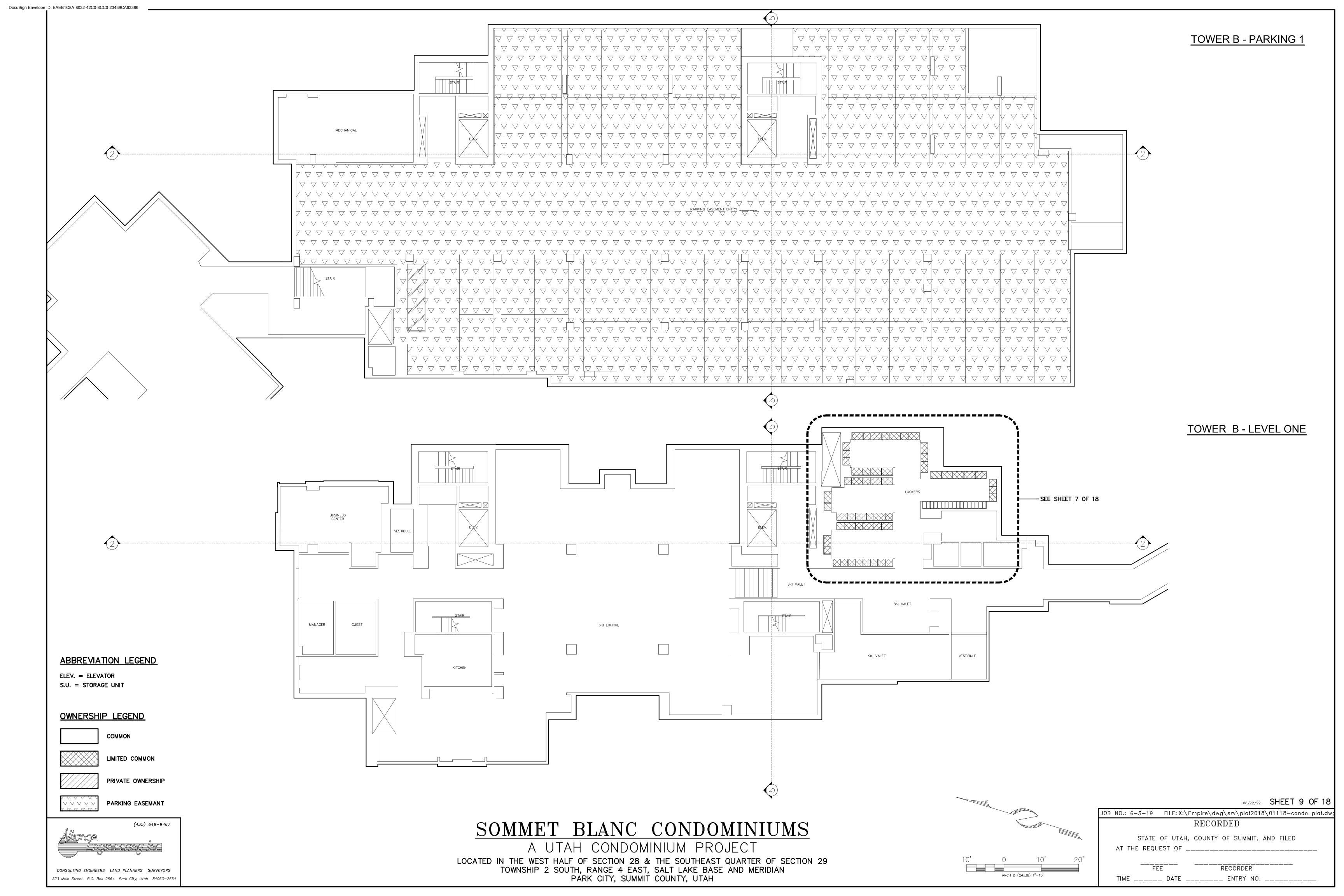
LOCATED IN THE WEST HALF OF SECTION 28 & THE SOUTHEAST QUARTER OF SECTION 29 TOWNSHIP 2 SOUTH, RANGE 4 EAST, SALT LAKE BASE AND MERIDIAN PARK CITY, SUMMIT COUNTY, UTAH

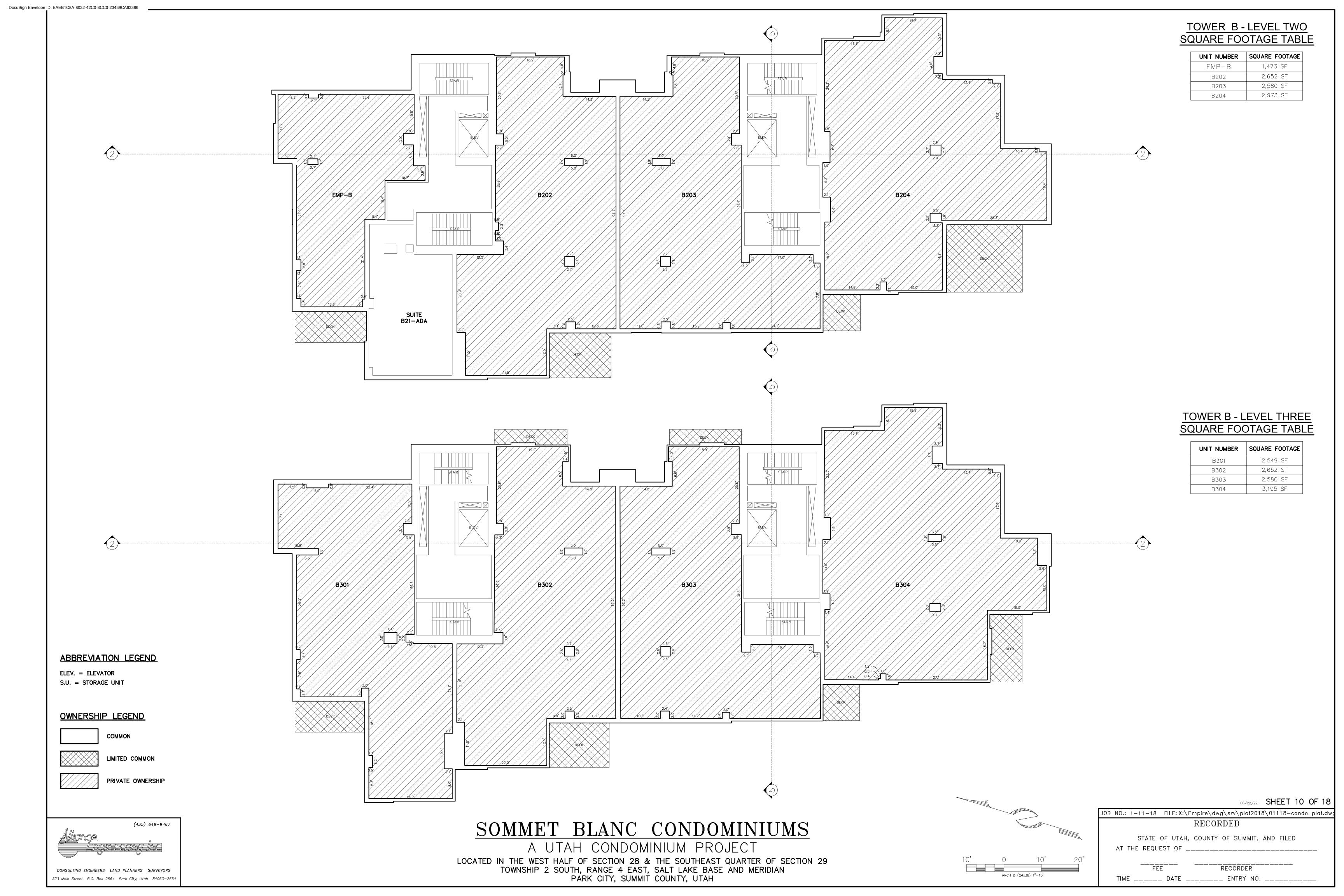
CONSULTING ENGINEERS LAND PLANNERS SURVEYORS

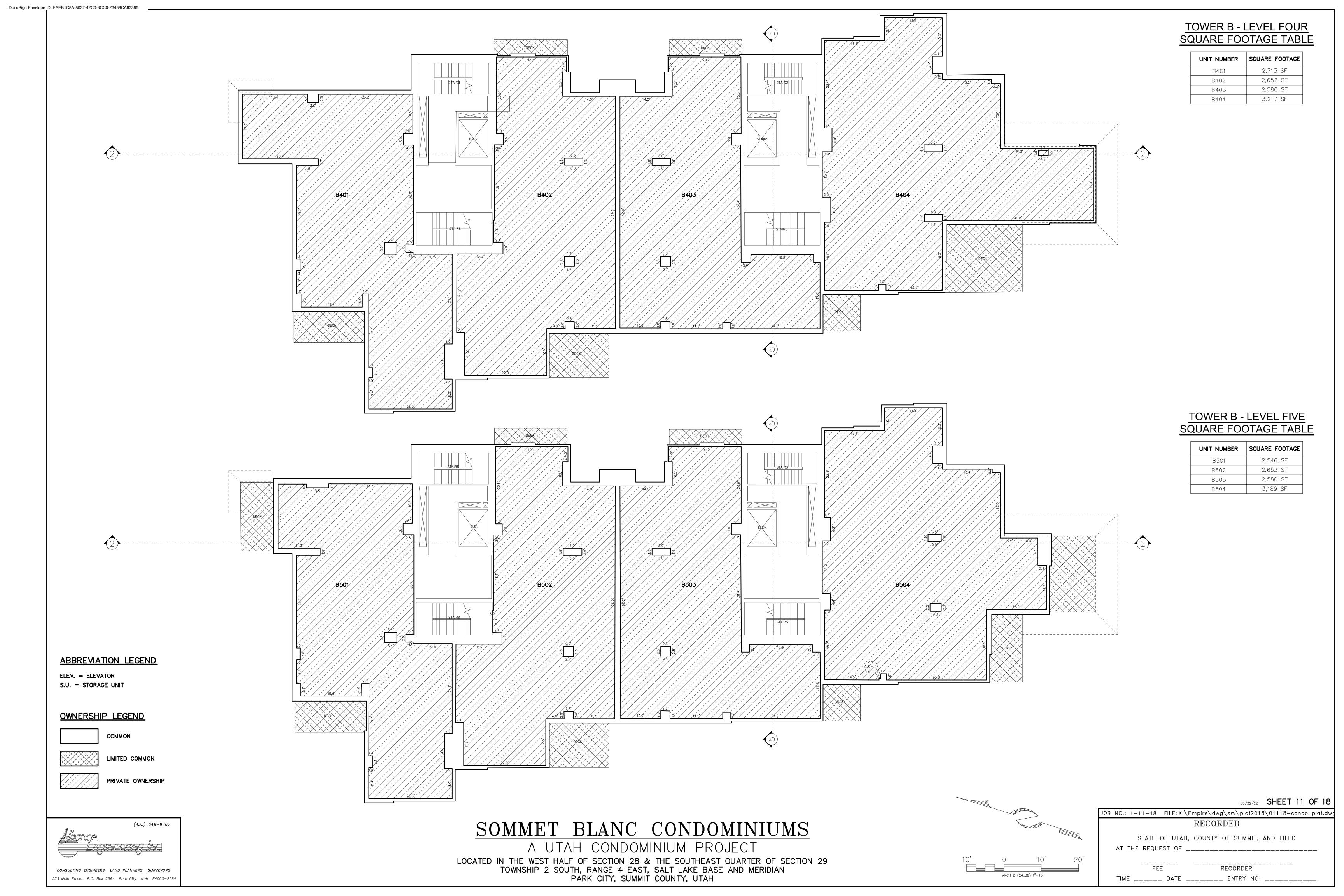
323 Main Street P.O. Box 2664 Park City, Utah 84060-2664

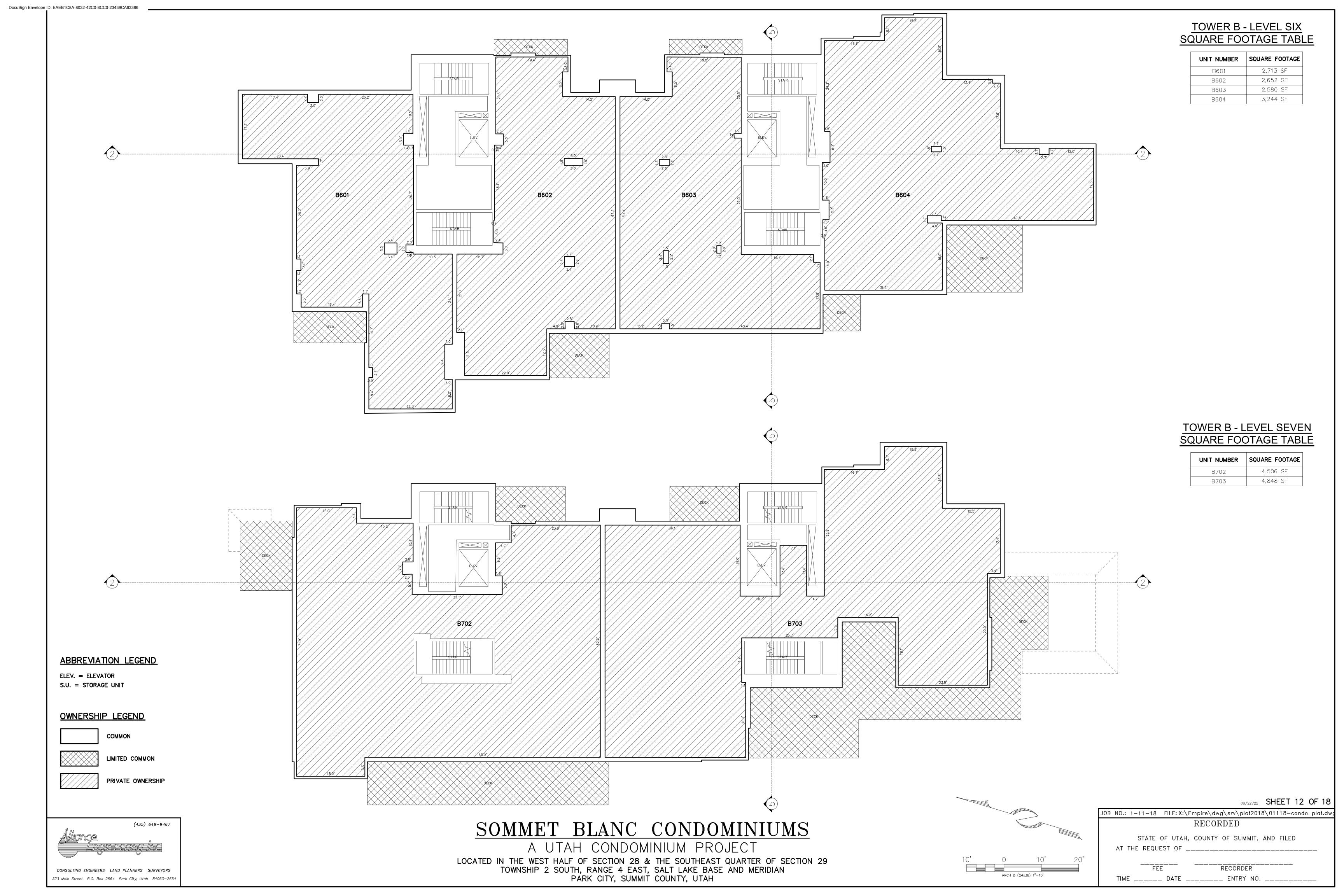
RECORDER TIME _____ DATE ____ ENTRY NO. _____







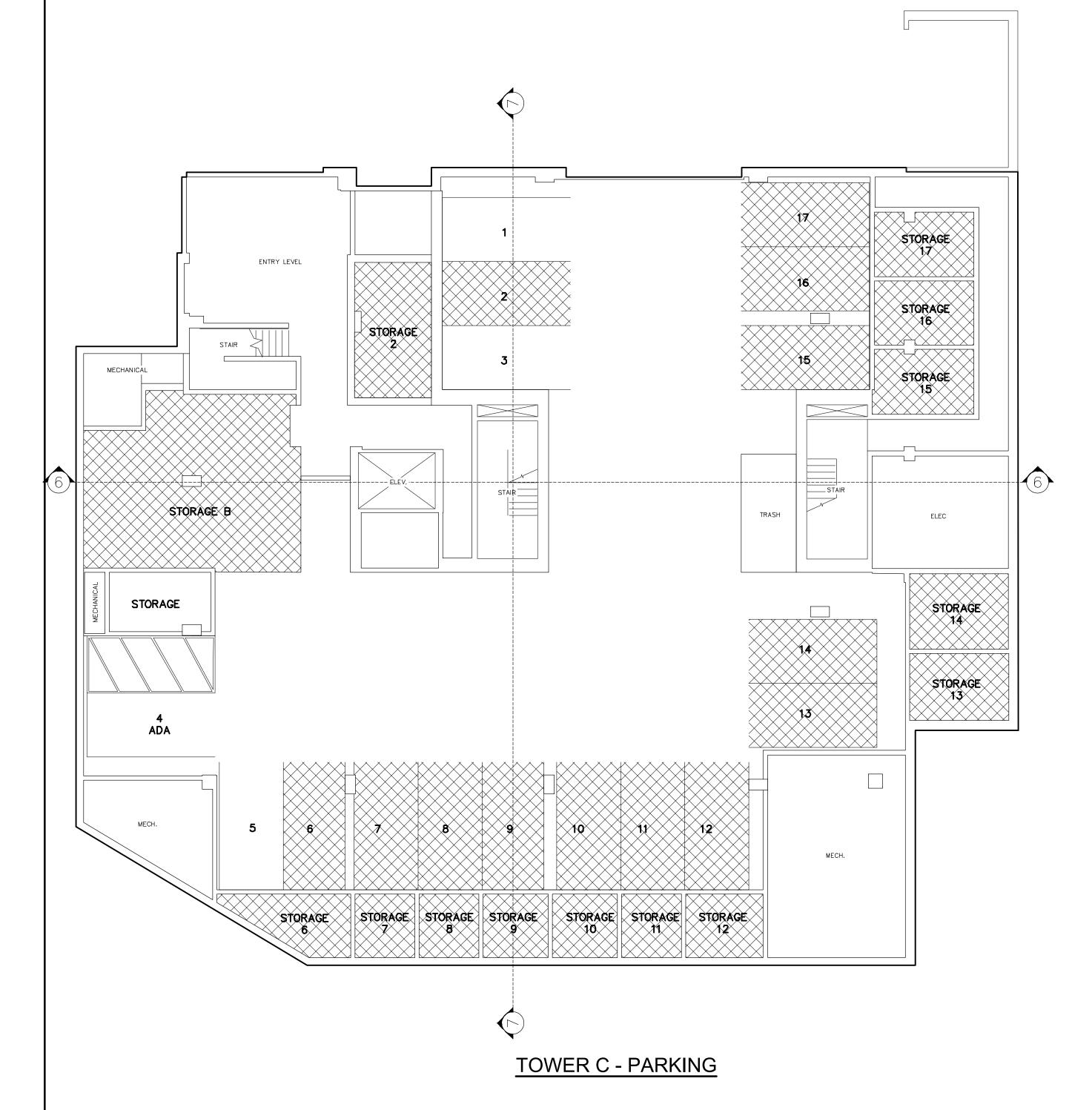


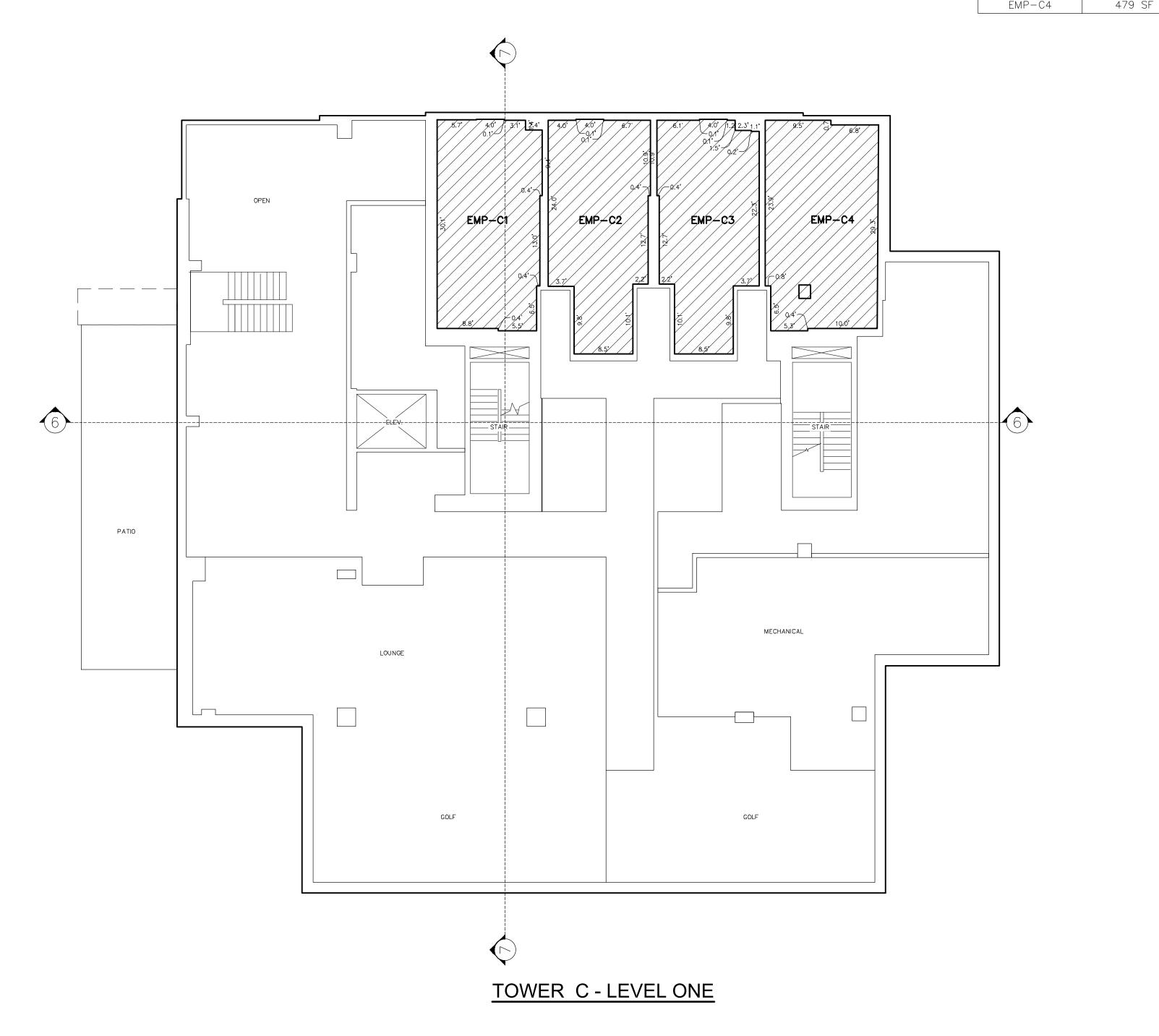


DocuSign Envelope ID: EAEB1C8A-8032-42C0-8CC0-23439CA63386

TOWER C - LEVEL ONE SQUARE FOOTAGE TABLE

UNIT NUMBER	SQUARE FOOTAGE
EMP-C1	444 SF
EMP-C2	431 SF
EMP-C3	425 SF
	470 CE





ABBREVIATION LEGEND

ELEV. = ELEVATOR S.U. = STORAGE UNIT

OWNERSHIP LEGEND




3 3

LIMITED COMMON

7

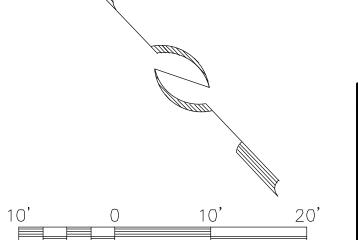
PRIVATE OWNERSHIP



SOMMET BLANC CONDOMINIUMS

A UTAH CONDOMINIUM PROJECT

LOCATED IN THE WEST HALF OF SECTION 28 & THE SOUTHEAST QUARTER OF SECTION 29 TOWNSHIP 2 SOUTH, RANGE 4 EAST, SALT LAKE BASE AND MERIDIAN PARK CITY, SUMMIT COUNTY, UTAH



JOB NO.: 1-11-18 FILE: X:\Empire\dwg\srv\plat2018\01118-condo plat.dwg

RECORDED

STATE OF UTAH, COUNTY OF SUMMIT, AND FILED
AT THE REQUEST OF ________

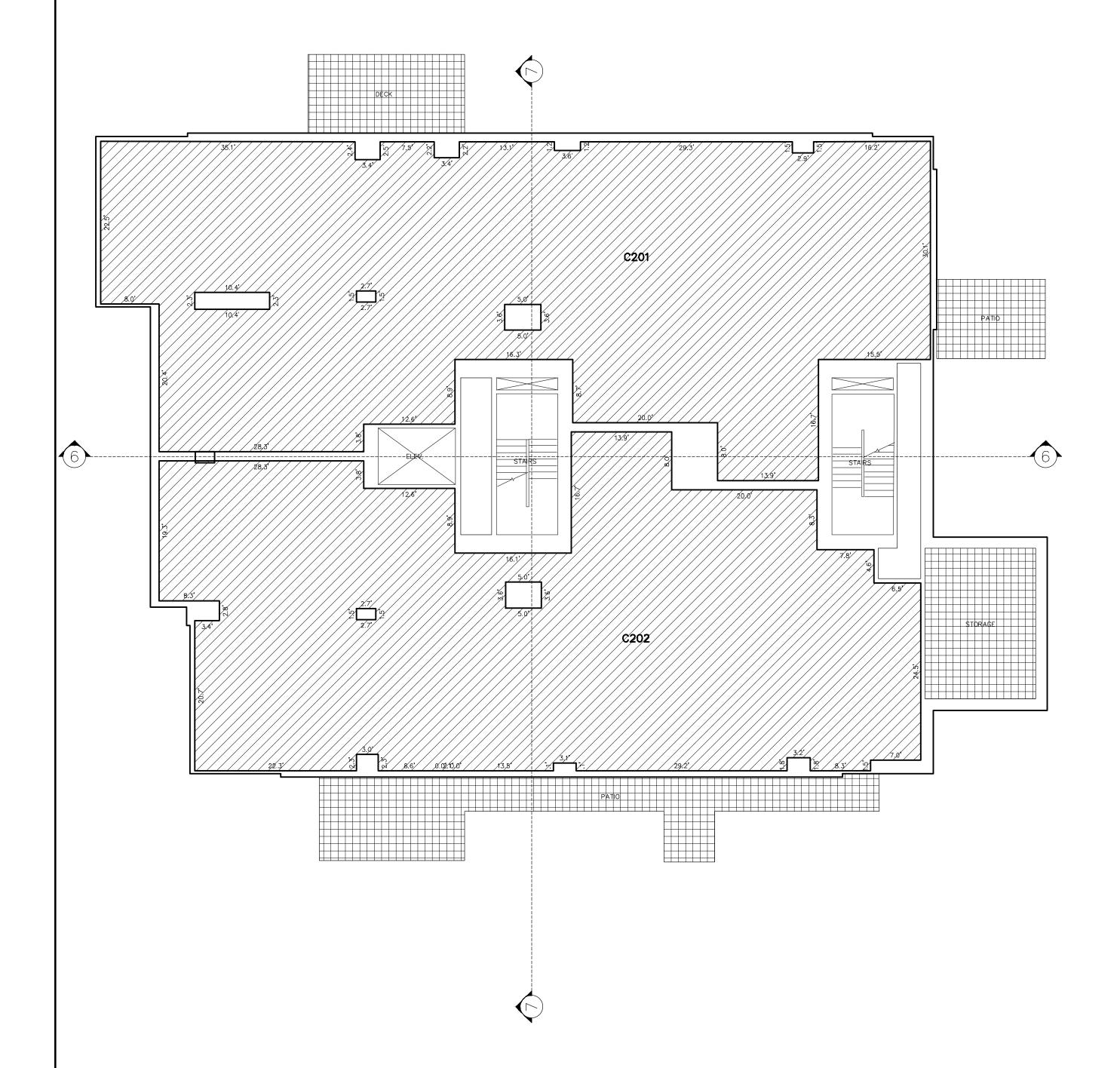
FEE RECORDER
TIME _____ DATE _____ ENTRY NO. _____

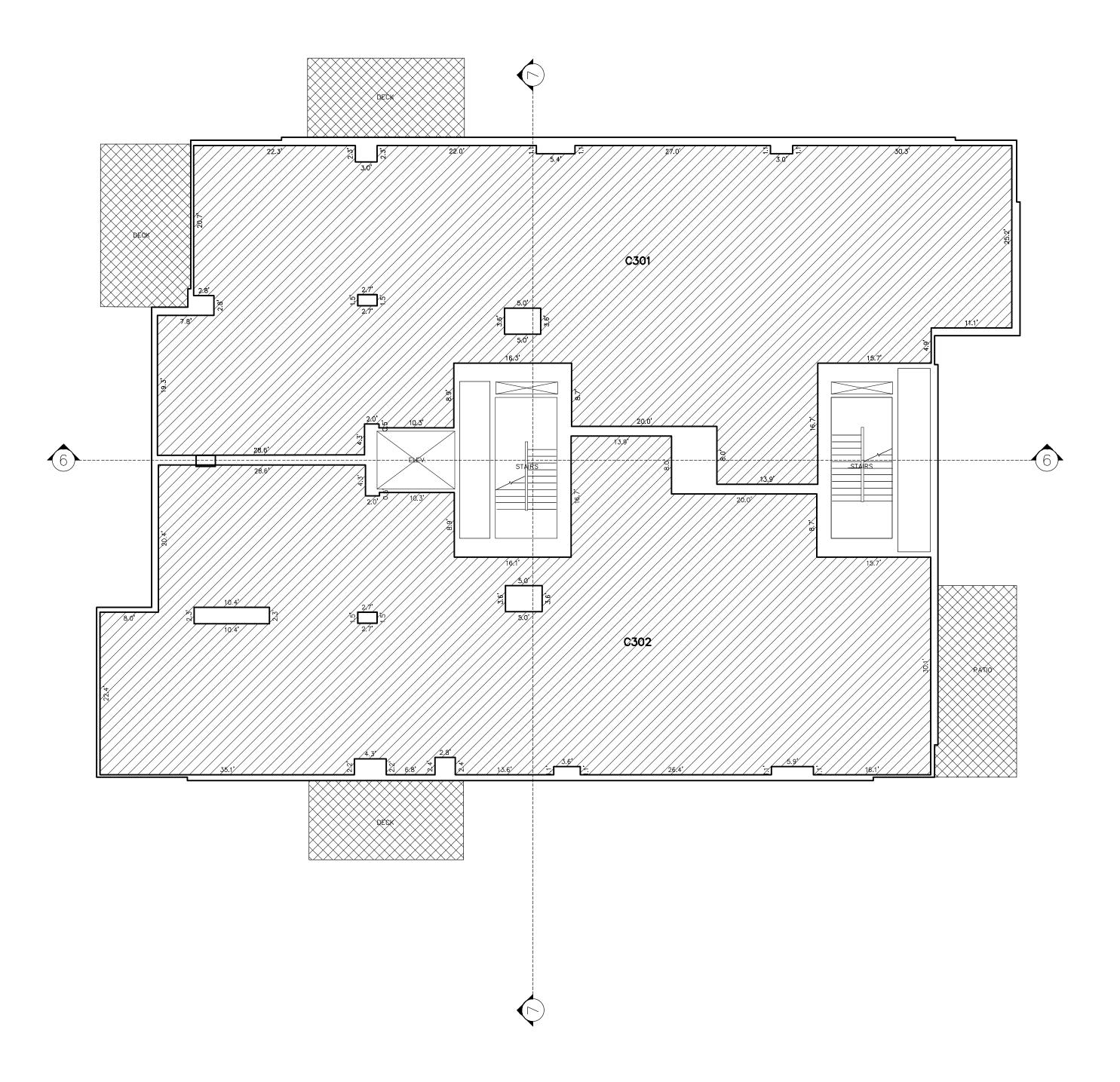
TOWER C - LEVEL TWO SQUARE FOOTAGE TABLE

UNIT NUMBER	SQUARE FOOTAG
C201	4,180 SF
C202	3,840 SF

TOWER C - LEVEL THREE SQUARE FOOTAGE TABLE

UNIT NUMBER	SQUARE FOOTAGE
C301	4,208 SF
C302	4,195 SF





ABBREVIATION LEGEND


ELEV. = ELEVATOR S.U. = STORAGE UNIT

OWNERSHIP LEGEND

COMMON

LIMITED COMMON

PRIVATE OWNERSHIP



SOMMET BLANC CONDOMINIUMS

A UTAH CONDOMINIUM PROJECT

LOCATED IN THE WEST HALF OF SECTION 28 & THE SOUTHEAST QUARTER OF SECTION 29 TOWNSHIP 2 SOUTH, RANGE 4 EAST, SALT LAKE BASE AND MERIDIAN PARK CITY, SUMMIT COUNTY, UTAH

08/22/22 SHEET 14 OF 18 JOB NO.: 1-11-18 FILE: X:\Empire\dwg\srv\plat2018\01118-condo plat.dwg RECORDED STATE OF UTAH, COUNTY OF SUMMIT, AND FILED

TIME _____ DATE _____ ENTRY NO. _____

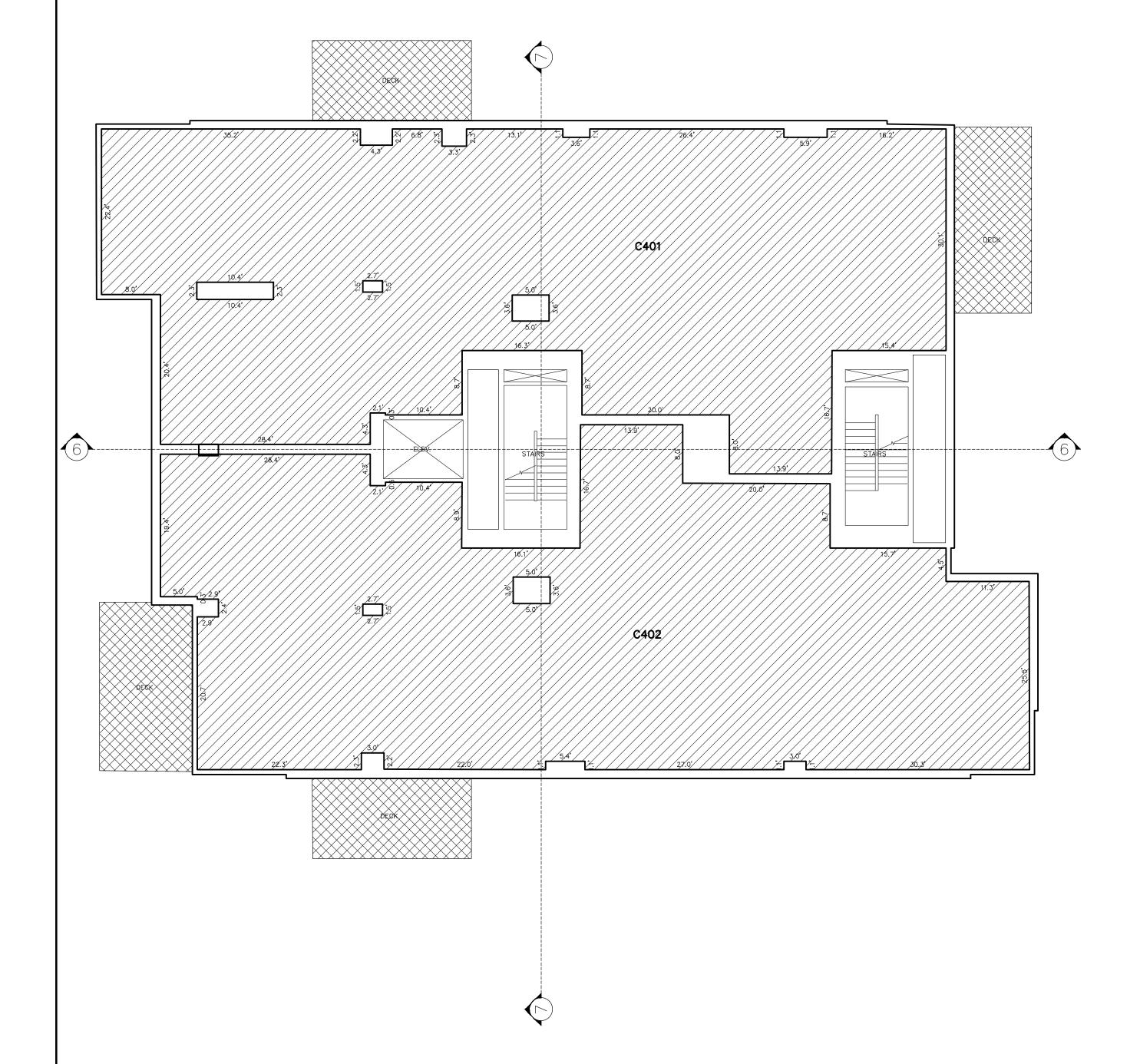
RECORDER

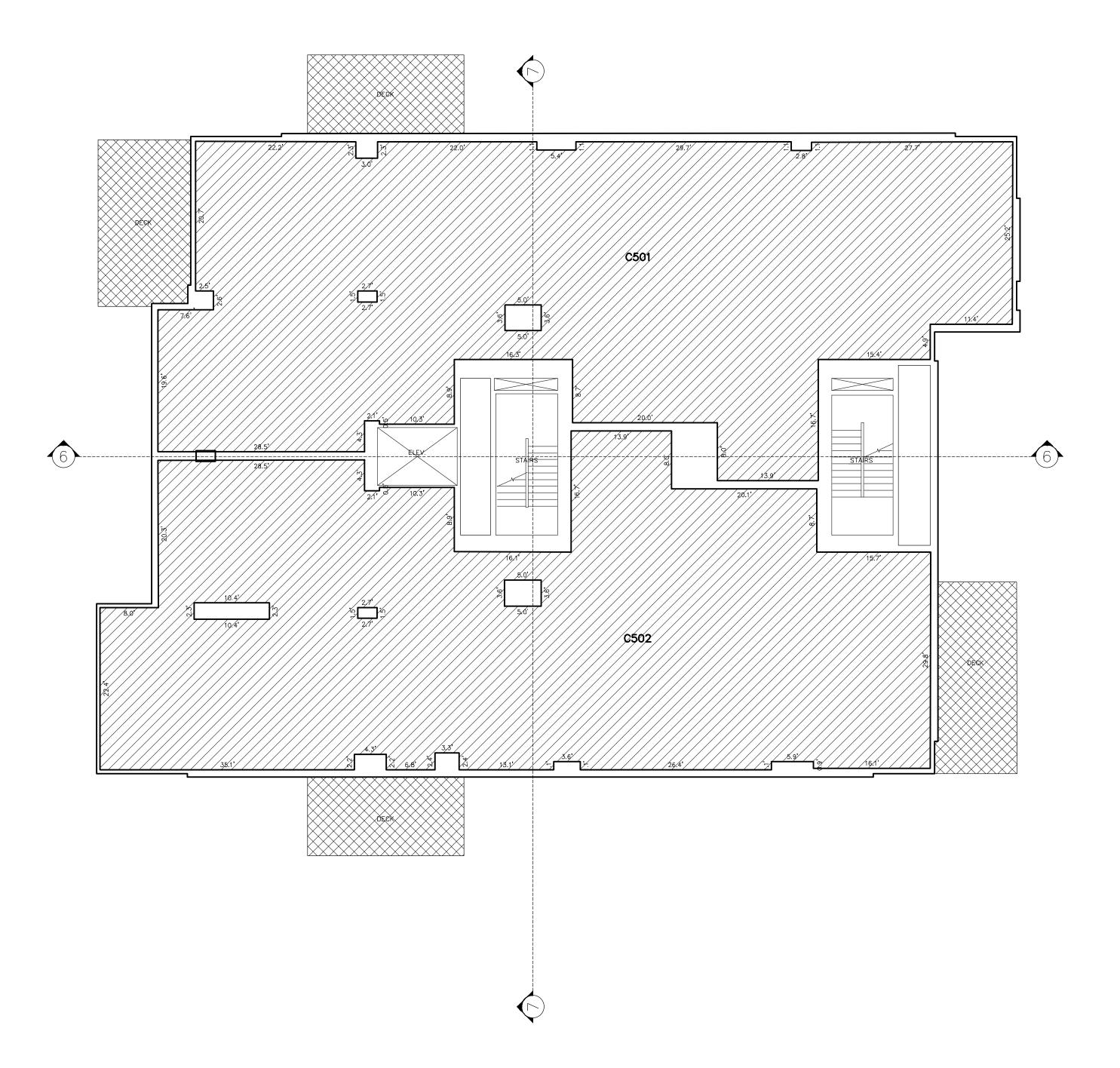
TOWER C - LEVEL FOUR SQUARE FOOTAGE TABLE

UNIT NUMBER	SQUARE FOOTAG
C401	4,190 SF
C402	4,208 SF

TOWER C - LEVEL FIVE SQUARE FOOTAGE TABLE

UNIT NUMBER	SQUARE FOOTAGE
C501	4,208 SF
C502	4,195 SF





ABBREVIATION LEGEND


ELEV. = ELEVATORS.U. = STORAGE UNIT

OWNERSHIP LEGEND

COMMON

LIMITED COMMON

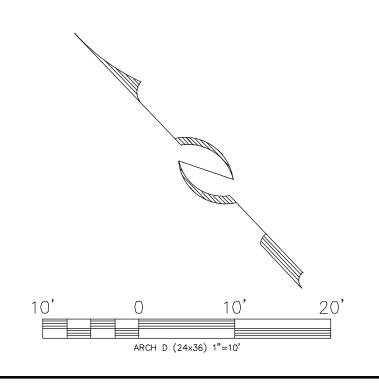
PRIVATE OWNERSHIP



SOMMET BLANC CONDOMINIUMS

A UTAH CONDOMINIUM PROJECT

LOCATED IN THE WEST HALF OF SECTION 28 & THE SOUTHEAST QUARTER OF SECTION 29 TOWNSHIP 2 SOUTH, RANGE 4 EAST, SALT LAKE BASE AND MERIDIAN PARK CITY, SUMMIT COUNTY, UTAH



08/22/22 SHEET 15 OF 18 JOB NO.: 1—11—18 FILE: X:\Empire\dwg\srv\plat2018\01118—condo plat.dwg RECORDED STATE OF UTAH, COUNTY OF SUMMIT, AND FILED

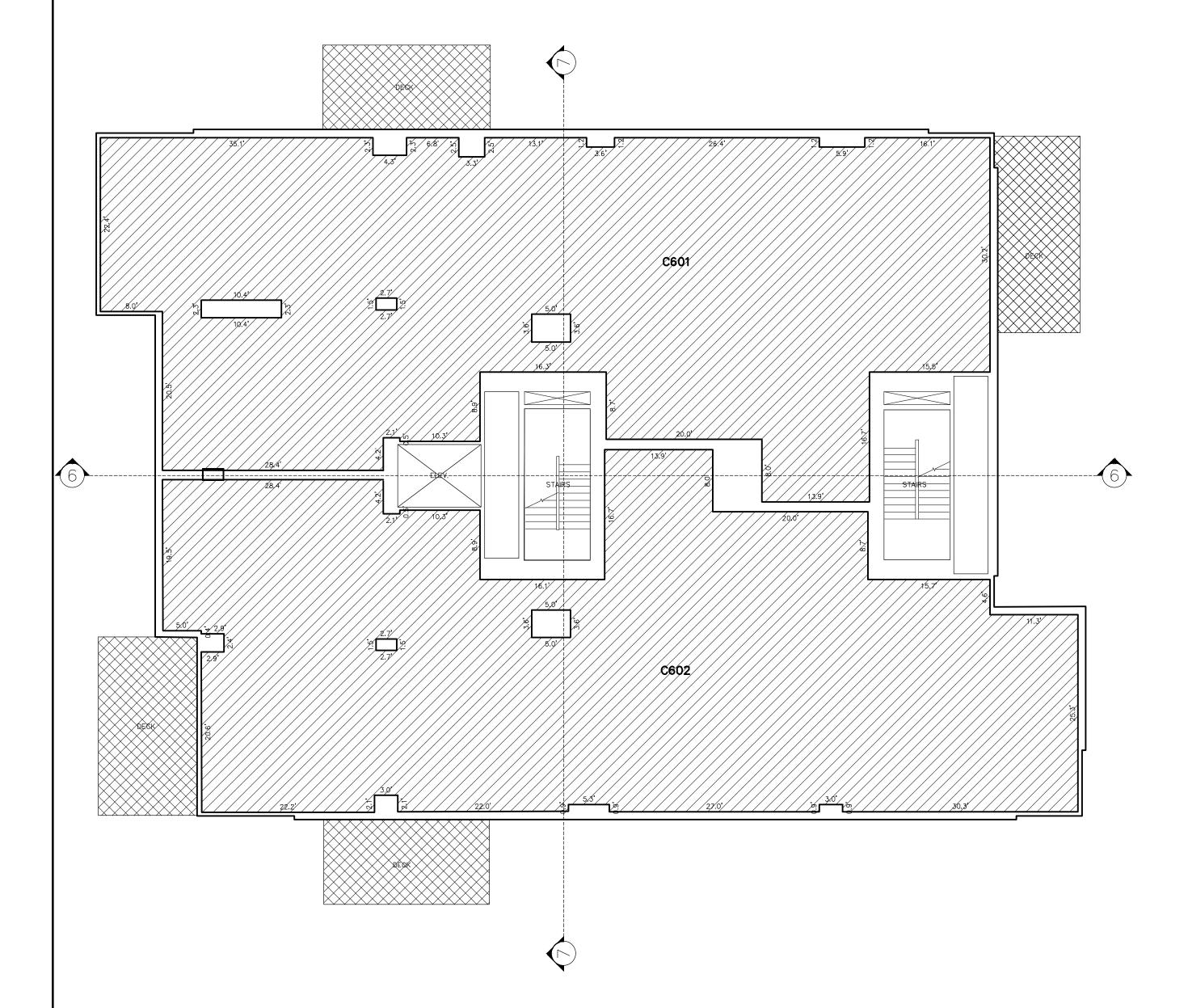
TIME _____ DATE ____ ENTRY NO. _____

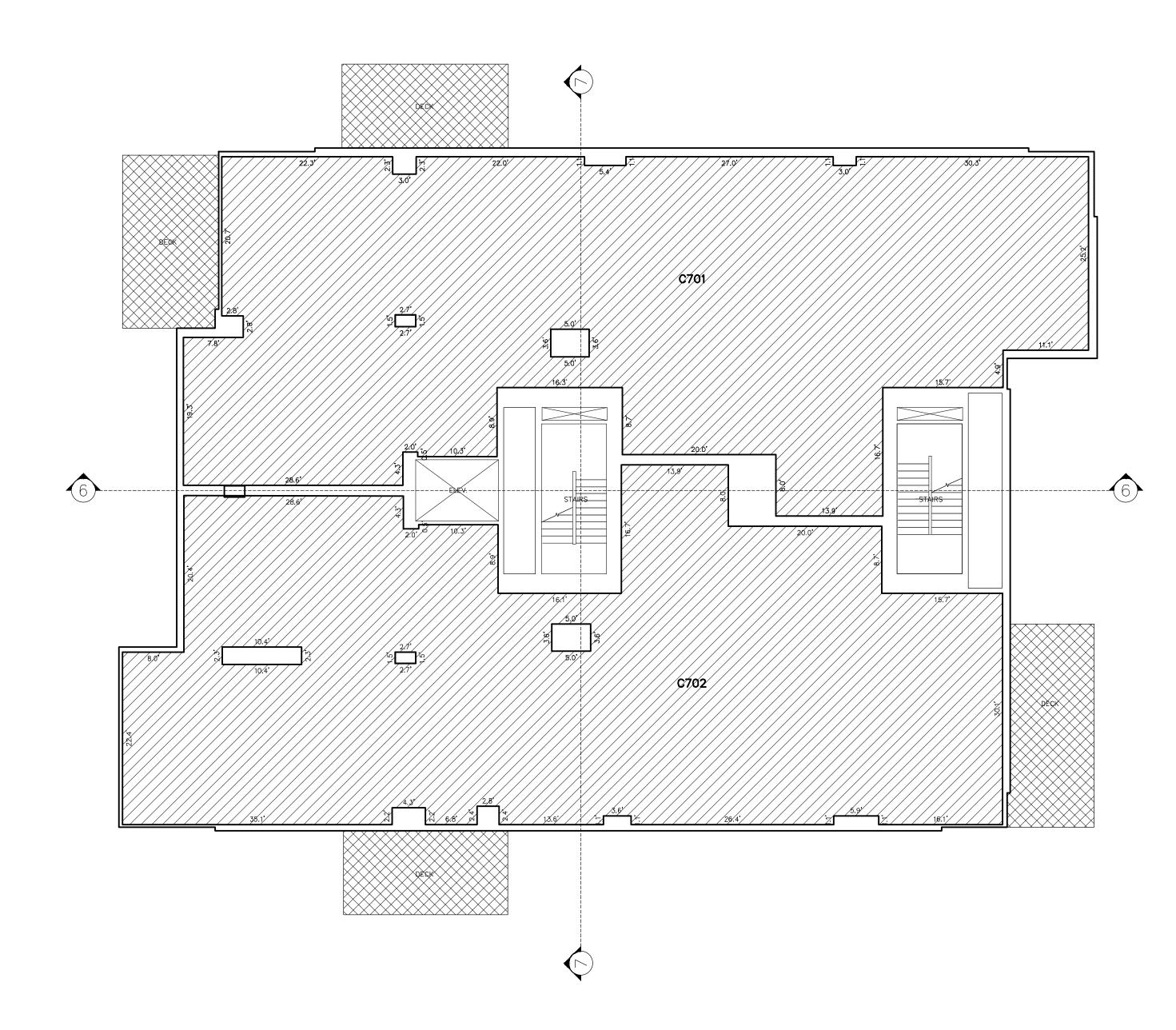
TOWER C - LEVEL SIX SQUARE FOOTAGE TABLE

UNIT NUMBER	SQUARE FOOTA
C601	4,190 SF
C602	4,208 SF



UNIT NUMBER	SQUARE FOOTAGE
C701	4,208 SF
C702	4,195 SF





ABBREVIATION LEGEND


ELEV. = ELEVATORS.U. = STORAGE UNIT

OWNERSHIP LEGEND

COMMON

LIMITED COMMON

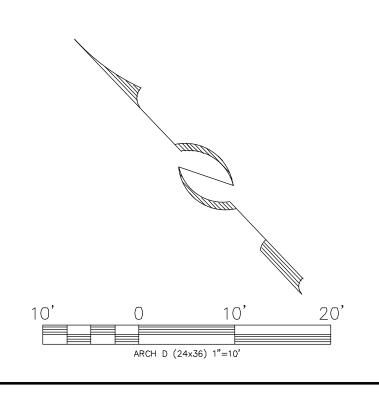
PRIVATE OWNERSHIP



SOMMET BLANC CONDOMINIUMS

A UTAH CONDOMINIUM PROJECT

LOCATED IN THE WEST HALF OF SECTION 28 & THE SOUTHEAST QUARTER OF SECTION 29 TOWNSHIP 2 SOUTH, RANGE 4 EAST, SALT LAKE BASE AND MERIDIAN PARK CITY, SUMMIT COUNTY, UTAH



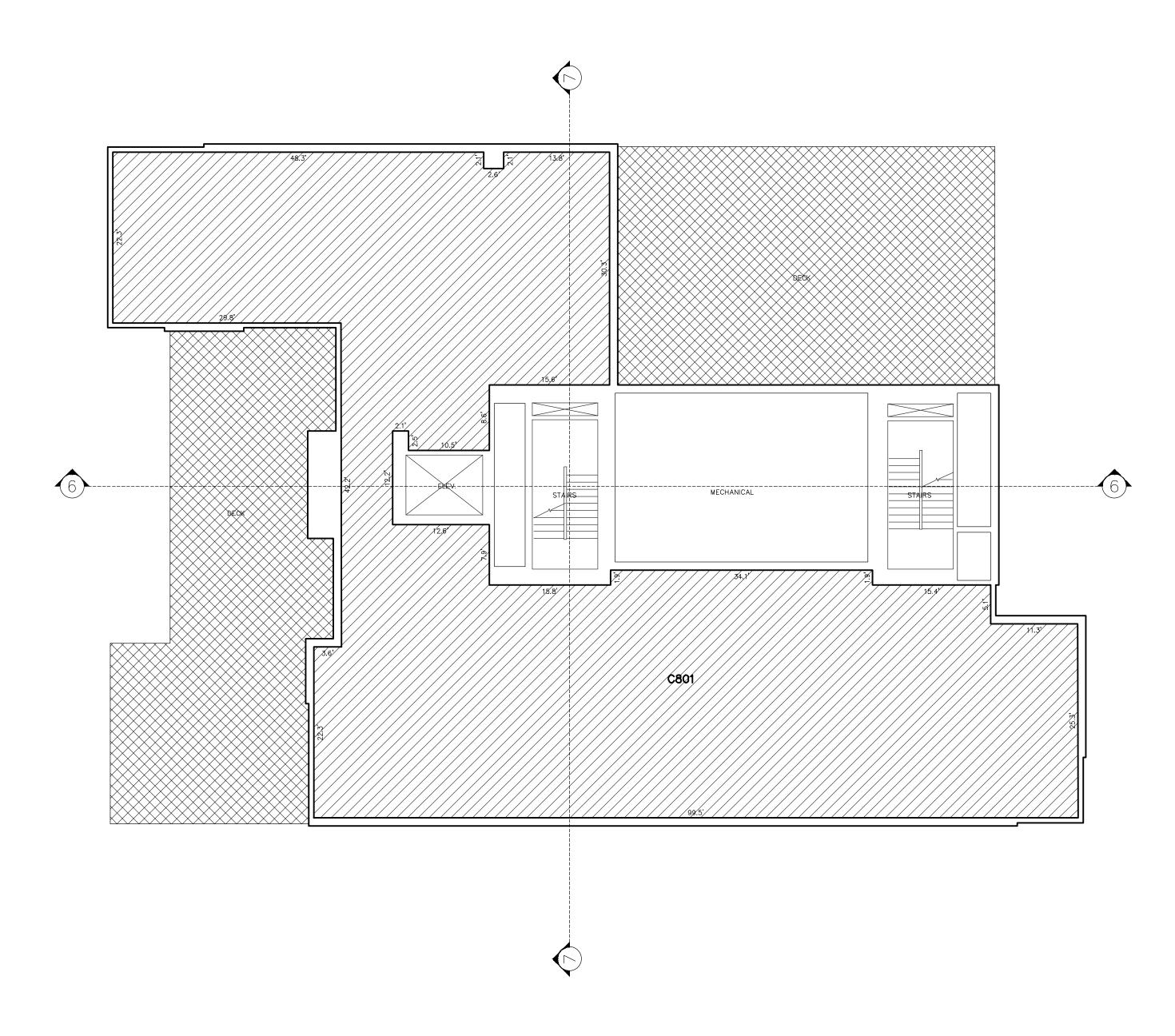
08/22/22 SHEET 16 OF 18 JOB NO.: 1—11—18 FILE: X:\Empire\dwg\srv\plat2018\01118—condo plat.dwg

RECORDED STATE OF UTAH, COUNTY OF SUMMIT, AND FILED

TIME _____ DATE ____ ENTRY NO. _____

TOWER C - LEVEL EIGHTH SQUARE FOOTAGE TABLE

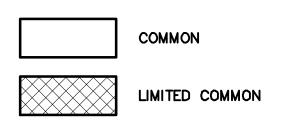
UNIT NUMBER	SQUARE FOOTAGE
C801	5,095 SF




ABBREVIATION LEGEND

ELEV. = ELEVATORS.U. = STORAGE UNIT

OWNERSHIP LEGEND



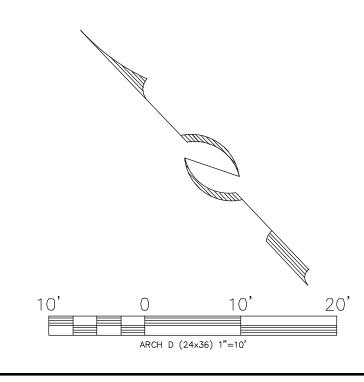




SOMMET BLANC CONDOMINIUMS

A UTAH CONDOMINIUM PROJECT

LOCATED IN THE WEST HALF OF SECTION 28 & THE SOUTHEAST QUARTER OF SECTION 29 TOWNSHIP 2 SOUTH, RANGE 4 EAST, SALT LAKE BASE AND MERIDIAN PARK CITY, SUMMIT COUNTY, UTAH



08/22/22 SHEET 17 OF 18

JOB NO.: 1—11—18 FILE: X:\Empire\dwg\srv\plat2018\01118—condo plat.dwg RECORDED

STATE OF UTAH, COUNTY OF SUMMIT, AND FILED

TIME _____ DATE ____ ENTRY NO. _____

