

HISTORIC SITES INVENTORY HISTORIC SITE FORM

PARK CITY MUNICIPAL CORPORATION

1 1 1 1 1 1 1 1 1 1 1
1 1 1 1 1 1 1 1
1
I I I
I I I
I I
i
I .
L

IDENTIFICATION

Property Name (if any): Nichola Tassainer House

Address: 228 Sandridge Avenue

Date of Construction: c. 1895 City, County: Park City, Summit County, Utah

Architect/Builder, if known: unknown Tax Number: PC-602

Current Owner: Carole Fontana

Legal Description (include acreage):

Legal Description (include acreage): BEG AT A PT WH IS \$ 10*44'02" E 671.83FT FR THE SURVEY MONUMENT AT MARSAC AVE & FOURTH STREET.SD PT ALSO BEING THE NECOR OF LOT 17,BLK 72 PARK CITY SURVEY AMENDED: & RUN TH \$ 19*43'00" E 2.27 FT;TH N 78*21'00" E 13.99 FT; TH \$ 14*23'59"E 55.81 FT; TH \$ 85*25'44" W 43.27 FT TO THE OUTSIDE EDGE OF AN EXISTING STRUCTURE; TH N 5*30'47" W 1.55 FT ALGOUTSIDE EDGE OF SD STRUCTURE; TH \$ 85*10'41" W 12.14 FT ALG OUTSIDE EDGE OF SD STRUCTURE; TH \$ 2*59'41"E 1.18 FT ALG OUTSIDE EDGE OF SD STRUCTURE; TH \$ 85*25'44" W 10.12 FT; TH \$ 4*13'34" E 2.69 FT TO THE OUTSIDE COR OF BEFOREMENTIONED STRUCTURE, ALSO BEING A FENCE COR; TH \$ 86*06'29" W 19.19 FT ALG SDFENCELINE; TH N 48*00'08" W 3.39 FT; TH N 32*25'07" W 7.03 FT; TH N 9*13'36" W14.84 FT; TH N 7*38'36" W 26.14 FT; TH N78*47'21" W 69.47 FT ALG THE N'LYPROPERTY LINE OF LOT 17 TO THE PT OF BEG CONT 0.10 ACRES FQC-585 M8-622 M9-188 M33-5 560-82 646-407 776-415 (REF:1141-466)

STATUS / USE

Original Use: single dwelling	Current Use: single dwelling	
Property Type:	National Register of Historic Places:	Evaluation:
Building	☐ Eligible	☐ Landmark Site
Structure	Ineligible	Significant Site
Site	☐ Listed, Date:	☐ Non Historic

DOCUMENTATION

Photographs:	Research Sources:			
Tax Photos	Sanborn Maps	City/ County H	istories	Newspapers
Prints:	tax Card	Personal Intervi	iews	Other:
Historic	Census Records	Park City Muse	eum	
DESCRIPTION				
Architectural Style: T/L cottage	e type			
No. Stories: 1				
Number of Associated Structu	res: Accessory	building(s).#	Structu	re(s). #
Condition: Good	Fair	Poor	Uninha	bitable/Ruin
Location: Original location	ation	te: ,original lo	cation:)
Materials: (Describe the visible	e materials)			
Exterior Walls: Drop siding				
Foundation: Concrete				
Roof: Cross-wing form sheather	ed in metal material			
Windows/Doors: Double-hung	sash type			
Additions: Major	Minor	None		
Alterations: Major	Minor	None		
Describe Additions/ Alterations	s (Dates):			
Essential Historic Form: Re	tains		Does Not Reta	in

NARRATIVE DESCRIPTION OF PROPERTY

(Briefly describe the property and its setting. Include a verbal description of the location; a general description of the property including the overall shape, number of stories, architectural style, materials, shape of roof; identify and describe any associated structures; identify any known exterior additions and/or alterations.)

228 Sandridge is a T/L cottage that was reconstructed around 1993. The T/L cottage, also known as a cross-wing, is one of the main three house types built during the historic Park City mining era. The house appears to have been raised up to closer to road grade; several of the windows differ from what is shown in the early tax photo and the siding does not show indications of a modified window frame, possibly signifying that the siding was replaced as well. The cross gable roof is

sheathed with composition shingles. The walls are clad with drop-novelty wood siding, likely not original for the reasons previously explained. The front windows are all one-over-one double hung sash type windows, with a pair in the front end gable and two set a few feet apart on the stem wing. There is a small garage in front of the house, which is clad with dropnovelty

wood siding with composition shingle roofing. The garage does not appear to have been modified in any way, but is also not noted on the 1968 tax card so its age remains undetermined. The cumulative changes, along with its partial reconstruction, have diminished the historic value of the house.

SIGNIFICANCE Historic Era:

☐ Settlement & Mining Boom Era (1868-1893)

Mature Mining Era (1894-1930)

☐ Mining Decline & Emergence of Recreation Industry (1931-1962)

Narrative Statement of Significance:

(Briefly describe those characteristics by which this property may be considered historically significant.)

This house was built between 1889 and 1900, judging from the Sanborn Insurance maps of those years. It was initially owned by the Park City Townsite Corporation, and was likely used to house workers at that time. The title history doesn't show the house being owned by an individual until 1928, but the 1920 census shows that the house was owned and occupied by Nichola Tassainer.

Nichola Tassainer lived in Park City with his wife Minnie and their two daughters. He worked as a miner but nothing else is known of him. The next owner of the house was Anton Vedic who purchased the property in 1927.

Anton Vedic lived in the house during the 1930 census with his wife Elizabeth and their two daughters, as well as Elizabeth's brother Milhaus Oberoter. Anton was born in Austria and emigrated to the U.S. in 1921, and worked as a miner in Park City. They continued to live there during the 1940 census, and retained the property until 1971. The house is currently owned by Carole Fontana.

REFERENCES

Boutwell, John Mason and Lester Hood Woolsey. *Geology and Ore Deposits of the Park City District, Utah*. White Paper, Department of the Interior, United States Geological Survey. Washington: Government Printing Office, 1912.

Carter, Thomas and Peter Goss. *Utah's Historic Architecture*, 1847-1940. Salt Lake City: Center for Architectural Studies, Graduate School of Architecture, University of Utah and Utah State Historical Society, 1988.

Hampshire, David, Martha Sonntag Bradley and Allen Roberts. *A History of Summit County*. Coalville, UT: Summit County Commission, 1998.

National Register of Historic Places. Park City Main Street Historic District. Park City, Utah, National Register #79002511. Peterson, Marie Ross and Mary M. Pearson. *Echoes of Yesterday: Summit County Centennial History*. Salt Lake City: Daughters of Utah Pioneers, 1947.

Pieros, Rick. Park City: Past & Present. Park City: self-published, 2011.

Randall, Deborah Lyn. Park City, Utah: An Architectural History of Mining Town Housing, 1869 to 1907. Master of Arts thesis, University of Utah, 1985.

Ringholz, Raye Carleson. Diggings and Doings in Park City: Revised and Enlarged. Salt Lake City: Western Epics, 1972.

Ringholz, Raye Carleson and Bea Kummer. *Walking Through Historic Park City*. Self-published, 1984. Thompson, George A., and Fraser Buck. *Treasure Mountain Home: Park City Revisited*. Salt Lake City: Dream Garden Press, 1993.

PHOTOS

(Provide several clear historical and current photos of the property as well as locational maps indicating the location of the property in relation to streets or other widely recognized features.)

228 Sandridge Avenue, Park City, Summit County, Utah Intensive Level Survey—Biographical and Historical Research Materials



c. 1925



Tax photo c. 1940




Planning Department/ Park City Corporation



Planning Department/ Park City Corporation



Planning Department/ Park City Corporation



Planning Department/ Park City Corporation

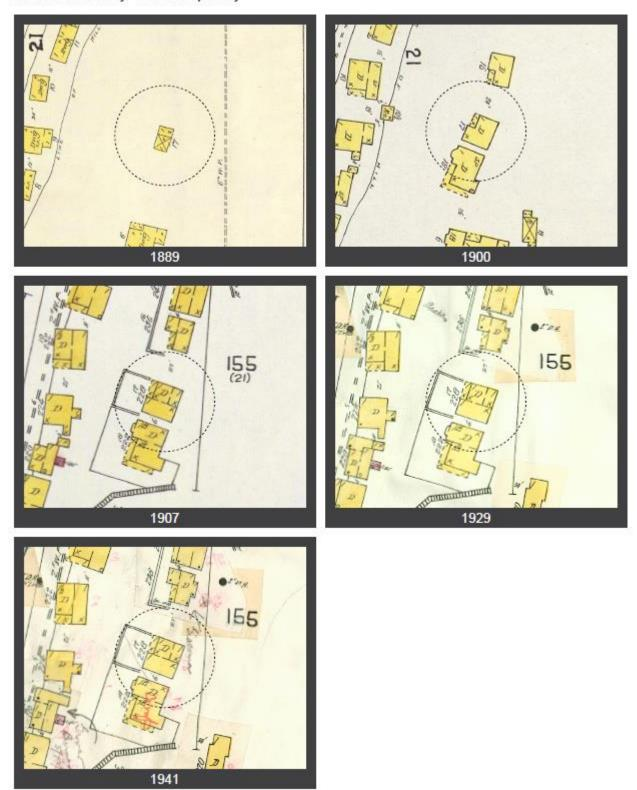


228 Sandridge Avenue. Southeast oblique. November 2013.

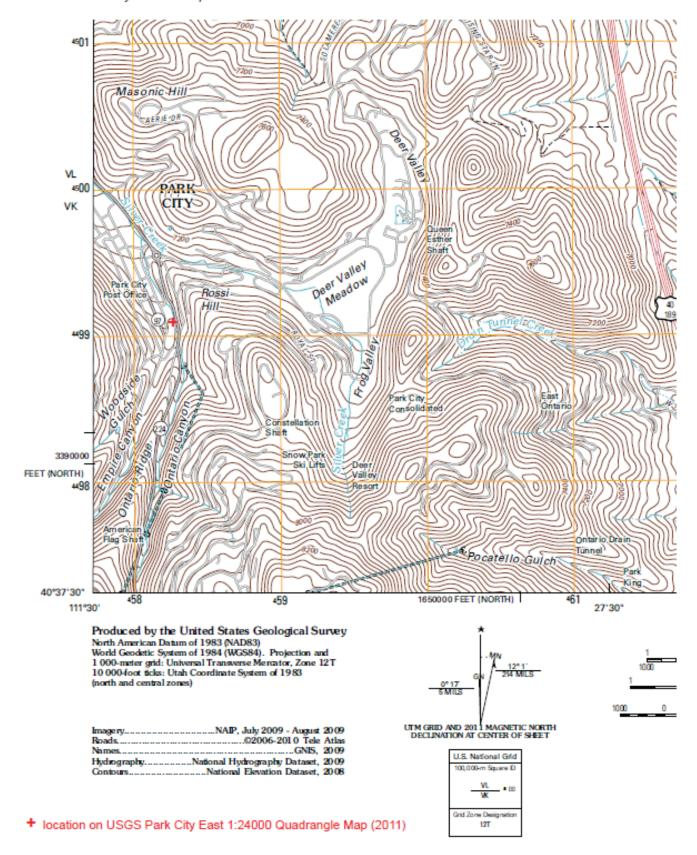


228 Sandridge Avenue. Northeast oblique. November 2013.

228 Sandridge Avenue, Park City, Summit County, Utah Intensive Level Survey—Sanborn Map history



228 Sandridge Avenue, Park City, Summit County, Utah Intensive Level Survey—USGS Map



E1/2 L17, L18 & L19 PC BK 72, Millsite Reservation (see historic site form for complete legal description)

TITLE SEARCH FORM

[Obtain information from title abstract books at County Recorder's Office]

Tax Number: PC-602

Park City, UT

Address: 228 Sandridge Avenue

Current Owner: Carole Fontana Address: (see historic site form for address) Address:

Legal Description (include acreage):

COMMENTS	[L1-36, fmr. Marsac Millsite Reservation]	[L1-10, 12-36]	[1-36]	[following 12/21/1927 tax sale]	[Estate of Anton Vidic]							
DOLLAR AMOUNT												
TYPE OF DOLLAR TRANSACTION AMOUNT	Decree	Tax Sale	Decree	Red. Cert.	W.D.	W.D.	Q.C.D.					
GRANTEE (BUYER)	H.M. McLaughlin	Summit County	W.I. Snyder, Trustee	Anton Vidic	Elizabeth & Donald LeRoy Vedic	Louis P. & Lena M. Fontana	Carole Fontana					
GRANTOR (SELLER)	W.M. Ferry et al vs.	County Treasurer	McCornick & Co, Plaintiff vs.	Summit County	Elizabeth Vidic	Elizabeth & Donald LeRoy Vedic	Louis & Lena Fontana					
TRANSACTION DATES	12/20/1909	12/18/1911	3/20/1916	4/2/1928	12/28/1966	8/26/1971	3/30/1990					

Researcher: John Ewanowski, CRSA Architecture

Date: 10/2/2014

228 Sandridge Avenue, Park City, Summit County, Utah
Intensive Level Survey—Biographical and Historical Research Materials

Anton Vidic

PARK CITY-

Anton Vidic, 58, 317 Jackson Street, (514 East,) Midvale, died of natural causes Thursday, 4:20 a.m. in a Salt Lake hospital.

He was born March 3, 1905, Mail Korl, Yugoslavia, to Joseph and Mary Melouchich Vidic. Married Elizabeth Oversier Sept. 20, 1925, Aspen, Colo. Member Catholic Church, Miner.

Survivors; widow; son, daughters, Donald, Midvale; Mrs. Edward (Betty L.) Kidder, Kearns; Mrs. Melvin R. (Helen) Olsen, Salem, Ore.; foster daughter, Antita Krizman, Midvale; eight grandchildren.

Requiem Mass was celebrated Monday at St. Theresa Catholic Church, Midvale,

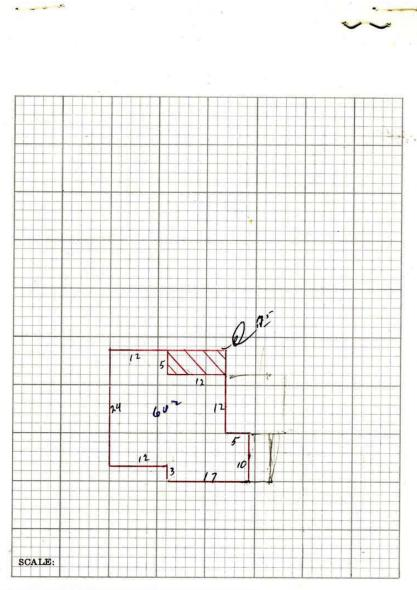
Burial, Park City Cemetery.

Anton Vidic was a well known miner and highly respected citizen of Park City during his residence in our city.

A quiet gentleman, he had a wide circle of friends who extend sympathy to his family in their sorrow.

Park Record 9/19/1963

ocation Buk 72 M 5		
BILDS ME		
ocation See 12 773	181	·
and of Bldg. Res St. No. 228	Sand R.	dee
lass Type 1 2 3 4. Cost \$		/10
tories Dimensions Sq. Ft. Factor _	Totals	Totals
	2052	s
x x		,
x x		
tt. Gar.—C.Px Flr Walls Cl		
Description of Buildings	Additions	Additions
oundation—Stone Conc Sills		
ext. Walls 518 (A)		
coof Type Gab Mtl. 5kg		
ormers—Small Med Large		
ays—Small Med Large		
orches—Front @		
ear	45	
orch @		
lanters @		
xt. Base. Entry@		
ellar Bsmt 1/4 1/3 1/2 2/3 3/4 Full Floor D. J	40	
smt. Gar.		
asement-Apt Rms Fin. Rms		
ttic Rooms Fin Unfin		
Class	-	
Basin Sink Toilet I	-	5)
Wtr. Sftr. Shr. St. O.T. Dishwasher Garbage Disp.	550	
eat—Stove H.A FA X HW Stkr Elec	296	
Oil Gas X Coal Pipeless Radiant	296	
ir Cond. — Full Zone		
inish—Fir Hd. WdPanel		
loor-Fir. Hd. Wd Other		
Cabinets Mantels		
file -WallsWainscot Floors		
torm Sash-Wood DS; Metal DS	Carried States	
wnings — Metal Fiberglass		
	1	
otal Additions	931	
Year Built/90/ Avg. 1/907 Replacement Cost	2983	
1964 fur Age 2. Obsolescence		
nf. by {Owner-Tenant Neighbor - Record - Est. Adj. Bld. Value Conv. Factor	x.47	
Replacement Cost-1940 Base		e.
Depreciation Column 2 3 4 5 6		
1940 Base Cost, Less Depreciation		
otal Value from reverse side Lavage	90	
Total Building Value	\$	1000
	DEC 23	CALLED BY



RESIDENTIAL OUT BUILDINGS	Age	Size	Area	Fac- tor	Cost	Conv. Fac.	Adj. Cost	Depr. Value
		x				.47		
400		x				.47		
*		x				.47		
		x				.47		
		x				.47		
		x		100		.47		
	25	% Depr.	9	0				
1940 Base Cost		19	To	tal				
REMARKS Average Year	of Co	nstruct	ton Ma	mput	-17		7 /	
Year 1964 \$ 296	of Co	% X	ion Co	mput	ation ar =	5	7.6	0
REMARKS Average Year	of Co	% X	ion Co	mput	ation ar =		7.6	0