

HISTORIC SITES INVENTORY HISTORIC SITE FORM

PARK CITY MUNICIPAL CORPORATION



IDENTIFICATION

Property Name (if any): A.S. Louder House

Address: 152 Sandridge Avenue

Date of Construction: c. 1896 City, County: Park City, Summit County, Utah

Architect/Builder, if known: unknown Tax Number: PC-591

Current Owner: Joseph R. and Linda J. Armstrong

Legal Description (include acreage): PART OF LOT 24 BLK 72 PARK CITY SURVEY ON ONTARIO RIDGE; A 4 ROOM HOUSE KNOWN AS #152 SANDRIDGE TOGETHER WITH THE LAND USUALLY HAD & ENJOYED WITH SD BLDGS FURTHER DESC AS: BEG AT A PT S 73*06'21" E 16.15 FT FROM THE SW COR OF LOT 24 BLK 72 MILLSITE RESERVATION PARK CITY UTAH & RUN TH N 87*18'30" E 38.72 FT; TH S 05*44'05" E 77.55 FT; TH S 83*20' W 27FT; TH N 18*34'06" W 49.81 FT; TH N 07* W 31.50 FT M/L TO THE PT OF BEG CONT 0.06 AC; BEG AT A PT LOCATED S 73*06'21" E 16.15 FT & N 87*18'30" E 38.72 FT FROM THE SW COR OF LOT 24 BLK 72 MILLSITE RESERVATION PARK CITY UTAH & RUN TH N 87*18'30" E 25.80 FT; TH S 06*40' E 75.75 FT; TH S 83*20' W 27 FT; TH N 05*44'05"W 77.55 FT M/L TO BEG CONT 0.05 AC; ALSO BEG AT A PT LOCATED S 73*06'21" E 16.15 FT & S 07* E 31.50 FT FROM THE SW COR OF LOT 24 BLK 72 MILLSITE RESERVATION PARK CITY UTAH & RUN TH S 75*10' W 35.66 FT; TH S 17*16' E 44.43 FT; TH N 83*20'E 37.41 FT; TH N 18*34'06" W 49.81 FT M/L TO THE PT OF BEG CONT 0.03 AC BAL 0.14 AC MWD-181 QWD-29 GAMI-105 TMI-518 M95-492 405-470-472-477 1172-8111705-725 1783-1916

Structure	Ineligible	Significant Site
Site	☐ Listed, Date:	☐ Non Historic
DOCUMENTATION		
Photographs:	Research Sources:	
Tax Photos	Sanborn Maps	☐ City/ County Histories ☐ Newspapers
Prints:	tax Card	Personal Interviews Other:
Historic	Census Records	Park City Museum
DESCRIPTION		
Architectural Style: T/L cottag	e / vernacular style	
No. Stories: 1		
Number of Associated Structu	ures: Accessory	building(s). #1
Condition: Good	Fair	☐ Poor ☐ Uninhabitable/Ruin
Location: Original loc	ation Moved (Da	te: ,original location:)
Materials: (Describe the visible	e materials)	
Exterior Walls: Wood drop sid	ling	
Foundation: 1958 and 1968 ta	ax cards indicate no fo	undation, but house has been rehabilitated and is
assumed to be concrete - nor	verified	
Roof: Cross-wing form sheath	ed in metal material	
Windows/Doors: Casementa	alone, grouped and ribb	pons
Additions: Major	Minor	None
Alterations: Major	Minor	None
Describe Additions/ Alteration	s (Dates):	
Essential Historic Form:	etains	☐ Does Not Retain

NARRATIVE DESCRIPTION OF PROPERTY

(Briefly describe the property and its setting. Include a verbal description of the location; a general description of the property including the overall shape, number of stories, architectural style, materials, shape of roof; identify and describe any associated structures; identify any known exterior additions and/or alterations.)

152 Sandridge is a T/L cottage that has undergone some modifications. The T/L cottage, also known as a cross-wing, is one of the main three house types built during the historic Park City mining era. A small shed extension was made to the rear of the house, as shown in the c. 1940 tax photo. Another shed extension was added next to the previous sometime before the 1995 photo was taken and then the cross-wing gable was extended sometime before the 2006 photograph. The roof is sheathed with standing seam metal, which replaced the corrugated metal roof, which in turn replaced the shingle material shown in the early photo. The walls are clad with drop-novelty wood siding. There are a variety of windows on the house. The most recent shed extension appears to be a sun room and has multiple casement windows. A small pair of casement windows is seen next to the door. Windows on the other façades include multi-pane fixed windows and a two-over-two double hung sash window. The foundation is not visible and its material is unknown. The cumulative formal and material changes have diminished its historic value.

There is a garage outbuilding on the property which is also historic and has not undergone many modifications. The gable roof is sheathed with corrugated metal and the walls are clad with board-and-batten siding and drop-novelty wood siding, with some corrugated metal where the walls meet the ground. There is also drop-novelty siding in the gable end. A shed extension with a garage door comes off the gable front. The garage appears to be in original condition, and maintains historic value.

Historic Era: Settlement & Mining Boom Era (1868-1893) Mature Mining Era (1894-1930)

Narrative Statement of Significance:

☐ Mining Decline & Emergence of Recreation Industry (1931-1962)

SIGNIFICANCE

(Briefly describe those characteristics by which this property may be considered historically significant.)

This house was built in between 1889 and 1900, judging from the Sanborn maps of those years, and was owned by the Park City Townsite Corporation for many years. It was bought by D.L.H.D Grover, one of Park City's most successful property owners, at some point in time, but when is not known. Joe Grover, his son, inherited the house in 1932, after his father's death. The earliest record of someone living in the house is from the 1920 census, where it is noted that it was occupied by Archie Henderson.

Archie Henderson rented the house with his wife Lucy and their three children. Archie worked as a foreman for a mine at that time. He moved away from Park City to Minnesota, and then to Montana, where he died of acute pneumonia in 1924. His family continued to live in Park City for a time.

The 1930 census shows that the home was owned and occupied by A.S. Louder, his wife Fannie, and their three daughters. The title history shows that he did not purchase the property from Joe Grover until 1932, but this may be due to a discrepancy in record keeping. A.S. Louder worked as an electrician, working primarily with motors. The house stayed in his family until his wife died, and was sold in 1986. It is currently under the ownership of Joseph and Linda Armstrong.

REFERENCES

Boutwell, John Mason and Lester Hood Woolsey. *Geology and Ore Deposits of the Park City District, Utah*. White Paper, Department of the Interior, United States Geological Survey. Washington: Government Printing Office, 1912.

Carter, Thomas and Peter Goss. *Utah's Historic Architecture, 1847-1940*. Salt Lake City: Center for Architectural Studies, Graduate School of Architecture, University of Utah and Utah State Historical Society, 1988.

Hampshire, David, Martha Sonntag Bradley and Allen Roberts. *A History of Summit County*. Coalville, UT: Summit County Commission, 1998.

National Register of Historic Places. Park City Main Street Historic District. Park City, Utah, National Register #79002511. Peterson, Marie Ross and Mary M. Pearson. *Echoes of Yesterday: Summit County Centennial History*. Salt Lake City: Daughters of Utah Pioneers, 1947.

Pieros, Rick. Park City: Past & Present. Park City: self-published, 2011.

Randall, Deborah Lyn. Park City, Utah: An Architectural History of Mining Town Housing, 1869 to 1907. Master of Arts thesis, University of Utah, 1985.

Ringholz, Raye Carleson. *Diggings and Doings in Park City: Revised and Enlarged*. Salt Lake City: Western Epics, 1972. Ringholz, Raye Carleson and Bea Kummer. *Walking Through Historic Park City*. Self-published, 1984.

Thompson, George A., and Fraser Buck. *Treasure Mountain Home: Park City Revisited*. Salt Lake City: Dream Garden Press, 1993.

PHOTOS

(Provide several clear historical and current photos of the property as well as locational maps indicating the location of the property in relation to streets or other widely recognized features.)

152 Sandridge Avenue, Park City, Summit County, Utah Intensive Level Survey—Biographical and Historical Research Materials



Tax photo c. 1940



Garage. 1995.



Planning Department/ Park City Corporation




Planning Department/ Park City Corporation



Planning Department/ Park City Corporation




Planning Department/ Park City Corporation




Planning Department/ Park City Corporation



Planning Department/ Park City Corporation




Planning Department/ Park City Corporation



Planning Department/ Park City Corporation



Planning Department/ Park City Corporation



Planning Department/ Park City Corporation



152 Sandridge Avenue. Southeast oblique. November 2013.

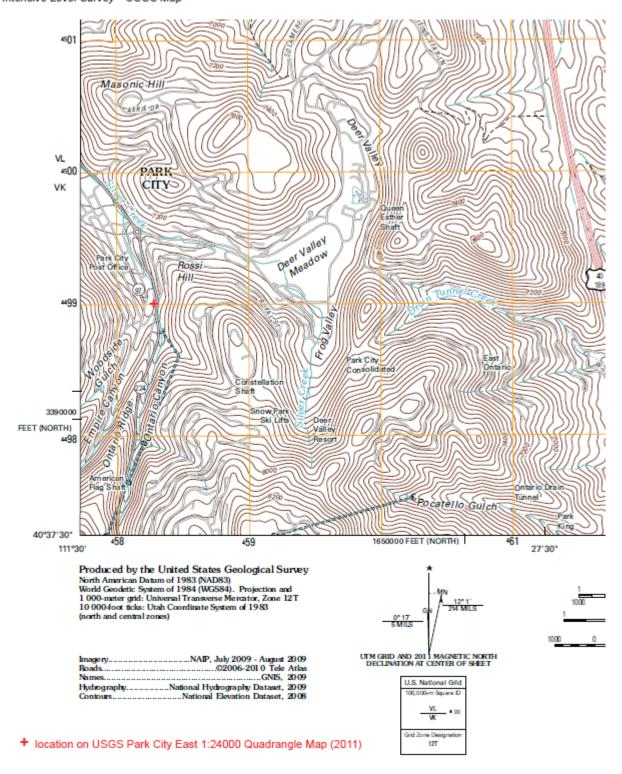


152 Sandridge Avenue. Northeast oblique. November 2013.

152 Sandridge Avenue, Park City, Summit County, Utah Intensive Level Survey—Sanborn Map history



152 Sandridge Avenue, Park City, Summit County, Utah Intensive Level Survey—USGS Map



TITLE SEARCH FORM

Obtain information from title abstract books at County Recorder's Office] Fax Number: PC-591

> Address: 152 Sandridge Avenue Park City, UT

Joseph R. and Linda J. Armstrong (see historic site form for address) Current Owner: Address:

Legal Description (include acreage):

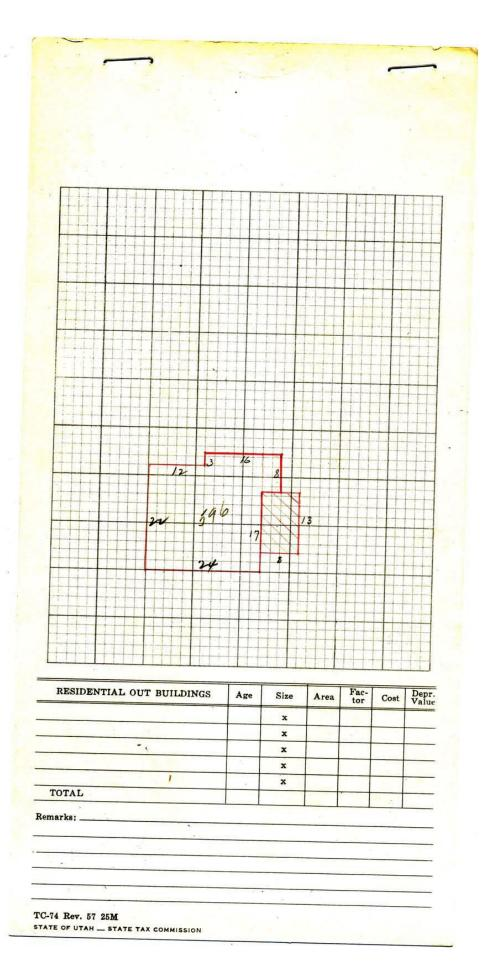
PC BK 72 pt.L25, pt.L26, pt.L27 (see historic site form for complete legal description).

[most of BK72, incl. L25-26] [Estate of D.L.H.D. Grover] COMMENTS [BK72 L1-10, 12-36] [BK72 L1-10, 12-36] [BK72 L1-36] DOLLAR AMOUNT TYPE OF TRANSACTION Cert. of Sale Agreement P.R. Deed Tax Sale Decree W.D. W.D. W.D. Μ.D. Rodd & Mary Eileen Keller Ronald G. & Linda A. Peeleman Saft Lake Exchange Accomm.176 Joseph R. & Linda J. Armstrong GRANTEE (BUYER) Park City Townsite Co. H.M. McLaughlin et al Joe Grover, Adm McCornick & Co. Summit County A.S. Louder Dong Team Chew (aka Joe Grover) Fannie N. Louder, deceased Ronald G. & Linda A. Peeleman Salt Lake Exchange Accomm. 176 GRANTOR (SELLER) Rodd & Mary Eileen Keller W.M. Ferry et al vs. P.F. Ryan (Sheriff) 3rd Jud. Dis. Court County Treasurer McCornick & Co. TRANSACTION DATES 2/20/1909 11/18/1916 12/18/1911 5/23/1916 2/26/1932 4/12/2006 11/5/1986 8/11/1998 6/3/2005 5/3/1932

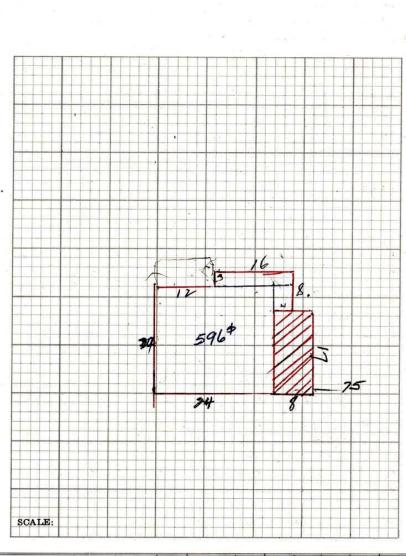
Researcher: John Ewanowski, CRSA Architecture

Date: 10/1/2014

Constitution of the consti	al No. PC 591	,	
Seri	al No. 7 () 9 1		
	2 3		
RI			
Location Jock 72	hot 24		
Kind of Bldg. RES		Sandi	214-0
Class	Type 1 2 3 4. Cost \$	339	
Stories Dimensions	Cu. Ft. q. Ft	. Factor	X%
/ x x	da	ractor	Totals
x x	976	0	\$ 1339
x x			
Gar.—Carport xFlr.	WallsCl		
Description of B			
Foundation—Stone Con-	c. None	Additions	
TO	on Siding!		34
Insulation—FloorsWalls _	Clas		
Roof Type Gab	Atl. Pat + Tin		
Dormers-Small Med			
Bays — Small Med	Lard		
Porches - Front	λ_a		
Rear			
Porch	4 40	41	
Metal Awnings M	tl. Rail	-12	
Basement Entr			
Planters			
Cellar-Bsmt. — 1/4 1/2 1/2 1/3 3/4 Full	Floor OLA	50	
Bsmt. AptRooms Fin	Unfin.		
Attic Rooms Fin.	Unin.		
/ Class/ Tub	/ Two		
Basin Sink	Tailet /	350	
Wtr. Sftr Shr.	S		-3
Dishwasher	Garbage Disp		
Heat—Stove H.A Steam _	1		
Oil Gas Coal Pipe	StkrBlr		
Air Cond	lessRadiant		
Finish- Fir Hd. Wd			
Floor— Fir Hd. Wd.			
Cabinets Mantels	Other		
Tile - WallsWainseot			
Storm Sash— Wood D S;	Floors	1	
;	Metal D S		
Total Additions		460	
Year Built Avg. 62	7	772	
1 VC (102 1949 - 53 Age	Current Value	\$	1781
Inc b. (Owner - Tenant -	Commission Adj. Bldg. Value	%	
(Neighbor - Record - Est.	VZ.		
Remodel Year Est. Cost	Depr. Col. 1 2 3 4 5 6 Current Value Minus De	30 % epr. \$	534
Garage - Class Depf. 2% 3%	Carport — Factor		
Cars Floor Walls	Roof Door	s	
Size- x Age	_ Cost x	%	
Other		0170	
	Total Building Va		
Appraised 5-15-	19. 8 By /30;	4 4 1	
	By	11	W 1 10 20 20 20 20 20 20 20 20 20 20 20 20 20



. 5		Serial I	59 Number	1	Card	OF Number
Owners	Name H.S.L	ouder				
Location	lotzysh	-72				
Kind of	Ko-	St. 3	No 1.52	Sand.	Rid	16
	2	Type 1 2 3 4	-			×9
Class			1	Totals		Totals
Stories	Dimensions	Sq. Ft.	Factor		-	Totals
/	x x	596		s2037	\$	
	x x					
	x x		1			
Att. Gar	.—C.Px	and a processor of the contract of the contrac	Cl			
		of Buildings		Additions	-	Additions
Foundat	ion-Stone Non	Conc	Sills			
Ext. Wa	11s Sidir	9 Mtl. 711	A		-	
Roof Ty	pe Gap	Mtl	7		\perp	
	Small Me	d Lar	ge			
	mall Med _					
	Front			5 102		
	J					
	se. Entry					
	smt. — ¼ ⅓ ½ ¾			vf 40		
/		74 Full	1001			
Bsmt. G	ar Rms.	IN- D		· A		
		Unfin	ms			
Attic Ro	ooms Fin.	_ Tub				
	Class/	Sink T	Coilet			
Plumbia		Shr. St			g	
		Garbage		550		
Heat—6	tove H.A FA	HW Stk	r Elec.		- 1- 1	
	Gas Coal					
	d. — Full					
	Fir. Hd. We					
	Fir. Hd. W					
	s Man					
	allsWain					
	Sash—Wood D					
	s — Metal					
Awning	o — metai	ribergias				
		-				
	••••			100		
	dditions	1001		27/		-
Year B	uilt. 1896 Avg.	1896 Replac	ement Cost	7127		
	Age	2. Obsole	scence			
Inf he	Owner - Tenant-		ld. Value			
Inf. by	(Neighbor - Record	Conv.	Factor	x.47		
	Replac	cement Cost-19	40 Base			
	Depre	ciation Column	72345	6		
	1940 E	Base Cost, Less I	Pepreciatio	n		
	alue from reverse sid					0.40
Total V					20 9	J HIDE
Total V	200	Total Bu	ilding Val	lue \$	EU "	
Total V	12/2	Total Bu	ilding Val	100 \$ Cy	Con	N 132



RESIDENTIAL OUT BUILDINGS	Age	Size	Area	Fac- tor	Cost	Conv. Fac.	Adj. Cost	Depr. Value
		x				.47	g	
		_ x				.47		
		х				.47		
		x				.47		
		x				.47		
		x				.47		
Size x V _/ Age'		Cost _% Depr					5	
REMARKS								
					-			
	1							
TC-74 REV. 61			Œ.	1 193			g .	9.0
STATE OF UTAH - STATE TAX COMM	IISSION							