

HISTORIC SITES INVENTORY HISTORIC SITE FORM

PARK CITY MUNICIPAL CORPORATION



IDENTIFICATION

Property Name (if any): House at 16 Sampson Avenue

Address: 16 Sampson Avenue

Date of Construction: c. 1905 City, County: Park City, Summit County, Utah

Architect/Builder, if known: unknown Tax Number: PC-721

Current Owner: Sampson Development LLC

Legal Description (include acreage): SUBD: PARK CITY BLOCK 78 (MILLSITE RES) BLOCK: 78 LOT: 14

THRU:- LOT: 16BUILDING: 0.00ALL OF LOTS 14,15 & 16 BLK 78 MILLSITE RESERVATION TO PARK

CITY; (LESS & EXCEPTING THE EXISTING RD KNOWN AS SAMPSON AVE LOCATED ACROSS LOTS

14,15 & 16 BLK 78 MILLSITE RESERVATION TO PARK CITY) (LESS 16 AMPSON SUBDIVISION) BAL 0.10

AC M/L (LESS 201 NORFOLK AVENUE SUBDIVISION 1ST AMENDED) BAL 0.02 AC L-45 B-78 GQC-288 IQC-

570 GQC-478 M47-367 M80-664 M81-447-448 1772-24-27 1788-1167

STATUS / USE Original Use: single dwelling Current Use: single dwelling Evaluation: Property Type: National Register of Historic Places: ☐ Eligible Building Landmark Site Structure Ineligible Significant Site Site Listed, Date: ☐ Non Historic **DOCUMENTATION** Photographs: Research Sources: Tax Photos City/ County Histories Newspapers Sanborn Maps Prints: tax Card Other: Personal Interviews

☐ Historic	■ Ce	ensus Records Pa	ark City Museur	n		
DESCRIPTIO	N					
Architectural	Style: Hall-Parlor (varia	nt)				
No. Stories: 1	I					
Number of As	ssociated Structures:	Accessory building	g(s). #	☐ Structure((s).#	
Condition:	Good	Fair	Poor	Uninhabita	able/Ruin	
Location:	Original location	☐ Moved (Date:	original loca,	tion:)	
Materials: (De	escribe the visible mate	rials)				
Exterior Walls	s: Wooden shingles					
Foundation: 1	1949 and 1958 tax card	ls indicate no foundatio	n, not verified			
Roof: Hipped	roof form sheathed in h	nighly reflective metal m	naterial			
Windows/Doo	ors: Casement					
Additions:	☐Major	Minor	None			
Alterations:	Major	Minor	None			
Describe Add	ditions/ Alterations (Date	es):				
Essential Hist	coric Form: Retains			oes Not Retain		
NARRATIVE	DESCRIPTION OF PRO	PERTY				

(Briefly describe the property and its setting. Include a verbal description of the location; a general description of the property including the overall shape, number of stories, architectural style, materials, shape of roof; identify and describe any associated structures; identify any known exterior additions and/or alterations.)

The house at 16 Sampson was reconstructed between 2013-2018. The most recent photograph shows construction work on the site.

SIGNIFICANCE

Historic Era:
Settlement & Mining Boom Era (1868-1893)
Mature Mining Era (1894-1930)
☐ Mining Decline & Emergence of Recreation Industry (1931-1962)

Narrative Statement of Significance:

(Briefly describe those characteristics by which this property may be considered historically significant.)

The history of this house is largely unknown, as there is a missing link in the title history that extends from 1914 to 1959. The house was initially owned by the Park City Townsite Corporation, and it is possible that they owned it until it came under the ownership of the county by 1959.

The only information that could be found on this house during the missing time period is from the 1930 census, where it shows that the house was rented by Earl Brown, his wife Margaret and their two daughters. Earl was a miner, but not much else is known of him or his family. The house was unoccupied during the 1940 census. It is currently owned by Sampson Development LLC.

REFERENCES

Boutwell, John Mason and Lester Hood Woolsey. *Geology and Ore Deposits of the Park City District, Utah*. White Paper, Department of the Interior, United States Geological Survey. Washington: Government Printing Office, 1912.

Carter, Thomas and Peter Goss. *Utah's Historic Architecture*, 1847-1940. Salt Lake City: Center for Architectural Studies, Graduate School of Architecture, University of Utah and Utah State Historical Society, 1988.

Hampshire, David, Martha Sonntag Bradley and Allen Roberts. *A History of Summit County*. Coalville, UT: Summit County Commission, 1998.

National Register of Historic Places. Park City Main Street Historic District. Park City, Utah, National Register #79002511. Peterson, Marie Ross and Mary M. Pearson. *Echoes of Yesterday: Summit County Centennial History*. Salt Lake City: Daughters of Utah Pioneers, 1947.

Pieros, Rick. Park City: Past & Present. Park City: self-published, 2011.

Randall, Deborah Lyn. *Park City, Utah: An Architectural History of Mining Town Housing, 1869 to 1907.* Master of Arts thesis, University of Utah, 1985.

Ringholz, Raye Carleson. *Diggings and Doings in Park City: Revised and Enlarged*. Salt Lake City: Western Epics, 1972.

Ringholz, Raye Carleson and Bea Kummer. Walking Through Historic Park City. Self-published, 1984.

Thompson, George A., and Fraser Buck. *Treasure Mountain Home: Park City Revisited*. Salt Lake City: Dream Garden Press, 1993.

(Provide several clear historical and current photos of the property as well as locational maps indicating the location of the property in relation to streets or other widely recognized features.)


16 Sampson Avenue, Park City, Summit County, Utah Intensive Level Survey—Biographical and Historical Research Materials



lax photo c. 1940




Planning Department/ Park City Corporation



Planning Department/ Park City Corporation



Planning Department/ Park City Corporation




Planning Department/ Park City Corporation


Planning Department/ Park City Corporation



Planning Department/ Park City Corporation

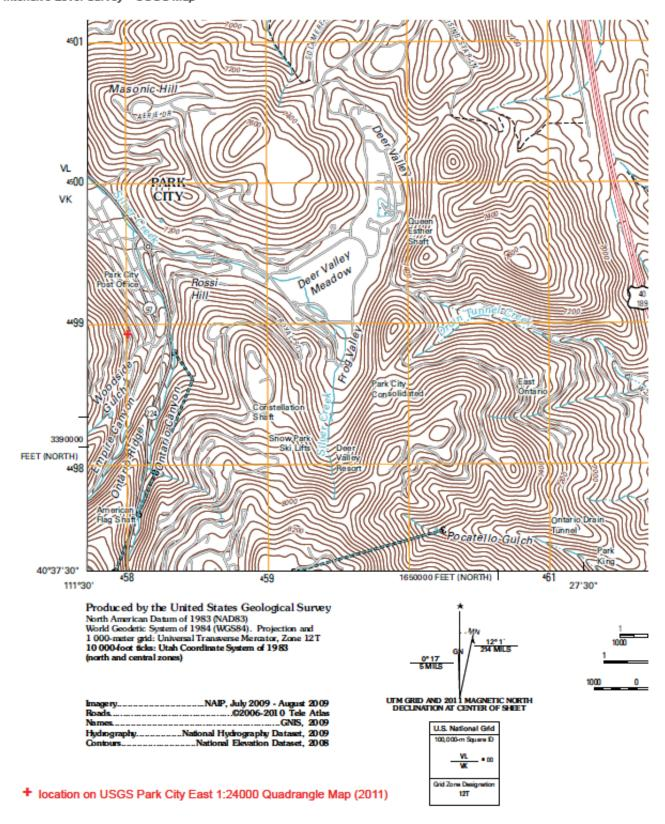
16 Sampson Avenue, Park City, Summit County, Utah Intensive Level Survey—Sanborn Map history





Planning Department/ Park City Corporation

16 Sampson Avenue, Park City, Summit County, Utah Intensive Level Survey—USGS Map



TITLE SEARCH FORM

[Obtain information from title abstract books at County Recorder's Office]

Tax Number: PC-721

Address: 16 Sampson Avenue

(see historic site form for address) City: Park City, UT Current Owner: Sampson Development LLC Address:

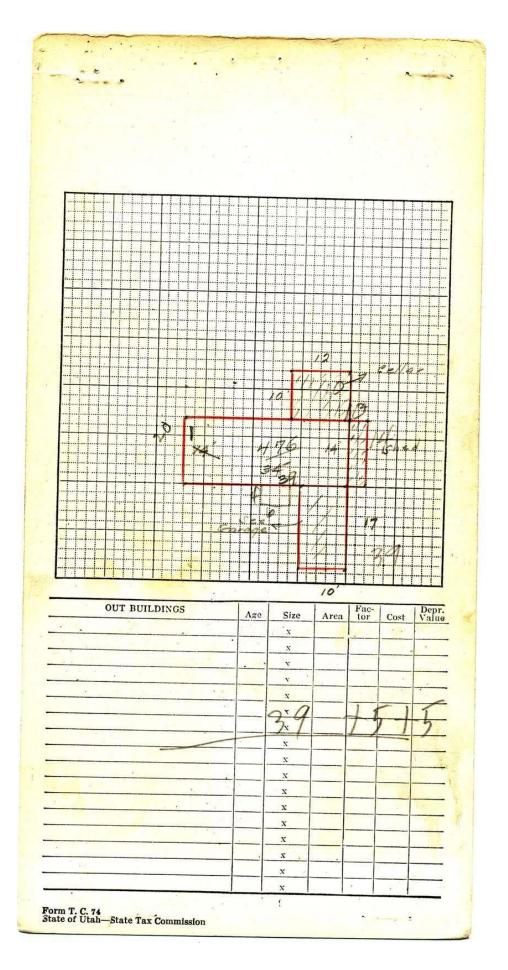
Legal Description (include acreage): See historic site form for complete legal description

TRANSACTION DATES	GRANTOR (SELLER)	GRANTEE (BUYER)	TYPE OF DOLLAR TRANSACTION AMOUNT	DOLLAR AMOUNT	COMMENTS
5/1/1914	William Ferry et al	H.M. McLaughlin	Decree		
	[missing link]				
10/5/1959	Summit County	United Park City Mines Co.	Q.C.D.		
6/11/1971	United Park City Mines Co	Greater Park City Co.	Sp. W.D.		
6/12/1975	Greater Park City Co.	Ramshire, Inc.	Sp. W.D.		
6/23/1976	Ramshire, Inc	William and Virginia Newland	Sp. W.D.		
2/21/2006	Virginia Newland	William Taylor Newland	Q.C.D.		
5/03/2006	William Taylor Newland	Sampson Development LLC	W.D.		

Researcher: Daniel Carmen, CRSA Architecture

Date: 8/10/2015

RE-APP	RAIS	Lings	BRpk 4	433
Chit hill the	LW ALL	TIMIONL	CHOL	
Owner's Name Downer's Name	//pen	对48/月	1	
Owner's Address Park Cit	y James	Chris	stensen	PC 721
Location	ouse #	- 7	k.78,M	Ave.
Kind of Building		et No. Bl	. K . / O , MI	112100
Schedule	Factor	<u></u>	All I	AU.
Stories Dimensions	Cu. Ft.	Sq. Ft.	Actual Factor	Totals
		476	2 8 .	\$1081
xx		401	\$	
xx			\$	
xx			\$	
No. of Rooms	lition	ood		
18 X 2 X / 90	-			
Description of Building	Yana I	Add	Deduct	7:
Foundation—Stone			7.0	t
Roof—Type Mat.	emp	and the latest the lat		
Dormers—Small Med L	16.	(B) (C)		
Bays—Small	400			
Porches—Front	-	21		
Rear			2	
Basement Pl-x Cel Floor C	one.	35		
Attic—Rooms Fin Unfi	n			
Plumbing	Trays Toilet	245	-	J. *
Heat—Stove H. A Steam	1		(OFFICE	
	Hd. Wd			
- 10 mg - 10 m		Lo		8
Cabinets Mantels Mantels	100			
Tile— { Walls				
Lighting—Lamp Drops Fi				
Walbald the Light -	No State		65	(10)
			300	(1-1)
			all	
		351	1/1	1001
Total Additions and Deductions	0.5	dal		1001
Net Addition or Deductions			\$	1-/0
CANA (Est. REI	PRODUCTION	ON VALUI	E\$	1271
Age 22. Yrs. by Owner Tenant Dep	reciation	68/32	% \$	
Records Rep	roduction	Val. Minus	Dep	407
Remodeled Est. Cost	Remode	ling Inc	%	
All the second	4.,,			
Cars / Walls				
Roof Tin Size AOx 17 Ages	2	·······		217
Floor Def Cost Of 31	. Depreciate	ed Value (Sarage	1100
Remarks	Total		\$	428
	Obsolesc	ence	% ₈	
	Total Bu	ilding Val	ue\$	
	······		11	
Original Record	Арр	raised	10/4/49	19
Card NoYear	Ву			2



D	Sor	ial No. P	6 075	,	
- 2	. Der	1ai No	12	- /	
Locatio	Block 28 Mi	Usite - L	ot 4		
Kind of	0	St. No			2 Am
Class _	3	Type 123 4. Co			
Stories	Dimensions	Cu. Ft.	Sq. Ft.	Fact	X /00 %
	x x		476		Carlo Million
	x x		9/6		\$ 1105
NAC OF SALE	x x				+
Gar.—C	arport xFlr.	Walls	Cl		
	Description of	Buildings		Additions	
	ion—Stone Co	oneNo	one V	_	
	lls Siding				
	on-FloorsWalls	agents.	-		
	pe Hip	Mtl. Let	T. Company		
	-Small Med	Large _	-		
	Small Med	Large		-	
Porches -	Front 4x14	560			
		76° @.	65	36	4
				10.00	
		Mtl. Rail			-
THE RESERVE OF THE PARTY OF THE	t Entr.	 @ _			-
Planters			-		-
	mt. — ¼ ½ ½ ¾ ¾ Fu et Rooms Fin.				4
Attic Roo	ms Fin.	Unfin.			-
Tittle 1000	Class Tub	The state of the s	-		-
-	Basin/ Sink	/ Toilet	1		
Plumbing	Wtr. Sftr Sh	nr. St 0.7	-		
	Dishwasher	Garbage Disp	-	350	4
	appliances	1			
	ove H.A Steam				
	_ Gas Coal P	ipelessRadi	ant		1
Air Cond.		1			
Finish— F	FirHd. Wd				
Cabinata	Hd. Wd.	Other	1		-
	Mantels		1		
Storm San	h— Wood D S	Floors _	1		
itt Ca	lar s	_; Metal D	5. —	72	
		100 - 10		16	
Total Addi	tions			11-6	11-0
Year Built		Comment W.		458	458
ve age	1949 - TJ Age 64	Commission		%	\$ 1503
Ine ha	Owner - Tenant -	7 711 7		70	
	Neighbor - Record - Est.	Depr. Col. 1	2 3 4 5 6	30 %	
Remodel Y		Current Valu	e Minus D	epr.	\$ 451
Jarage — C	Class Depr. 2%	3% Carport —	Factor		
Size /F	Floor Part Walls	Roof 7	Doo	rs	
Other	x 17 Age 1926	Cost		x 30 %	30
	-				
(A)	5		Building V		\$
ppraised .	5-13-	19 <u>5 8</u> By	130	2	- Table 1