

HISTORIC SITES INVENTORY HISTORIC SITE FORM

PARK CITY MUNICIPAL CORPORATION



IDENTIFICATION

Property Name (if any): House at 101 Prospect Street

Address: 101 Prospect Street

Date of Construction: c. 1920 City, County: Park City, Summit County, Utah

Architect/Builder, if known: unknown Tax Number: PHS-1

Current Owner: Douglas Cotter and Nancy Detamble (H/W jt.)

Legal Description (include acreage): LOT 1 PROSPECT HEIGHTS SUBDIVISION; ACCORDING TO THE

OFFICIAL PLAT ON FILE IN THE SUMMIT COUNTY RECORDERS OFFICE CONT 19,156.29 SQ FT OR 0.44

AC 101

STATUS / USE					
Original Use: single dwelling	Current Use: single dwelling				
Property Type:	National Register of Historic Places:		Evaluation:		
Building	Eligible		Landmark Site		
Structure	□Ineligible		☐ Significant Site		
Site	Listed, Date:		☐ Non Historic		
	10/22/1984 - Mining Boom Era Residences Thematic Dis			atic District	
DOCUMENTATION					
Photographs:	Research Sources:				
☐ Tax Photos	Sanborn Maps	City/ County Histor	ries	Newspapers	
Prints:	☐tax Card	☐ Personal Interviews	;	Other:	
Historic	Census Records	Park City Museum			

DESCRIPTION

Architectural S	Style: Bungalow type / '	Vernacular and Arts & 0	Crafts elements			
No. Stories: 1						
Number of Associated Structures:		Accessory building(s). #		Structure(s). #		
Condition:	Good	Fair	Poor	Uninhabita	ble/Ruin	
Location:	Original location	☐ Moved (Date:	original locati	ion:)	
Materials: (De	escribe the visible mater	rials)				
Exterior Walls	: Narrow wood siding					
Foundation: C	Concrete block					
Roof: Clipped	gable roof form sheath	ed in shingles				
Windows/Doo	rs: Double-hung sash t	ype				
Additions:	Major	Minor	None			
Alterations:	Major	Minor	None			
Describe Add	itions/ Alterations (Date	es):				
Essential Histo	oric Form: Retains			es Not Retain		
L336Huai i ll3tt	one i omi. — Netallis			os not netalli		

NARRATIVE DESCRIPTION OF PROPERTY

(Briefly describe the property and its setting. Include a verbal description of the location; a general description of the property including the overall shape, number of stories, architectural style, materials, shape of roof; identify and describe any associated structures; identify any known exterior additions and/or alterations.)

The house at 101 Prospect Street was described in a 1984 National Register nomination form as follows: "This house is a one story frame bungalow with a clipped gable roof. It has a low pitch roof, an almost square plan, and narrow lap siding which are all typical of many of Park City's bungalows. It varies, however, in that the major facade is not on the gable end of the house, but on the north broad side of the building. The roof has a slight overhang with exposed rafters on the north and south sides. The facade is symmetrical. Instead of having an open porch or hood over the door as was common in other Park City houses, access to the interior is through an enclosed vestibule with a clipped gable roof. The entrance, centered on the facade of the vestibule, is a multipaned glass door with multi-paned side lights. The vestibule is centered between two large windows. Each window is divided vertically by mullions into three panels of equal size. Each of the panels is multi-paned. Windows on the other sides of the house are simple square or rectangular openings, and are not symmetrically arranged as on the facade. This house is unaltered and therefore maintains its original integrity." There have been few changes made to the house since the time of this description. The site slopes up from the front of the house and is surrounded by

a wood fence with metal mesh. The overall form and materiality of the building remains intact and the building retains its historic value.

SIGNIFICANCE
Historic Era:
Settlement & Mining Boom Era (1868-1893)
Mature Mining Era (1894-1930)
☐ Mining Decline & Emergence of Recreation Industry (1931-1962)

Narrative Statement of Significance:

(Briefly describe those characteristics by which this property may be considered historically significant.)

The history of this house was written in the 1984 National Register nomination form as follows:

"Built c. 1925, this house at 101 Prospect is architecturally significant as one of 18 extant bungalows in Park City, eight of which are included in this nomination. The bungalow is the major Park City house type that was built between 1907 and the end of the mining boom period, and significantly contributes to the character of the residential area.

This house, which is located on mining property, was apparently built in the mid-1920s as the residence for an official of the mining company owning the property. It is unclear which mining company owned this property at the time that this house was constructed, and officials of various mines, including the Judge Mine, the Ontario Mine, and others, have reportedly lived in this house over the years. Alleged early occupants of this house include a Mr. Hewett, claimed to be the first owner, and Frank Stone, who lived here for many years. Nothing is known about either of them. In recent years the house has been occupied by Neff Murdock.

The bungalow styling of this house indicates that it was built in the mid-to-late 1920s. Similarly styled houses at 1100 and 1110 Woodside were built in 1928."

A house appears on this property on the 1900 and 1907 Sanborn maps, which has a similar shape to the current house; however, this house appears to be bigger on the 1929 and 1941 maps, indicating that the original was either added onto or demolished and replaced. The title history shows that the property was owned by mining companies until 1993, but it was common practice for property to be bought and sold unofficially in the early part of the 20th century. The house is currently owned by Douglas Cotter and Nancy Detamble.

REFERENCES

Boutwell, John Mason and Lester Hood Woolsey. *Geology and Ore Deposits of the Park City District, Utah*. White Paper, Department of the Interior, United States Geological Survey. Washington: Government Printing Office, 1912.

Carter, Thomas and Peter Goss. *Utah's Historic Architecture*, 1847-1940. Salt Lake City: Center for Architectural Studies, Graduate School of Architecture, University of Utah and Utah State Historical Society, 1988.

Hampshire, David, Martha Sonntag Bradley and Allen Roberts. *A History of Summit County*. Coalville, UT: Summit County Commission, 1998.

National Register of Historic Places. Park City Main Street Historic District. Park City, Utah, National Register #79002511. Peterson, Marie Ross and Mary M. Pearson. *Echoes of Yesterday: Summit County Centennial History*. Salt Lake City: Daughters of Utah Pioneers, 1947.

Pieros, Rick. Park City: Past & Present. Park City: self-published, 2011.

Randall, Deborah Lyn. *Park City, Utah: An Architectural History of Mining Town Housing, 1869 to 1907*. Master of Arts thesis, University of Utah, 1985.

Ringholz, Raye Carleson. *Diggings and Doings in Park City: Revised and Enlarged*. Salt Lake City: Western Epics, 1972. Ringholz, Raye Carleson and Bea Kummer. *Walking Through Historic Park City*. Self-published, 1984. Thompson, George A., and Fraser Buck. *Treasure Mountain Home: Park City Revisited*. Salt Lake City: Dream Garden Press, 1993.

PHOTOS

(Provide several clear historical and current photos of the property as well as locational maps indicating the location of the property in relation to streets or other widely recognized features.)



Summit County, Utah at 101 Prospect House Park

Northwest corner

Society October 1983 Historical Sa Roger Roper, Utah State Photo by Negative

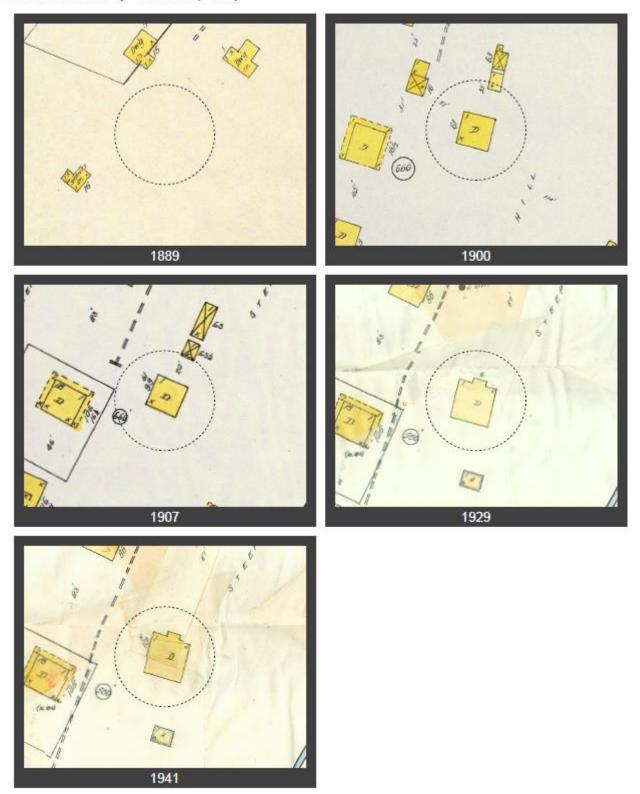


Planning Department/ Park City Corporation



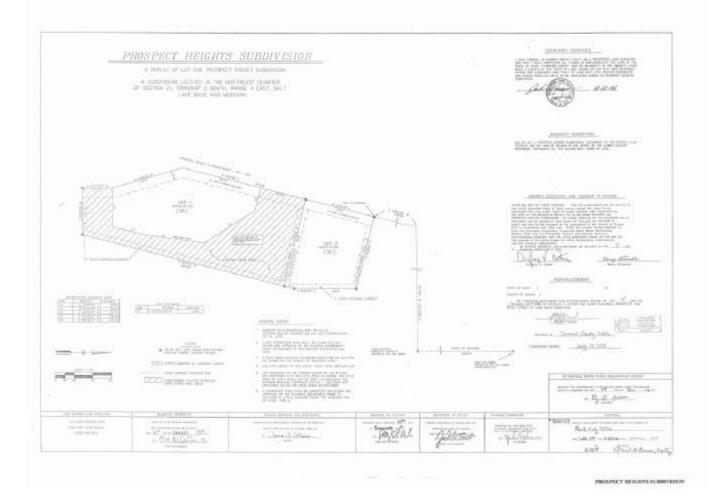
Planning Department/ Park City Corporation

101 Prospect St, Park City, Summit County, Utah Intensive Level Survey—Sanborn Map history

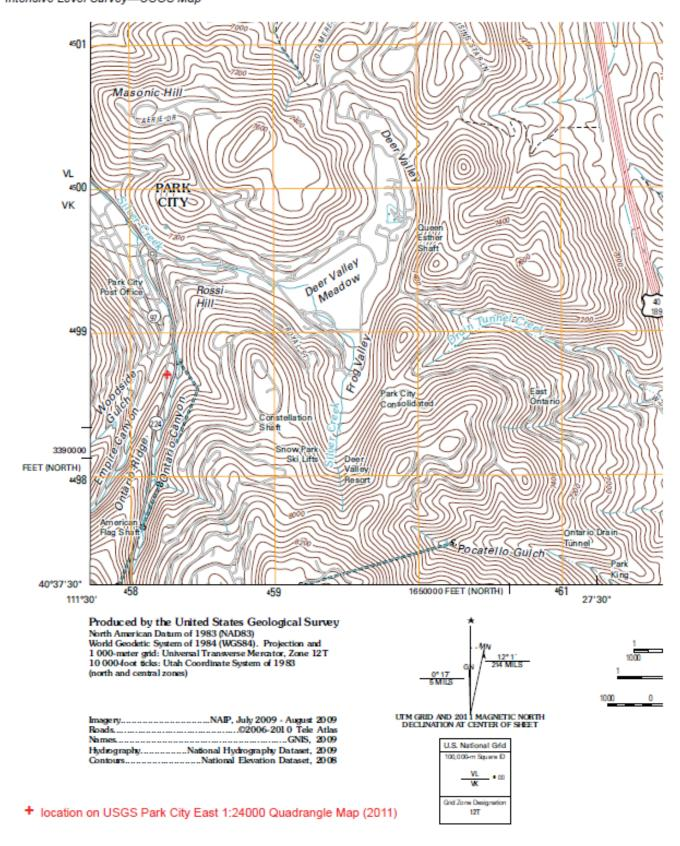


PRIOR SERIAL # PST-1

NEW SERIAL # PHS-LOT#



101 Prospect St, Park City, Summit County, Utah Intensive Level Survey—USGS Map



Prope	rty Type:		Utah State Historical Society Historic Preservation Research Office			Site	No	be. 5/24/84
			Structure/Si	te Informatio	n Form			
1	Street Address:		101 Prospect Park City, Summit County, Utah UTM:			TM: 12	458330 4	498490
ATIO.	Name of Structur	re: House	House at 101 Prospect T.				R.	S.
IDENTIFICATION	Present Owner:	resent Owner: United Park City Mines Company						
IDEN	Owner Address: c/o Mr. E. L. Osika, Jr. 309 Kearns Building, Salt Lake City, Utah 84101							
	Year Built (Tax Record): Effective Age: Tax#: Legal Description Kind of Building: This house is located on a large parcel of mining property located in the Northeast quarter of the Northeast quarter of Section 21, T2S R4E Salt Lake Base and Meridian. The small parcel of land upon which this house sits is located on the East side of Prospect Street, Park City, Utah, and is described as commencing approximately 550 feet South of the intersection of Prospect and Chambers streets, that linear measurement paralleling the (See continuation sheet)							
2	Original Owner:	Unknown		Construction	Date:c. 192	25 De	molition D	ate:
S/US	Original Use: Residence			Present Use: Residence				
STATUS/USE 5	Building Condition	on:	Integrity:	Preliminary Eval	uation:	Final I	Register St	tatus:
	□ Excellent □	Site	Unaltered	Significant	□ Not of the	□ Natio	onal Landmark	☐ District
	☑ Good □ □ Deteriorated	Ruins	☐ Minor Alterations☐ Major Alterations	☐ Contributory ☐ Not Contributory	Historic Period		onal Register Register	☐ Multi-Resource ☐ Thematic
3 DOCUMENTATION 5	Photography:	Date of SI		Slide No.:	Date of Pho	tographs:	1983	Photo No.:
ATIO	Research Source	10000						
L N	Abstract of Title Sanborn Maps		ANACI PENNANGUNIK NIPENNINGNI		□ UofUl			
N.	 ✓ Plat Records/Map ✓ City Directories ✓ Tax Card & Photo ✓ Biographical Encyclopedias 					□ BYU Li		
õ	□ Building Permit					□ SLC Lil		
۵	☐ Sewer Permit	County	& City Histories	☐ LDS Genealogica	I Society	Other		. ,
	Bibliographical F	References (books, articles, records,	interviews, old photog	raphs and maps,	etc.):		
	Kummer, Bea. I Osika, E.L., J	Interview, Jr. Teleph	February 10, 19 one interview, A	984, Park City, April 23, 1984,	Utah. Salt Lake	City, U	tah.	

Researcher:

Roger Roper

Date: 4/84

101 Prospect Street Address:

Site No:

Architect/Builder:

Unknown

Building Materials:

Wood

Building Type/Style: Bungalow

Description of physical appearance & significant architectural features: (Include additions, alterations, ancillary structures, and landscaping if applicable)

This house is a one story frame bungalow with a clipped gable roof. It has a low pitch roof, an almost square plan, and narrow lap siding which are all typical of many of Park City's bungalows. It varies, however, in that the major facade is not on the gable end of the house, but on the north broad side of the building. The roof has a slight overhang with exposed rafters on the north and south sides. The facade is symmetrical. Instead of having an open porch or hood over the door as was common in other Park City houses, access to the interior is through an enclosed vestibule with a clipped gable roof. The entrance, centered on the facade of the vestibule, is a multi-paned glass door with multi-paned side lights. The vestibule is centered between two large windows. Each window is divided vertically by mullions into three panels of equal size. Each of the panels is multi-paned. Windows on the other sides of the house are simple square or rectangular openings, and are not symmetrically arranged as on the facade. This house is unaltered and therefore maintains its original integrity.

HHORAS

5

HISTORY

Statement of Historical Significance:

Construction Date: c. 1925

Built c. 1925, this house at 101 Prospect is architecturally significant as one of 18 extant bungalows in Park City, eight of which are included in this nomination. The bungalow is the major Park City house type that was built between 1907 and the end of the mining boom period, and significantly contributes to the character of the residential area.

This house, which is located on mining property, was apparently built in the mid-1920s as the residence for an official of the mining company owning the property. It is unclear which mining company owned this property at the time that this house was constructed, and officials of various mines, including the Judge Mine, the Ontario Mine, and others, have reportedly lived in this house over the years.² Alleged early occupants of this house include a Mr. Hewett, claimed to be the first owner, and Frank Stone, who lived here for many years. Nothing is known about either of them. In recent years the house has been occupied by Neff Murdock.

The bungalow styling of this house indicates that it was built in the mid-to-late 1920s. Similarly styled houses at 1100 and 1110 Woodside were built in 1928.

³Interview with Bea Kummer.

Interview with Bea Kummer, February 10, 1984, Park City, Utah. Also, telephone interview with E.L. Osika Jr., vice-president of United Park City Mines Company, April 23, 1984. ²Ibid.

101 Prospect Legal Description continued:

Eastern side of Prospect Street as it runs generally South; thence South 100 feet, East 75 feet, North 100 feet, West 75 feet to point of beginning.

Less than one acre.

TITLE SEARCH FORM

(Obtain information from title abstract books at County Recorder's Office)

Address: 101 Prospect Avenue

Park City, UT

Lot 1 Prospect Heights Sub. (platted 2007), in S21 Legal Description (include acreage): Tax Number: PHS-1

T2S R4E (see historic site form for complete legal [as Lot 1 Prospect St Sub., PST-1] COMMENTS [1/2 und. int.] NE1/4 NE1/4 description) DOLLAR TRANSACTION AMOUNT Deed & Convey TYPE OF Patent Q.C.D. Q.C.D. Q.C.D. W.D. ≥ United Park City Mines Co. GRANTEE (BUYER) D.V. Cotter & N.M. Detamble D.V. Cotter & N.M. Detamble Ontario Silver Mining Co. Frederick A. Nims Current Owner: Douglas V. Cotter and Nancy M. Detamble (H/W jt.) Douglas V. Cotter N.P. Murdock (see historic site form for address) GRANTOR (SELLER) United Park City Mines Co. Park Utah Con. Mns. Co. Frederick A. Nims Douglas V. Cotter Nancy Detamble N.P. Murdock United States TRANSACTION DATES 11/15/1993 11/15/1993 12/10/2002 12/11/2002 4/21/1877 2/26/1877 6/8/1953 Address: