

# HISTORIC SITES INVENTORY HISTORIC SITE FORM

PARK CITY MUNICIPAL CORPORATION



#### **IDENTIFICATION**

Property Name (if any): James Farrell House

Address: 68 Prospect Street

Date of Construction: c. 1900

Architect/Builder, if known: unknown

Current Owner: Kim F. and Margaret D. Marks (H/W jt.)

City, County: Park City, Summit County, Utah Tax Number: PC-234

Legal Description (include acreage): LOTS 8,9, & 10 BLK 18 PARK CITY SURVEYIQC-553 M24-663-1935-2 M25-139 UWD-111-240 RWD-386 QWD-80 M24-406WWD-331-631 659-615 906-84 1176-572 1461-1641 1478-667 1539-1086 1661-519; 0.14 AC

## STATUS / USE

| Original Use: single dwelling | Current Use: single dv | welling             |         |              |
|-------------------------------|------------------------|---------------------|---------|--------------|
| Property Type:                | National Register of I | Historic Places:    | Evaluat | tion:        |
| Building                      | Eligible               |                     | Land    | dmark Site   |
| Structure                     | Ineligible             |                     | Signi   | ificant Site |
| Site                          | Listed, Date:          |                     | Non     | Historic     |
|                               |                        |                     |         |              |
| DOCUMENTATION                 |                        |                     |         |              |
| Photographs:                  | Research Sources:      |                     |         |              |
| Tax Photos                    | Sanborn Maps           | City/ County Histor | ies     | Newspapers   |
| Prints:                       | tax Card               | Personal Interviews |         | Other:       |
| Historic                      | Census Records         | Park City Museum    |         |              |

#### DESCRIPTION

| Architectural Style: T/L cottage / Vernacular style |                           |                         |                   |                 |                |  |  |  |  |
|---|---------------------------|-------------------------|-------------------|-----------------|----------------|--|--|--|--|
| No. Stories: 1                                      |                           |                         |                   |                 |                |  |  |  |  |
| Number of Ass                                       | ociated Structures:       | Accessory building      | (s). #            | Structure(s)    | . #            |  |  |  |  |
| Condition:  | Good                      | Fair                    | Poor              | Uninhabitab     | le/Ruin        |  |  |  |  |
| Location:   | Original location         | Moved (Date:            | ,original locatio | on:             | )              |  |  |  |  |
| Materials: (Des                                     | scribe the visible materi | als)                    |                   |                 |                |  |  |  |  |
| Exterior Walls:                                     | Drop siding               |                         |                   |                 |                |  |  |  |  |
| Foundation: Ta                                      | ax cards indicate no fou  | Indation other than woo | oden sills, no up | grade in founda | tion indicated |  |  |  |  |
| based on phot                                       | ographs                   |                         |                   |                 |                |  |  |  |  |
| Roof: Cross-wi                                      | ng roof form sheathed     | in asphalt shingles & m | etal sheeting     |                 |                |  |  |  |  |
| Windows/Door  | s: Paired double-hung     | sash type               |                   |                 |                |  |  |  |  |
| Additions:  | Major                     | Minor                   | None              |                 |                |  |  |  |  |
| Alterations:  | Major                     | Minor                   | None              |                 |                |  |  |  |  |
| Describe Addit                                      | ions/ Alterations (Dates  | 5):                     |                   |                 |                |  |  |  |  |
|   |                           |                         |                   |                 |                |  |  |  |  |
| Essential Histo                                     | ric Form: 🗖 Retains       |                         | Doe               | s Not Retain    |                |  |  |  |  |
|   |                           |                         |                   |                 |                |  |  |  |  |

#### NARRATIVE DESCRIPTION OF PROPERTY

(Briefly describe the property and its setting. Include a verbal description of the location; a general description of the property including the overall shape, number of stories, architectural style, materials, shape of roof; identify and describe any associated structures; identify any known exterior additions and/or alterations.)

68 Prospect is a T/L cottage that recently underwent a large renovation. The T/L cottage, also known as a crosswing, is one of the main three house types built during the historic Park City mining era. By 2008, the house was lifted, rotated, and the site excavated to make room for a rear and lower level addition. The original cross gable roof is sheathed with standing seam metal, as is the complex roof of the addition. The walls are clad with dropnovelty wood siding, with a stone veneer at the foundation level. There is a variety of windows on the house, but all three windows on the front façade are one-over-one double hung sash windows, with two in the front gable end and one in the porch area to the right of the door. Other windows look to be fixed or casement windows. The door is a wood frame and panel door with a large upper light. The porch is covered by a shed extension of the main roof which is supported by square wood posts. There is a stone retaining wall in the front yard to deal with the sloping site. Though the original house form is still present and remains legible from the primary facade, the addition altered the overall form. The overall form and materiality of the building remains intact and the building retains its historic value.

### SIGNIFICANCE

Historic Era:

Settlement & Mining Boom Era (1868-1893)

Mature Mining Era (1894-1930)

Mining Decline & Emergence of Recreation Industry (1931-1962)

#### Narrative Statement of Significance:

(Briefly describe those characteristics by which this property may be considered historically significant.)

This house was built before the drawing of the 1889 Sanborn map, which makes it difficult to pinpoint its exact date of construction. The property was initially owned by the Park City Townsite Corporation and may have been used to house workers during that time. The first individual to own the property was James Farrell, but it is unknown when it came under his ownership.

James Farrell lived in Park City for many years, and appears on the 1900, 1920, and 1930 censuses for the city. He owned the Salt Lake House, a hostel, and it is possible that he used this house as an income property, as there is no indication of him ever living here. He lived on Main Street during the period of his ownership of this house. He transferred the property to his daughter Blanche Dahl in 193, according to the title history, but the 1930 census shows the house being owned and occupied by Blanche Dahl during that year.

Blanche Dahl lived at the house with her husband Charles and their four sons. Charles was born in Finland and immigrated to the U.S. in 1909. He worked as an operator on the tramway in Park City. He later worked as the owner of the Salt Lake House after his father in law died. They sold the property to Carl Nelson in 1940.

Carl Nelson appears on the 1940 census living in this house with his wife Jula and their three children. Carl worked as a trapper for the government, but nothing else is known of them. The property has changed hands several times since the historic period and is currently owned by Kim and Margaret Marks.

#### REFERENCES

- Boutwell, John Mason and Lester Hood Woolsey. *Geology and Ore Deposits of the Park City District, Utah*. White Paper, Department of the Interior, United States Geological Survey. Washington: Government Printing Office, 1912.
- Carter, Thomas and Peter Goss. *Utah's Historic Architecture, 1847-1940*. Salt Lake City: Center for Architectural Studies, Graduate School of Architecture, University of Utah and Utah State Historical Society, 1988.
- Hampshire, David, Martha Sonntag Bradley and Allen Roberts. A History of Summit County. Coalville, UT: Summit County Commission, 1998.

National Register of Historic Places. Park City Main Street Historic District. Park City, Utah, National Register #79002511.

Peterson, Marie Ross and Mary M. Pearson. *Echoes of Yesterday: Summit County Centennial History*. Salt Lake City: Daughters of Utah Pioneers, 1947.

Pieros, Rick. Park City: Past & Present. Park City: self-published, 2011. Randall, Deborah Lyn. Park City, Utah: An Architectural History of Mining Town Housing, 1869 to 1907. Master of Arts thesis, University of Utah, 1985. Ringholz, Raye Carleson. Diggings and Doings in Park City: Revised and Enlarged. Salt Lake City: Western Epics, 1972. Ringholz, Raye Carleson and Bea Kummer. Walking Through Historic Park City. Self-published, 1984. Thompson, George A., and Fraser Buck. Treasure Mountain Home: Park City Revisited. Salt Lake City: Dream Garden Press, 1993

#### **PHOTOS**

(Provide several clear historical and current photos of the property as well as locational maps indicating the location of the property in relation to streets or other widely recognized features.)

68 Prospect St, Park City, Summit County, Utah

Intensive Level Survey-Biographical and Historical Research Materials



Tax photo c. 1940











68 Prospect Street. Northwest oblique. November 2013.



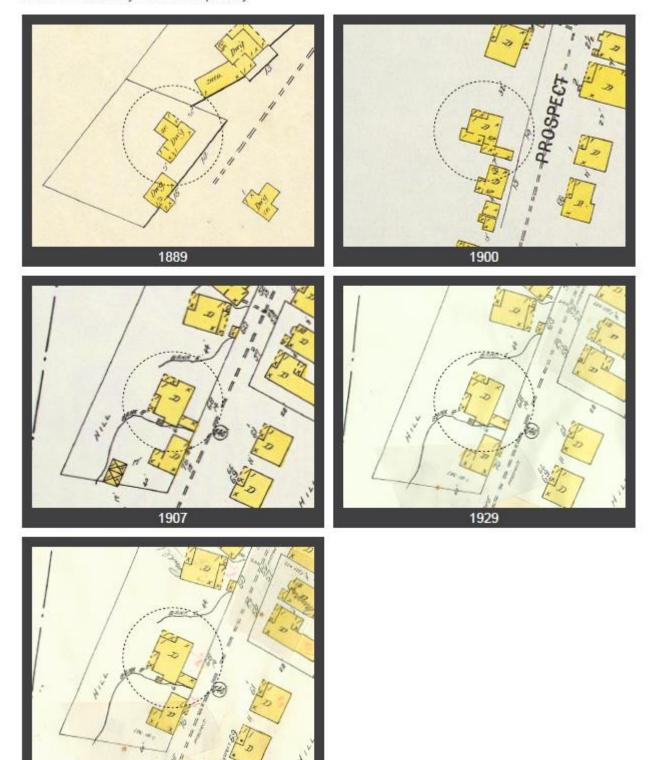
68 Prospect Street. West elevation. November 2013.

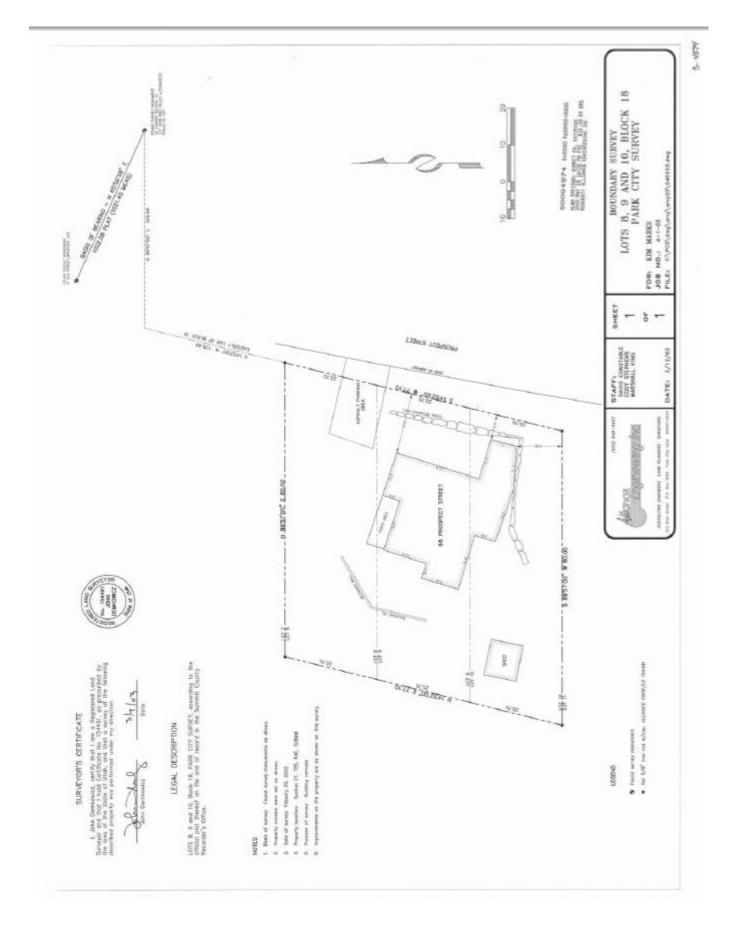


68 Prospect Street. Southwest oblique. November 2013.

68 Prospect St, Park City, Summit County, Utah Intensive Level Survey—Sanborn Map history

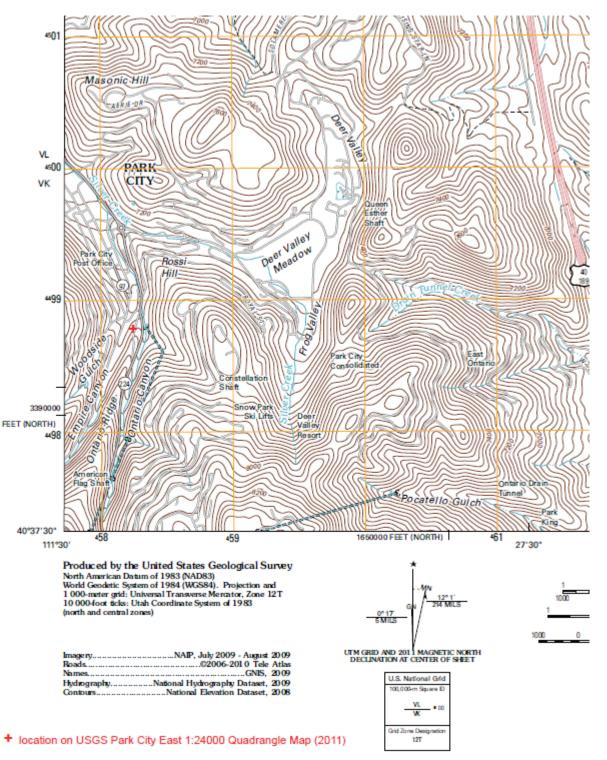
1941





#### 68 Prospect St, Park City, Summit County, Utah

Intensive Level Survey—USGS Map



13

TITLE SEARCH FORM

[Obtain information from title abstract books at County Recorder's Office] Tax Number: PC-234

Address: 68 Prospect Street City: Park City, UT Current Owner: Kim F. and Margaret D. Marks

Legal Description (include acreage): PC BK18 L8, L9, & L10 (house on L9 & L10) (see historic site form for complete legal description)

| Address: (s          | (see historic site form for address)          | (5                               |                        |        |                               |
|----------------------|---|----------------------------------|------------------------|--------|-------------------------------|
| TRANSACTION<br>DATES | GRANTOR (SELLER)                              | GRANTEE (BUYER)                  | TYPE OF<br>TRANSACTION | DOLLAR | COMMENTS                      |
| 2/17/1890            | D.C. McLaughlin & wife                        | James A. Farrell                 | w                      |        | "8,9"                         |
| 12/16/1907           | County Treasurer                              | Summit County                    | Tax Sale               |        | "10, Alfred Johnson"          |
| 4/19/1915            | Summit County                                 | W.I. Snyder                      | Q.C.D.                 |        | [L3-7, 10-12]                 |
| 11/21/1916           | P.F. Ryan (Sheriff)                           | Park City Townsite               | Sheriff's Deed         |        | [L3-4, 10-12]                 |
| 6/13/1933            | James A. Farrell, unmarried                   | Blanche Dahl                     | W.D.                   |        | "8,9"                         |
| 2/20/1940            | Charles A. Dahl, et ux                        | Carl Nelson, et ux               | W.D.                   |        | "8,9"                         |
| 7/26/1951            | Carl H. Nelson, et ux                         | Anita Higuera                    | W.D.                   |        | "All Lots 8 & 9"              |
| 7/4/1952             | Anita Higuera                                 | Nathan Ward, et ux               | W.D.                   |        | "AII 8, 9"                    |
| 5/29/1961            | Nathan & Nora Ward                            | Joan Spanos                      | W.D.                   |        | "8,9"                         |
| 6/1/1962             | Joan Spanos, widow                            | Herbert J. Gustafson             | W.D.                   |        | "8'9"                         |
| 2/4/1970             | Summit County                                 | Herbert J. & Bonnie M. Gustafson | Q.C.D.                 |        | "10"                          |
| 2/19/1970            | Herbert J. & Bonnie M. Gustafson              | Robert H. & Barbara F. Woody     | W.D.                   |        | "8, 9, 10" [rest of form]     |
| 9/6/1995             | Robert H. and Barabara F. Woody               | Michael G. Leclerc, et al        | W.D.                   |        |                               |
| 8/25/1998            | Michael G. Leclerc, et al                     | William L. Gray II               | W.D.                   |        |                               |
| 3/20/2002            | Chase Mortgage Co.                            | Scott Lundberg, trustee          | Sub. of Trustee        |        |                               |
| 7/25/2002            | Scott Lundberg, trustee                       | Federal National Mortgage Ass'n  | Trust Deed             |        | [notice of default 3/20/2002] |
| Researcher: John I   | Researcher: John Ewanowski, CRSA Architecture |                                  | Date: 9/25/2014        |        |                               |
|                      |   |                                  |                        |        |                               |

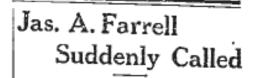
TITLE SEARCH FORM

Address: 68 Prospect Street, page 2 City: Park City, UT Current Owner: Kim F. and Margaret D. Marks Address: (see historic site form for addres

[Obtain information from title abstract books at County Recorder's Office] Tax Number: PC-234 Legal Description (include acreage): PC BK18 L8, L9, & L10 (house on L9 & L10) (see D. Marks

| Address: (see historic site | (see historic site form for address)          | ()                                  |                                      |        | וואטוע אנפ וטוווו וטו ערוואנפנפ ופאמ עפאמאוטווו |
|-----------------------------|---|-------------------------------------|--------------------------------------|--------|---|
| TRANSACTION<br>DATES        | GRANTOR (SELLER)                              | GRANTEE (BUYER)                     | TYPE OF DOLLAR<br>TRANSACTION AMOUNT | DOLLAR | COMMENTS  |
| 10/7/2002                   | Federal National Mortgage Ass'n               | Larry H. Marks, Jr.                 | W.D.                                 |        |   |
| 6/3/2003                    | Larry H. Marks, Jr.                           | Larry H. Jr. and Jean Brannon Marks | .d.W                                 |        |   |
| 11/18/2004                  | Larry H. Jr. and Jean Brannon Marks           | Kim F. & Margaret D. Marks          | .u.D.                                |        |   |
|                             |   |                                     |                                      |        |   |
|                             |   |                                     |                                      |        |   |
|                             |   |                                     |                                      |        |   |
|                             |   |                                     |                                      |        |   |
|                             |   |                                     |                                      |        |   |
|                             |   |                                     |                                      |        |   |
|                             |   |                                     |                                      |        |   |
|                             |   |                                     |                                      |        |   |
|                             |   |                                     |                                      |        |   |
|                             |   |                                     |                                      |        |   |
|                             |   |                                     |                                      |        |   |
|                             |   |                                     |                                      |        |   |
|                             |   |                                     |                                      |        |   |
| Researcher: John E          | Researcher: John Ewanowski, CRSA Architecture |                                     | Date: 9/25/2014                      |        |   |

Intensive Level Survey—Biographical and Historical Research Materials



Scores of friends were shocked and grieved to hear of the passing on of James A. Farrell, who for more than a half century had been a familiar figure in this community, the greater part of that time conducting the well-known and old-time hosteky, the Salt Lake House.

Genial, good natured friendly "Jim" Farrell will be sadly missed from his accustomed haunts, and deep is the regret of all at his sudden death. More than thirty years he was "next door than thirty years he was "next door than thirty years he was "next door this thirty years he was "next door this thirty years he was "next door this always cheery greeting and kindly smile will be sadly missed. A good, honest, dependable friend and citizen has gone to his reward.

Mr. Farrell was born at DeKolb, Iilinois, on January 18, 1859. He came to Park City in 1885, and for a time was employed as a millman. Later he branched out in the mercantile business and was thus engaged when he purchased from Mrs. Thos. Conner, the Salt Lake House, which he owned and operated ever since.

On February 13, 1889, in this city, deceased was married to Miss Sarah E. Garvin, Four children were born to them, two sons and two daughters.

Mrs. Farrell died in a Salt Lake hospital on September 13, 1923, and a son, James Raymond, was stricken just as the father was, and died in this city on February 26, 1931.

Mr. Farrell had been feeling rather poorly for several days, but was up and around as usual, chatting in his office with roomers Tuesday evening. It was about 4:30 Wednesday morning when he called his son, George, and while the latter was assisting him, he was stricken with an internal hemorrhage, death following almost immediately.

Surviving are two daughters. Mrs. Charles Dahl, of this city, and Mrs. D. B. Desrocher, of Salt Lake, and one son, George, who was a constant companion of his father.

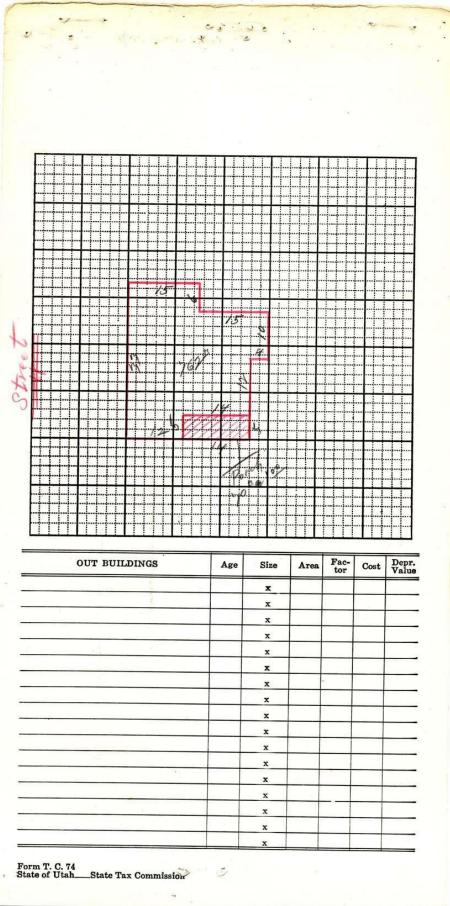
Funeral services will be held at St. Mary's Church, this city, Saturday morning at 9:30 o'clock. Rev. Father Butler, officiating, Remains can be viewed at the home of deceased this afternoon and until time of funeral Saturday morning.

Interment will be in Mount Calvary cemetery, Salt Lake City.

Park Record 10/25/1935

| wner's Nan   | -             |                      |                       |               |           |         |
|--|---------------|----------------------|-----------------------|---------------|-----------|---------|
| wner's Add   | ress          |                      |                       |               |           |         |
| ocation  | 7             | 200                  |                       | N             |           |         |
| and of Buil  | /             | 2 T                  | -                     | Street No     | <i>ii</i> | X 0     |
| chedule  |               | ass                  | Type 1-2-2<br>Cu. Ft. | Sq. Ft.       | Actual    | Totals  |
| Stories  | Dime          | nsions               | Gu. F                 | 54.20         | Factor    | \$ 1539 |
| /  | x             | x                    |                       | 161           | \$        | \$      |
|  | x             | x                    |                       |               | \$        | \$      |
| _  | x             | x                    |                       |               | .9        | _1•     |
| lo. of Roor  |               |                      | ndition               | [             |           |         |
| and the second s |               | n of Buildin         | g                     | Add           | Deduct    |         |
| Foundation-  | Stone         | _Conc                | None                  |               | 126       |         |
| Ext. Walls_  | 010           | ting                 |                       | 0             |           |         |
| Insula   | ated—Floor    |                      | Clgs                  |               |           |         |
| Roof-Type  | Ge            | <u>6.</u> Ma         | t. the                |               |           |         |
| Dormers—S  | mall          | Med.                 | Lg.                   |               |           |         |
|  | 11            | 5                    | Lg. / 0.0             | 70            |           |         |
| Porches—F  | ront          | 70-                  |                       | 10            |           |         |
|  | Rear          | /                    | _@                    |               | 40        |         |
|  |               |                      | ull-floor_No          |               | 10        |         |
|  | Apts.—Roon    |                      |                       |               |           |         |
| Attic Roon   | Class         | nUn                  | fin<br>Trays          |               | 1         |         |
| Plumbing-  | Basin         | Sink                 | Toilet                | 350           |           |         |
|  | Dishwash      | erGarbas             | re Disp               | 200           |           |         |
| Heat-Stov  | eH. A.        | Steam(               | Coal                  |               |           |         |
| Ai   | r Condition   | edInc                | inerators             |               |           |         |
| Ra   | diant—Pij     | eless                |                       | -             |           |         |
| Finish-  | Hd. Wd<br>Fir | Floors-              | Hd. Wd                | -             | 23        |         |
| Cabinets   | -             | Mantel               | -                     |               |           |         |
|  | Valls         | Wains                | scot                  | -             |           |         |
| Tile- 1  | loors         | 15                   | /                     | -             |           |         |
| Lighting-  |               | Drops                | _Fix                  |               | 125       |         |
| Lumber.  | Lined         | 50%                  | 500                   |               | 10        |         |
|  |               |                      |                       |               |           |         |
|  | -             |                      |                       | #20           | 314       | 1559    |
|  |               | and Deductio         | ons                   | 314           | 217       | +101    |
| Net Addit  | ions or Dec   | luctions             |                       | -211          |           | 1111    |
|  | (Es           |                      | EPRODUCTIO            | 1-1-1-        | 5         | 1660    |
| Age 50y  | s. by Te      |                      | epr. 12-8-4-5-6       | 63/3/         | %         |         |
|  | Re            | ighbors<br>cords/ Re | eproduction Va        | l. Minus Dep  | r         | 6/6     |
| Remodeled  | 14            | Est. Cost            | Ren                   | nodeling Inc  | %         | 8       |
| Garage-S   | 8C_           | _Depr. 2%            | 3% Obs                | olescence     |           | F       |
| Cars   | Walls         |                      | Out                   | Bldgs         |           | ŧ       |
| Roof   | S             | izeA                 |                       |               |           | \$      |
| Floor  | 0             | lost                 | Deprecia              | ted Value Gar | age       | \$      |
| Remarks_   | HZyr Ave      | Used-1941)           | ) Tota                | l Building Va | alue      | \$      |
| C  | - /           |                      | 1                     |               |           |         |
|  |               |                      |                       |               |           |         |

17



#### Planning Department/ Park City Corporation

Serial No. 234

| Kind of 1  | Bldg. <u>RES</u>                             | St. No.                                  | 68 P           | rospe    | et at    |
|------------|--|--|----------------|----------|----------|
| Class      | . 3  | _ Type 1 2 3(4.)                         |                |          |          |
| Stories    | Dimensions                                   | Cu. Ft.                                  | Sq. Ft.        | Factor   | Totals   |
|            | x x  |  |                | Tactor   | rotais   |
|            | x x  |  | 762            |          | \$.1586  |
|            | x x  |  |                | 1.1.     |          |
| GarCa      | rport xFh                                    | Walls                                    | CI             |          |          |
|            | Description of                               |  |                | 1        | -        |
| Foundatio  | Stone  |  | /              | dditions | THIS     |
| Ext. Wall  | 8 Asp Shak                                   | 65 00 S                                  | lica           | -        | THIS     |
| Insulation | -Floors Wall                                 | e Clas                                   | -              |          | COULD    |
| Roof Type  | Gab  | M+1 Sh 9                                 |                |          | 1        |
| Dormers    | Small Med.                                   |  | -              |          | Repaire  |
| Bays - Sm  | nall Med                                     | Large                                    | -              |          | -        |
| Porches -1 | FrontMed                                     | Large                                    | 80             | 56       | + Live   |
|            |  |  |                | 06       | 0.       |
|            |  |  |                | -        | Bat 17   |
|            | ings   |  |                |          | Let STA. |
| asoment 1  | Fatu   | _Mtl. Rail                               |                |          |          |
|            | Entr   |  |                |          | Emty M   |
| lanters _  |  | @  |                |          | Longer   |
| anar-Bsm   | t 1/4 1/3 1/2 3/3 3/4 Fu                     | all Floor                                |                |          | Uning    |
| smt. Apt.  | Rooms Fin.                                   | Unfin.                                   |                |          | WON'T Be |
| ttie Room  | s Fin  | Unfin                                    |                |          | Value to |
|            | Class Tub                                    | Trays                                    |                |          | - /6     |
| umbing     | Basin <u>/</u> Sink<br>Wtr. Sftr. <u>-</u> S | Toilet                                   | 1              |          | Salvage  |
| 3          | Dishwasher S                                 | nr. St 0.                                | T              | 310      | \$200 2  |
| ilt-in-Ap  | pliances                                     |  |                | 10       |          |
|            | H.A Steam                                    | - F42                                    |                |          | 10-25-6  |
| Dil_       | Gas Coal F                                   |  | 3lr            |          | 1708     |
| r Cond.    |  | ipeless Rad                              | iant           |          | (208     |
|            | Hd. Wd.                                      |  |                |          |          |
| oor Eve    | Hd. Wd.                                      |  |                |          |          |
| hinet-     | Hd. Wd                                       | Other                                    |                |          |          |
| onets      | Mantels                                      |  |                |          |          |
| e – Walls  | Wainseot _                                   | Floors                                   | -              |          |          |
| rm Sash-   | - Wood D S                                   | _; Metal D                               | s              |          |          |
|            |  |  |                |          |          |
|            |  |  |                |          |          |
| al Additio | ons  |  | 34             | 66       | 366      |
| ar Built _ |  | Current Val                              |                |          | 10-0     |
| ( ( ) -    | 19-50 Age 59                                 | Commission                               |                | %        | 175 2    |
| by Ne      | vner - Tenant -<br>eighbor - Record - Est.   | Bldg.                                    | Value          |          |          |
| odel Year  |  | Depr. Col. 1                             | 23456          | 0 %      |          |
|            |  |  | e Minus Depr.  | \$       | 586      |
| age - Ula  | ss Depr. 2%                                  |  |                |          | -        |
| s          |  | Roof                                     | Doors _        |          | (Ar a)   |
|            | x Age  | Cost                                     | x              | _ %      |          |
| er         |  | 1. 1. 1. 1. 1. 1. 1. 1. 1. 1. 1. 1. 1. 1 | 0              |          |          |
|            |  |  | Building Value | \$       |          |
|            |  |  |                |          |          |