

HISTORIC SITES INVENTORY HISTORIC SITE FORM

PARK CITY MUNICIPAL CORPORATION



IDENTIFICATION

Property Name (if any): Welch-Sherman House

Address: 59 Prospect Street

Date of Construction: c. 1899 City, County: Park City, Summit County, Utah

Architect/Builder, if known: unknown Tax Number: PC-227

Current Owner: Kim Marks

Legal Description (include acreage): PC 227 3RD HOUSE EAST SIDE PROSPECTSTREET PARK CITY ALSO DESC AS BEG AT A PT S 89*57' W ALG THE SEC LINE 330.00 FT& S 14*02' W 157.00 FT FR THE NE COR OF SEC 21 T2SR4E, SLBM, & RUN TH S 75*58'E75.00 FT; TH S 14*02' W 53.64 FT; TH N 75*58' W 75.00 FT; TH N 14*02' E 53.64FT TO THE PT OF BEG CONT 0.09 ACRES M70-581 QCD UPC MINE TO COX ETALEQC-45 M61-314 M151-597 M84-554

STATUS / USE Original Use: single dwelling Current Use: single dwelling Property Type: National Register of Historic Places: **Evaluation:** Building Eligible Landmark Site Structure Ineligible Significant Site Site Listed, Date: Non Historic 7/12/1984 - Mining Boom Era Residences Thematic District **DOCUMENTATION** Photographs: Research Sources: Tax Photos City/ County Histories Newspapers Sanborn Maps Prints: tax Card Other: Personal Interviews

Historic	■ Cer	nsus Records Pai	rk City Museum	I	•
DESCRIPTIO	N				
Architectural	Style: T/L cottage / Verr	nacular style			
No. Stories: 1					
Number of As	sociated Structures:	☐ Accessory building	g(s). #	☐ Structure(s)	. #
Condition:	Good	Fair	Poor	Uninhabitab	ole/Ruin
Location:	Original location	☐ Moved (Date:	original locati	ion:)
Materials: (De	escribe the visible mater	ials)			
Exterior Walls	: Drop siding				
Foundation: T	ax card indicates wood	en sills, not verified			
Roof: Shingles	5				
Windows/Doo	ors: Paired double-hung	sash type and single n	arrow double-h	ung sash type in	projecting
rectangular ba	ay				
Additions:	Major	Minor	None		
Alterations:	Major	Minor	None		
Describe Add	itions/ Alterations (Date	s):			
Essential Histo	oric Form: Retains		□ Dod	es Not Retain	

NARRATIVE DESCRIPTION OF PROPERTY

(Briefly describe the property and its setting. Include a verbal description of the location; a general description of the property including the overall shape, number of stories, architectural style, materials, shape of roof; identify and describe any associated structures; identify any known exterior additions and/or alterations.)

The house at 59 Prospect Street was described in a 1984 National Register nomination form as follows:

"This is a one story frame T/L cottage with a gable roof. A porch spans the west side of the stem-wing. This house is larger than a majority of T/L cottages in Park City, having a long rear extension. The house may originally have been a small T/L cottage, but by 1900, when it first showed up on the Sanborn Insurance Map, it was the size it is today. The rear extension, if

not original, was added before 1900. There is no obvious break in the roof line or in the siding which would indicate that type of major change. Because the cross-wing is so long, however, it is likely that it was lengthened some time

after the original construction. Whether original or not, in-period extensions are part of Park City's architectural vocabulary. Although in many cases an extension represents a major alteration of the original house, it usually contributes to the significance of a house because it documents the most cannon and acceptable method of expansion of the small Park City house. Both the cross-wing and the stem-wing are three rooms deep. As was common in T/L cottages there are two doors into the front of the house. One opens into the stem-wing and is flanked by paired windows. The other door opens into the north side of the cross-wing. Both doors have distinctive arch topped panels, a decorative feature common to late nineteenth century houses of which very few are extant in Park City. The most prominent feature on the facade is the prominent Italianate bay on the gable end. It is a square bay with a hip roof, a single window on each side, and a pair of windows across the front. There are recessed panels across the top, bottom and at the corners of the bay. The bay may not be original, but it represents a common and predictable

type of change that was made to a number of Park City houses after the original construction in order to make a simple house fancy. All of the major windows are the one over one double hung sash type. The house is in excellent condition and maintains its original character."

The house has not undergone any apparent changes since the writing of this description. The house was listed on the National Register as a result of this nomination, and is still eligible for that listing today. The overall form and materiality of the building remains intact and the building retains its historic value.

SIGNIFICANCE

Historic Era:
Settlement & Mining Boom Era (1868-1893)
Mature Mining Era (1894-1930)
☐ Mining Decline & Emergence of Recreation Industry (1931-1962)
Narrative Statement of Significance:

The history of this house was written in the 1984 National Register nomination form as follows:

(Briefly describe those characteristics by which this property may be considered historically significant.)

"Built c. 1891, the Welch-Sherman House at 59 Prospect is architecturally significant as one of 78 extant T/L cottages in Park City, 17 of which are included in this nomination. The T/L cottage is one of the three most common house types built during the early period of Park City's mining boom era, and significantly contributes to the character of the residential area. This house is also historically significant for its association with Frederic W. Sherman, a long-time superintendent of the Daly West Mill and the developer of numerous techniques and machinery for concentrating and processing ore.

This house was built between 1889 and 1900, as indicated by the Sanborn Insurance Maps. It was possibly built around 1891, the same time that the house next door at 57 Prospect was built, since both houses have Italianate bay windows, a very unusual feature in Park City. The first recorded transaction involving this property was in 1901

when Andrew and Julia A. Welch sold this house to Frederic W. and Lizzie Sherman. It is unknown when the Welches bought this house, or, during their ownership, whether or not they ever lived here themselves, since they were not listed in the 1900 census records as residents of a house on Prospect Street. Nothing is known about the Welches.

The Sherman's owned this house from 1901 until 1916, although by at least 1910 they were renting it out and living in a house on Park Avenue. Although it is uncertain whether or not the Sherman's ever lived in this house, this is the only identified house in town associated with Frederic W. Sherman, who served for 18 years as superintendent of the Daly West Mill and was an important figure in the mining industry in Park City.

Frederic Sherman was born in New York in 1858, and after two years at Oberlin College came west in 1880 and became involved in fur trading, dealing in buffalo hides along the Missouri River. By 1890, he had developed an interest in mining, which led him to Montana, where he was involved in copper concentrating mills and served as superintendent of a few mines there. Sherman came to Park City in the fall of 1899 to accept the position of superintendent of the Daly West Mill. While in that position, he became known for his development of new concentrating methods and improved machinery, and obtained numerous patents for his inventions. He resigned his position as superintendent in 1917, and moved to Arizona where he designed and supervised the construction of concentrating plants in various parts of the state. He later moved to Oregon, where he was involved in the hotel business. His wife, Lizzie Woods Sherman, whom he had married in Butte, Montana in 1895, died in Park City in 1913.

Subsequent owners of this house include John C. Thompson (1916-18), and Mrs. Clarence Hays and family (1918-80)."

There are some discrepancies between this history and the most recent research into the title history. This is most likely due to the fact that the property is outside the original boundaries of the Park City survey, which makes the information less reliable and harder to find. The house is currently owned by Kim Marks.

REFERENCES

Boutwell, John Mason and Lester Hood Woolsey. *Geology and Ore Deposits of the Park City District, Utah*. White Paper, Department of the Interior, United States Geological Survey. Washington: Government Printing Office, 1912.

Carter, Thomas and Peter Goss. *Utah's Historic Architecture*, 1847-1940. Salt Lake City: Center for Architectural Studies, Graduate School of Architecture, University of Utah and Utah State Historical Society, 1988.

Hampshire, David, Martha Sonntag Bradley and Allen Roberts. *A History of Summit County*. Coalville, UT: Summit County Commission, 1998.

National Register of Historic Places. Park City Main Street Historic District. Park City, Utah, National Register #79002511. Peterson, Marie Ross and Mary M. Pearson. *Echoes of Yesterday: Summit County Centennial History*. Salt Lake City: Daughters of Utah Pioneers, 1947.

Pieros, Rick. Park City: Past & Present. Park City: self-published, 2011.

Randall, Deborah Lyn. *Park City, Utah: An Architectural History of Mining Town Housing, 1869 to 1907.* Master of Arts thesis, University of Utah, 1985.

Ringholz, Raye Carleson. Diggings and Doings in Park City: Revised and Enlarged. Salt Lake City: Western Epics, 1972.

Ringholz, Raye Carleson and Bea Kummer. Walking Through Historic Park City. Self-published, 1984.

Thompson, George A., and Fraser Buck. *Treasure Mountain Home: Park City Revisited*. Salt Lake City: Dream Garden Press, 1993.

PHOTOS


(Provide several clear historical and current photos of the property as well as locational maps indicating the location of the property in relation to streets or other widely recognized features.)

59 Prospect St, Park City, Summit County, Utah


Intensive Level Survey-Biographical and Historical Research Materials



Tax photo c. 1940



Welch-Sherman House 59 Prospect Park City, Summit County, Utah West Façade



Welch-Sherman House

59 Prospect

Park City, Summit County, Utah

East Façade

Photo taken by Debbie Temme, October 1983 / Negative: Utah State Historical Society



Utah County, Welch-Sherman House Prospect City, 59

West facade

October 1983 Society Historical Temme. taken by Debbie State Utah Negative: Photo







59 Prospect Street. Northwest oblique. November 2013.

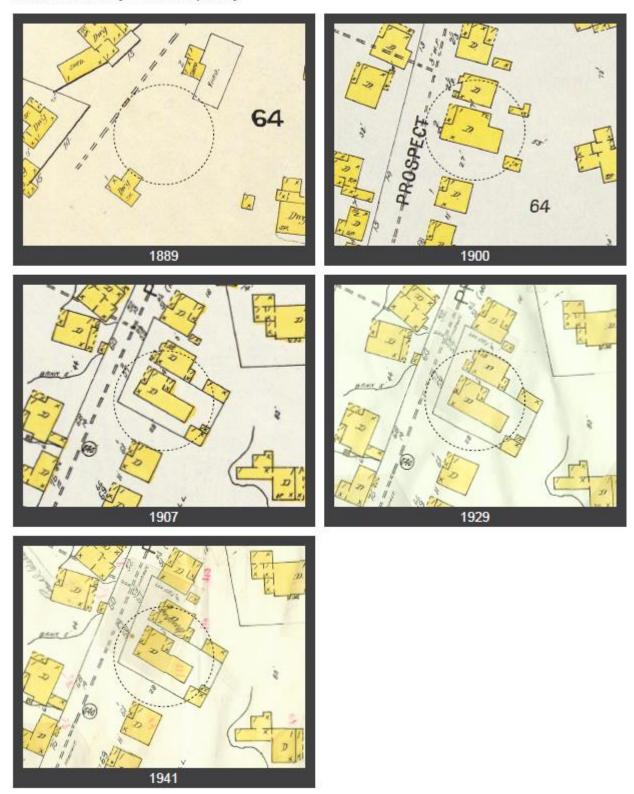


59 Prospect Street. West elevation. November 2013.

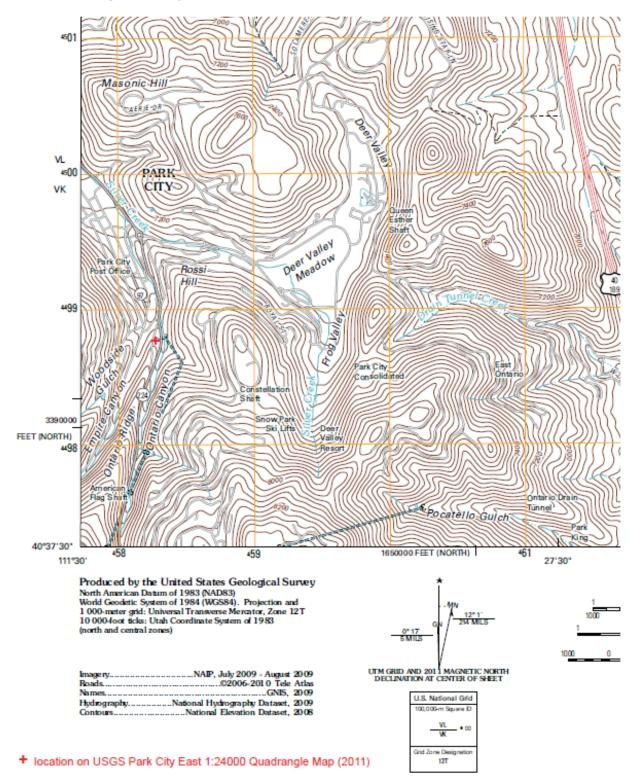


59 Prospect Street. Southwest oblique. November 2013.

59 Prospect St, Park City, Summit County, Utah Intensive Level Survey—Sanborn Map history



59 Prospect St, Park City, Summit County, Utah Intensive Level Survey—USGS Map



Prope	erty Type:	Utah Sta	te Historical Society	Site No.
Поре	aty Type.	Historic Pres	One No.	
		Structure/	Site Information Forn	1
1	Street Address:	59 Prospect Park City, Summit C	County, Utah	UTM: 12 458340 4498550
ATION	Name of Structure:	Welch-Sherman House		T. R. S.
DENTIFICATION	Present Owner:	Paul J. Salvatora,	Jr.	
IDEN	Owner Address:	c/o Kim Marks P.O. Box 2348, Park	c City, UT 84060	
	Year Built (Tax Reco Legal Description		ctive Age: of Building:	Tax #: PC 227
	Also described as west corner of pa from a point which South 14 degrees	s being situated on arcel PC 226, which ch is South 89 degre 2 minutes West 131.	the following parcel of point is South 14 degree es 57 minutes West along 30 feet from Northeast	ity, T 2 S, R 4 E, Section 21. land: Commencing at the south- es 2 minutes West 25.70 feet g section line 330.0 feet and corner of Section 21 T2S R4E ates 50 seconds (see cont. sheet
2	Original Owner: Ur	nknown	Construction Date: c.	1891 Demolition Date:
3/IJSE	Original Use: Re	esidence	Present Use:	
STATUS/USE Z	Building Condition:	Integrity:	Preliminary Evaluation:	Final Register Status:
"	Excellent	☐ Unaltered s ☐ Major Alterations ☐ Major Alterations	☐ Significant ☐ Not of th☐ Contributory ☐ Historic F☐ Not Contributory	
3	Photography:	Date of Slides: 1983	Slide No.: Date of	of Photographs: 1983 Photo No.:
DOCUMENTATION &	Views:	Front Side Rear Othe	r Views: □ Front	☐ Side ☐ Rear ☐ Other
ATIC	Research Sources:			
Ž		Banborn Maps	— Newspapers	□ U of U Library
ME		☐ City Directories☐ Biographical Encyclopedias	 □ Utah State Historical Society □ Personal Interviews 	☐ BYU Library ☐ USU Library
20		☐ Biographical Encyclopedias ☐ Obiturary Index	☐ LDS Church Archives	□ SLC Library
ă		County & City Histories	□ LDS Genealogical Society	Other Census Records
			ds, interviews, old photographs and m	aps, etc.):

Researcher:

Roger Roper

Date: 4/84

2 YBOTSIH

Street Address:	59 Prospect	Site No.
Architect/Builder:	Unknown	
Building Materials	Wood	
Building Type/Styl	e: T/L Cottage	

Description of physical appearance & significant architectural features: (Include additions, alterations, ancillary structures, and landscaping if applicable)

This is a one story frame T/L cottage with a gable roof. A porch spans the west side of the stem-wing. This house is larger than a majority of T/L cottages in Park City, having a long rear extension. The house may originally have been a small T/L cottage, but by 1900, when it first showed up on the Sanborn Insurance Map, it was the size it is today. The rear extension, if not original, was added before 1900. There is no obvious break in the roof line or in the siding which would indicate that type of major change. Because the cross-wing is so long, however, it is likely that it was lengthened some time after the original construction. Whether original or not, in-period extensions are part of Park City's architectural vocabulary. Although in many cases an extension represents a major alteration of the original house, it usually contributes to the significance of a house because it documents the most common and acceptable method of expansion of the small Park City house. Both the cross-wing and the stem-wing are three rooms deep. As was common in T/L cottages there are two doors into the front of the house. One opens into the stem-wing and is flanked by paired windows. The other door opens into the north side of the cross-wing. Both doors have distinctive arch topped panels, a decorative feature common to late nineteenth century houses of which very few are extant in Park City. The most prominent feature on the facade is the (See continuation sheet)

Statement of Historical Significance:

Construction Date: c. 1891

011 - 11 --

Built c. 1891, the Welch-Sherman House at 59 Prospect is architecturally significant as one of 78 extant T/L cottages in Park City, 17 of which are included in this nomination. The T/L cottage is one of the three most common house types built during the early period of Park City's mining boom era, and significantly contributes to the character of the residential area. This house is also historically significant for its association with Frederic W. Sherman, a long-time superintendent of the Daly West Mill and the developer of numerous techniques and machinery for concentrating and processing ore.

This house was built between 1889 and 1900, as indicated by the Samborn Insurance Maps. It was possibly built around 1891, the same time that the house next door at 57 Prospect was built, since both houses have Italianate bay windows, a very unusual feature in Park City. The first recorded transaction involving this property was in 1901 when Andrew and Julia A. Welch sold this house to Frederic W. and Lizzie Sherman. It is unknown when the Welches bought this house, or, during their ownership, whether or not they ever lived here themselves, since they were not listed in the 1900 census records as residents of a house on Prospect Street. Nothing is known about the Welches.

The Shermans owned this house from 1901 until 1916, although by at least 1910 they were renting it out and living in a house on Park Avenue. Although it is uncertain whether or not the Shermans ever lived in this house, this is the only identified house in town associated with Frederic W. Sherman, who served for 18 years as superintendent of the Daly West Mill and was an important figure in the mining industry in Park City.

(See continuation sheet)

59 Prospect Description continued:

prominent Italianate bay on the gable end. It is a square bay with a hip roof, a single window on each side, and a pair of windows across the front. There are recessed panels across the top, bottom and at the corners of the bay. The bay may not be original, but it represents a common and predictable type of change that was made to a number of Park City houses after the original construction in order to make a simple house fancy. All of the major windows are the one over one double hung sash type. The house is in excellent condition and maintains its original character.

History continued:

Frederic Sherman was born in New York in 1858, and after two years at Oberlin College came west in 1880 and became involved in fur trading, dealing in buffalo hides along the Missouri River. By 1890, he had developed an interest in mining, which led him to Montana, where he was involved in copper concentrating mills and served as superintendent of a few mines there. Sherman came to Park City in the fall of 1899 to accept the position of superintendent of the Daly West Mill. While in that position, he became known for his development of new concentrating methods and improved machinery, and obtained numerous patents for his inventions. He resigned his position as superintendent in 1917, and moved to Arizona where he designed and supervised the construction of concentrating plants in various parts of the state. He later moved to Oregon, where he was involved in the hotel business. His wife, Lizzie Woods Sherman, whom he had married in Butte, Montana in 1895, died in Park City in 1913.

Subsequent owners of this house include John C. Thompson (1916-18), and Mr. and Mrs. Clarence Hays and family (1918-80).

11910 census records

Legal Description continued:

East 75 feet, South 14 degrees 2 minutes West 53.64 feet, North 75 degrees 58 minutes West 75 feet, North 14 degrees 2 minutes East 53.64 feet to beginning. less than one a

TITLE SEARCH FORM

[Obtain information from title abstract books at County Recorder's Office]

Tax Number: PC-227

site form for complete legal description)

Address: 59 Prospect Avenue Park City, UT

Current Owner: Kim Marks

(see historic site form for address) Address:

Legal Description (include acreage): Outside of PC survey in S21 T2S R4E (see historic

COMMENTS	NE1/4		NE1/4								
DOLLAR AMOUNT											
TYPE OF DOLLAR TRANSACTION AMOUNT	Patent	M	Deed & Convey.	Q.C.D.	W.D.						
GRANTEE (BUYER)	Frederick A. Nims	Ontario Silver Mining Co.	United Park City Mines Co.	Charles E. Cox & Paul J Salvatora	Kim Marks, single man						
GRANTOR (SELLER)	United States	Frederick A. Nims	Park Utah Con. Mns. Co.	United Park City Mines Co.	Charles E. Cox & Paul J Salvatora						
TRANSACTION DATES	2/26/1877	4/21/1877	6/8/1953	11/8/1974	9/27/1976						

Researcher: John Ewanowski, CRSA Architecture

Date: 9/9/2015

Fred W. Sherman Dies After Long Illness

After more than four years of illness and suffering with arthritis and arteri-oscierosis, Mr. P. W. Sherman peacefully sank into his final aleep at the Purk City Miners Hospital, where he had been a sufferer since November, 1935. For agarly half a century Mr. Sherman

was actively engaged in mining in the west. He came to Park City in the fall of 1899, and for eighteen years was sup-erintendent of the Daly West mill, and during that period, was one of the best known and most active mill men in the state.

During his service with the Daly West company he won wide renown by in-venting new methods and improved machinery for the concentration of sees, obtaining patents for many improvements and new processes, many of which are still in vegue in many of the big mills of the west. White connected with the Daly West Mr. Sherman designed and supervised the construction of concentrating plants for big companies in

and supervised the construction of concentrating plants for big companies in
Utah, Colorado and Aricona. His services were much in demand during his
entire redidrice in Utah.

Decraced was born in Bydney, New
York, August 29, 1839, He attended,
Oberlin college in Ohlo for two years,
then came west in 1880, first engaging
in fur trading and desting in budish
hides stong the Missouri river.

In 1890 he became interested in
mining and ten years later, was nettice
in the copper concentrating mills
of Butte and Anaconda, Montana. He
went to the Philliphousy mines in that
state in 1876 as augerintendent of the
Combination Mining company and later
of the Sunrise Mining company,
At Butte, Montana, in that year he
was married to Miss Lizzle Woods,
and nine years later he and family
came to Ferk City. Mrs. Sherman passed
havy in Salt Lake City in January, 1918,
while still a resident of this city.
In 1917 Mr. Sherman tendered his resignation as superintendent of the Daly,
West mill, and went to Kingman, Aricons, where for four years he devoted
his time to designing and supervising
the construction of concentrating plants
in various parts of that state. He left
Edingman to go to Kinmath Palls, Ovegon, in 1917, where he was proved to retire because of slating health, threadily growing
weres he was brought to the Park
City Minra Hoopital, to be near his
daughter, Mrs. Frank Stone, and where
every care and attention were given him
until Dauth relieved him of his suffeeling.

During the many years residence in
our city, Mr. and Mrs. Sherman were

every care and attention were given himuntil Darth relieved him of his suffering.

During the many years residence in
our city, Mr. and Mrs. Sherman were
prominent and estemmed in social and
fraternal circles, Mr. Sherman becoming
a past master of Unitah Ledge No. 7.
P. & A. H., attaining the thirty-second
degree in Mascory, a prominent Shriner
and an active Knights Templar.

Surviving are one son and three
daughters fra E. Sherman and Mrs. R.
R. Ross, of Klamath Falls, Oregon, Mrs.
Lee Tuttle, of Fortland, Oregon, Mrs.
Lee Tuttle, of Fortland, Oregon,
At the request of deceased only gravetide services were held, this taking place
last Sunday afternoon at Mount Olivet
cemetary, Sait Lake City, Rev. Eimer I.
Gesthen, of that city, officiating. A
large number of Farkites and former
Parkites, attended the brief services.

Mr. and Mrs. Frank Stone and family,

Mr. and Mrs. Frank Stone and family,

Mr. and Mrs. Frank Stone and family,

Mr. and Mrs. Frank Stone and family extends their sincire thanks and gratitude to their many friends and neighbors for the many kindnesses rendered and friendly attention extended during the long litness and after the passing on of their beloved one.

Park Record 4/29/1937

Clarence Hays Is Dead at 83

Clarenco H. Hays, 83, Park City, died of natural causes Wed-

Chy, died of natural causes Wed-neadny, Feb. 3 at 4 p.m. in a Salt Lake hospital. He was torn Oct. 20, 1831, Birmingham, Ala. Married Josie Manniz, June 28, 1904, Park City. Retired employee Daily West Mining Co. Former chief of Park City Volunteer Fire Department, member Volunteer Fire Depart ment, Member, Knights of Col-umbus, Council 602, Fourth Da-gree KC, Catholic Church, St. Mary's of the Assumption.

Surviving are his widow; son, daughters, Thomas P., Oakland, Colif.; Mrs. Clarines H. Harmes, Portland, Ore.; Mrs. Catherine H. Cook, Davenport, Iowa; Mrs. Margaret H. Bettin, Salt Lake City; nine grandchildren; three greatgrandchildren.

Requiem Mass was celebrated Monday, 10 s.m., Cathedral of the Madeleine, Sait Lake City, Burial Mt. Calvery Cemetery.

Clarence Hays was one of Park City's best known and high respected citizens during his long residence in our community.

He was educated in the St. Mary's Catholic School and Park City public schools.

He was an active and devout member of St. Mary's Catholic Church all his life.

Clarence Hays was a hoisting engineer at the Daly West Mine also the Daly Judge Mine, and enjoyed a wide circle of friends in the mining industry.

He was a long time and pro-minent member of the Knights of Columbus, Fourth Degree, Coun-cil No. 600, who assisted at the burial services in Mt. Calvary Cemetery in Salt Lake City, atter Requiem Mass at the Cathed-

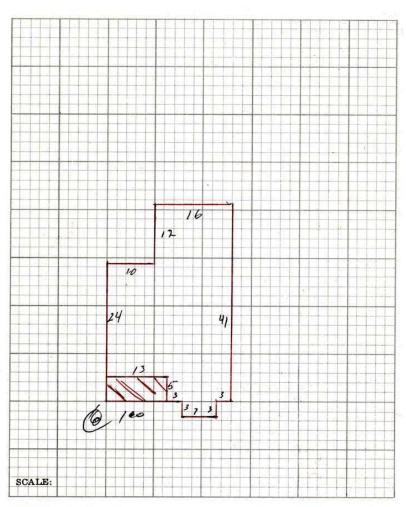
ral of the Madeleine.
Deepest sympathy is extended to members of his family in their

Park Record 2/11/1965



Card Namber,

Owners	Name							
Location				-~ ^				
Kind of	Bldg. Les							
Class	3	Type 1 2 3 6	Cost \$ _			X 100 %		
Stories	Dimensions	Sq. Ft.	Factor	T	otals	Totals		
/	x x	902		\$ 405	2	\$		
1	x x							
	x x							
Att. Gar	.—C.Px1	Flr Walls	Cl					
	Description	of Buildings		Addi	tions	Additions		
Foundat	ion—Stone	Conc.	Sills	-				
CANADA CANADA	. 5 4 0							
Roof Tv	pe Gable	Mtl. 5/	i		8			
Dormars	S—Small Me	d Lar	ge					
	Small Med _							
Days—S	Front	64	5 0 /4	0 6	5			
	—Front							
	3							
	se. Entry							
Ext. Ba	se. Entry	9/ T211	Floor di	rt s	30			
		% Fuil	F 1001					
	ar	Tri- T) n					
	nt-Apt Rms.							
Attic Ro	ooms Fin/	Uniin.						
	Class / Basin / Wtr. Sftr.	_ Tub	_Trays	1				
Plumbin	ng Basin	Shr. St.	O.T.					
	Dishwasher	Garbag	e Disp	5	50			
Heat—S	tove H.A FA			1				
	Gas L Coal			2/	67			
	d. — Full							
	Fir. Hd. Wo							
	Fir. Hd. W							
	s Man							
	VallsWain			- 1				
	Sash—Wood DS				7,02			
	rs — Metal				34			
Awning	s — Metal	Pibergia			N.			
	20				C.			
Met-1 A	dditions			10.	57			
EE (10) (10) (10) (10) (10)	dditions	10.11	ALVOUTOISS********	-				
			ement Cos	51	0 7	6		
1960	Age Age		escence					
Inf. by	Owner - Tenant Neighbor - Record	Fet	3ld. Value		100			
		[] Conv.	Factor		, -			
-		ement Cost—1		W1967				
-		ciation Column						
	1940 B	ase Cost, Less l	Depreciatio	n				
Total V	alue from reverse sid	e				-		
			uilding Va	7,570		-		
Apprais	sed ① 10-31	194	8 By /	708	DEG	1333		
		198000			BEL I	1300/3		
Apprais	seu @	19	Ву					



RESIDENTIAL OUT BUILDINGS	Age	Size	Area	Fac- tor	Cost	Conv. Fac.	Adj. Cost	Depr. Value
		x				.47		8
· · · · · · · · · · · · · · · · · · ·		x				.47		
		x				.47		
L.	- 1	x				.47		
T		x				.47		
		x				.47		
Size x Age :								
Average Year	of Co	nstructi	on Cor	nputa	tion:	61	38	<u> </u>
Year 1944 \$ 362 =	7	% X		Yea	r =	6)	45	ייע
Year 114 \$ 3/2 = Year 114 \$ 3/2 = Average Year of Con	7	% X		Yea	r =	6/	45	.