



IDENTIFICATION

Property Name (if any): Joseph J. Jenkins House Address: 57 Prospect Street

Date of Construction: 1891

Architect/Builder, if known: unknown

Current Owner: Kim F. and Margaret D. Marks

City, County: Park City, Summit County, Utah Tax Number: PC-226

Legal Description (include acreage): 2ND HOUSE E SIDE PROSPECT STREET 2 STORY 5 ROOM HOUSE TOGETHER WITH ALL LAND COVERED & ENCLOSED WITH DWELLING HOUSE DESIGNATED AS #57 PROSPECT AVE: ALSO DESC AS BEG S 89*57' W ALONG SEC LINE 330 FT & S 14*02' W 131.30 FT FROM NE COR SEC 21 T2SR4E SLBM; RUN TH S 76*33'50" E 75.0 FT; S 14*02' W 26.48 FT; N 75*58' W 75.0 FT; N 14*02' E 25.70 FT TO BEG CONT 0.04 AC FQC-52 GQC-248-354 1954-101 M2-41 M25-292 M27-136 M68-200 863-2951392-971

STATUS / USE

Original Use: single dwelling	Current Use: single dwelling					
Property Type:	National Register of Historic Places:	Evaluation:				
Building	Eligible	Landmark Site				
Structure		Significant Site				
Site	Listed, Date:	Non Historic				
	7/12/1984 - Mining Boom Era Residences	Thematic District				
DOCUMENTATION						
Photographs:	Research Sources:					
Tax Photos	Sanborn Maps City/ County Histor	ies Newspapers				

Prints:	tax Card	Personal Interviews	Other:	2
Historic	Census Records	Park City Museum		
DESCRIPTION				
Architectural Style: Rectangu	ılar block type / Italiana [.]	te stylistic elements		
No. Stories: 2				
Number of Associated Struct	ures: Accessory	building(s). #	Structure(s). #	
Condition: Good	Fair	Poor	Uninhabitable/Ruin	
Location: Original loc	cation DMoved (Da	te: ,original locatio	on:)	
Materials: (Describe the visib	le materials)			
Exterior Walls: Drop siding				
Foundation: Tax card indicate	es concrete, not verified	k		
Roof: Gabel roof form sheath	ed in metal material			
Windows/Doors: Double-hung	g sash type			
Additions: Major	Minor	None		
Alterations: Major	Minor	None		
Describe Additions/ Alteration	ns (Dates):			
Essential Historic Form:	etains		es Not Retain	

NARRATIVE DESCRIPTION OF PROPERTY

(Briefly describe the property and its setting. Include a verbal description of the location; a general description of the property including the overall shape, number of stories, architectural style, materials, shape of roof; identify and describe any associated structures; identify any known exterior additions and/or alterations.)

The house at 57 Prospect Street as described in a 1984 National Register nomination form as follows:

"This house is a two story rectangular building with a gable roof. It is a unique house type among Park City houses. It is reminiscent of shotgun house because it is oriented gable end to the street and has a side entrance. The Italianate bay may reflect the influence of the Italianate style as a source for decorative details in Park City houses. Because the house is set into the hillside, one story is set below the ground level, and the main floor is above it. A steep set of stairs leads to the front door above which is a small hip roof porch. The porch and door are flanked by the three part Italianate bay. Both the porch and bay reflect Italianate influences in scale and design. The porch has lathe turned piers and a straight post balustrade. The projecting bay is composed of double hung sash windows, has a cornice with modillions and decorative panels, and has a lower band of inset panels. A second entrance on the north wall opens into the lower level. A modern horizontal rectangular window was added below the projecting bay on the facade. That change, however, is minor and unobtrusive. Except for the window change, the building is unaltered and maintains its original character."

The house is largely unchanged from the time of this description. The roof has been changed to a standing seam metal, but no other material or formal changes are present. The site slopes down parallel to the road, and stone retaining wall is present in the front yard to create two more level surfaces. The overall form and materiality of the building remains intact and the building retains its historic value.

SIGNIFICANCE

Historic Era: Settlement & Mining Boom Era (1868-1893) Mature Mining Era (1894-1930) Mining Decline & Emergence of Recreation Industry (1931-1962)

Narrative Statement of Significance:

(Briefly describe those characteristics by which this property may be considered historically significant.)

The history of this house was written in the 1984 National Register nomination form as follows:

"Built in 1891, the Joseph J. Jenkins House at 57 Prospect is architecturally significant as a one of a kind house type in Park City. The majority of Park City houses were built as hall and parlor houses, T/L cottages, pyramid houses or variants of the pyramid house. Shotgun houses and bungalows occur in fewer numbers, but were also significant types. About 20% of the in-period extant buildings in Park City, including 57 Prospect, did not specifically fit into any one category or were altered so dramatically that the original type was not identifiable. The bay window and small porch superficially link this building with the Italianate style. The gable roofed form, however, is more like that of 1101 Norfolk, a house which, from the exterior, looks like a shotgun, but which in effect is only a square house with a gable roof. The house at 57 Prospect is a unique house that was created by combining popular Italianate decorative features with a more standard house form. This house documents the fact that although standard house types were the rule in Park City, exceptions to the standard types, all of which are included in this nomination.

This house was built in 1891 by Joseph J. and Sarah J. Jenkins. They had come to Park City from Virginia City, Nevada, where Joseph had worked in the Comstock Mine. In Park City he worked for many years as a miner for the Ontario Silver Mining Company and from 1893 to 1897 served as assessor and collector for Summit County. The Jenkins sold this house in 1897 and moved to Salt Lake City, hopeful that Joseph's health would improve at that lower elevation. He died there at the age of 55 less than two years later, however, a victim of miner's consumption.

Margaret Dalton (later Stevenson), who bought this house from the Jenkins in 1897, apparently rented it out, since she was not listed in the 1900 census records as a resident of a Prospect Street house. She sold the house in 1904 to Lena and John P. Allen, who had previously been renting a house adjacent to 36 Prospect. It is unknown how long the Allen's owned this house. John Murray bought the house at an unknown date and continued to own it past 1940."

The transactions mentioned above did not appear on the most recently researched title history, and it is possible that they were completed off the books, which was not uncommon for this time in Park City. Further research has uncovered more information on John Murray, the last owner of the house during the historic period. He appears on the 1930 census, renting a different house on Prospect Avenue with his wife Inez. He worked as a machinist for a mine. By the time of the 1940 census, he owned and occupied this house with his wife and their two children. The house is currently owned by Kim and Margaret Marks.

REFERENCES

Boutwell, John Mason and Lester Hood Woolsey. *Geology and Ore Deposits of the Park City District, Utah*. White Paper, Department of the Interior, United States Geological Survey. Washington: Government Printing Office, 1912.

Carter, Thomas and Peter Goss. *Utah's Historic Architecture, 1847-1940*. Salt Lake City: Center for Architectural Studies, Graduate School of Architecture, University of Utah and Utah State Historical Society, 1988.

Hampshire, David, Martha Sonntag Bradley and Allen Roberts. A History of Summit County. Coalville, UT: Summit County Commission, 1998.

National Register of Historic Places. Park City Main Street Historic District. Park City, Utah, National Register #79002511. Peterson, Marie Ross and Mary M. Pearson. *Echoes of Yesterday: Summit County Centennial History*. Salt Lake City:

Daughters of Utah Pioneers, 1947.

Pieros, Rick. Park City: Past & Present. Park City: self-published, 2011.

Randall, Deborah Lyn. Park City, Utah: An Architectural History of Mining Town Housing, 1869 to 1907. Master of Arts thesis, University of Utah, 1985.

Ringholz, Raye Carleson. *Diggings and Doings in Park City: Revised and Enlarged*. Salt Lake City: Western Epics, 1972. Ringholz, Raye Carleson and Bea Kummer. *Walking Through Historic Park City*. Self-published, 1984.

Thompson, George A., and Fraser Buck. *Treasure Mountain Home: Park City Revisited*. Salt Lake City: Dream Garden Press, 1993.

PHOTOS


(Provide several clear historical and current photos of the property as well as locational maps indicating the location of the property in relation to streets or other widely recognized features.)


57 Prospect St, Park City, Summit County, Utah

Intensive Level Survey-Biographical and Historical Research Materials



lax photo c. 1940











57 Prospect Street. Northwest oblique. November 2013.



57 Prospect Street. West elevation. November 2013.

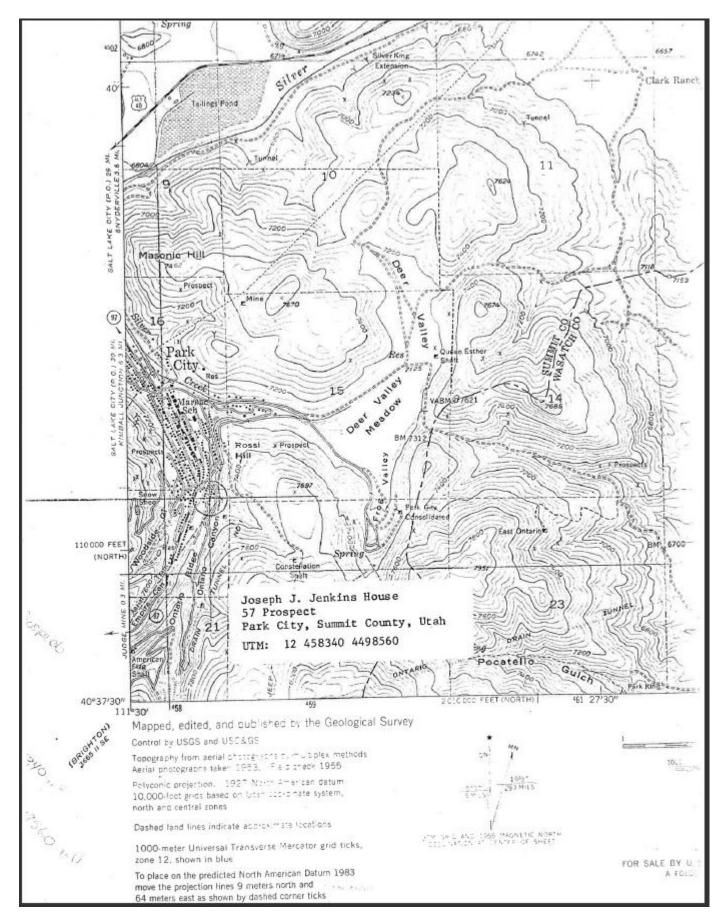


57 Prospect Street. Southwest oblique. November 2013.

57 Prospect St, Park City, Summit County, Utah Intensive Level Survey—Sanborn Map history

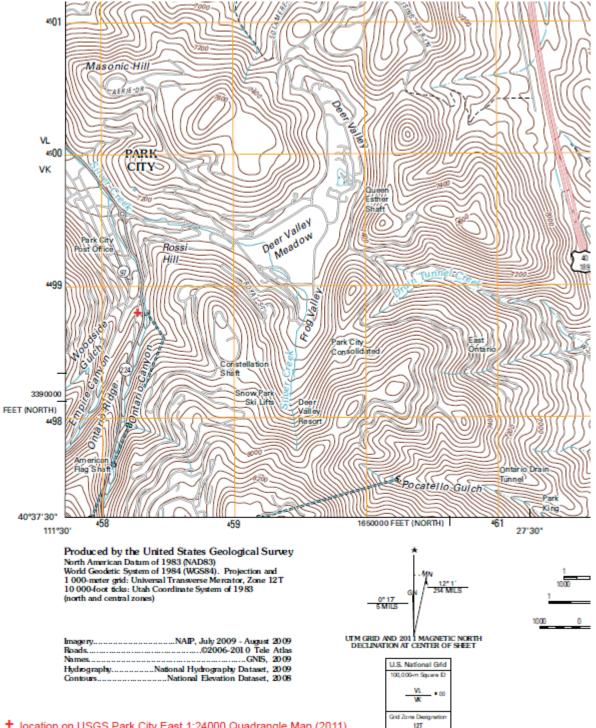
1941





57 Prospect St, Park City, Summit County, Utah

Intensive Level Survey—USGS Map



+ location on USGS Park City East 1:24000 Quadrangle Map (2011)

DOCUMENTS	

				74 A TA
		Utah State	e Historical Society	
Prop	erty Type:	Historia Proce	rvation Research Office	Site No
		nistone riese	rvation Research Office	
		Structure/S	ite Information Form	
1	Street Address:	57 Prospect Park City, Summit Co	ounty, Utah	UTM: 12 458340 4498560
ATIO	Name of Structure:	Joseph J. Jenkins Ho	ouse	T. R. S.
IDENTIFICATION	Present Owner:	William Stanley and		
IDEI	Owner Address:	P.O. Box 753, Park (City, Utah 84060	
	14 degrees 02 min Lake Base and Me South 14 degrees	Kind o 89 degrees 57 minutes nutes West 313.30 feet ridian, run thence Sou 2 minutes West 26.48	th 76 degrees 33 minutes	Section 21 T2S R4E, Salt s 50 seconds East 75 feet; 58 minutes West 75 feet;
2	Original Owner:	Joseph J. Jenkins	Construction Date: 1	891 Demolition Date:
/USE	Original Use:	Residence	Presont Use:	
STATUS/USE 2	Building Condition:	Integrity:	Preliminary Evaluation:	Final Register Status:
	□ Excellent □ Site Good □ Ruin □ Deteriorated		Image: Significant □ Not of the Image: Contributory Historic Per Image: Not Contributory Historic Per	 National Landmark District National Register Multi-Resource State Register Thematic
2	Photography:	Date of Slides: 1983	Slide No.: Date of	Photographs: 1983 Photo No.:
DOCUMENTATION C	Views:	🛛 Front 🔲 Side 🗆 Rear 🗆 Other	Views: 🗆 Front 🗆	Side 🗆 Rear 🖾 Other
101	Research Sources:			
TA	C Abstract of Title	Sanborn Maps	- Newspapers	🗆 U of U Library
AEN	🕞 Plat Records/Map	City Directories	Utah State Historical Society	BYU Library
N,	Tax Card & Photo	Biographical Encyclopedias	Personal Interviews	USU Library
00	Building Permit	Obiturary Index	LDS Church Archives	SLC Library
2	Sewer Permit County & City Histories		LDS Genealogical Society	r Other Census Records

Bibliographical References (books, articles, records, interviews, old photographs and maps, etc.):

Park Record. January 28, 1899, p. 3. Joseph J. Jenkins obituary.

Street Address:	57 Prospect	Site No:
Architect/Builder:	Unknown	
Building Materials	: Wood	
Building Type/Sty	le:	

Description of physical appearance & significant architectural features: (Include additions, alterations, ancillary structures, and landscaping if applicable)

This house is a two story rectangular building with a gable roof. It is a unique house type among Park City houses. It is reminiscent of a shotgun house because it is oriented gable end to the street and has a side entrance. The Italianate bay may reflect the influence of the Italianate style as a source for decorative details in Park City houses. Because the house is set into the hillside, one story is set below the ground level, and the main floor is above it. A steep set of stairs leads to the front door above which is a small hip roof porch. The porch and door are flanked by the three part Italianate bay. Both the porch and bay reflect Italianate influences in scale and design. The porch has lathe turned piers and a straight post balustrade. The projecting bay is composed of double hung sash windows, has a cornice with modillions and decorative panels, and has a lower band of inset panels. A second entrance on the north wall opens into the lower level. A modern horizontal rectangular window was added below the projecting bay on the facade. That change, however, is minor and unobtrusive. Except for the window change, the building is unaltered and maintains its original character.

HISTORY **G**

ARCHITECTURE **A**

1891 Construction Date: Statement of Historical Significance: Built in 1891, the Joseph J. Jenkins House at 57 Prospect is architecturally significant as a one of a kind house type in Park City. The majority of Park City houses were built as hall and parlor houses, T/L cottages, pyramid houses or variants of the pyramid house. Shotgun houses and bungalows occur in fewer numbers, but were also significant types. About 20% of the in-period extant buildings in Park City, including 57 Prospect, did not specifically fit into any one category or were altered so dramatically that the original type was not identifiable. The bay window and small porch superficially link this building with the Italiante style. The gable roofed form, however, is more like that of 1101 Norfolk, a house which, from the exterior, looks like a shotgun, but which in effect is only a square house with a gable roof. The house at 57 Prospect is a unique house that was created by combining popular Italianate decorative features with a more standard house form. This house documents the fact that although standard house types were the rule in Park City, exceptions to the standard types were also built. It is one of only three well preserved examples of houses that are exceptions to the standard types, all of which are included in this nomination.

This house was built in 1891 by Joseph J. and Sarah J. Jenkins.¹ They had come to Park City from Virginia City, Nevada, where Joseph had worked in the Comstock Mine. In Park City he worked for many years as a miner for the Ontario Silver Mining Company, and from 1893 to 1897 served as assessor and collector for Summit County. The Jenkins sold this house in 1897 and moved to Salt Lake City, hopeful that Joseph's health would improve at that lower elevation. He died there at the age of 55 less than two years later, however, a victim of miner's consumption.

(See continuation sheet)

57 Prospect History continued:

Margaret Dalton (later Stevenson), who bought this house from the Jenkins in 1897, apparently rented it out, since she was not listed in the 1900 census records as a resident of a Prospect Street house. She sold the house in 1904 to Lena and John P. Allen, who had previously been renting a house adjacent to 36 Prospect.^2 It is unknown how long the Allens owned this house. John Murray bought the house at an unknown date and continued to own it past 1940.

¹Summit County Records, Quit-Claim Deed Book "B" p. 446, and "Miscellaneous" Title Abstract Book, p. 227. ²1900 Census Records, Summit County, Park City Precinct, p. 181-A. The Allens were listed in the census records next to Richard Barrett and his family, who lived at 36 Prospect.

Address: 57 Prospect Street City: Park City. UT

TITLE SEARCH FORM

[Obtain information from title abstract books at County Recorder's Office] Tax Number: PC-226 Legal Description (include acreage): Outside of PC survey in NE 1/4 S21 T2S R4E (see lescription)

City: Park City, UT Current Owner: Kim F Address: (see	City: Park City, UT Current Owner: Kim F. & Margaret D. Marks Address: (see historic site form for address)		n (include acreage	 e): Outside o historic sit 	Legal Description (include acreage): Outside of PC survey in NE 1/4 S21 T2 historic site form for complete legal des
TRANSACTION DATES	GRANTOR (SELLER)	GRANTEE (BUYER)	TYPE OF TRANSACTION	DOLLAR AMOUNT	COMMENTS
2/26/1877	United States	Frederick A. Nims	Patent		NE 1/4
4/21/1877	Frederick A. Nims	Ontario Silver Mining Co.	M		
6/8/1953	Park Utah Con. Mns. Co.	United Park City Mines Co.	Deed & Convey.		NE 1/4
5/22/1975	United Park City Mines Co.	W. Stanley & Jill B. Johnson	Q.C.D.		
1/19/1995	W. Stanley & Jill B. Johnson	Clark B. & Christie Johnson	W.D.		
9/4/2001	Clark B. & Christie Johnson	Kim F. & Margaret D. Marks	W.D.		
Researcher: John I	Researcher: John Ewanowski, CRSA Architecture		Date: 9/9/2015		

S	-			PC Serial N	226 Number			Care	OF I Number
Owners 1	Name				(
Location									
	Bldg.	23		St. 1	No 57	P	repeat	57	5
Class	3						·/ ·		
Stories	Dimens	ions		q. Ft.	Factor	T	Totals	L	Totals
	x	x	-	80		\$	2.1	-	I Otals
	x	x	- T	0 -		5	2400	\$	
	x	x	-		eter e	-		-	
Att. Gar.	C.P		Flr.	Walls	Cl	1		-	
		scriptio	V.M.CONT.		0	-	Additions	+	Additions
Foundatio			0	. gol	0:11	-		+	
	on—Stone . ls <u>5/</u>	d	Conc	1	_Sills				
	e _ 6a		M	n. St	<i>(1</i>)			1	
	-Small.				3			-	
	nall				e		70	1	
	-Front				0 15	0	54		
Rear					_@ <u>/ 0</u>		55		
								1	
	. Entry								
	nt. — 1/4 1/2					d	550		
Bsmt. Gai		8 72 73	74 F UI	г <u>д</u> г	100F	-1	- <i>y</i> = <i>p</i>		
	-Apt	Rms		Fin Br	10				
	ms Fin				15		- Ann		
Plumbing	Wtr. Sf	ftr	Shr.	To St Garbage I	О.Т		550		
	ve 🗶 H.A. - Gas 🗶	FA	н	VStkr	Elec		_		
	- Full _								
	ir								
	1								
	ls				oors				
Storm Sas	sh-Wood	D8	S;	Metal D.	S.				
	— Metal _								71
			-						
Total Addi	tions						1279		
Year Built	t/101	Avg.	1. (10)	Replacem	ent Cost		3187		
			2.	Obsolesce			1001		
	Owner - Te Neighbor -	nant	-	Adj. Bld.	Value	-	mark		
	Concernant Aug	Replac	mont	Conv. Fac			1/2%		
		server to		Cost—1940		-			
_				Column P					
Fotal Valu	e from reve	500-1		, Less Dep	reclation	+		-	
iotai valu	e from reve	sise side			• 201 -	-			
	8 63 [°]			otal Build	o 1a - • 10		-	-	9 4000
Appraised	0_10-	- 21		_1968	_ By /	10	28 DEC	1	1309
Appraised	2			19	. By		8	_	1228

