

HISTORIC SITES INVENTORY HISTORIC SITE FORM

PARK CITY MUNICIPAL CORPORATION



IDENTIFICATION

Property Name (if any): Peter Farthelos House

Address: 1150 Park Avenue

Date of Construction: c. 1895 City, County: Park City, Summit County, Utah

Architect/Builder, if known: unknown Tax Number: SA-363

Current Owner: Andrew Roy Morphett

Legal Description (include acreage): LOTS 12 & 13 BLK 56 SNYDERS ADDITION TO PARK CITY; ALSO TRACT BEG N'MOST COR LOT 13 BLK 56 SNYDERS ADD; RUN TH N 54*01' E 20.0 FT TO PT ON W'LY LINE UNIMPROVED RD; TH S 35*59' E ALONG SD W'LY LINE 50 FT; TH S 54*01' W 20 FT TO E'MOST COR LOT 12; TH N 35*59' W ALONG E'LY LINE BLK 50 FT TO BEG WDT-87 M80-29 IQC508 M197-699-700 618-190-191 2006-279 2138-1427; 0.11 AC

STATUS / USE Original Use: single dwelling Current Use: single dwelling **Evaluation:** Property Type: National Register of Historic Places: Building Eligible Landmark Site Structure Ineligible Significant Site Site Listed, Date: Non Historic 7/12/1984 - Mining Boom Era Residences Thematic District **DOCUMENTATION** Photographs: Research Sources: Tax Photos City/ County Histories Sanborn Maps Newspapers Prints: tax Card Other: Personal Interviews

Historic	Cer	nsus Records Par	k City Museum	•
DESCRIPTIO	N			
Architectural	Style: Bungalow type			
No. Stories: 1				
Number of As	sociated Structures:	☐ Accessory building	(s). #	☐ Structure(s). #
Condition:	Good	Fair	Poor	☐ Uninhabitable/Ruin
Location:	Original location	Moved (Date:1950	s, original locat	ion: Several blocks southwest of
current location	on.)			
Materials: (De	escribe the visible mater	als)		
Exterior Walls	: Narrow lap siding			
Foundation: C	Concrete			
Roof: Hipped	roof form sheathed in m	etal shingles		
Windows/Doc	ors: Groupings of three v	vith large center single-	pane fixed case	ement flanked by narrow
rectangular fix	xed casement windows			
Additions:	Major	Minor	None	
Alterations:	Major	Minor	None	
Describe Add	itions/ Alterations (Date:	5):		
Essential Histo	oric Form: Retains		□ Doe	es Not Retain

NARRATIVE DESCRIPTION OF PROPERTY

(Briefly describe the property and its setting. Include a verbal description of the location; a general description of the property including the overall shape, number of stories, architectural style, materials, shape of roof; identify and describe any associated structures; identify any known exterior additions and/or alterations.)

The house at 1150 Park Avenue was described in a 1984 National Register nomination form as follows:

"This house is a one story frame bungalow with a hip roof. It is similar to the pyramid house in that it has a square plan, a symmetrical facade with a door between two window panels, a hip roof and a porch spanning the facade. It differs from Park City's pyramid houses in that it has narrow lap siding, more commonly known as novelty siding, instead of drop siding, and has large horizontal window bands instead of long, narrow double hung sash windows.

Novelty siding appeared after the period of the pyramid house, and was used for most of the houses that date from the bungalow period in Park City, from approximately 1915 to 1930. Large horizontal window bands, too, are associated with the bungalow, having replaced the long, narrow double hung sash windows of the pyramid house. The porch of 1150 Park also has a different character which is more akin to the bungalow than to the pyramid house. Unlike the porch on a pyramid house, which is an attached structure, this porch is recessed under the main roof of the house. The building is unaltered on the exterior except for the addition of an unobtrusive gable roofed frame vestibule on the south side. The building is in good condition and retains its original character."

The house is mostly unchanged from the time of this description; however, a few small modifications have been made. The porch now has an additional stair directly in front of the door and a balustrade has been added between the posts. A stone veneer clads the previously exposed concrete foundation. The overall form and materiality of the building remains intact and the building retains its historic value.

SIGNIFICANCE

<u></u>	
Historic Era:	
Settlement & Mining Boom Era (1868-1893)	
Mature Mining Era (1894-1930)	
☐ Mining Decline & Emergence of Recreation Industry (1931-1962)	
Narrative Statement of Significance:	
(Briefly describe those characteristics by which this property may be considered historically significant.)	

The history of this house was described in the 1984 National Register nomination form as follows:

"Built c. 1921, the Peter Farthelos House at 1150 Park, is architecturally significant as one of 18 extant bungalows in Park City, eight of which are included in this nomination. The bungalow is the major Park City house type that was built between 1907 and the end of the mining boom period, and significantly contributes to the character of the residential area. Although this house was moved in the 1950s from its original location a few blocks southwest of where it now sits, its current location provides a suitable and complementary setting, since it is still within the older residential area of the town which was also developed during the mining boom period.

This house was probably built in 1921 for Peter Farthelos, who bought the property that year and mortgaged it for \$475, apparently to finance the construction of this house. The builder was Rod McDonald. Peter Farthelos was a partner in the Polychronis Grocery Store in Park City. He lived in the house until 1937, when he sold it to Clements P. Hansen. Clifford W. Street, who bought the house in 1944, moved it in 1947 from its original location at the corner of Woodside Avenue and 7th Street to its current location. The Street's owned the house until 1981."

The house described in this nomination appears on the 1900 Sanborn Insurance map, and was built by at least 1900, as opposed to 1921 as stated above. A house appears on the lot on the 1889 Sanborn map, but it is different enough that it seems likely it was demolished to make room for the house shown later. It is also possible

that it was destroyed in the fire of 1898, but this is unknown. The house is currently owned by Andrew Roy Morphett.

REFERENCES

Boutwell, John Mason and Lester Hood Woolsey. *Geology and Ore Deposits of the Park City District, Utah*. White Paper, Department of the Interior, United States Geological Survey. Washington: Government Printing Office, 1912.

Carter, Thomas and Peter Goss. *Utah's Historic Architecture*, 1847-1940. Salt Lake City: Center for Architectural Studies, Graduate School of Architecture, University of Utah and Utah State Historical Society, 1988.

Hampshire, David, Martha Sonntag Bradley and Allen Roberts. *A History of Summit County*. Coalville, UT: Summit County Commission.1998.

National Register of Historic Places. Park City Main Street Historic District. Park City, Utah, National Register #79002511. Peterson, Marie Ross and Mary M. Pearson. *Echoes of Yesterday: Summit County Centennial History*. Salt Lake City: Daughters of Utah Pioneers, 1947.

Pieros, Rick. Park City: Past & Present. Park City: self-published, 2011.

Randall, Deborah Lyn. *Park City, Utah: An Architectural History of Mining Town Housing, 1869 to 1907.* Master of Arts thesis, University of Utah, 1985.

Ringholz, Raye Carleson. Diggings and Doings in Park City: Revised and Enlarged. Salt Lake City: Western Epics, 1972.

Ringholz, Raye Carleson and Bea Kummer. Walking Through Historic Park City. Self-published, 1984.

Thompson, George A., and Fraser Buck. Treasure Mountain Home: Park City Revisited. Salt Lake City: Dream

\


PHOTOS

(Provide several clear historical and current photos of the property as well as locational maps indicating the location of the property in relation to streets or other widely recognized features.)


1150 Park Avenue, Park City, Summit County, Utah Intensive Level Survey—Biographical and Historical Research Materials



Tax photo c. 1940









1150 Park Avenue. Northwest oblique. November 2013.

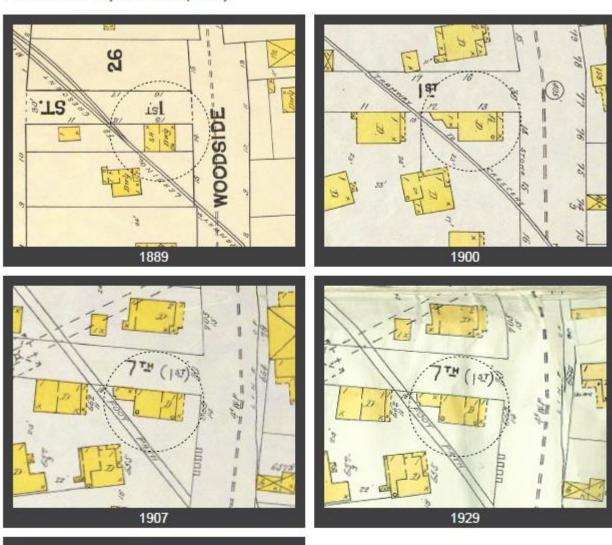


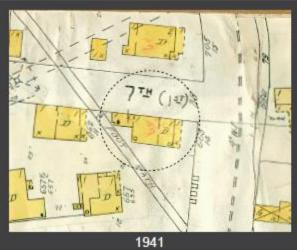
1150 Park Avenue. West elevation. November 2013.



1150 Park Avenue. Southwest oblique. November 2013.

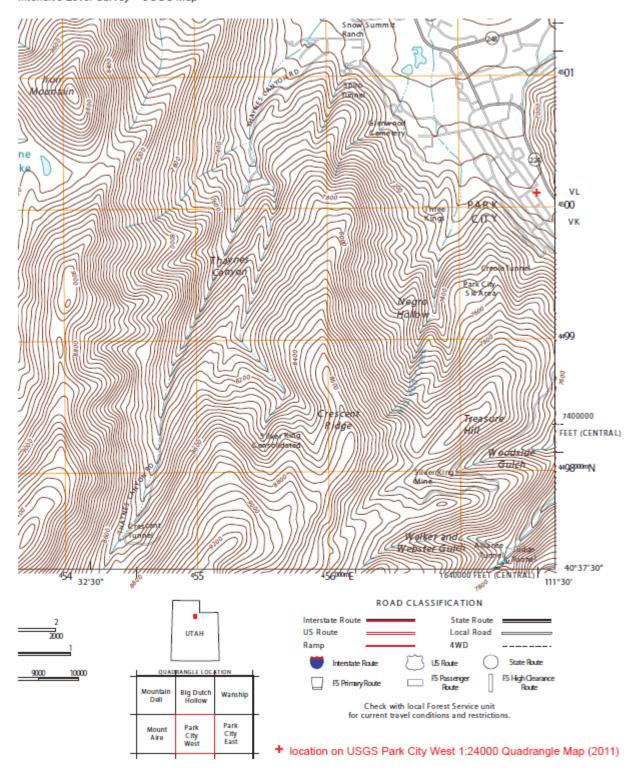
1150 Park Avenue, Park City, Summit County, Utah Intensive Level Survey—Sanborn Map history





House was located at 663 Woodside Avenue (shown) until 1947, when it was moved to current address.

1150 Park Avenue, Park City, Summit County, Utah Intensive Level Survey—USGS Map



Proper	rty Type:			torical Socie on Research	-	Sit	e No	
		Structu	ıre/Site I	nformation	ı Form			
IDENTIFICATION	Present Owner: Owner Address: Year Built Tax Red Legal Description	Block 56, Snyder's	House ark City, Effective Ag Kind of Build	Utah 84060 ge: ding:	ī	г. Тах#:	2 457650 R. SA 363	4499920 S.
STATUS/USE 2		te 🗆 Unaltered	Pre ≅rs	Construction [Present Use: Iliminary Evaluation ignificant contributory tot Contributory		Final	Register	Status:
3	Photography: Views: Research Sources: Abstract of Title Plat Records / Map Tax Card & Photo Building Permit Sewer Permit	Date of Slides: 1983 Front Side Rear Sanborn Maps City Directories Biographical Encyclope Obiturary Index Grounty & City Histories	dias ⊌		: Front S	U of U	J Library Library Library	Photo No.:
	0 ,	ferences (books, articles,					ity, Uta	h .

Researcher: Roger Roper

Date: 4/84

5

HISTORY

1150 Park Site No: Street Address: Rod McDonald Architect/Builder: Building Materials: Wood

Building Type/Style: Bungalow

Description of physical appearance & significant architectural features: (Include additions, alterations, ancillary structures, and landscaping if applicable)

This house is a one story frame bungalow with a hip roof. It is similar to the pyramid house in that it has a square plan, a symmetrical facade with a door between two window panels, a hip roof and a porch spanning the facade. It differs from Park City's pyramid houses in that it has narrow lap siding, more commonly known as novelty siding, instead of drop siding, and has large horizontal window bands instead of long, narrow double hung sash windows. Novelty siding appeared after the period of the pyramid house, and was used for most of the houses that date from the bungalow period in Park City, from approximately 1915 to 1930. Large horizontal window bands, too, are associated with the bungalow, having replaced the long, narrow double hung sash windows of the pyramid house. The porch of 1150 Park also has a different character which is more akin to the bungalow than to the pyramid house. Unlike the porch on a pyramid house, which is an attached structure, this porch is recessed under the main roof of the house. The building is unaltered on the exterior except for the addition of an unobtrusive gable roofed frame vestibule on the south side. The building is in good condition and retains its original character.

Statement of Historical Significance:

Construction Date: c.1921

Built c. 1921, the Peter Farthelos House at 1150 Park, is architecturally significant as one of 18 extant bungalows in Park City, eight of which are included in this nomination. The bungalow is the major Park City house type that was built between 1907 and the end of the mining boom period, and significantly contributes to the character of the residential area. Although this house was moved in the 1950s from its original location a few blocks southwest of where it now sits, its current location provides a suitable and complementary setting, since it is still within the older residential area of the town which was also developed during the mining boom period.

This house was probably built in 1921 for Peter Farthelos, who bought the property that year and mortgaged it for \$475, apparently to finance the construction of this house. The builder was Rod McDonald. Peter Farthelos was a partner in the Polychronis Grocery Store in Park City. He lived in the house until 1937, when he sold it to Clements P. Hansen. Clifford W. Street, who bought the house in 1944, moved it in 1947 from its original location at the corner of Woodside Avenue and 7th Street to its current location. The Streets owned the house until 1981.

Telephone interview with Clifford W. Street, April 10, 1984, Salt Lake City, Utah. ²Ibid. The original location was on Lot 16, Block 27, Snyder's Addition to Park City.

TITLE SEARCH FORM

[Obtain information from title abstract books at County Recorder's Office] Tax Number: SA-363

Park City, UT

Address: 1150 Park Avenue

Current Owner: Andrew Roy Morphett

(see historic site form for address) Address:

SA BK56 L12, L13 & Ely 20'x50' parcel (see historic Legal Description (include acreage):

site form for complete legal description)

TRANSACTION DATES	GRANTOR (SELLER)	GRANTEE (BUYER)	TYPE OF DOLLAR TRANSACTION AMOUNT	DOLLAR AMOUNT	COMMENTS
11/14/1883	Geo. G. Snyder	David C. McLaughlin	W		[L1-16]
6/15/1905	3rd District Court	A.W. McEnery	Decree		[L1-16]
6/12/1905	H. McEnery, Admin.	W.A. McEnery	Deed		[L1-16]
2/24/1911	W.A. McEnery	Joseph Brandl	W.D.		"12,13"
6/27/1916	Joseph Brandl & wife	Vella Jackson	W.D.		"12,13"
8/21/1917	William & Vella Jackson	Mrs. Eva Pettit	W.D.		"12,13"
9/12/1946	Mrs. Eva Pettit	Leslie W. Offret	W.D.		"12,13"
3/1/1947	Leslie W. Offret	Cliff Street, et ux	W.D.		"12, 13"
3/29/1976	Royal Street Land Company	Clifford W. & Lavonda Street	Sp. W.D.		[E'ly 20'x50' parcel]
9/4/1981	Clifford W. & Lavonda Street	Tom T. Brown	W.D.		[firrough Lowell A, Sr. & Virginia Brown]
10/18/1985	Tom T. Brown	Charles L. & Yolanda Coons	W.D.		[parcel as it is today, rest of form]
7/29/1991	Yolanda Coons	Gary Wayne Holland	W.D.		
6/29/2007	Gary Wayne Holland	Countrywide Home Loans	Trust Deed		
10/12/2011	Mortgage Electronic Reg. Systems	Bank of New York	Assign. of T.D.		
1/20/2012	Bank of New York	Amand J. Howell, suc. trustee	Sub. of Trustee		
7/23/2012	Armand J. Howell, suc. trustee	Andrew Roy Morphett	Trustee's Deed		

Researcher: John Ewanowski, CRSA Architecture

Date: 4/23/2014

Planning Department/ Park City Corporation