

HISTORIC SITES INVENTORY HISTORIC SITE FORM

PARK CITY MUNICIPAL CORPORATION



IDENTIFICATION

Property Name (if any): Samuel D. Walker House

Address: 1119 Park Avenue

Date of Construction: c. 1895

Architect/Builder, if known: unknown

Current Owner: Greg E. and Eric G. Davison

City, County: Park City, Summit County, Utah Tax Number: SA-48

Legal Description (include acreage): ALL LOT 5 & S1/2 LOT 6 BLK 5 SNYDERS ADDITION TO PARK CITY M48-

619-620 UWD340 XWD18 M6-568-684 M93-746-7 M132-423M152-515 M163-703-4 M166-472 M222-479 792-

274 (REF:1393-57) (REF:1393-58)1400-101 1659-1842-1665; 0.06 AC

STATUS / USE

Original Use: single dwelling	Current Use: single d	welling	
Property Type:	National Register of I	Historic Places:	Evaluation:
Building	Eligible		Landmark Site
Structure	Ineligible		Significant Site
Site	Listed, Date:		Non Historic
	7/12/1984 - Mining	g Boom Era Residences	Thematic District
DOCUMENTATION			
Photographs:	Research Sources:		
Tax Photos	Sanborn Maps	City/ County Histori	es Newspapers
Prints:	tax Card	Personal Interviews	Other:
Historic	Census Records	Park City Museum	

DESCRIPTION	
-------------	--

Architectural S	Style: Hall-parlor type			
No. Stories: 1				
Number of Ass	sociated Structures:	Accessory building	(s). #	Structure(s). #
Condition:	Good	Fair	Poor	Uninhabitable/Ruin
Location:	Original location	Moved (Date:	,original locatio	on:)
Materials: (De	scribe the visible mater	ials)		
Exterior Walls:	Drop siding			
Foundation: Ta	ax cards-1949, 1957 ar	nd 1968indicate no fo	undation	
Roof: Gable ro	oof form sheathed in as	ohalt shingle		
Windows/Door	rs: Main door is frame-a	and-panel with transom.	. Windows are c	one-over-one double-hung sash
type				
Additions:	Major	Minor	None	
Alterations:	Major	Minor	None	
Describe Addi	tions/ Alterations (Date	s):		
Essential Histo	oric Form: 🗖 Retains		Doe	es Not Retain

NARRATIVE DESCRIPTION OF PROPERTY

(Briefly describe the property and its setting. Include a verbal description of the location; a general description of the property including the overall shape, number of stories, architectural style, materials, shape of roof; identify and describe any associated structures; identify any known exterior additions and/or alterations.)

The house at 1119 Park Avenue was described in a 1984 National Register nomination form as follows:

"This house is a two story frame hall and parlor house with a gable roof formed by having a second story added to a one story hall and parlor house. The Sanborn Insurance Maps of 1900 and 1907 indicate that this house was originally a one story building. A close examination of the siding of both sections, and of the line of juncture between the two stories verifies that the house was built in two sections. The grooves of the first floor siding are deeper than those of the second floor siding. The windows on both stories, however, are identical, as are the window frames. They are one over one double hung sash windows. Typical of a hall and parlor house, the door is set slightly off-center between the two first floor windows, and a porch supported on lathe turned piers spans the facade. The porch is probably not original, but it is complementary to the house. A one car garage was added to

the north side of the house. Shutters were added to the windows of the facade. Both alterations could be reversed and do not affect the building's original character. The addition of the second story was probably made in 1905 when a lien was placed on the property. Because of that alteration the house no longer maintains its integrity as a one story hall and parlor house. It does, however, maintain its integrity as a two story hall and parlor house, and documents one of several solutions for expanding a small Park City house. There are only three extant examples in Park City of this method of expansion. The two other houses that were similarly altered are 125 and 150 Main."

Some changes have been made since the time of this description. One major difference is that the porch present during this description has been removed as part of a construction project occurring at the time the photograph was taken. The garage on the right side of the primary façade was not present in the c. 1940 tax photo, but was built shortly after and can be seen on the 1949 tax card drawing. The extent of the current construction project is unknown. The overall form and materiality of the building remains intact and the building retains its historic value.

SIGNIFICANCE

Historic Era:
Settlement & Mining Boom Era (1868-1893)
Mature Mining Era (1894-1930)
Mining Decline & Emergence of Recreation Industry (1931-1962)

Narrative Statement of Significance:

(Briefly describe those characteristics by which this property may be considered historically significant.)

The history of this house was described in the 1984 National Register nomination form as follows:

"Built c.1895, the Samuel D. Walker House at 1119 Park is architecturally significant as one of three well preserved extant buildings which document the method of expanding a small mining town cottage by adding a full second story to an existing hall and parlor house. The addition of a shed extension to the rear of a house or a cross-wing to one end of a hall and parlor house were the preferred methods of expanding Park City's tiny houses. Because there are only three extant examples of houses that were expanded by the addition of a second story, it is likely that this type of expansion may have been more difficult to do, and was therefore less popular. All three houses altered in this manner were originally one story residences. This house is one of two that were changed to two story residences with gable roofs typical of hall and parlor houses. A flat roof second story was added to the top of the third house, giving it the appearance of a commercial building.

The original one-story section of this house was built by at least 1900, as indicated by Sanborn Insurance Maps, but the exact date of its construction and the name of its original owner are unknown. The first recorded transaction involving this property was in 1904, when this and numerous other properties in Park City were sold to the highest bidders in an auction of properties owned by the late David C. McLaughlin. McLaughlin was one of the principal property holders in Park City, both individually and as a member of the Park City Townsite Corporation, which owned and platted the townsite. McLaughlin apparently rented out this house. Samuel D. Walker was

highest bidder for this property and received title to it in 1904. A lien placed on the property in 1905 by the Summit Lumber Company indicates that the second story addition on this house was built at that time. Walker, about whom nothing is known, owned the house until 1906. Other owners of this house during the historic period include Robert R. Fletcher (1906-09}, William S. MacFarlane (1909-19}, and William and Lillie Scales (1919-41)."

Further research has uncovered more information about the early owners of this house. No information could be found on Robert Fletcher, or William McFarlane. William and Lillie Scales appear on the 1930 census, living in this house with their son Charles. William worked as a watchman for a silver mine at that time, and had also worked as a carpenter. He was a member of the Knights of Pythias for more than fifty years. He died in 1940, and his wife went to be with her son around the time that the census was conducted, explaining why the house does not appear on that census. The house is currently owned by Greg and Eric Davison.

REFERENCES

Boutwell, John Mason and Lester Hood Woolsey. *Geology and Ore Deposits of the Park City District, Utah*. White Paper, Department of the Interior, United States Geological Survey. Washington: Government Printing Office, 1912.

Carter, Thomas and Peter Goss. *Utah's Historic Architecture, 1847-1940.* Salt Lake City: Center for Architectural Studies, Graduate School of Architecture, University of Utah and Utah State Historical Society, 1988.

Hampshire, David, Martha Sonntag Bradley and Allen Roberts. A History of Summit County. Coalville, UT: Summit County Commission, 1998.

National Register of Historic Places. Park City Main Street Historic District. Park City, Utah, National Register #79002511. Peterson, Marie Ross and Mary M. Pearson. *Echoes of Yesterday: Summit County Centennial History*. Salt Lake City: Daughters of Utah Pioneers, 1947.

Pieros, Rick. Park City: Past & Present. Park City: self-published, 2011.

Randall, Deborah Lyn. *Park City, Utah: An Architectural History of Mining Town Housing, 1869 to 1907*. Master of Arts thesis, University of Utah, 1985.

Ringholz, Raye Carleson. *Diggings and Doings in Park City: Revised and Enlarged*. Salt Lake City: Western Epics, 1972. Ringholz, Raye Carleson and Bea Kummer. *Walking Through Historic Park City*. Self-published, 1984.

Thompson, George A., and Fraser Buck. *Treasure Mountain Home: Park City Revisited*. Salt Lake City: Dream Garden Press, 1993.


PHOTOS


(Provide several clear historical and current photos of the property as well as locational maps indicating the location of the property in relation to streets or other widely recognized features.)

1119 Park Avenue, Park City, Summit County, Utah Intensive Level Survey—Biographical and Historical Research Materials



Tax photo c. 1940



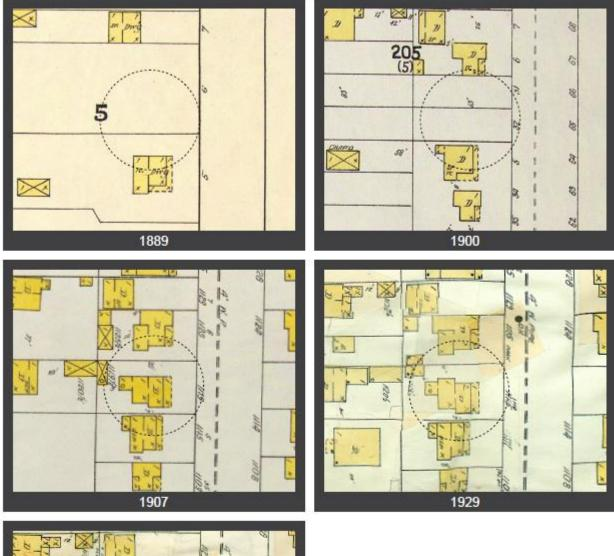






1119 Park Avenue, Park City, Summit County, Utah

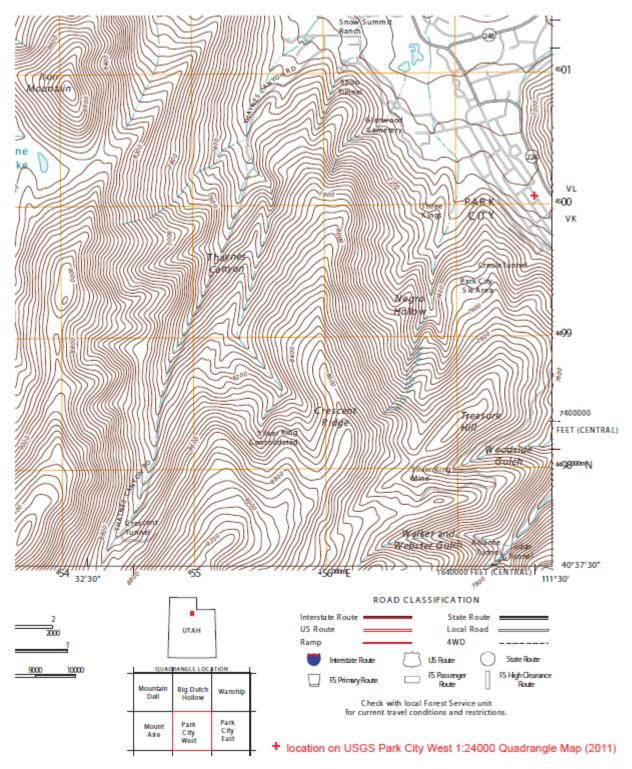
Intensive Level Survey-Sanborn Map history





1119 Park Avenue, Park City, Summit County, Utah

Intensive Level Survey—USGS Map



11

12

Researcher:	Philip F.	Notarianni
Date:	September	1978

Site No. SU-10-567

Utah State Historical Society Historic Preservation Research Office Structure/Site Information Form

IDENTIFICATION TO A	Street Address:	1119 Park Avenue,	Park City	Plat _{SA} Bl. ₅ Lot _{5-S6}
CAT	Name of Structure:			T. R. S.
111	Present Owner:	Melvin J. Uhl		UTM:
IDEN	Owner Address:	P.O. Box 1935, Par	k City, Utah 84060	Tax #: SA-48
2	Original Owner:	unknown	Construction Date:	ca.1890s Demolition Date:
	Original Use:	residential		
N/US	Present Use:			Occupants:
AGE/CONDITION/USE	⊠ Single-Family □ Multi-Family □ Public	□ Park □ Industrial □ Agricultural	□ Vacant □ Religious □ Other	
00	Commercial	2 Agricultural		
AGE/	Building Condition	□ Site □ Ruins	□ Unaltered □ Unaltered □ Minor Alterations ₽ Major Alterations	• • • • • • • • • • • • • • • • • • •
STATUS	Preliminary Evalua Significant Contributory Not Contributory Intrusion	tion:		
Z,	Photography: Date of Slides: Jur Views: Front D Side D	ne 1978 Rear 🗆 Other 🗆	Date of Photograph Views: Front □ Sid	ns: Je □ Rear □ Other □
ATIC	Research Sources:			
DOCUMENTATION	 D Abstract of Title Plat Records. Plat Map Tax Card & Photo Building Permit D Sewer Permit Sanborn Maps 	City Directories Biographical Ency Obituary Index County & City Hist Personal Interview Newspapers Utah State Historic	clopedias 🗆 LDS □ U of ories □ BYU s □ USU □ SLC	Library

Bibliographical References (books, articles, records, interviews, old photographs and maps, etc.): Summit county records.

5	Architect/Builder:	Unknown		
	Building Materials:	Wood	Building Type/Style:	Residential
			nificant architectural fea s, ancillary structures, and landscapir	
	One-story "L" fra composed of a gable	end, to the north a gab end, to the northe orch to the southea	st. Porch supports hav	hoto. e building's front is ndow having three window ve been changed to iron.
	· · · · ·			
	× *			
		1. The second		
3	Statement of Historic D Aboriginal Americans Agriculture	al Significance:	□ Military ⊠ Mining	Religion Science

□ Architecture Education Exploration/Settlement The Arts □ Commerce Industry

□ Minority Groups D Political Recreation

The building is contributory to the district because of its similarity in size and scale and style to other vernacular dwellings on Park Avenue.

Lot 7 ownership as follows: David C. McLaoughlin, 1883; Edward G. Kidder, 1895; W. H. Richardson, 1902; Charles O. Workman, 1904. In 1921 Lot N6-7 under ownership of Patrick J. O'Neil (sold by Workman). No record until a redemption in 1934 by Alex Gibson; finally, under ownership of Joseph Buehler.

No information found on Patrick J. O'Neil; however, wources (Obituary Index) reveal the presence of a Charles Oliver Workman, who was born in Salt Lake City in 1853. He died in 1936 in Heyburn, Idaho. This could possibly have been the same Charles O. Workman as above.

Property Type:

Street Address:

1119 Park

Utah State Historical Society

Site No.

UTM: 12 457630 4499860

SLC Library

Other Census Records

Historic Preservation Research Office Structure/Site Information Form

Name of Structure:	Park City, Summi Samuel D. Walker		Т.	R.	S.
Present Owner:	Greg Burt				
Owner Address:	P.O. Box 1052, H	Park City, Utah 84060			
Year Built(Tax Record) Legal Description		ective Age: d of Building:	Т	ax#: SA 48	
All of Lot 5 and So Snyder's Addition Less than one acre.					
Original Owner: Unkno	wn	Construction Date	. c. 1895	Demolition D	ate:
Original Use: Resid	lence	Present Use:			
Building Condition:	Integrity:	Preliminary Evaluation	:	Final Register St	atus:
 □ Excellent □ Site ☑ Good □ Ruins □ Deteriorated 	 Unaltered Minor Alterations Major Alterations 	Significant Solution	oric Period	 National Landmark National Register State Register 	 District Multi-Resource Thematic
Photography: Da	te of Slides: 1983	Slide No.: E	ate of Photogra	^{aphs:} 1983	Photo No.:
Views: 🗆 Fr	ont 🗆 Side 🗆 Rear 🗆 Ot	her Views: 🗆 F	ront 🗆 Side 🛛	🗆 Rear 🛛 Other	
Research Sources:					
	Sanborn Maps	Newspapers		U of U Library	
	City Directories	Utah State Historical Socie Democratikation		BYU Library	
🖌 Tax Card & Photo 🛛 🗆	Biographical Encyclopedias	Personal Interviews		USU Library	

LDS Church Archives

LDS Genealogical Society

Bibliographical References (books, articles, records, interviews, old photographs and maps, etc.):

🗹 Obiturary Index

County & City Histories

Building Permit

Sewer Permit

DOCUMENTATION S

				1
	Street Address: 11	19 Park	Site No:	
4	Architect/Builder:	Unknown		
	Building Materials:	Wood		
	Building Type/Style:	Two Story Hall & Parlor Hou	lse	
704	Description of physica (Include additions, altera	l appearance & significant architectu tions, ancillary structures, and landscaping if	ural features: applicable)	
	by having a se Sanborn Insura originally a o sections, and the house was are deeper tha stories, howev one double hun set slightly o supported on 1 original, but the north side facade. Both original chara 1905 when a li	cond story added to a one sto ince Maps of 1900 and 1907 income story building. A close of of the line of juncture betwee built in two sections. The gen those of the second floor store, are identical, as are the gen, are identical, as are the gen sash windows. Typical of a iff-center between the two find athe turned piers spans the it is complementary to the how of the house. Shutters were alterations could be reversed of the house. Shutters were alterations could be reversed of the addition of the se en was placed on the property r maintains its integrity as one of several solutions for (See continuation)	examination of the siding of both een the two stories verifies that grooves of the first floor siding siding. The windows on both e window frames. They are one of a hall and parlor house, the door rst floor windows, and a porch facade. The porch is probably no buse. A one car garage was added e added to the windows of the d and do not affect the building econd story was probably made in y. Because of that alteration the a one story hall and parlor hous s a two story hall and parlor hous expanding a small Park City hous on sheet)	h t g ver r is ot d to 's he se. use, se.
5	Statement of Historica	•	Construction Dat	^{e:} c. 1895
HISTORY	significant as method of expa	one of three well preserved nding a small mining town cot	t 1119 Park is architecturally extant buildings which document ttage by adding a full second sto addition of a chod avtorcion to	ory

method of expanding a small mining town cottage by adding a full second story to an existing hall and parlor house. The addition of a shed extension to the rear of a house or a cross-wing to one end of a hall and parlor house were the preferred methods of expanding Park City's tiny houses. Because there are only three extant examples of houses that were expanded by the addition of a second story, it is likely that this type of expansion may have been more difficult to do, and was therefore less popular. All three houses altered in this manner were originally one story residences. This house is one of two that were changed to two story residences with gable roofs typical of hall and parlor houses. A flat roof second story was added to the top of the third house, giving it the appearance of a commerical building.

The original one-story section of this house was built by at least 1900, as indicated by Sanborn Insurance Maps, but the exact date of its construction and the name of its original owner are unknown. The first recorded transaction involving this property was in 1904, when this and numerous other properties in Park City were sold to the highest bidders in an auction of properties owned by the late David C. McLaughlin. McLaughlin was one of the principal property holders in Park City, both individually and as a member of the Park City Townsite Corporation, which owned and platted the townsite. McLaughlin apparently rented out this house. Samuel D. Walker was highest bidder for this property and received title to it in 1904. A lien placed on (See continuation sheet) 1119 Park Description (continued)

There are only three extant examples in Park City of this method of expansion. The two other houses that were similarly altered are 125 and 150 Main.

History (continued):

the property in 1905 by the Summit Lumber Company indicates that the second story addition on this house was built at that time. Walker, about whom nothing is known, owned the house until 1906.

Other owners of this house during the historic period include Robert R. Fletcher (1906-09), William S. MacFarlane (1909-19), and William and Lillie Scales (1919-41).

`.

TITLE SEARCH FORM

[Obtain information from title abstract books at County Recorder's Office] Tax Number: SA-48

Address: 1119 Park Avenue City: Park City, UT Current Owner: Greg E. & Eric G. Davison

Legal Description (include acreage): SA BK5 L5 & S1/2 L6 (see historic site form for complete legal description)

Address: (se	(see historic site form for address)	()			
TRANSACTION DATES	GRANTOR (SELLER)	GRANTEE (BUYER)	TYPE OF TRANSACTION	DOLLAR	COMMENTS
11/14/1883	Geo. G. Snyder	David C. McLaughlin	M		[L1-10, 12-32]
9/23/1904	3rd District Court	S.D. Walker	O. of S. (?)		"5"
1/9/1906	S.D. Walker & wife	Mary J. McFalls	W.D.		"5, S1/2 6"
11/15/1906	Mary J. McFalls	Samuel D. Walker	W.D.		
12/5/1906	Samuel D. Walker & wife	Robert D. Fletcher	W.D.		
1/16/1909	Robert D. Fletcher & wife	William S. MacFarlane	W.D.		
10/16/1919	William S. MacFarlane	William E. Scales	W.D.		
6/24/1941	Lillie Scales	John W. & Charles T. Scales	W.D.		
5/11/1946	John W. & Charles T. Scales	Fletcher A. Lofton	W.D.		
9/19/1946	Fletcher A. Lofton, et ux	Delmer E. Poormon, et ux	W.D.		
8/29/1952	Delmer E. & Beth G. Pooman	Mrs. Blanche Aubrey	W.D.		
4/7/1959	Blanche Aubrey, widow	Fred G. & Lillie Rasmussen	W.D.		
6/30/1966	Fred G. & Lillie Rasmussen	Robert C. & Alice D. Blair	W.D.		
7/9/1973	Robert C. & Alice D. Blair	Mark James Rockwood	W.D.		
7/11/1973	Mark James Rockwood	Lowell A. Brown	W.D.		
4/29/1977	Lowell A. & Maureen B. Brown	Melvin J. Uhl	Sp. W.D.		
Researcher: John E	Researcher: John Ewanowski, CRSA Architecture		Date: 4/22/2014		

TITLE SEARCH FORM

[Obtain information from title abstract books at County Recorder's Office] Tax Number: SA-48

Address: 1119 Park Avenue, page 2 City: Park City, UT Current Owner: Greg E. & Eric G. Davison

Legal Description (include acreage): SA BK5 L5 & S1/2 L6 (see historic site form for complete legal description)

	add ress)
2	ģ
5	form
2	site
Ì	<u>S</u>
i	histo
	8
	SS:
	Address
>	Ă

TRANSACTION DATES	GRANTOR (SELLER)	GRANTEE (BUYER)	TYPE OF DOLLAR TRANSACTION AMOUNT	DOLLAR	COMMENTS
4/30/1979	Marvin J. Uhl	Stan Cordova	W.D.		
2/28/1980	Stanley J. Cordova	Hector O. Cordova	Q.C.D.		
8/5/1980	Hector O. Cordova	Stan Cordova	Q.C.D.		
8/5/1980	Stan Cordova	Gregory Burt	W.D.		
9/10/1980	Gregory Burt	Gregory Burt & Steven H. Wolff	Q.C.D.		[1/2 int. each]
6/9/1982	Gregory Burt	Steven H. Wolff	Q.C.D.		[his 1/2 int.]
3/14/1994	Steven H. Wolff	Steven H. & Tammy C. Wolff	Deed		
10/5/2001	Steven H. & Tammy C. Wolff	Greg E. & Eric G. Davison	W.D.		
11/12/2004	Greg E. Davison	Eric G. Davison	W.D.		
11/17/2004	Eric G. Davison	Greg E. & Eric G. Davison	.D.W		
Decorpher: John P	Peeesrcher Isha Euronadi (PDSA Architecture		Date: 4/22/2014		

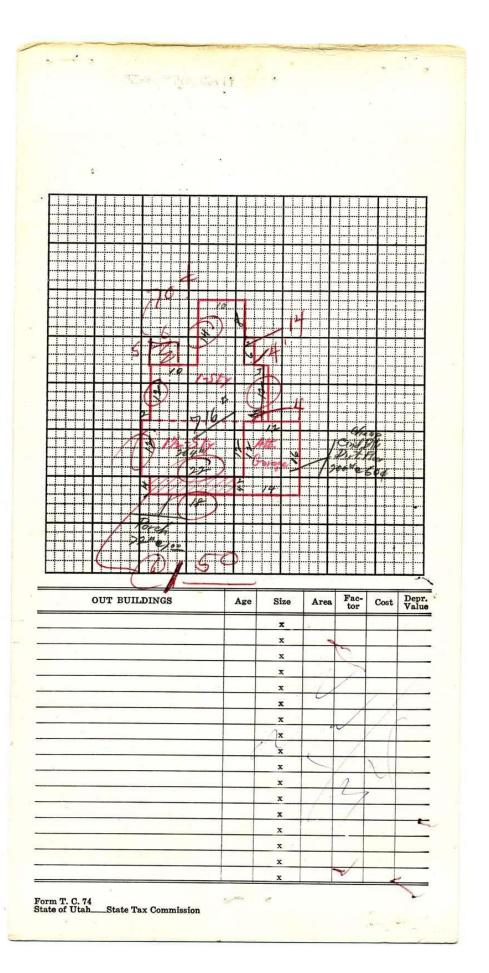


City Miners Hospital At the Park Sunday, William Edward Scales, one of Park City's long time and best known citizens passed into his final sleep, after three works of suffering, at the ndvanced age of eighty-seven years.

citizens passed into his finit step, after three weaks of auffering, at the ndvanted age of eighty-seven years.
 Decembed had been an estoemed real-general during his early readence here in filled the second second seven his trade in enry-seven infilled the second second seven in the second second seven in the second second seven in the second seven is set in the second seven in the second seven is set in the second seven is second seven in the second second seven in the second second second seven is set in the second s

Park Record 2/8/1940

wner's Nar	ne			A CONTRACTOR	
wner's Add	lress				
ocation	7			1	
and of Buil	Iding	St	treet No		
chedule	Class	Type 1-2-3	D Cost \$		%
Stories	Dimensions	Cu. Ft.	Sq. Ft.	Actual Factor	Totals
1	x x		716	\$	\$ 1498
1/2	x x		264	\$	\$ 222
	Att school bas	190	200	\$.60	\$ 120
lo. of Roon	ns 572-Up c	ondition	1		
	Description of Buildi	ng	Add	Deduct	
130 Cl		None		120	
	25-Sid - 13-	Sht	Y	1014	
Insula	ted-FloorsWal	lsClgs	1		
Roof—Type.		at Rot. Sho			
Oormers—S	mallMed	Lg.			
Bays—Smal	Med.	Lg.			
orches—Fi	ront 72	- 6 12	72		
	lear	@			
Cellar-Bass	m't—14 1/3 1/2 2/3 3/4	full-floor	·		
	ptsRooms Fin				/
Attic Room	SFinU (ClassTub.	nfin Trays			
Plumbing	Basin Sinl Urls. Ftns	Toilet	15		/
T 1 01-	DishwasherGarba	sBlr	20		
leat-Stove	Gas	.Coal			
Air	ConditionedIr	cinerators		\mathbf{V}	
	liant—Pipeless			$\mathbf{\Lambda}$	
Finish-	Id. Wd Floors	Hd. Wd.			
C .	Fir	Conc	HO		
Cabinets	allsWain			1	
File- {	oors	-			
ighting-I		Fix.			
Lbrhi	ned ANostuds -	クモラクト		210	
Total A	dditions and Deducti	ons	357	350	1840
Net Additio	ns or Deductions		-350	8	+ 7
	(Est. R	EPRODUCTION	VALUE		1847
Age 55Yrs.		epr. 1-2-3-4-5-6	68/32	96 \$	
	Neighbors	eproduction Val. 1	Minus Depr		591
Remodeled_	Est. Cost	Remode	eling Inc	% \$	
Garage_S	8CDepr. 2%	3% Obsoles	scence		1
Cars	Walls	Out B	ldgs	\$	
Roof	SizexA				
Floor	Cost	Depreciated	Value Garag	e\$_	_
Remarks 4	74x Ave Used - 194	Total B	uilding Valu	ie\$	
-	-				
And the second					



Serial No. Location 9 St. No. Kind of Bld Type 1 2 3 4. Cost \$.% 2 х Class Totals Factor Cu. Ft. Sq. Ft. Dimensions Stories 1518 1 x x 3 3 3 1x x x Fir. Dict Walls Che CI. -1. Gar. Carport 14 x Additions Description of Buildings None _ Conc. Foundation-Stone Ext. Walls Cigs. Wall Insulation-Floors C × Mtl. Roof Type Unoccupied Med. Large Dormers-Small. Large Bays - Small Med. 72 @ 100 Porches-Front. @ Rear @ Porch Mtl. Ra Metal Awnings @ Basement Ent @ Planters 50 Dist 4 1/3 1/4 3/3 3/4 Full_ Flo Cellar Bsmt. oms Fin. Unfin Bamt. Apt. Unfin. Attic Rooms Fin. Tray Class Tub Toilet Sink Basin _ 315 Plumbing Shr. St._ 0. Wtr. Sft Garbage Disp. Dishwash Built-in-Appliances Steam ____ Stkr. Heat Stove H.A Radiant Pipeless Oil Coal Gas Air Cond Hd. Finish- Fir Other Hd. Wd Floor- Fir _ Mantels Cabinets Floors Tile - Walls _ Wainseot Storm Sash- Wood D. ___ S. Metal D. . S. 1 3 Total Additions 1 Current Value Year Built Avg. 6 Commission Adj. 64 10% Age ave age 1949 Bldg. Value enant -Inf. by Neighoor Record - Est. Depr. Col. 1 2 3 4 5 6 30 % Current Value Minus Depr. \$ V Remodel Year Est. Cost Depr. 2% 3% Carport - Factor Garage - Class A Roof Walls Doors Cars Floor 1 Cost Size Age Other Total Building Value 5-1 Ву 19 Appraised

8 - 7 5		JA-48 Serial Number			OF Card Number		
wners Name	0	-				5	
ocation	PARK	CIT	0	PARK	0	10	
ind of Bldg. Kes		to//	1	ARK	A	100	
lass3	Type 1 2 3 4.	Cost \$			x	100 %	
tories Dimensions	Sq. Ft.	Factor		Totals	Totals		
1	692		\$	1043	\$		
1,1	264"						
the Gar. C.P. 12x16	FITDIR [Walls	31K CI	1	268			
Description	of Buildings			Additions		Additions	
		Sills	/				
Foundation—Stone	FRAME						
Ext. Walls	e Mtl	Pat	-				
Roof Type Add		ze					
Bays—Small Med Porches—Front	108						
Porches—Front Rear	30	7. 7	01	21	++		
Rear							
Porch							
I failters		0					
Ext. Base. Entry	60						
Gellar Bsmt 1/4 1/3 1/2 2/	3 % Full	11001					
Bsmt. Gar.	Fin	Pms					
Basement-Apt Rm	s Fin.						
Attic Rooms Fin.	Uniin.	Treate					
Class /	Tub/	Toilet	1	550			
Plumbing Basin	Shr. St	O.T					
Dishwasher _	Garba	ge Disp			+		
Heat-Stove H.A H	A_HW_S	tkr Ele	ec	-			
Oil Gas Coal	Pipeless	_ Radiant					
Air Cond. — Full	Zone						
Finish—Fir Hd.	Wd	Panel					
Floor-FirHd.	Wd (Other			-		
Cabinets M	antels.	_					
Tile-WallsW	ainscot	_ Floors _		-	-		
Storm Sash-Wood D.	; Metal	D S.					
Awnings — Metal	Fiberg	lass					
Awnings — Metal	N						
				-			
Tetal Additions	1			739		-	
Total Additions	vg. 1900 Rep	lacement (Cost	5050	>		
I cui Duni f		solescence					
1100	ge at	j. Bld. Val	110				
Inf. by Neighbor Re	1 Eat	100.00	ue	x.47			
	4.5	w. Factor	50				
Re	eplacement Cost-	-1940 Ba	se		2.		
	epreciation Colu				-		
	40 Base Cost, Le	ss Depreci	ation	-			
Total Value from revers							
	Total	Building	Value	\$	IAN	2 0 100	
		12			I LI IV	NV JUN	

E

