

HISTORIC SITES INVENTORY HISTORIC SITE FORM

PARK CITY MUNICIPAL CORPORATION



IDENTIFICATION

Property Name (if any): Jesse Wiseman House

Address: 1063 Park Avenue

Date of Construction: c. 1916 City, County: Park City, Summit County, Utah

Architect/Builder, if known: unknown

Tax Number: SA-37

Current Owner: Gary and Sharon Bush (H/W jt.)

Legal Description (include acreage): N 15 FT LOT 15 ALL LOT 16 BLK 4 SNYDERS ADDITION TO PARK CITY

M84-328-329 GQC514 NWD343 M21-12 M236-53 826-686 863-446-451 872-625 981-765 1931-1116 1964-

1117; 0.07 AC

STATUS / USE						
Original Use: single dwelling	Current Use: single of	Current Use: single dwelling				
Property Type:	National Register of	Historic Places:	Evaluation:			
Building	Eligible		Landmark Site			
Structure	☐ Ineligible		☐ Significant Site			
Site	Listed, Date:		□Nor	Non Historic		
DOCUMENTATION						
Photographs:	Research Sources:					
☐ Tax Photos	Sanborn Maps	City/ County Histori	ies	Newspapers		
Prints:	tax Card	☐ Personal Interviews		Other:		
Historic	☐ Census Records	Park City Museum				

DESCRIPTION

Architectural S	Style: Hipped roof or "F	yramid" House				
No. Stories: 1						
Number of Associated Structures:		Accessory building	g(s).#	Structure(s). #		
Condition:	Good	Fair	Poor	Uninhabita	able/Ruin	
Location:	Original location	☐ Moved (Date:	original locat	ion:)	
Materials: (De	escribe the visible mate	rials)				
Exterior Walls	: Drop-novelty wood si	ding and trim (unable to	o determine if m	naterials are nev	w, original, or a mix of	
both)						
Foundation: N	lot visible and therefore	e its material cannot be	verified			
Roof: Wood sl	ningle (possibly compo	site?)				
Windows/Doo	rs: Vinyl double hangin	g windows, some pictu	re windows with	n clear transom	s above.	
Wooden doors	s with large upper glazi	ng panel (North elevation	on door is newe	er with oval shap	ped glazing)	
Additions:	Major	Minor	None			
Alterations:	Major	Minor	None			
Describe Add	itions/ Alterations (Date	es):				
Essential Histo	oric Form: Retains		□Do	es Not Retain		

NARRATIVE DESCRIPTION OF PROPERTY

(Briefly describe the property and its setting. Include a verbal description of the location; a general description of the property including the overall shape, number of stories, architectural style, materials, shape of roof; identify and describe any associated structures; identify any known exterior additions and/or alterations.)

1063 Park is a pyramid type house. The pyramid house is one of the three main house types built during the historic Park City mining era, and is the most recent of those three, occurring mostly during the end of that time period. The addition was built to the rear of the house, expanding the house along 11th Avenue. A garage or shed shown on the Sanborn maps was demolished as a result of that addition. An addition occurred sometime after the 1949 tax card drawing, and before the 2006 photograph. The roof was originally hipped but, with the addition, is more complex and sheathed with wood shingles. The house is clad with drop-novelty wood siding, but it is unknown if the material is new or original. The primary façade has two picture windows with transoms, one on the frontmost façade and one in the porch area. The side façade has several vinyl double hung windows. The door is a wood frame and panel door with an upper light and transom window. The porch is inset and the roof covering it is

supported by a square post. The addition also has a porch covered by a shed roof. There is a stacked stone retaining wall along the 11th Avenue side of the house and a stone pathway up to the porch. The house was rehabilitated at some point between 1995 and 2006 returning it to a quality condition. Though the addition was made after the historic period, it was done in a way that complements the original house. The overall form and materiality of the building remains intact and the building retains its historic value.

SIG	N	F	CA	١N	CE

Historic Era:
Settlement & Mining Boom Era (1868-1893)
Mature Mining Era (1894-1930)
☐ Mining Decline & Emergence of Recreation Industry (1931-1962)

Narrative Statement of Significance:

(Briefly describe those characteristics by which this property may be considered historically significant.)

A mortgage was taken out on this property at the end of 1915, making that or 1916 the most likely year of construction. The owner at that time was Jesse Wiseman. Not much information could be found on him, as he appears on no censuses for Park City. A newspaper article mentioned that he managed the Vienna café, which closed in 1915. The property came under the ownership of Joseph Jenkins in 1916.

Joseph Jenkins was the individual from whom the mortgage was originally taken out. The 1920 census lists him as a clerk for the Post Office, and the 1940 census states that he was the proprietor for a lunch room, likely a restaurant of some sort. He owned the property for under a year, and sold it in 1916 to William Simpson.

The house does not appear on the 1920 census, indicating that it was vacant at that time. There is no record of William Simpson living in Park City at this time, and nothing else is known of him. He sold the house in 1925 to William Prudence.

William Prudence appears on the 1930 census, living in this house with his wife Laura and their five children. He worked as a motorman for a silver mine, and also served as a volunteer fireman. His parents were some of the early settlers in Park City. He died in the later part of 1930. His wife retained ownership of the property until 1969. It is currently owned by Gary and Sharon Bush.

REFERENCES

Boutwell, John Mason and Lester Hood Woolsey. *Geology and Ore Deposits of the Park City District, Utah*. White Paper, Department of the Interior, United States Geological Survey. Washington: Government Printing Office, 1912.

Carter, Thomas and Peter Goss. *Utah's Historic Architecture, 1847-1940.* Salt Lake City: Center for Architectural Studies, Graduate School of Architecture, University of Utah and Utah State Historical Society, 1988.

Hampshire, David, Martha Sonntag Bradley and Allen Roberts. *A History of Summit County*. Coalville, UT: Summit County Commission, 1998.

National Register of Historic Places. Park City Main Street Historic District. Park City, Utah, National Register #79002511.

Peterson, Marie Ross and Mary M. Pearson. *Echoes of Yesterday: Summit County Centennial History*. Salt Lake City: Daughters of Utah Pioneers, 1947.

Pieros, Rick. Park City: Past & Present. Park City: self-published, 2011.

Randall, Deborah Lyn. *Park City, Utah: An Architectural History of Mining Town Housing, 1869 to 1907.* Master of Arts thesis, University of Utah, 1985.

Ringholz, Raye Carleson. Diggings and Doings in Park City: Revised and Enlarged. Salt Lake City: Western Epics, 1972.

Ringholz, Raye Carleson and Bea Kummer. Walking Through Historic Park City. Self-published, 1984.

Thompson, George A., and Fraser Buck. *Treasure Mountain Home: Park City Revisited*. Salt Lake City: Dream Garden Press, 1993.

PHOTOS

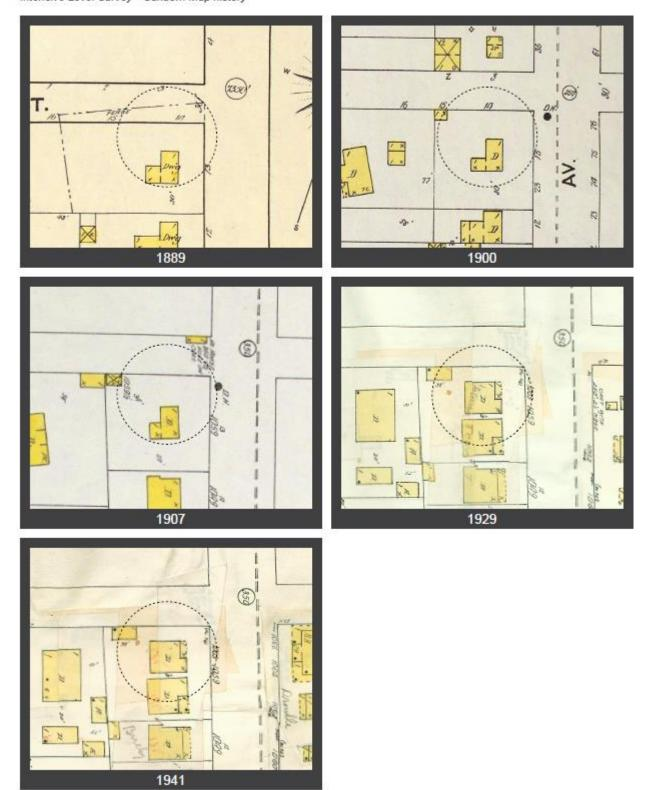
(Provide several clear historical and current photos of the property as well as locational maps indicating the location of the property in relation to streets or other widely recognized features.)

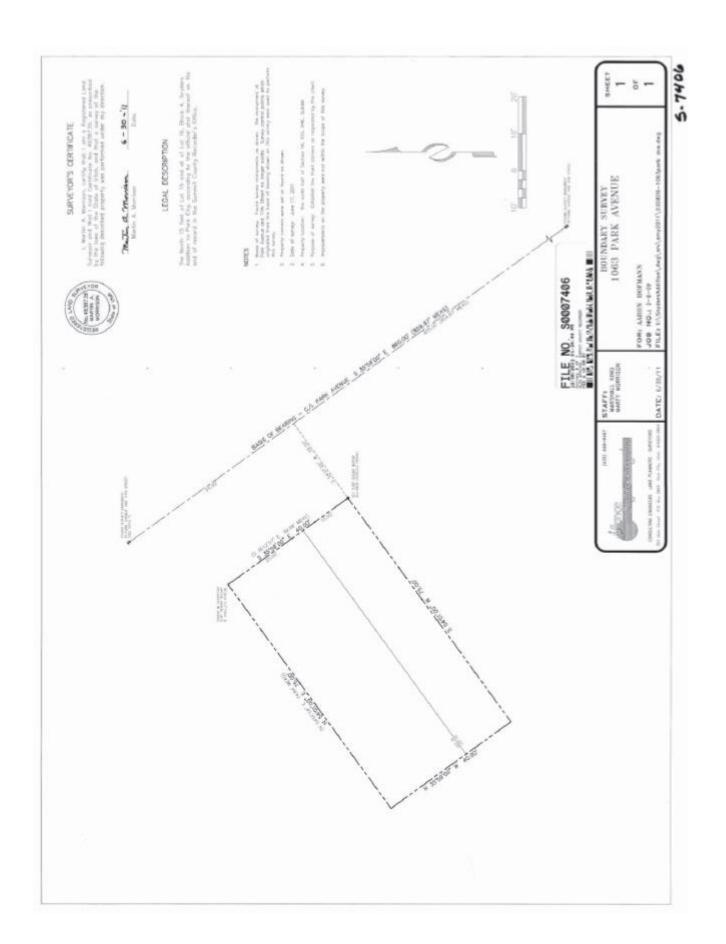




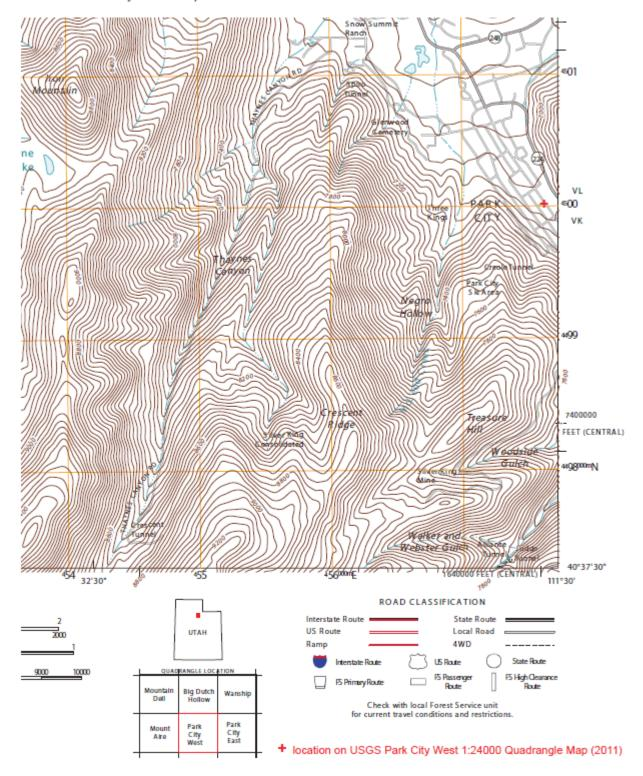


1063 Park Avenue, Park City, Summit County, Utah Intensive Level Survey—Sanborn Map history





1063 Park Avenue, Park City, Summit County, Utah Intensive Level Survey—USGS Map



Researcher:

Philip F. Notarianni

Date:

September 1978

Site No. SU-10-572

Utah State Historical Society Historic Preservation Research Office

Structure/Site Information Form

D. C. COMPANIE	anisanen, rep. 4 kilon Ann Ing. Kun anis belinnab selaminu Land Albanetis ng Hallara anisa		enderval endervalge filder voll ander endervalge verdende de de endervalge de de endervalge de endervalge de e -		D SHIP AND THE SHIP SHIP SHIP SHIP SHIP SHIP SHIP SHIP	T THE PARTY OF THE PARTY OF	PROFESSION STORMS OF STANSACTION SHOWS
IDENTIFICATION EXEM	Street Address:	Plat	SA BI. A	Lot S14-1			
CATI	Name of Structure:	1059 Park Avenue, Pa			Т.	R.	S.
THE	Present Owner:	Louisa and Brent P.	Snow	,,,,,,,,,,,,,,,,,,,,,,,,,,,,,,,,,,,,,,,	UTN	۸:	
IDEN	Owner Address:	P.O. Box, Park City,			Tax	#: SA-36	<u> </u>
2	Original Owner:	unknown	Construction	Date:ca.1904	PRODUCTION AND ARREST LANG.	ition Da	THE PERSONNEL PROPERTY.
AGE/CONDITION/USE	Original Use:	residential					
	Present Use: Standard Single-Family Multi-Family Public Commercial	⅓ Single-Family □ Park □ Vacant □ Multi-Family □ Industrial □ Religious □ Public □ Agricultural □ Other					128
AGE/	Building Condition: Excellent Good Deteriorated	: □ Site □ Ruins	Integrity: Unaltered Minor Alterations Major Alterations			V	
STATUL	Preliminary Evaluat Significant Contributory Not Contributory Intrusion	tion:	ם	nal Register S National Landmark National Register State Register		urce	en e
4	Photography: Date of Slides: June : Views: Front & Side D		Date of Pho Views: Fron	tographs: t □ Side □ Rear □	□ Other □		t in the garbane and the second angular and a garbane
DOCUMENTATION	Research Sources: Abstract of Title Plat Records Plat Map Tax Card & Photo Building Permit Sewer Permit Sanborn Maps	Besearch Sources: Abstract of Title					
	Summit County recor Sanborn maps, Park	erences (books, articles, reco rds. City, Utah, 1889, 19 ember 24, 1950, p. 8-	00, 1907.	ographs and maps, (etc.):		

Architect/Builder:	Unknown			
Building Materials:	Wood	Building Type/Style:	Residential	
Description of physi		e & significant architectural fealterations, ancillary structures, and landscap		

One-story frame dwelling, basically square in shape and having a hip roof. A porch is cut into the northeast corner of the building. Front windows are pricture windows with transoms.

6	Statement of Histori	cal Significance:	entre a medical es estatutaria de la colonida esta estatuta en estatuta en estatuta en estatuta en estatuta en	and the second
	☐ Aboriginal Americans	☐ Communication	☐ Military	☐ Religion
χ.	☐ Agriculture	☐ Conservation	Mining	☐ Science
ORY	☐ Architecture	□ Education	☐ Minority Groups	☐ Socio-Humanitarian
ST	☐ The Arts	□ Exploration/Settlement	☐ Political	□ Transportation
HIS	☐ Commerce	□ Industry	☐ Recreation	964-1 Vision assessed #604655000*******************************

A contributory miner's dwelling, in its frame construction with a hip roof, and also in its history of having been constructed in the mid-1910s representing a somewhat later type of building erected in an expanding Park City.

This lot was also a part of the David C. McLaoughlin holdings in 1883; to W. A. McEmery in 1906. In 1916 a Quit Claim to Joseph E. Jenkins on Lots 14-15-16; with William A. Simpson receiving a Q. C. D. in 1916 on Lot N15-16. Simpson mortgaged land in 1917. In 1925 deeded to Williams [sic] (William) Prudence, and to current owners of record.

TITLE SEARCH FORM

[Obtain information from title abstract books at County Recorder's Office]

Tax Number: SA-37

SA BK4 N15ft. L15, L16) (see historic site form for

complete legal description)

Address: 1063 Park Avenue Park City, UT

Current Owner: Gary & Sharon Bush

(see historic site form for address) Address:

Legal Description (include acreage):

									group]						
COMMENTS	[L1-11, 14-32]	"14,15,16"	"14,15,16"	"14,15,16"	"14,15,16"	"N15ft. 15, 16"		[six person ownership group]	[remaining members of six person ownership group]						
DOLLAR AMOUNT				\$125.00											
TYPE OF DOLLAR TRANSACTION AMOUNT	M	Decree	Q.C.D.	Mtg.	Q.C.D.	Q.C.D.	W.D.	Q.C.D.	W.D.	W.D.	W.D.	W.D.	W.D.		
GRANTEE (BUYER)	David C. McLaughlin	Thomas L. Walden	Jesse Wiseman	Joseph E. Jenkins	Joseph E. Jenkins	William A. Simpson	William Prudence	Alce Brennan, et al	Arbur H., Margaret M. & Gary W. Bush	Gary W. Bush	Gary W. & Sharon P. Bush (tr.)	Park Avenue Property Holdings LLC	Gary & Sharon Bush		
GRANTOR (SELLER)	Geo. G. Snyder	3rd J.D. Court	Thomas L. Walden	Jesse Wiseman & wife	Jesse Wiseman	Joseph E. Jenkins	William A. Simpson	Laura Prudence	Ella Sorensen, et al	Arthur H. & Margaret M. Bush	Gary W. Bush	Gary W. & Sharon P. Bush (tr.)	Park Avenue Property Holdings LLC		
TRANSACTION DATES	4/14/1883	3/18/1915	10/8/1915	10/22/1915	3/31/1916	11/26/1916	5/9/1925	4/24/1969	3/15/1995	7/31/1996	5/23/2008	1/26/2009	1/6/2014		

Researcher: John Ewanowski, CRSA Architecture

Date: 4/22/2014

William Prudence Passes To Final Rest

Another sad death occurred early yesterday morning, when William David Prudence, a life long resident of this

city, answered the summone.

Mr. Prudence had been alling for a week past with an attack of pneumonia, but seemed to be on the improve until yesterday morning, when he woke up his wife telling her he had a severe pain in the chest. She immediately summoned a physician, and as soon as possible, the sufferer was taken to the Miners Hospital, where everything possible was done to save his life, but to no avail.

Deceased was born in Park City on March 26, 1895, the son of Mr. and Mrs. Edward Prudence, who were among the early pioneers of this city. He followed mining the greater part of his life, He always made Park City his home. He was an industrious, steady man, and his sudden demise comes as a crushing blow to his wife and family. For many years past he was an active, dependable member of the Park City Volunteer Fire Department, and was highly esteemed by members of that organization.

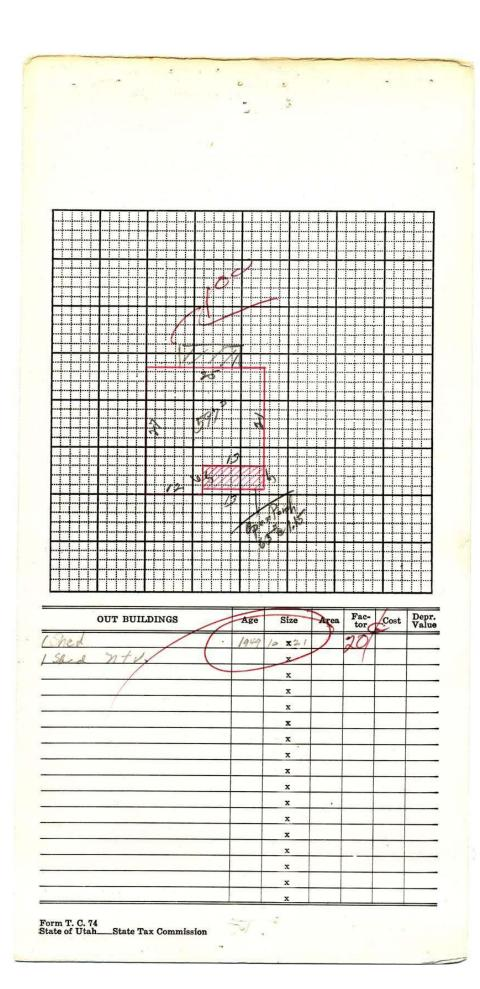
Surviving him are his widow and six children, one brother, George Prudence, of this city, and one sister, Mrs. Ida McLaughlin, of Salt Lake City. To these sorrowing ones sympathy is extended in

their bereavement.

Funeral services will be held at the chapel of the George M. Archer Mortuary, next Sunday afternoon, at 2 o'clock.

Park Record 9/12/1930

wner's Name	A			
wner's Address	1			
ocation				
ind of Building Res		Street No		4
cheduleClass	Туре 1-2-3	4 Cost \$		_ x
Stories Dimensions	Cu. Ft.	Sq. Ft.	Actual Factor	Totals
/ x x		597	s —	\$ 1274
x x			\$	\$
x x			8	\$
14				
01 02 2101	ndition	Add	Deduct	
Description of Building		Auu	104	
oundation-StoneConc	None	-	107	
ext. Walls Brick Tex				
Insulated—FloorsWalls	Clgs.	-		
Roof-Type Hip Ma	0	-		
Oormers—SmallMed		+		
Bays—Small Med.	Lg.	75		
Porches—Front65	@_/./3	10		
Rear	@		40	
Cellar—Basm't—¼ ¼ ½ ¾ ¾ f	ull-floor_No		70	
Basement Apts.—Rooms Fin.				
Attic RoomsFinUn				
BasinSink_	Trays			
UrlsFtns DishwasherGarbag	Shr e Disp	243		
Teat-Stove H. A. Steam_	SBlr			
Air ConditionedInc				
Radiant—Pipeless				
(Hd. Wd	(Hd. Wd			
Finish— Floors—	Fir			
Cabinets Mantels	_			
	scot	-		
Tile— { Floors				
Lighting—Lamp Drops	Fix			
Imbrilined - 4 @ 35			100	
Total Additions and Deductio	ns	320	244	1274
Net Additions or Deductions		-244		+ 76
	PRODUCTION	VALUE	\$	1350
52 Owner	pr. 12-3-4-5-6	in long	7 % \$	
Neighbors	production Val	/		729
	- W	odeling Inc	200	
Remodeled Est. Cost	10074021/	elescence	70	
Garage—S 8CDepr. 2%				
CarsWalls		Bldgs	•	
RoofSizex_A	Aug.	A Walna Carre	*	-
FloorCost	115011113777	ed Value Garas		TI TI
D. Control of the Con	Total	Building Val	ue\$	
Remarks	-			



Planning Department/ Park City Corporation

	Seri	al No	SA 37	5	
D.					
Location 5	ocic 4.2	S.A N15	bot 15-0	211-16	
Kind of Bldg.	112	St. No.		-	ave
Class	3	-	Cost \$/3	03	x %
Stories Di	mensions	Cu. Ft.	Sq. Ft.	Factor	
/ x	x		607		\$ 1303
x			77/		• / 505
x	x				
Gar.—Carport	xFlr.	Walls _	Cl		
	Description of I	Buildings) A	dditions	
Foundation-St	one Cor	nc			
Ext. Walls B	ricktex o	n Siding			~
Insulation-Floo	orsWalls	Clgs	47		7
Roof Type	H16	Mtl.	K		
Dormers-Small	Med	Large	-		1/1
Bays — Small \angle	Med	Large _	- 0/		N
Porches - Front.	$\langle A \rangle$	65 6	1000	65	
Rear	-A/A	65 6	88	52	
Porch	1	@			
Metal Awnings		Mtl. Rail	O .		0
Basement Entr.					//
Planters		14			W
Cellar-Bsmt.	1/4 1/2 1/2 3/4 Fu	Floor_	1		13
Bsmt. Apt.	Rooms Fin.	Unfin.	/		
Attic Rooms Fin	A	_Unfin.			
Clas					/
	in Sink			260	, ~
Wtr	r. Sftr Sh hwasher			/	
Commence of the Commence of th	ces	Garbage Disj	100	-	A
	H.A Steam	C+L.	PI- XI	/	à
	Coal P				Jo
Air Cond.		Theress K	agiant	/	K
Finish— Fir		1	0		200
Floor— Fir		Other	Dr.		CH,
Cabinets		2 y winer	QV.		19
Tile - Walls	11/11/11	Floors	0		14
	ood D S				
-					
		1			
Total Additions			3	77	
Year Built	Avg.	Current V	alue		\$ 1680
	Age 7		on Adj. Obs	10%	168
	-Tenant - oor - Record - Est.	Blds	g. Value	/-	15/2
Remodel Year		Depr. Col.		45%	- / // X
Garage - Class _	EstCost		alue Minus Dep	r.	\$ 680
CarsFlo	/		— Factor Doors		
Sizex	Age	Cost		-	
Other Se X	Cover	1 0000	x	%	.64
	-	Total	al Building Val	110	2 2
-	5 5	-10	17	ue	In a second
Appraised	7 - 2 -	1928	By 1602	and the same	- Carte to Street

