

## HISTORIC SITES INVENTORY HISTORIC SITE FORM

PARK CITY MUNICIPAL CORPORATION



## **IDENTIFICATION**

Property Name (if any): E.P. Hatch House

Address: 923 Park Avenue

Date of Construction: c. 1885

Architect/Builder, if known: unknown

Current Owner: Cynthia P. Key (trustee)

City, County: Park City, Summit County, Utah Tax Number: SA-13

Legal Description (include acreage): LOT 6 & N 8 FT LOT 5 BLK 3 SNYDERS ADDITION ALSO: THE E'LY 18.75 FT OF THE N'LY 8.0 FT OF LOT 28 BLK 3 SNYDERS ADDITION TO PARK CITY BAL 0.06 AC VWD-135-224 M103-8 M108-66 M140-276 M165-129-130 1750-1185 1752-799 2131-885 CYNTHIA P KEY TRUSTEE OF THE CYNTHIA P KEY REVOCABLE TRUST 2131-885

## STATUS / USE

Original Use: single dwelling	Current Use: single d	welling		
Property Type:	National Register of I	Historic Places:	Evaluation:	
Building	Eligible		Landmark Site	
Structure	Ineligible		Significant Site	
Site	Listed, Date:		Non Historic	
DOCUMENTATION				
Photographs:	Research Sources:			
Tax Photos	Sanborn Maps	City/ County Histor	es Newspapers	
Prints:	tax Card	Personal Interviews	Other:	
Historic	Census Records	Park City Museum		

## DESCRIPTION

Architectural S	tyle: Gable front				
No. Stories: 1.	5				
Number of Ass	ociated Structures:	Accessory building	(s). #	Structure(s	). #
Condition:	Good	Fair	Poor	Uninhabital	ole/Ruin
Location:	Original location	Moved (Date:	,original location	on:	)
Materials: (Des	scribe the visible mater	ials)			
Exterior Walls:	Drop-novelty wood sid	ding and trim			
Foundation: No	ot visible and therefore	its materials cannot be	verified		
Roof: Metal					
Windows/Door	s: Upper window is do	uble hung two-over-two	with a wood fra	ame. Two lower	front elevation
windows on po	orch are three horizonta	al panes within wood fra	ames (mid-20th	century replace	ements of double
hung windows	seen in tax photo).				
Additions:	Major	Minor	None		
Alterations:	Major	Minor	None		
Describe Addit	ions/ Alterations (Date	s):			
Essential Histo	ric Form: 🗖 Retains			es Not Retain	

## NARRATIVE DESCRIPTION OF PROPERTY

(Briefly describe the property and its setting. Include a verbal description of the location; a general description of the property including the overall shape, number of stories, architectural style, materials, shape of roof; identify and describe any associated structures; identify any known exterior additions and/or alterations.)

923 Park is a front gable type house that has undergone alterations. Though the gable-front house type is not one of the main three house types built during the historic Park City mining era, it was not uncommon during that time period. The gable roof is sheathed with standing seam metal which replaced the shingle roof shown in the c. 1940 tax photo. The walls are clad with drop-novelty wood siding which appears original. The windows have undergone the most changes. The two front porch windows are horizontally oriented; three paned fixed windows, but were originally vertically oriented two-over-two double hung sash windows. The window in the gable has always been a two-over-two double hung sash window. The porch is covered by a hipped roof supported by lathe turned wood

posts that have decorative brackets. There is a simple wood balustrade stretching between the piers. The porch is entered from the left side with stairs leading up to it. The foundation is obscured by the siding and remains unverified, but it is noted as being concrete on the 1968 tax card. The site is small, without much landscaping. The alterations to the windows have affected key elements of the historic period and diminished the houses association with the past, yet the overall form and materiality of the building remains intact and the building retains its historic value.

## SIGNIFICANCE

Historic Era:

 Settlement & Mining Boom Era (1868-1893)

 Mature Mining Era (1894-1930)

 Mining Decline & Emergence of Recreation Industry (1931-1962)

Narrative Statement of Significance:

(Briefly describe those characteristics by which this property may be considered historically significant.)

This house appears on the 1889 Sanborn Insurance map, which makes it difficult to determine its exact date of construction, as that was the first of those maps in this area. The title history shows that a mortgage was taken out by E.P. Hatch in 1885, making that the most likely year of construction. No information could be found on E.P. Hatch. The next owner of the house was John Rogers, who purchased in 1893. It seems likely that the house was rented out at this time, as a 1900 census shows the family of John Rogers living in Salt Lake after his death, though the property stayed in their hands until 1907, when it was sold to G.W. Mortensen.

No information could be found on G.W. Mortensen. The 1910 census shows that the house was rented by Alfred and Jane Carlile, and their three children. Alfred worked in a concentrating mill, but nothing else is known of him or his family. In 1920 the house was rented by J.P. Meaney, his wife Margaret, and their daughter Eleanor. J.P. Meaney was born in Ireland, and immigrated to the U.S. in 1907. He worked as a stationery engineer for a mine, but nothing else is known of him.

The 1930 census states that the property was owned by Charles Hines in that year, but that name does not appear on the title history. Charles was a miner, and he lived in this house with his wife Mary and their five children. The property was decreed to Hannah Mortensen in 1936, though the reasons for this are unknown. It is also unknown if Hannah Mortensen was of any relation to G.W. Mortensen. No information could be found on Hannah Mortensen or her husband Edwin. They sold the house to Jessie Reseigh in 1938.

Jessie Reseigh appears on the 1930 census for Park City, living at that time on Woodside Avenue. It appears that she used the house as an income property or allowed her children to live there, as it was rented at the time of the 1940 census by Clifford and Ralph Reseigh and their families. Clifford and Ralph both worked for mines. Jessie Reseigh died in 1940, at which point the property transferred to Ralph and his wife Clara. The property has changed hands several times since the historic period, and is currently owned by Cynthia Key.

### REFERENCES

Boutwell, John Mason and Lester Hood Woolsey. *Geology and Ore Deposits of the Park City District, Utah.* White Paper, Department of the Interior, United States Geological Survey. Washington: Government Printing Office, 1912.

Carter, Thomas and Peter Goss. *Utah's Historic Architecture, 1847-1940.* Salt Lake City: Center for Architectural Studies, Graduate School of Architecture, University of Utah and Utah State Historical Society, 1988.

Hampshire, David, Martha Sonntag Bradley and Allen Roberts. A History of Summit County. Coalville, UT: Summit County Commission, 1998.

National Register of Historic Places. Park City Main Street Historic District. Park City, Utah, National Register #79002511.

Peterson, Marie Ross and Mary M. Pearson. *Echoes of Yesterday: Summit County Centennial History*. Salt Lake City: Daughters of Utah Pioneers, 1947.

Pieros, Rick. Park City: Past & Present. Park City: self-published, 2011.

Randall, Deborah Lyn. Park City, Utah: An Architectural History of Mining Town Housing, 1869 to 1907. Master of Arts thesis, University of Utah, 1985.

Ringholz, Raye Carleson. *Diggings and Doings in Park City: Revised and Enlarged*. Salt Lake City: Western Epics, 1972. Ringholz, Raye Carleson and Bea Kummer. *Walking Through Historic Park City*. Self-published, 1984.

Thompson, George A., and Fraser Buck. *Treasure Mountain Home: Park City Revisited*. Salt Lake City: Dream Garden Press, 1993.

(Provide several clear historical and current photos of the property as well as locational maps indicating the location of the property in relation to streets or other widely recognized features.)

923 Park Avenue, Park City, Summit County, Utah

Intensive Level Survey—Biographical and Historical Research Materials



Tax photo c. 1940



Date unknown







923 Park Avenue. Northeast oblique. November 2013.



923 Park Avenue. East elevation. November 2013.

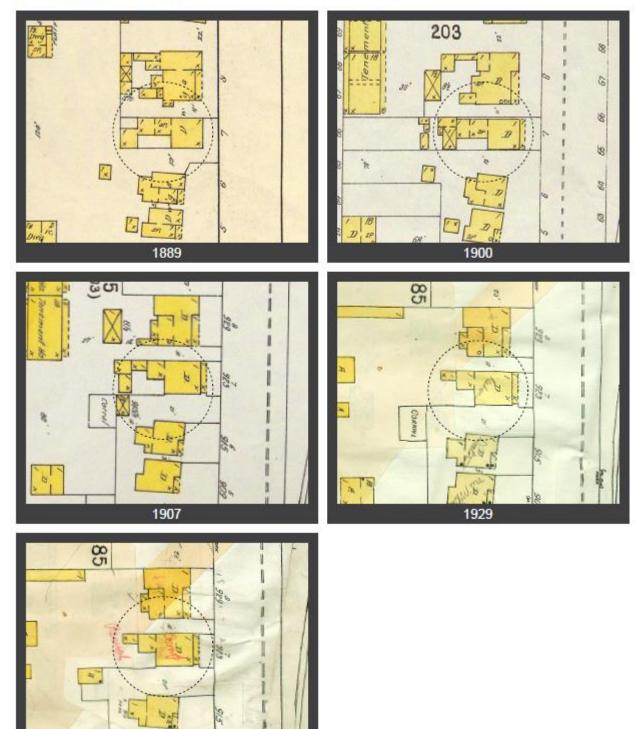


923 Park Avenue. Southeast oblique. November 2013.

9


923 Park Avenue, Park City, Summit County, Utah

Intensive Level Survey—Sanborn Map history



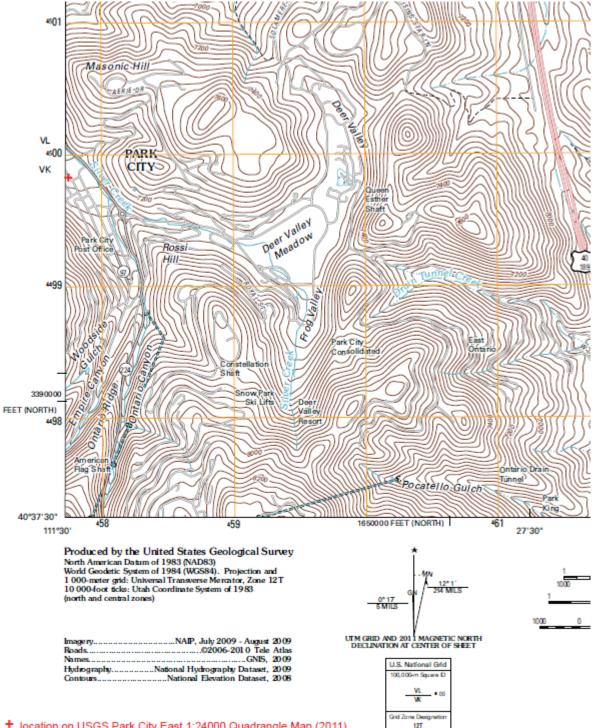
1 50

1941



### 923 Park Avenue, Park City, Summit County, Utah

Intensive Level Survey-USGS Map



+ location on USGS Park City East 1:24000 Quadrangle Map (2011)

- 11

Researcher: Date:

Philip F. Notarianni September,1978

Site No.	SU-10-587
Site NO	

## Utah State Historical Society Historic Preservation Research Office Structure/Site Information Form

IDENTIFICATION	Street Asla			₩₩₩. \$1956-1969-1966-1966-1969-1999-1999-1990-1990
TIO	Street Address:	923 Park Ave.		Plat <sub>SA</sub> Bl. 3 Lot 60 &
FIC/	Name of Structure:	6		T. R. S.
NTII	Present Owner:	Edwin K. Marzec,	et.al.	UTM:
	Owner Address:	1060 9th St. #4,	Santa Maria (M. actor	 Tax #:
2	Original Owner:	the second se	Construction Data	SA-13
	Original Use:	residential	els: @18	89 Demolition Date:
AGE/CONDITION/USE	Present Use: Single-Family Multi-Family Public Commercial	Park     Industrial     Agricultural	<ul> <li>Vacant</li> <li>Religious</li> <li>Other</li> </ul>	Occupants:
AGE/	Building Condition: Excellent Good Deteriorated	□ Site □ Ruins	Integrity: □ Unaltered ☑ Minor Alterations □ Major Alterations	
STATUS	Preliminary Evaluation Significant Contributory Not Contributory Intrusion		Final Register S <ul> <li>National Landmark</li> <li>National Register</li> </ul>	tatus: District Multi-Resource Thematic
A. NO	Photography: Date of Slides: 7/78 Views: Front Side D Rear	□ Other □	Date of Photographs:	
ATIC	Research Sources:		Views: Front 🗆 Side 🗆 Rear 🗆	Other
DOCUMENTATION	□ Abstract of Title 1 Plat Records 1 Plat Map 1 Tax Card & Photo 1 Building Permit 2 Sewer Permit 1 Sanborn Maps 1889,1900 1907.	<ul> <li>City Directories</li> <li>Biographical Encyclop</li> <li>Obituary Index</li> <li>County &amp; City Historie</li> <li>Personal Interviews</li> <li>Newspapers</li> <li>Utah State Historical S</li> </ul>	s DSU Constantigues BYU Library USU Library DSU Library	ves Society

Bibliographical References (books, articles, records, interviews, old photographs and maps, etc.):

Summit County Records.

акснітестике 📞

### Architect/Builder:

Building Materials: wood

Building Type/Style: residential

Description of physical appearance & significant architectural features: (Include additions, alterations, ancillary structures, and landscaping if applicable)

One-and-a-half story frame structure with a gable roof. The rectangular,-shaped home has an entry on the last gable end, consisting of a central entrance flanked by two window openings (now altered), and a porch with ornamental wood supports. The attic window remains double-hung frame.

Sanborn Maps show only a one-story structure; but the building shown has the exact same floor plan; thus, considered to be the same dwelling.

#### Statement of Historical Significance: □ Communication D Military Religion D Aboriginal Americans Mining □ Science Conservation HISTORY C Agriculture Socio-Humanitarian □ Architecture Education □ Minority Groups Exploration/Settlement Political Transportation The Arts □ Industry Recreation D Commerce

A mining town dwelling, constructed of wood with a simple gable roof and ornate porch posts, that adds to the texture of the rest of Park City's residential area.

David C. McLaughlin, entrepreneur, owned this property as part of his large land holdings in the area in the 1880's. Lot 6 to John H. Rogers 1893, with the name of Elbridge P. Hatch also associated with the lot. Margaretta V. Rogers decreed the land in 1897; and G.W. Mortenson, in 1907, (also G.A. Mortensen). Mortensen owned the property but it was put up for tax sale in 1931. In 1938 a quick claim deed to Edwin C. Mortensen, and in the same year a Warranty Deed to Jessie M. Reseigh. No other transactions appear, with present owner listed on the tax card. TITLE SEARCH FORM

[Obtain information from title abstract books at County Recorder's Office] Tax Number: SA-13

Legal Description (include acreage): SA BK3 L6, N8ft. L5) (see historic site form for complete legal description)

City: Park City, UT Current Owner: Cynthia P. Key (trustee) Address: (see historic site form for addre

Address: 923 Park Avenue

Address: (≪	(see historic site form for address)	()			
TRANSACTION DATES	GRANTOR (SELLER)	GRANTEE (BUYER)	TYPE OF TRANSACTION	DOLLAR	COMMENTS
11/14/1883	Geo. G. Snyder	David C. MdLaughlin			[L5-6, 11-22, 27-29]
9/16/1885	E.P. & Margaret M. Hatch	John H. Rogers	Mortgage	\$400.00	"6"
11/4/1893	E.P. Hatch	John H. Rogers	M		"6"
7/29/1897	Third Dist Court Summit Co	Margaretta V. Rogers	Decree		
10/7/1907	Margaretta V. Rogers	G.W. Morteson	W.D.		"6, 27, N1/2 28"
8/26/1936	3rd Jud. Dis Court	Hannah Mortensen	Decree		"N8ft. 5, 6, 27"
10/8/1936	Hannah Mortensen	Edwin C. Mortenson	W.D.		"N8ft. 5, 6, 27"
8/11/1938	Edwin C. Mortenson, et ux	Jessie M. Reseigh	W.D.		"N8ft. 5, 6, 27"
12/20/1954	Ralph R. & Clara E. Reseigh	Carl D. Harper	W.D.		"N8ft. 5, 6, 27"
12/20/1954	Carl D. & Mae Harper	New Park Mining Co.	W.D.		"N8ft. 5, 6, 27"
7/15/1957	New Park Mining Co.	Susie L. Culien & Elien Jane Roach	W.D.		"N8ft. 5, 6"
10/15/1977	Ellen Jane Roach, et al	E.K. & Z.A. Marzec & D. Bodner	W.D.		[90% and 10% interest, respectively]
8/6/1980	David & Janet Bodner	Edwin K. & Zelda A. Marzec	Individual Q.C.D.		[10% int.]
11/10/2005	Edwin K. & Zelda A. Marzec	Cynthia Key	W.D.		
Researcher: John F	Researcher: John Ewanowski CRSA Architecture		Date: 4/21/2014		

Date: 4/21/2014

Researcher: John Ewanowski, CRSA Architecture

# Mrs. Jessie Reseigh

At a Salt Lake hospital last Tuesday afternoon, Mrs. Jessie M. Clark Reseigh, a well known and beloved resident of this community for the past eighteen years, and mother of our mayor, Earl Reseigh, sank into her final sleep, following an operation for ear trouble, an aliment with which she was afflicted for many years. She had been in the hospital for two weeks.

Mrs. Reseigh was a devoted mother, a genial neighbor and a dependable friend, and her passing on will be mourned by the many who held her in high esteem because of her friendliness and pleasing personality. She was an active member of the Ladles of the Maccabees and Neighbors of Woodcraft, and always interested in business and civic affairs of our community

Deceased was born in Colorado on August 21, 1963. On May 27, 1900, she was married to Mr. Reseigh in Leadville, Colorado, and in 1922 the family moved to Park City, which have been their home since that time. Mr. Reseigh died in this city on May 5, 1938.

Surviving are six children, three sons and three daughters: Mayor Earl Reseigh, Clifford J., and Ralph Reseigh; Miss Ruth Reseigh, Mrs. Mildred Nelson and Mrs. Jessie Jones, all of Park City; two sisters and one brother, Mrs. Lily Kent of Montara, California; Mrs. Hazel Harris of Trinidad, Colorado, and Lee A. Clark, of Pueblo, Colorado.

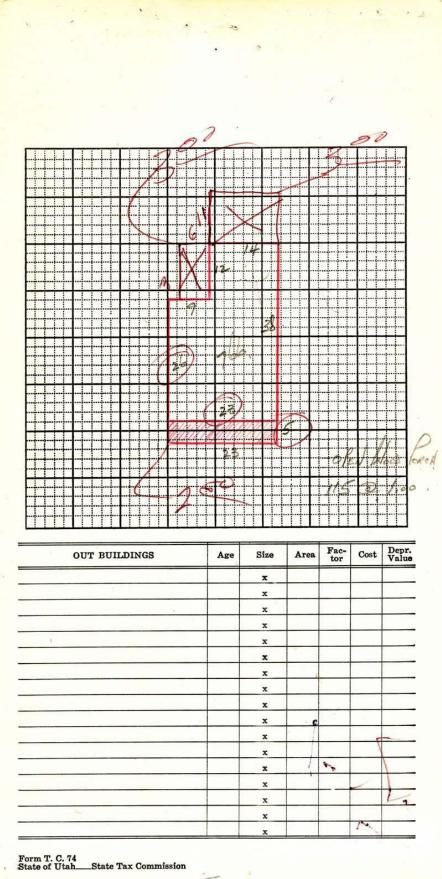
Funeral services will be held at the Community Church tomorrow, at 1:30 p. m., Rev. E. White, officiating. Body may be viewed at the family home, 933 Park Avenue, until time of funeral. Interment will be in Mount Olivet cemetery, Salt Lake City, under direction of Mortician Geo. M. Archer,

#### STORES TO CLOSE

As a token of respect and sympathy for Mayor Reseigh, all business houses will close tomorrow, Friday, from 1 to 3 p. m.

Park Record 2/29/1940

	3	•		
wner's Name				
wner's Address				
location		Street M.		
Kind of Building	3	Street No		X of
ScheduleClass	Type : Cu. Fi	2 1 1 1 1 1 1 1 1 1 1 1 1 1 1 1 1 1 1 1	Actual	X Totals
Stories Dimensions	Cu. F		Factor	118
/ x x		766	*	\$ 140
x x			\$	\$
x x	<u> </u>		\$	\$
No. of Rooms 4C Ball	_Condition	600	0	
Description of Bu	ilding 🙀	Add	Deduct	
Foundation-StoneConc.	None 4		1122	
Ext. Walls	1			
Insulated—FloorsV	VallsClgs			
Roof-Type_ GAB	Mat. TH	6		
Dormers—SmallMed	Lg.	/		
Bays—SmallMed	Lg.			
Porches—Front	115 @ //	100 115		
Rear			/	
Cellar-Basm't-14 1/2 1/2 3/3	% full-floor_	-	40	
Basement AptsRooms Fin.		1		
Attic RoomsFin	Unfin	26.7.		
(Class / 7	ubTrays	7		
	tnsShr	= 350		
Heat-Stove H. A. Stean	m S. Blr.			
OilGas	Coal			
Air Conditioned	_Incinerators			
Radiant-Pipeless	(Hd. Wd			
Finish- {Hd. Wd. Floo	rs- {Fir_6	11	23	
Fir/	Conc	40		
	ntels			
Tile- {	lainscot			
Floors Lighting—LampDrops	Fix.			
Lighting-LampDrops.	FIX.			
WOOD LINED.			100	
Powy CIACO			Λ	0
	1	172	285	140.
Total Additions and Ded	ictions	285	-	+ 48
Net Additions or Deductions		607		101
Est.	REPRODUCT	ION VALUE	\$	171
Age Yrs. by Owner Tenant	Depr. 1-2-8-4	-5-6	29_% \$	
Neighbors Records	Reproduction	Val. Minus Dep	r\$	160
RemodeledEst. Cos	t I	Remodeling Inc	% \$	
Garage-S 8Depr.	2% 8% (	Obsolescence		
CarsWalls	(	Out Bldgs	\$	
RoofSizex_	Age			
FloorCost	Depree	ciated Value Gar	age\$	
Remarks	Т	otal Building Va	alue\$	
			-	
			1	
			-1	



Se	rial No.	A.13.		an an Signa
	•			
Ri i -		· ·		
Location Jock 3	SA. Pth	0+5- A11	- Lot 6-	+ 27
Kind of Bldg	St. No.		arkav	18
Class	_ Type 1 2 3 4.	Cost \$	48	x
Stories Dimensions	Cu. Ft.	Sq. Ft.	Factor	Totals
<u>/ x x</u>		766		\$ 1548
x x				
<u> </u>			-	
GarCarport x Fl		Cl	_	
Description o		4	Additions	
Foundation-Stone( Ext. Watts_USB Shake	Conc			-
		1	11	
Insulation—FloorsWal Roof TypeAb	//		6/	
	_MilPat		0	
Dormers-Small Med Bays - Small Med				
Porches - Front Med		100/	115	
Rear			115	
Porch				
	_Mtl. Raif			
Basement Entr.				
Planters		1		
Cellar-Bsmt 1/4 1/3 1/2 7/3 3/4 1			50	
Bamt. Apt Rooms Fin				
Attic Rooms Fin. 2	Unfin.		350	
Class _24 Tu	bTra	ys		· · · · · · · · · · · · · · · · · · ·
Plumbing Basin Sin			350	
Wtr. Sftr Dishwasher				
Built-in-Appliances	Garbage Disj	p		
Heat-Stove H.A Ste	m Stla	PI		
Oil Gas Coal				
Air Cond.	ipeless	adiant		
Finish- Fir Hd. We				
Floor-Fir Hd. Wd				
Cabinets Mantels _	and the second se			
Tile – WallsWainseo		5		
Storm Sash- Wood D. H. S. :			-	
		2.04		
Total Additions		0	126	1
Year Built 57 Avg.	Current			\$2474
Age 2	7 Commissi	on Adj.	%	
Inf. by {Owper - Tenant - Neighbor - Record - E	st. Bld	and the second se	0	
Remodel Year Est. Cost	Depr. Col	123456 Value Minus D		· nuth
	2% 3% Carpor			\$ 142
/	lls Roof			
	Cost			
Other		· · · · ·	~~~~~~~~~~~~~~~~~~~~~~~~~~~~~~~~~~~~~~~	* .
	To	tal Building V	alue	\$
Appraised 5-6-		By 302		11 7-1 - 0

¥ .	4 <u>18</u>	SA Serial N	13 Number		Card Number
Owners ]	Name		9		
Location		TARK		TY	
Kind of	Bldg. Res	St. 1	No. 92	3 PARK	All
Class	3	Type 1 2/3/4	Cost \$	340	9 x104
Stories	Dimensions	Sq. Ft.	Factor	Totals	Totals
1		766		3-1	
	x x	100	1	\$ 356.	<u> </u>
	x x				_
	x x	1		L	
Att. Gar.	and the second s	Flr Walls_	Cl		
	Description	of Buildings		Additions	Additions
Foundati	on-Stone	Conc	Sills		
Ext. Wal	lsB	That	e,		
Roof Typ	e gable	Mtl.	at		
Dormers-	-Small Me	d Larg	e		
Bays-Sn	nall Med _	Large _			
Porches-	-Front	11	502	288	
Rear	2-	226	030	° 678	202
					1
Planters.					10
Ext Base	Entry		0		13
Collar Be	mt. — ¼ ¼ ½ ½	8. Full	loor Fh	0 60	
111 12/22	nic. — 74 73 72 73	74 FUIL F	1001 _		0
	-Apt Rms.	D" D			1
	ms Fin.			37.5	
Attic Roo		Unfin		212	
Plumbing	Basin	Sink To Shr. St	oilet/		///
Heat_Sto	ve H.A FA				1
	_ GasCoal			- 23 3	-9
					2
	— Full 'ir Hd. Wd				Gene
		1			2
	r Hd. Wo		er		Ó
	Mante		25		09
Tile-Wa	llsWains	CL-2	loors	55	K
Storm Sa	sh-Wood D. <u>/</u> S	; Métal D.	S		
Awnings	— Metal	Fiberglass			
Total Add	72 1 1			2339	1
Year Bui	It. 1901 Avg. 1	. Replacer	nent Cost	590:	2
	Age	2. Obsolesc	ence		
	Owner Tenant	Adj. Bld	. Value		
Inf. by	Neighbor - Record -	- Est. Conv. Fa		x.47	
	Replace	ment Cost-194			
		ation Column 1		6	
		se Cost, Less De			
Total Val	ue from reverse side		preciation		
Local Vall	at from reverse side				
		Total Build	157.0	10	
Appraised	10-1	8 19 6	P By 1	5F1	0 2000
Appraised	0		By	1009F-2	9 1968

