

HISTORIC SITES INVENTORY HISTORIC SITE FORM

PARK CITY MUNICIPAL CORPORATION



IDENTIFICATION

Property Name (if any): Kimball Boarding House

Address: 801 Park Avenue

Date of Construction: c. 1885 City, County: Park City, Summit County, Utah

Architect/Builder, if known: unknown

Tax Number: PRKWDP-801-AM

Current Owner: Gravel Farms Racing LLC

Legal Description (include acreage): UNIT 801 PARKWOOD PLACE CONDOMINIUMS AMENDED; ACCORDING

TO THE OFFICIAL PLAT ON FILE IN THE SUMMIT COUNTY RECORDERS OFFICE CONT 4285.69 SQ FT

TOGETHER WITH AN UND 12.5% INT IN THE COMMON AREA 1992-1699

STATUS / USE		
Original Use: multiple	dwelling Current Use: single dwelling	ıg
Property Type:	National Register of Histor	ric Places: Evaluation:
Building	☐ Eligible	☐ Landmark Site
Structure	Ineligible	Significant Site
Site	☐ Listed, Date:	☐ Non Historic
DOCUMENTATION		
Photographs:	Research Sources:	
Tax Photos	Sanborn Maps C	City/ County Histories Newspapers
Prints:	tax Card	Personal Interviews Other:
Historic	Census Records P	Park City Museum

DESCRIPTION

Architectural	Style: Other residential	type		
No. Stories: 2	2			
Number of As	ssociated Structures:	☐ Accessory building	y(s).#	Structure(s). #
Condition:	Good	Fair	Poor	Uninhabitable/Ruin
Location:	Original location	☐ Moved (Date:	original locati	ion:)
Materials: (De	escribe the visible mate	rials)		
Exterior Walls	s: Drop siding			
Foundation: (Concrete			
Roof: Gable r	oof form - no sheathing			
Windows/Dod	ors: Vertically oriented w	vindow openings, windo	ows missing	
Additions:	Major	Minor	None	
Alterations:	Major	Minor	None	
Describe Add	ditions/ Alterations (Date	es):		
Essential Hist	toric Form: Retains		□ Doe	es Not Retain

NARRATIVE DESCRIPTION OF PROPERTY

(Briefly describe the property and its setting. Include a verbal description of the location; a general description of the property including the overall shape, number of stories, architectural style, materials, shape of roof; identify and describe any associated structures; identify any known exterior additions and/or alterations.)

801 Park was originally a rectangular block boarding house that has undergone many additions and alterations. Though the rectangular block was not one of the main three house types built during the historic Park City mining era, it was still common during that time period. The house has been moved from the southwest corner of the parcel to the southeast corner and rotated 90 degrees. It has also been connected to a large development to the west of the building. The side gable roof is sheathed with standing seam metal and has a brick chimney placed in the corner. The walls are clad with drop-novelty wood siding. A shed roofed porch has been built on the west façade, with square posts and a simple balustrade. A concrete stair and ramp lead to the porch from the sidewalk. The windows are all one-over-one double hung sash windows placed across the façades. There is a stair leading down below grade on the north side of the building indicating that a lower level may have been added as well. The sequence of additions and the relocation of the building to a new site have diminished its historic value.

SIGNIFICANCE

Historic Era:

Settlement & Mining Boom Era (1868-1893)

Mature Mining Era (1894-1930)

Mining Decline & Emergence of Recreation Industry (1931-1962)

Narrative Statement of Significance:

(Briefly describe those characteristics by which this property may be considered historically significant.)

The history of the Kimball Boarding House was detailed in a 2006 Historic Site Form as follows:

"The Kimball Brothers Boarding House was built by Robert Taylor and Burton Shipley Kimball in the 1880s as a stop for the passengers on their stage line. The stepbrothers were given the Salt Lake City to Park City stage line by their father, the stagecoach entrepreneur, William Kimball, in 1883. They renamed the business the Kimball Brothers Pioneer Stage Line and used their livery stable on Heber Avenue (now the site of the Kimball Art Center) for their base of operations. The boarding house had ten rooms, a kitchen, and a bathroom for use by their passengers and employees.

The arrival of the Utah Central Railroad from Salt Lake City via Parley's Canyon led to the end of the stage line in 1890. The use of the building was adapted to house passengers on the railroad and was renamed the Utah Hotel. Its location was convenient, across the street from the passenger depot for people arriving in Park City from Salt Lake City.

The Kimball Brothers Boarding House was one of the largest remaining commercial structures from the 1880s mining boom in Park City and a survivor of the Great Fire of 1898 that destroyed most of the commercial structures in Park City. At the time of the 1898 fires, it was owned by Mrs. G.A. Kimball of Salt Lake City and was valued at \$4,000. It was itself damaged by a second fire in June of 1898 and later that year reopened as the Kimball House, managed by Mrs. Lambert and her son. The Park Record noted that it was "newly painted, papered and furnished throughout and all accommodations will be first class." Mrs. Lambert was known for her success in running the hotel at Brighton the previous season. The Kimball

House offered a full range of service; hotel accommodations, single meals, board and room or board without room.

W.R. Jefford purchased the Utah House property from the Ed Kimball estate in 1921 and made it his family residence. Jefford was a justice of the peace in Park City as well as a contractor in 1918-9.7 Jeffords sold in 1928 to Clift Daniels. Ownership passed to Elmer Maxwell in 1936 and he held it until 1954. Albert J. Frantz, a mayor of Park City in the 1940s, had title from 1954-61 and Gary J. and Charlotte W. Frantz held it before it was purchased by the present owner, David Belz.

The structure was condemned and tenants evicted in 1991. It has remained vacant until it was demolished while being moved to another location on the lot in the summer of 2006."

REFERENCES

Boutwell, John Mason and Lester Hood Woolsey. *Geology and Ore Deposits of the Park City District, Utah*. White Paper, Department of the Interior, United States Geological Survey. Washington: Government Printing Office, 1912.

Carter, Thomas and Peter Goss. *Utah's Historic Architecture, 1847-1940*. Salt Lake City: Center for Architectural Studies, Graduate School of Architecture, University of Utah and Utah State Historical Society, 1988.

Hampshire, David, Martha Sonntag Bradley and Allen Roberts. *A History of Summit County*. Coalville, UT: Summit County Commission, 1998.

National Register of Historic Places. Park City Main Street Historic District. Park City, Utah, National Register #79002511. Peterson, Marie Ross and Mary M. Pearson. *Echoes of Yesterday: Summit County Centennial History*. Salt Lake City: Daughters of Utah Pioneers, 1947.

Pieros, Rick. Park City: Past & Present. Park City: self-published, 2011.

Randall, Deborah Lyn. *Park City, Utah: An Architectural History of Mining Town Housing, 1869 to 1907.* Master of Arts thesis, University of Utah, 1985.

Ringholz, Raye Carleson. *Diggings and Doings in Park City: Revised and Enlarged*. Salt Lake City: Western Epics, 1972. Ringholz, Raye Carleson and Bea Kummer. *Walking Through Historic Park City*. Self-published, 1984.


Thompson, George A., and Fraser Buck. *Treasure Mountain Home: Park City Revisited*. Salt Lake City: Dream Garden Press, 1993.

(Provide several clear historical and current photos of the property as well as locational maps indicating the location of the property in relation to streets or other widely recognized features.)

801 Park Avenue, Park City, Summit County, Utah Intensive Level Survey—Biographical and Historical Research Materials



Tax photo c. 1940











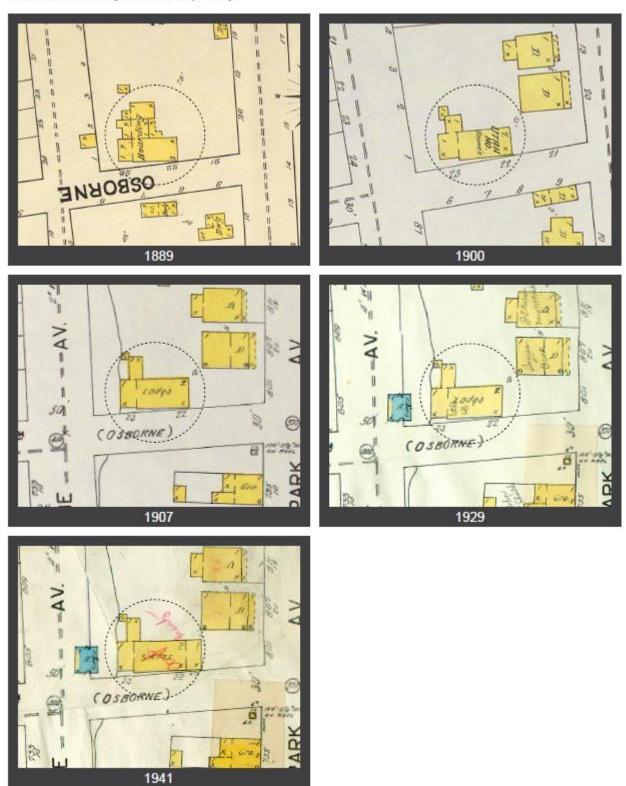


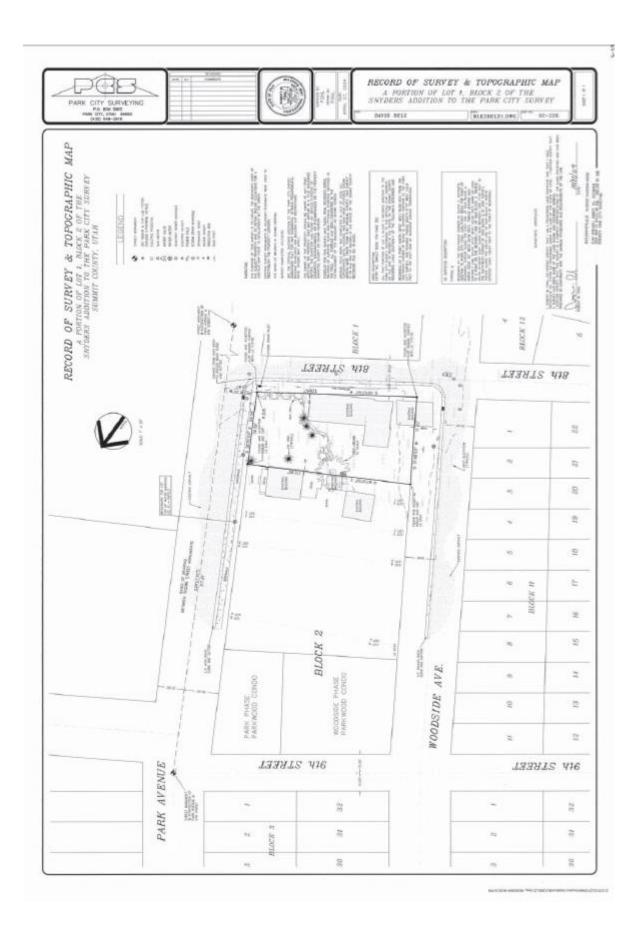




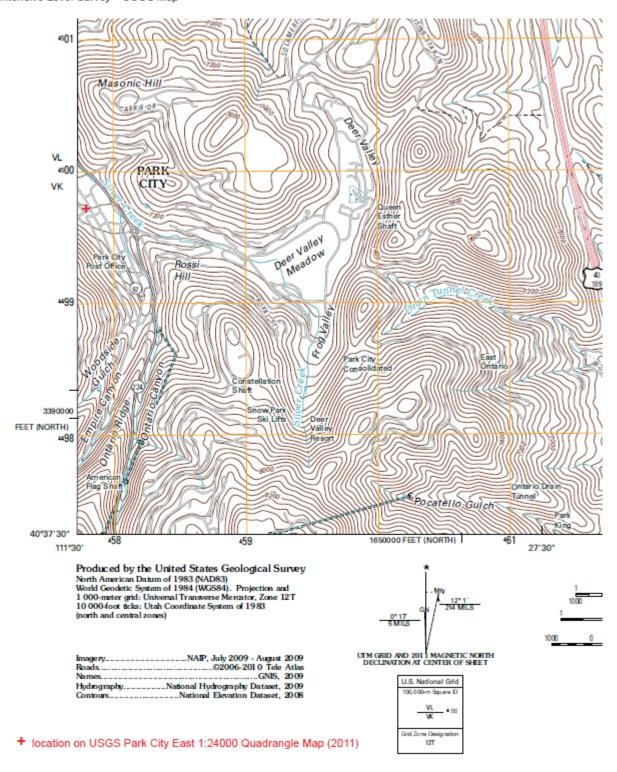


801 Park Avenue, Park City, Summit County, Utah Intensive Level Survey—Sanborn Map history





801 Park Avenue, Park City, Summit County, Utah Intensive Level Survey—USGS Map



TITLE SEARCH FORM

[Obtain information from title abstract books at County Recorder's Office]

Tax Number: PRKWDP-801-AM

Address: 801 Park Avenue Park City, UT

(see historic site form for address) Current Owner: Gravel Farms Racing LLC Address:

(SA BK2 L1) (see historic site form for complete legal Legal Description (include acreage): Unit 801 Parkwood Place Condo., platted 7/25/2006

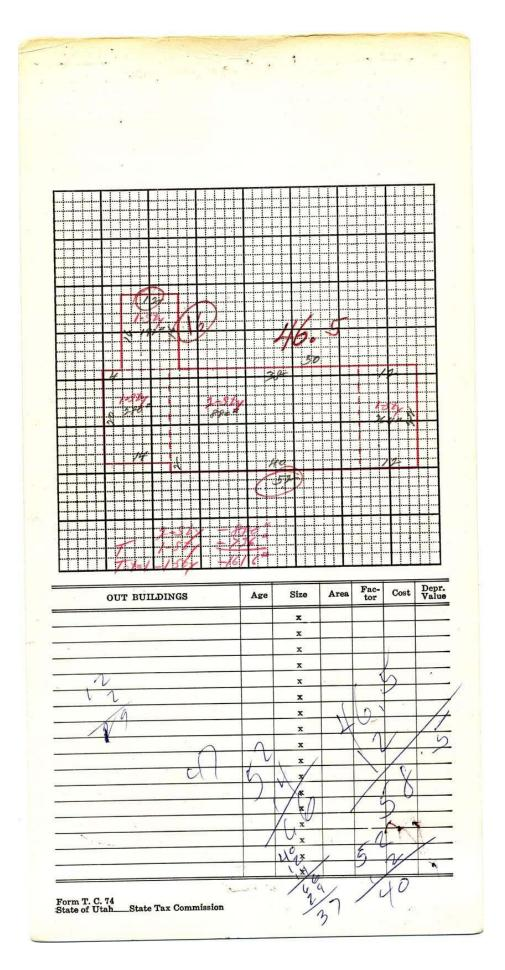
description)

COMMENTS															
DOLLAR AMOUNT															
TYPE OF DOLLAR TRANSACTION AMOUNT	W.D.	W.D.	W.D.	Deed	W.D.	Red. Cert.	W.D.	W.D.	W.D.	W.D.	W.D.	Q.C.D.	W.D.		
GRANTEE (BUYER)	Edwin Kimball	Kimball Investment Co.	William Jefford	Clifford Daniels	Elmer Maxwell	Elmer and Mercy Maxwell	Albert and Ruth Frantz	Gary J. & Charlotte W. Frantz	John E. & Lynn M. Roche	David Belz	801 PK LC	811 PK LC	Gravel Farms Racing LLC		
GRANTOR (SELLER)	Geo. G. Snyder	Edwin and Eliot Kimball	Kimball Investment Co.	William Jefford	Cliff Daniels	Summit County	Mercy Rawson (Maxwell)	Albert and Ruth Frantz	Gary J. & Charlotte W. Frantz	John E. & Lynn M. Roche	David Belz	801 PK LC	811 PK LC		
TRANSACTION DATES	12/24/1884	3/11/1918	4/14/1921	9/1/1928	7/18/1936	4/18/1938	10/18/1954	8/22/1961	3/7/1969	1/14/1993	12/20/1993	6/13/2006	7/14/2009		

Researcher: John Ewanowski, CRSA Architecture

Date: 4/21/2014

wner's Nan	ne				
wner's Add	ress				
Location	D				
Kind of Buil	1 11		_Street No		
chedule	Class	0.00	2-3(4) Cost \$	Actual	X%
Stories	Dimensions	Cu. Ft.	Sq. Ft.	Factor	Totals
/	x x		16/6	\$ -	\$ 3731
2	x x	3	880	\$	\$ 1157
	x x	1		18	\$
No. of Room	18 996-Up	_Condition		<u>\</u>	
	Description of Bu	ilding	Add	Deduct	
Foundation-	StoneConc.	1/2 None 1/2		120	
Ext. Walls_	-8.1.	2			
	U	VallsClgs	/		
Roof—Type	6 6	Mat. Sho			
	mallMed	- Lg.			
Bays—Smal	Med.	_ Lg. /			
Porches—Fr	ont				
F	lear	@/			
Cellar—Basi	n't—¼ ¼ ½ %	1/4 full-floor No		45	
Basement A	pts.—Rooms Fin.	-/-		_	
Attic Room	sFin	_Unfin			
Plumbing		ub Trays	_		
Plumbing	UrlsF	tnsShr rbage Disp	- 790	-	
Heat—Stove	H. A. Steam	S. Blr.	-		
107000	Conditioned	Incinerators			
	liant—Pipeless				
	Id. Wd	(Hd. Wd.	2		
Finish— \	Floor		- 40		
Cabinets	5 Mar	ntels	200	125	
	allsW	ainscot			
Tile— { FI	oors				
Lighting—L	ampDrops_	Fix.	-		
Total A	dditions and Dedu	ctions	1030	290	5090
Net Additio	ns or Deductions_		-290		+ 740
	(Est.	REPRODUCTIO	N VALUE	\$	5830
Age30Yrs.		Depr. 1-2-3-4-5-	112/-1	% \$	
	Neighbors Records	Reproduction Va			3323
Remodeled_	Est. Cost	7.75	nodeling Inc	%	
Garage—S		*	solescence	\$	
Cars_2	Walls Con	Marie Over S British	Bldgs	\$	
Roof Sh	8 Size 20 x2	9 Age 35		\$	نوت برات
Floor Plan	Cost 8/9/	50 Deprecia	ted Value Gara	ge\$	409
Remarks 2	tyrAre Used- 19	(43) Total	al Building Val	ues	3732
		/			



Planning Department/ Park City Corporation

	SA5		2	A STATE OF THE STA
				Company of the second
0.				
Location Block 2 SA.				
Kind of Bldg. RES (apt)	St. No.	801 Pg	rk a	ve.
Class 4 Rms.	Гуре 1 2 3 4)	Cost \$ 40	28	X%
Stories Dimensions	Cu. Ft.	Sq. Ft.	Factor	Totals
VI x x 3	3239	16/6		s 4628
2 x x /	3891	880		
Att. Gar. x Flr.	Walls	Roof		
Att. Gar. x Flr. Description of Bu	- Non-Marie		dditions	15 15
Foundation— Stone Conc		None 1	1	
Ext. Walls Siding	A5B	Hap	-	
Insulation— FloorsWalls	Clgs	1		
Roof Type Tab N	Itl. Fat			
Dormers— Small Med	Large_	-/-	1	
Bays— Small Med	1	-/		
Porches — Front	(0)			
Rear	@			
Planters	6			With the second
Cellar-Bsmt 1/4 1/3 1/2 2/3 3/4 Full_	- Floor			
Bsmt. Apt Rooms Fin	Unfin.			
Attic Rooms Fin.	_Unfin			
ClassTub_	100	The same of the sa	050	
Plumbing Basin 5 Sink Urls Ftns.		let <u>5</u> /	220	
Dishwasher	1/	N. William Co.		COLUMN TO SERVICE STATE OF THE
Heat Stove H.A. Steam	Stkr	Blr.	475	
Oil Gas Coal Pic	pelessR	idiant	80	
Air Cond.				
Finish— Fir Hd. Wd. Floor— Fir Hd. Wd.	Other			
© Cabinets 5 Mantels -	Other			
Tile— Walls Wainsgot			1	STATE VENT
	Fixt.		A TO	
Storm Sash— Wood Metal	_Doors	Sash		
Metal Awnings				
				STREET, STREET
Total Additions	L SET	10	908	
Year Built Avg. 39	Reproduction	n Value		\$ 6536
ane and 1949 - 30 Age		1 2 3 4 5 6	48 %	
Inf. by Owner Terrent Neighbor - Record - Est.		Minus Depr.		
Remodel Year Est. Cost	Obsol. or Bldg.	Nalue	%	\$ 3/37
Garage— Class 2 Depr. 2% 3				
Cars 2 Floor Dect Walls	Pone Roof		2	
Size- 20 x 18 Age 25	Cost		30 %	1/5
Other Gacages Cove	1			88
	To	tal Building Valu	ie	5
Appraised 5-6-	19058	By 130 2	-	

			2		
				190	
Remarks	Bara	90 - 344	m - 12×2×	Word - Come Street	200-30% 94-30%
1	Dara	9 = 344	w. 8x17	(Aust Shitg-Shig	94-30/5 3
		-			- 44
<u> </u>					
	EV. 54 50 F UTAH —	M. 15M STATE TAX COM	MISSION		No. of the last

3 1 - 2	-	J	erial N	umber					umber
- 4							٥		a.
wners Name	,	7	P	RK		C17	- 1		
ocation A	OT	-	St. N	0-		PAR	K	/	4le
and of Bldg.	Res	Type 1		Cost \$ _	10	511	/_	_ X⁄	104%
tories Dimensions		Sq.	Ft.	Factor	-	Totals			Totals
/ x x		161	6		\$/6	2989	7 8	:	
2 x x	-	88	0						
x x									
tt. Gar.—C.Px	Fl	r	Walls_	Cl				-	
Descri	ption o	f Buildin	ngs			Additions			Additions
Coundation—Stone Ext. Walls Loof Type	le	Conc		silla	9		+		
ormers—small.									
Bays—Small M									
Porches—Front									
Porch									
				_ @					
Planters Ext. Base. Entry									
Ext. Base. Entry	6 24 3	4 Full	-	Floor	-	3			
Bsmt. Gar	2 73 7	4 Tuit -							
Basement-Apt	Rms		Fin. R	ms.	-				
Plumbing Basin Wtr. Sftr Dishwash	 er	Sink _ Shr. S	5_T St Garbage	Disp		460 460 460			
Heat—Stove H.A Oil GasCo						742	_	A	mark
Oil Gas Co									
Finish—Fir He									
Floor—FirI									
Cabinets				_					- 1
Tile -Walls				Floors					
Storm Sash—Wood D						ν,			1
Awnings — Metal									
								1	
5 2								-	
							E 15100		or the same
Total Additions						323	2	-	-
Year Built 1919	Avg.	1.	Replac	ement Co	st	142	16		
**************************************	Age			escence		/	350		40
(Owner - Ter	_		Adj. I	3ld. Value	K.				
Inf. by Neighber -		- Est.	Conv.	Factor		-x.47			
	Replac	ement (Cost—1	940 Base		167			
	Depre	eiation (Column	1234	5 6	45.	08		
	1940 B	ase Cost	, Less	Depreciati	on	756	V		L L
Total Value from reve	rse sid	e Gal	ra	ges	1	45	8		
	1	/ T	otal B	uilding V	alue	\$			
		1		68 By_	15	018	EC	2	0

