

## HISTORIC SITES INVENTORY HISTORIC SITE FORM

PARK CITY MUNICIPAL CORPORATION



#### **IDENTIFICATION**

CTATHE / HE

Property Name (if any): Thomas Cupit House

Address: 553 Park Avenue

Date of Construction: c. 1894 City, County: Park City, Summit County, Utah

Architect/Builder, if known: unknown Tax Number: PC-79

Current Owner: Brulecreek UT I LLC

Legal Description (include acreage): LOT 14 BLK 5 PARK CITY SURVEY CONT 0.04AC IQC-284 HQC-571 PWD-

289 1953-15 803-760 1283-169-182 1790-1769JOHN D PLUNKETT & BARBARA J KUHR TRUSTEES OF THE

PLUNKETT-KUHR TRUST1790-1769

31A103703E					
Original Use: single dwelling	Current Use: single of	dwelling			
Property Type:	National Register of	Historic Places:	Evalua	ation:	
Building	Eligible		Lar	ndmark Site	
Structure	☐ Ineligible		Sign	nificant Site	
Site	Listed, Date:		□Nor	n Historic	
DOCUMENTATION					
Photographs:	Research Sources:				
Tax Photos	Sanborn Maps	City/ County Histori	ies	Newspapers	
Prints: 1995, 2006 & 2008	atax Card	☐ Personal Interviews	;	Other:	
Historic	Census Records	Park City Museum			

DESCRIPTION				
Architectural Style: Other residential	type / Vernacular style	e		
No. Stories: 1				
Number of Associated Structures:	Accessory building	ıg(s). #	Structu	re(s). #
Condition: Good	Fair	Poor	Uninhal	oitable/Ruin
Location: Original location	☐ Moved (Date:	original loca	ation:	)
Materials: (Describe the visible mate	erials)			
Exterior Walls: The exterior walls are	e clad in wooden drop/	novelty siding		
Foundation: The 1949 and 1957 tax	records state that then	re is not founda	ation. By 1968	, tax records note
that the foundation is concrete. The	foundation is not visible	e in the availab	le photograph	s and therefore its
material or existence cannot be veri	fied, but a 2007 rehabi	litation assume	s the foundati	on was upgraded to
concrete				
Roof: The gabled and hipped roof is	sheathed in standing s	seam metal roo	fing materials.	The wall chimney
visible in the c.1940 tax photos was	removed from the side	wall prior to 1	995. The front	porch has a shed
roof with a gablet over the entry				
Windows/Doors: The windows are o	ne-over-one double-hu	ing sash with s	imple casing a	and narrow
protruding sills. The entry door is wo	oden with a single pan	el and a large l	ight	
Additions: Major	Minor	None		
Alterations: Major	Minor	None		
Describe Additions/ Alterations (Date	es):			
Essential Historic Form: Retains			oes Not Retai	n

#### NARRATIVE DESCRIPTION OF PROPERTY

(Briefly describe the property and its setting. Include a verbal description of the location; a general description of the property including the overall shape, number of stories, architectural style, materials, shape of roof; identify and describe any associated structures; identify any known exterior additions and/or alterations.)

553 Park differs from the main types of housing that were built during the historic Park City mining era, but the materials and methods used are the same or similar to those common to that time period. The house was lifted between 2008 and 2013 to make room for a basement garage and lower level. The roof is gabled on one side of the house and hipped on the other, with both sides being truncated, leaving the highest part of the roof flat. The roofing is standing seam metal. The upper level walls are clad with drop novelty wood siding and the lower level with board and batten siding. The windows all appear to be the one-over-one double hung sash type, with a pair being present on the right side of the door, and a single to the left. The door itself is a simple wood frame and panel door with an upper lite. The full width porch is covered by a shed roof that extends from the main roof and is supported by square piers. The piers have decorative brackets placed on them and a simple railing stretches between them. The current railing and supports replaced an ornamental metal version in place in 1978, which replaced the original railing and supports. The porch roof has a small pedimental gable over the entryway. Though the foundation is not visible, it is assumed that a concrete foundation was installed in the 2007 rehabilitation. Stone retaining walls line the driveway. The house maintains its overall historic form and materiality and retains its historic value.

#### **SIGNIFICANCE**

Historic Era:

Settlement & Mining Boom Era (1868-1893)

Mature Mining Era (1894-1930)

☐ Mining Decline & Emergence of Recreation Industry (1931-1962)

Narrative Statement of Significance:

(Briefly describe those characteristics by which this property may be considered historically significant.)

This house was built between 1889 and 1900, judging from the Sanborn Insurance maps of those years. It was owned by Thomas Cupit at that time. Thomas Cupit appears on the 1920 census, living in another house on Park Avenue with his wife Rebecca. He had lived in Park City for many years, and is recorded in the 1880 census as being a justice of the peace, a position which he held for many years. He also worked as a carpenter for a time. They were originally from England, and Thomas immigrated to the U.S. in 1867 and Rebecca in 1872. They sold the house in 1921 to J. Charles Conlon.

The only Charles Conlon that could be found appears on the 1930 census, who as at that time living with his inlaws in a house on Woodside Avenue. He lived there with his wife Lenore, and her parents, who were Richard and Mary Witherow. He worked as a fireman for a mine, but nothing else is known of him. He sold the house in 1929 to Wesley McArthur.

Wesley McArthur lived in this house for both the 1930 and 1940 censuses. He lived here with his wife Viola and their two children. Wesley is recorded as working for a mine as a machinist in 1930 and a bit grinder in 1940. Nothing else is known of him or his family. The property is currently owned by Brulecreek UT I LLC.

#### **REFERENCES**

Boutwell, John Mason and Lester Hood Woolsey. *Geology and Ore Deposits of the Park City District, Utah*. White Paper, Department of the Interior, United States Geological Survey. Washington: Government Printing Office, 1912.

Carter, Thomas and Peter Goss. *Utah's Historic Architecture, 1847-1940*. Salt Lake City: Center for Architectural Studies, Graduate School of Architecture, University of Utah and Utah State Historical Society, 1988.

Hampshire, David, Martha Sonntag Bradley and Allen Roberts. *A History of Summit County*. Coalville, UT: Summit County Commission, 1998.

National Register of Historic Places. Park City Main Street Historic District. Park City, Utah, National Register #79002511. Peterson, Marie Ross and Mary M. Pearson. *Echoes of Yesterday: Summit County Centennial History*. Salt Lake City: Daughters of Utah Pioneers, 1947.

Pieros, Rick. Park City: Past & Present. Park City: self-published, 2011.

Randall, Deborah Lyn. *Park City, Utah: An Architectural History of Mining Town Housing, 1869 to 1907.* Master of Arts thesis, University of Utah, 1985.

Ringholz, Raye Carleson. *Diggings and Doings in Park City: Revised and Enlarged*. Salt Lake City: Western Epics, 1972. Ringholz, Raye Carleson and Bea Kummer. *Walking Through Historic Park City*. Self-published, 1984.


Thompson, George A., and Fraser Buck. *Treasure Mountain Home: Park City Revisited*. Salt Lake City: Dream Garden Press, 1993.

#### **PHOTOS**

(Provide several clear historical and current photos of the property as well as locational maps indicating the location of the property in relation to streets or other widely recognized features.)

553 Park Avenue, Park City, Summit County, Utah

Intensive Level Survey—Biographical and Historical Research Materials




c. 1900

















553 Park Avenue. Northeast oblique. November 2013.

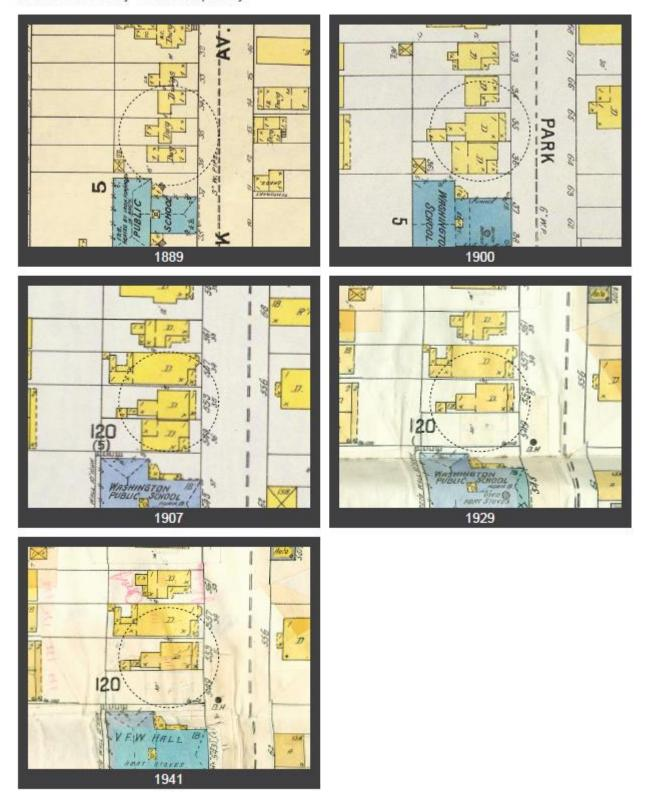


553 Park Avenue. East elevation. November 2013.

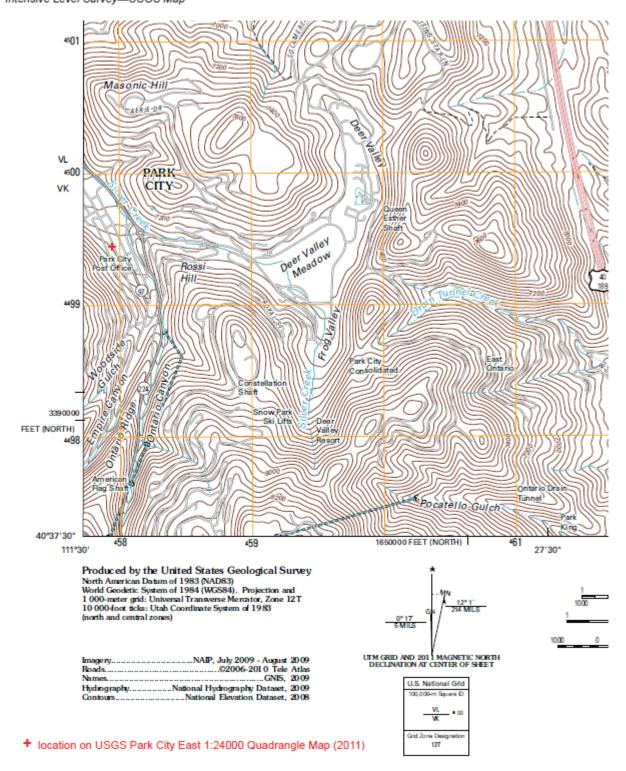


553 Park Avenue. Southeast oblique. November 2013.

553 Park Avenue, Park City, Summit County, Utah Intensive Level Survey—Sanborn Map history







# TITLE SEARCH FORM

[Obtain information from title abstract books at County Recorder's Office]

Tax Number: PC-79

Address: 553 Park Avenue Park City, UT

Current Owner: Brulecreek UT I LLC

(see historic site form for address) Address:

Legal Description (include acreage): PC BK5 L14 (see historic site form for complete legal

description)

TRANSACTION DATES	GRANTOR (SELLER)	GRANTEE (BUYER)	TYPE OF DOLLAR TRANSACTION AMOUNT	DOLLAR AMOUNT	COMMENTS
10/5/1878	Frederick A. Nims	John A. Nelson	M		[L14-L21]
3/27/1879	John A. Nelson	Thomas Cupit	Μ		"14"
7/22/1921	Thomas Cupit, et ux	J. Chas. Conlon	W.D.		"14"
6/25/1929	J. Chas. Conlon, et ux	Wesley McArthur	W.D.		"13,14"
10/6/1952	Summit County	Ray Burgener, et ux	Q.C.D.		"13,14" [following 5/31/50 adm. deed]
8/17/1999	Nancy Broadhead (PR)	J. Plunkett & B. Kuhr (H/M)	P.R. Deed		[L14, rest of form]
12/26/2012	J. Plunkett & B. Kuhr	Brulecreek UT I LLC	W.D.		
Researcher: John B	Researcher: John Ewanowski, CRSA Architecture		Date: 4/12/2014		

# Thomas Cupit Dies At Santa Barbara

Wednesday morning telegraphic inessages were received by friends from Mrs. Ed. Hurlbut announcing the passing on of her father, Thomas Cupit, he dying at her home at 9:30 Tuesday night.

In the passing of Mr. Cupit Park cary loses one of its pioneers and a former citizen of our community knokn practically by everybody and highly respected by all who knew this.

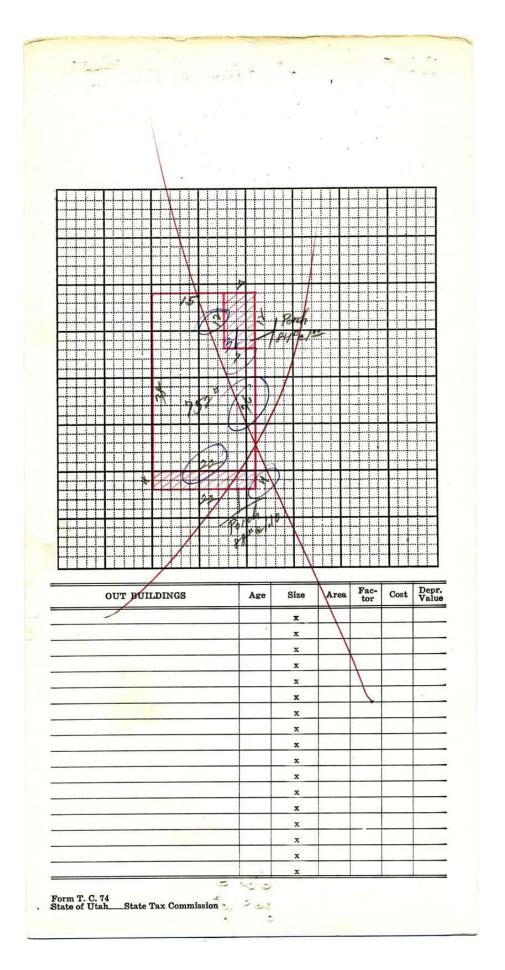
Deceased was a native of England, and we think was in his eighty-sixth year. He came to the United States when a young man and for some time located in New York City, fol-lowing his trade as carpenter. Hs, with Jack Pape, a former well known Parkite, came to Utah in the early '70's, and for a year or two ougaged in business in Salt Lake City. It was around 1875 when he and Mr. Page came to Park City, and were among the first to do carpenter work at the Ontario, the first mine of this Later the two famous district. "nals" engaged in business in this city, and for many years were prominent in business and fraternal affairs of the community, Mr. Cupit continuing so until about three years ago when he disposed of his Park City holdings, and, with Mrs. Cupit, moved to Southern California to make his home.

He is survived by his widow and two children, Thomas Cupit, Jr., 324 Mrs. Abuse Hurlbut, both of Santa Barbara. No details has been received but likely will be for our next issue.

He was on Odd Fellow of more than fifty years standing, and a member of Park City Lodge No. 7, of this city, at the time of his death. He was also a member of the local lodge of Elks.

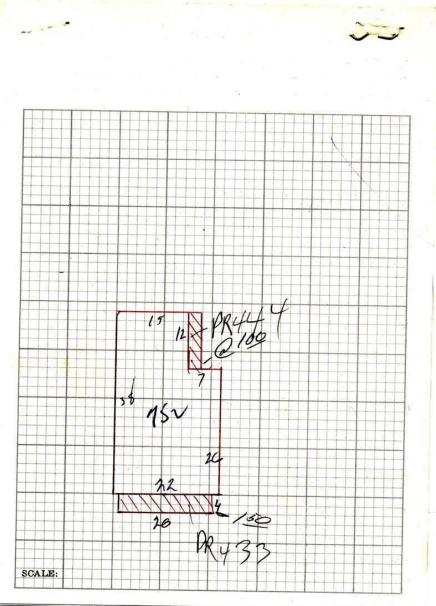
Park Record 11/20/1925

Owner's Nam	ie				
Owner's Add	ress		, Y_		
Location					0
Kind of Build	ling Res		_Street No	553	anh Cun
Schedule	Class_3	Type 1-9	34 Cost \$.		x
Stories	Dimensions	Cu. Ft.	Sq. Ft.	Actua	l metals
-		284111111	7.52	Factor	1476
	х х		101	- \$ -	\$ 14/0
	x x		+	\$	\$
All A	x x				1 \$
No. of Room					
120'0/5	Description of Buildir	ng	Add	Deduct	
Foundation-	StoneConc	None	126	120	
Ext. Walls	Siding				
Insulat	ed-FloorsWalls	Clgs			
Roof—Type_		t. Pot. Sho,			1
Dormers—Sm	allMed	Lg.			
Bays—Small_	Med	Lg.			
Porches—Fro	nt	@ 1.10	97		
Re	ar84'	@_/=-	84		
Cellar Basm	't—¼ ½ ½ % ¾ f	ull-floor Dirt			
	ts.—Rooms Fin.				
Attic Rooms_	Fin. Un	fin			
$Plumbing - \begin{cases} 0 \\ 1 \\ 1 \end{cases}$	Class Tub				
	IrlsFtns DishwasherGarbag	Shr.	350		
Heat-Stove_	H. A. Steam	S. Blr.			
Oil		oal			
	onditionedInc	inerators		-	
	nt—Pipeless	~~.			
$Finish = \begin{cases} \mathbf{H} \mathbf{d} \\ \mathbf{Fir} \end{cases}$	Wd Floors_	Hd. Wd.			
Cabinets	1	(Conc	40		
Later and the second second	Mantels_				
Γile— {		ot			
(Floo					
Lbr Line	And the second s	Fix		140	
27.717	112200 -11			170	
	**************************************		571	110	11150
en a rema	itions and Deduction		210	260	1-311
let Additions	or Deductions		700		F211
115	Est. REP	RODUCTION			1781
Age#5 Yrs. by	Tenant Depr	. 12-3-4-5-6_	58/42		b 115
	Records	oduction Val.	Minus Depr.	\$	148
emodeled	Est. Cost		eling Inc		
arage—S 8_	CDepr. 2% 8	%Obsole	scence	\$	
ars	_Walls	Out B	ldgs	\$	
oof	Sizex_Age			\$	
loor	Cost	Depreciated	Value Garag	e\$	
emarks 37	Ave Used-1941)	Total F	uilding Valu	ie\$	2-
			5 , 410	9	F)
			-		



	Ser	ial No	PCTO	9	
		-			•
12			S 169		
Location					
Kind of	Bldg. RES	St. No.	553 F	arte A	ive
Class _	. 3	_ Type 1 2(3).	Cost \$		X%
Stories	himensions	Cu. Ft.	Sq. Ft.	Factor	Totals
1	x x		752		\$ 1527
1	x x				
	x x				
Gar.—C	arportxFl	rWalls _	Cl		
	Description o	f Buildings	A	dditions	
Foundat			None V		
Ext. Wa	alls SID	ING			
		llsClgs.			
Roof Ty	pe Oalt	_MtlP	te	-	
Dormers	Small Med	Large	,		
Bays —	SmallMed	Large		de	
Porches	-Front	88		88	
Rear _		84	@ 100	184	
Porch _		1	@/		
Metal A	wnings	Mtl. Rail	The second secon		
Baseme	nt Entr.	<del></del>	@ —		
Planter			@		
Cellar-I	Bsmt. — 1/4 1/3 1/2 1/3 3/4	Full Floor	aug	50	
Bsmt. A	aptRooms Fi	nUnfi	n/		
Attic R	ooms Fin.				
	(Class T		1		
Plumbii	Basin S Wtr. Sftr		lo T	_	
	Dishwasher			350	
Built-in	-Appliances	\ /			
Heat—	Stove H.A St	eam Stk	Blr		
Oil _	Gas Coal	Pipeless /	Radiant		
Air Cor	nd				
	FirHd. V	Vd	1		
	Fir Hd. Wd	/	er\		
	s Mantels	/			
	WallsWains		ors		
Storm S	Sash— Wood D S	,; Metal D.			
		/			
		/	\		
Total A	dditions		\ !	572	
Year B	uiltAvr.1	53 Curren	t Value	%	\$ 2099
Inf. by	Owner Tenant - Neighbor - Record	_ I	Bldg. Value	34 %	
Remode	el Year Est. Cost	1000	t Value Minus I		\$ 714
Garage	- Class Dep	r. 2% 3% Carr	ort — Factor _		
	Floor				
	Age				
0.00000000					
			Total Building	Value	\$
	sed	1		331	

4		_	Se	rial N	umber		Ċ	ard N	umber		
			Se	I lai I	unioci						
Owners N	ame										
Location -	0	-		= 310	6	5-3	Park				
Kind of I	Bldg Kes						10.07	v	100 %		
Class				_	Cost \$		Totals	^	Totals		
Stories	Dimensions	_	Sq. F		Factor	-					
	' х х	-	75.	_		\$	3,363	\$			
	x x										
	x x		_	,,		-		-			
Att. Gar.			rV		01		Additions		Additions		
			f Buildin		- A	-					
Foundation	on—Stone	-	Conc.	1	Sills	-					
Ext. Wal	ls _5,d_			8	-						
Roof Typ	e bab		Mtl	~/	1						
	Small.				ge				1		
Bays-Sr	nall M	[ed	L	80	# @ _/	50	120		20		
	Front	()	-	362		00	36		1		
									ON		
-2011					_ @ _ @				30		
Planters	e. Entry								10 110		
Ext. Bas	smt. — ¼ ⅓ ¹	/ 9/ 5	v. Full		Floor		80	11	= 1		
		2 73	74 Full	10.63	11001				0		
Bsmt. G	ar	Rms	1	in. F	tms				3		
Basemen	ooms Fin/	Itms.	U	nfin.		(10)	225		Con .		
Attic Ro	/ Class	1	Tub _/	/	_Trays _				A		
	D	/	Cink /	, ,	Coilet	/	550				
Plumbir			_ Shr. S	t	O.T	-	-				
	Dishwash						329				
Heat-S	tove H.A	_ FA	THW_	St	krEle	c	2/1				
Oil _	Gas _X_ C	oal	_ Pipeles	s	Radiant						
Air Con	id. — Full —			Zone	anal						
Finish-	Fir H	d. W			ther						
Floor-	Fir				ther						
Cabinet	Valls	Wain	egot		Floors _						
Tile -V	Sash—Wood D	_ wan	s · 1	C2 Metal	p. / s.		30	-			
	gs — Metal _										
Awning	gs — Metal _	- 5			2/200.0						
								-			
								- 35	-		
Total A	Additions						1370				
	Built. 1904	Avg	1/904	Repla	acement C	ost	4733				
1ear 1	Juliu (	Age	SEC.		lescence		-11				
·	Owner Te	nante		Adj.	Bld. Valu	ie					
Inf. by	Neighbor	Recor	d Est.	Conv	. Factor		7	_			
9		Repla	cement	Cost-	1940 Bas	e			-		
	6				1 2 3		C 7 fb	2			
	V	1940	Base Cos	t, Les	Deprecia	tion	11	0			
Total	Value from rev	erse si	de		-	1					
					Building			=			
Anne	aised ① /6-	- 17	7 - 6	8 19	Ву	1	708 1	EC.	1 3 1957		
	aised ②				Ву				1378		



RESIDENTIAL OUT BUILDINGS	Age	Size	Area	Fac- tor	Cost	Conv. Fac.		Depr. Value
		x	1			.47		
		х				.47		(
		x				.47		
,		x				.47		
		x				.47	1=	1 1 2
		х				.47		
Size x Age 1940 Base Cost x		% Depr.		-		3.03		
REMARKS		-	Tot	al	-			
CEMARKS		-					1/2	
	215							
C-74 REV. 61		20 (6)			1 6			
STATE OF UTAH - STATE TAX COMMI	SSION							

Researcher:

Philip F. Notarianni

August, 1978

Site No. SU-10-40?/41

Date:

### Utah State Historical Society Historic Preservation Research Office

## Structure/Site Information Form

-1									
N N	Street Address:	553 Park Ave.				Plat	PC BI.5	Lot	13-14
ATI	Name of Structure:					Т.	R.	S.	
TEIG	Present Owner:	Ray or Thelma Burgne	er .			UTN	1:	11	
IDENTIFICATION ESSA	Owner Address:	P.O. Box, Park City,	Utah, 8	4060		Tax	#: P	C-79	
2	Original Owner:		Constructi	on Date:	@1899	Demol	ition D	ate:	
	Original Use:	residential							
AGE/CONDITION/USE	Present Use:  Single-Family  Multi-Family  Public  Commercial	☐ Park ☐ Industrial ☐ Agricultural	□ Vacant □ Religion □ Other	us		Occ	upants	S:	×
AGE/0	Building Condition:  □ Excellent  ⑤ Good  □ Deteriorated	☐ Site ☐ Ruins	Integrity:  □ Unaltered □ Minor Altere □ Major Altere	ations	polymetros com distriction of their	al Agent Constant and Section Constant		on and the second se	one paragraph on the
STATUS	Preliminary Evaluation Significant Contributory Not Contributory Intrusion	on:		Final Regi  National Lai National Re State Regist	ndmark □ gister □		ource		
4	Photography: Date of Slides: 11/77 Views: Front & Side  R			of Photographs: s: Front □ Side □	3 Rear □ C	Other 🗆			
DOCUMENTATION	Research Sources:  Abstract of Title Plat Records Plat Map Tax Card & Photo Building Permit Sewer Permit Sanborn Maps	City Directories  Biographical Encyclop  Obituary Index  County & City Historie  Personal Interviews  Newspapers  Utah State Historical S	es	□ LDS Chu □ LDS Ger  ■ U of U Li □ BYU Lib □ USU Llb □ SLC Lib □ Other	nealogical S ibrary rary orary				

Bibliographical References (books, articles, records, interviews, old photographs and maps, etc.):

Summit County Recorder and Assessor Records, Summit County Courthouse, Coalville, Utah. Sanborn Maps, Park City, Utah, 1899, 1900, 1907. Desertt News, December 8,1922,p.7.(2nd Section); August 6,1930,p.8 (2nd section). Salt Lake Mining Review, June, 15,1909,p.32.

Architect/Builder: unknown

Building Materials: wood

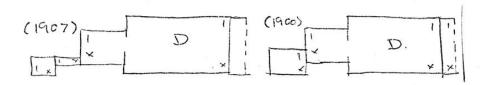
Building Type/Style: residential

Description of physical appearance & significant architectural features:

(Include additions, alterations, ancillary structures, and landscaping if applicable)

One-story frame with a gable roof, and porch topped with a pediment. The once wooden porch, with ornate detailing, has been altered and re-done with ornamental iron, and also includes a concrete foundation. The south front window remains a double-hung frame, while the window to the north was replaced with an aluminum frame.

According to the Sanborn Maps, the structure is shown completely different in 1889.



Structure · shown as completely different in 1889.



Statement of Historical Significance:

☐ Aboriginal Americans ☐ Agriculture

☐ Architecture

☐ The Arts

□ Commerce

- □ Communication
  - ☐ Conservation
  - □ Education
  - □ Exploration/Settlement

  - □ Industry
- □ Military
- Mining ☐ Minority Groups
- D Political
- □ Recreation
- ☐ Religion
- □ Science
- ☐ Socio-Humanitarian
- □ Transportation

Contributory in style and age to the Park City residential district. Property owned in 1894 by Mary Kilkenny, it had been acquired at a tax sale in 1893. In 1925 J. Charles Conlon acquired lots 13 (Kilkenny), and 1921, lot 14, mortgaging to Blyth-Fargo Co. in 1925. Probable builders were Hugh and Mary Kilkenny.

Hugh Kilkenny was a pioneer prospector, arriving in Park City in 1879, where he prospected for the Ontario Mining Co. He was locator of the Little Bell claims, and manager of the Golden Head Mining Co. He died August 5,1930. Maria O'Donnell Kilkenny came to Utah in 1883; she died Dec. 7,1922.