

# HISTORIC SITES INVENTORY HISTORIC SITE FORM

PARK CITY MUNICIPAL CORPORATION



#### **IDENTIFICATION**

Property Name (if any): Ben Beveridge House Address: 528 Park Avenue Date of Construction: c. 1923 Architect/Builder, if known: unknown Current Owner: Oso Homes LLC Legal Description (include acreage): LOT 40 BLK 9 PARK CITY SURV THEREFROM: BEG ON THE E LINE OF SD LOT 40 AT A PT 2 FT N'L

City, County: Park City, Summit County, Utah Tax Number: PC-142

Legal Description (include acreage): LOT 40 BLK 9 PARK CITY SURVEY CONT 0.04AC; (EXCEPTING THEREFROM: BEG ON THE E LINE OF SD LOT 40 AT A PT 2 FT N'LY FROM THE SE COR THEREOF & RUN TH S'LY ALONG THE E LINE OF LOTS 40 & 41, 16 FT; TH W'LY AT RIGHT ANGLES TO E LINE 6 FT 7 INCHES; TH N'LY PARALLEL TO SD E LINE 16 FT; TH E'LY 6 FT 7 INCHES TO BEG) BAL 0.04 AC M/L GQC-36 JQC-103 M23-314 M84-666 861-220 1801-219 1820-1743 2071-1506

## STATUS / USE

Original Use: commercial	Current Use: single dwelling					
Property Type:	National Register of Historic Places:			Evaluation:		
Building	Eligible			Landmark Site		
Structure	Ineligible			Significant Site		
Site	Listed, Date:		Non Historic			
DOCUMENTATION						
Photographs:	Research Sources:					
Tax Photos	Sanborn Maps	City/ County Histori	ies	Newspapers		
Prints: 1995 & 2006	tax Card Personal Interviews			Other:		

#### DESCRIPTION

Architectural Style: Other residential t	ype / Vernacular style							
No. Stories: 1								
Number of Associated Structures:	Structure(s). #							
Condition: Good	Fair	Poor	Uninhabitable/Ruin					
Location: Original location Moved (Date: ,original location: )								
Materials: (Describe the visible materials)								
Exterior Walls: The exterior walls are unpainted common brick								
Foundation: Tax cards in 1957 and 1968 note that the foundation is stone. The foundation is not visible in								
the available photographs and therefore its material or existence cannot be verified								
Roof: The roof is flat and its cladding cannot be seen in the available photographs. A wall chimney seen in								
the c.1940 tax photograph was removed by the 1995 photograph								
Windows/Doors: The façade window is a one-over-one double- hung sash with what appear to be faux								
muntins, giving the appearance of an eight-over-one sash. Aluminum exterior storm windows obscure the								
view of the window. The door is wooden three-paneled with a single large light and decorative wood								
detailing								
Additions: Additions	Minor	None						
Alterations: Alteration	Minor	None						
Describe Additions/ Alterations (Dates):								
Essential Historic Form: Retains		Doe	s Not Retain					

#### NARRATIVE DESCRIPTION OF PROPERTY

(Briefly describe the property and its setting. Include a verbal description of the location; a general description of the property including the overall shape, number of stories, architectural style, materials, shape of roof; identify and describe any associated structures; identify any known exterior additions and/or alterations.)

The building at 528 Park is a commercial building unusually located in a residential area, though the rectangular form and flat roof are typical of a small Park City mining era commercial building. The roofing is not visible and cannot be verified from available images. A brick wall chimney can be seen on the north side of the building. The walls are brick and corbelled on the front façade. The window on the front façade shown on the c. 1940 tax photo was filled in with brick and subsequently reopened with a one-over-one sash with decorative muntins to give the appearance of an eight-over-one window. There are also smaller one-over-one double hung windows on the sides of the building. All the windows have a rough cut stone sill and lintel. A full width awning covers the front porch area which is made of concrete and has a metal guardrail around it. The door is a wood frame and panel door with decorative accents and an upper light. The foundation is noted as being stone on the tax cards but this cannot be verified. The site slopes down from the street and the lower levels of the building are exposed. There is a small railroad tie planter box on the north corner of the front façade. The overall form and materiality of the building remains intact and the building retains its historic value.

3

### SIGNIFICANCE

Historic Era:

Settlement & Mining Boom Era (1868-1893)

Mature Mining Era (1894-1930)

Mining Decline & Emergence of Recreation Industry (1931-1962)

Narrative Statement of Significance:

(Briefly describe those characteristics by which this property may be considered historically significant.)

The history of this building is difficult to follow, due to a gap in the title history around the time that it was built. It is also unknown when it began to be used as a house, but it was sometime between 1930 and 1940, as it does appear on the 1940 census. The first owner of the house after the gap in the title history was Ben Beveridge.

Ben Beveridge appears on the 1920 census, living on Main Street with his wife Lulu and their three children. Ben worked as a mining engineer, and also owned a garage that was next to this building. He and his family lived a few houses down during the 1930 census. The property later came under the ownership of James Byrne.

It is not known exactly when James Byrne's ownership of the house began, as the title history doesn't show him owning the house until 1953, but the 1940 census states that he both owned and occupied the house at that time. He also owned the house across the street, 527 Park Avenue around this same time. He worked as a salesman, and was also the fire chief of Park City shortly after the fire of 1898. He died while living in this house, in 1953. The property has changed hands several times since the historic Period, and is currently owned by Oso Homes LLC.

Boutwell, John Mason and Lester Hood Woolsey. *Geology and Ore Deposits of the Park City District, Utah*. White Paper, Department of the Interior, United States Geological Survey. Washington: Government Printing Office, 1912.

Carter, Thomas and Peter Goss. *Utah's Historic Architecture, 1847-1940.* Salt Lake City: Center for Architectural Studies, Graduate School of Architecture, University of Utah and Utah State Historical Society, 1988.

Hampshire, David, Martha Sonntag Bradley and Allen Roberts. A History of Summit County. Coalville, UT: Summit County Commission, 1998.

National Register of Historic Places. Park City Main Street Historic District. Park City, Utah, National Register #79002511. Peterson, Marie Ross and Mary M. Pearson. *Echoes of Yesterday: Summit County Centennial History*. Salt Lake City:

Daughters of Utah Pioneers, 1947.

Pieros, Rick. Park City: Past & Present. Park City: self-published, 2011.

Randall, Deborah Lyn. Park City, Utah: An Architectural History of Mining Town Housing, 1869 to 1907. Master of Arts thesis, University of Utah, 1985.

Ringholz, Raye Carleson. *Diggings and Doings in Park City: Revised and Enlarged*. Salt Lake City: Western Epics, 1972. Ringholz, Raye Carleson and Bea Kummer. *Walking Through Historic Park City*. Self-published, 1984.

Thompson, George A., and Fraser Buck. *Treasure Mountain Home: Park City Revisited*. Salt Lake City: Dream Garden Press, 1993.

#### **PHOTOS**

(Provide several clear historical and current photos of the property as well as locational maps indicating the location of the property in relation to streets or other widely recognized features.)









528 Park Avenue. Northwest oblique. November 2013.



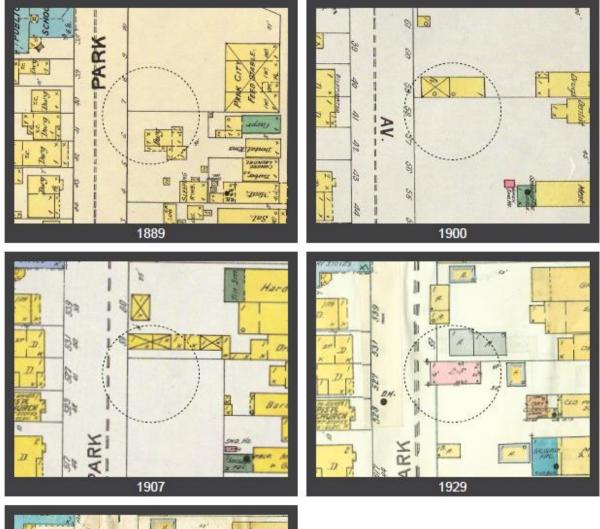
528 Park Avenue. West elevation. November 2013.

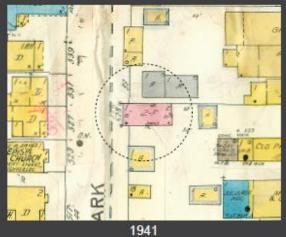



528 Park Avenue. Southwest oblique. November 2013.

## 528 Park Avenue, Park City, Summit County, Utah

Intensive Level Survey—Sanborn Map history





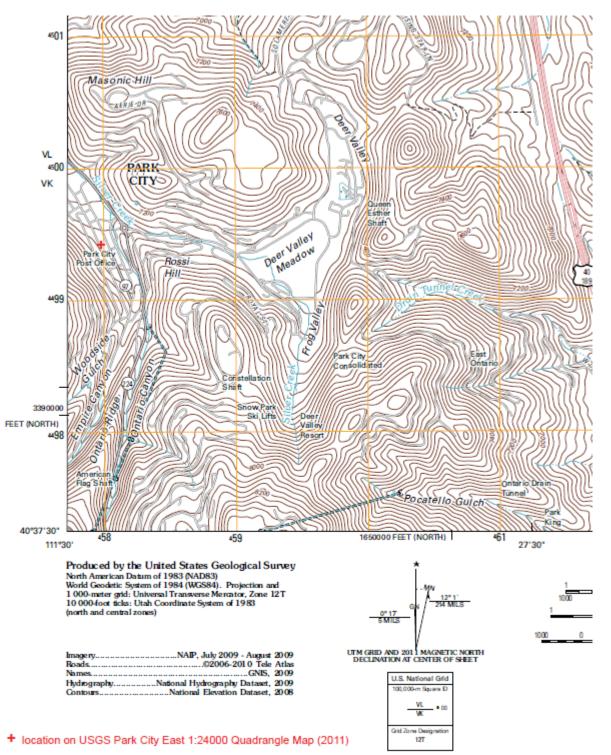


Planning Department/ Park City Corporation

10

#### 528 Park Avenue, Park City, Summit County, Utah

Intensive Level Survey—USGS Map



11

**TITLE SEARCH FORM** [Obtain information from title abstract books at County Recorder's Office] Tax Number: PC-142 Legal Description (include acreage): PC BK9 L40 (see historic site form for complete legal description)

City: Park City, UT Current Owner: Oso Homes LLC Address: (see historic site 1 Address: 528 Park Avenue

(see historic site form for address)

Hudiess.					
TRANSACTION DATES	GRANTOR (SELLER)	GRANTEE (BUYER)	TYPE OF DOLLAR TRANSACTION AMOUNT	DOLLAR	COMMENTS
8/16/1889	Edward P. Ferry	Johannah F. Ericson	M		"40, 41"
8/24/1889	Johannah F. Ericson	Hanee O. Young	M		"40, 41"
2/25/1892	Hanee O. & Henrietta G. Young	Charles A. Tewksbury	M		"40, 41"
5/22/1896	Charles A. Tewksbury	Frede De. Huff. (?)	War.		"40, 41"
10/6/1924	Summit Co.	B.H. Beveridge	Q.C.D.		"41" [following tax sale]
11/20/1953	Third Jud. Dist. Court	James Byrne, Estate	Order		"40, 41"
2/24/1954	Clifton P. Mayne, et al	Irene Porter Butler	Q.C.D.		"40, 41"
9/27/1976	Irene P. Butler	Bonnie K. Deffebach	W.D.		[see record for legal description]
1/9/1995	Bonnie K. Deffebach	Deffebach LP	W.D.		"40, 41"
6/30/2006	Deffebach LP	Bronson Calder & Kurt Peterson	W.D.		"Lot: 40 except desc in doc" [rest of form]
10/2/2006	Bronson Calder & Kurt Peterson	Big Fish Properties LLC	W.D.		
3/1/2011	Big Fish Properties LLC	Oso Homes LLC	W.D.		
Researcher: John	Researcher: John Ewanowski, CRSA Architecture		Date: 4/12/2014		

------

NEW FIRE CHIEF.

James Byrne Appointed and is Now Dis charging His Duties.

A special meeting of the city council was held Monday might to talk over matters pertaining to fire protection and is appoint a new fire chief, etc. The members of the fire companies had been invited to attend the meeting and offer suggestions and sixteen of the firemen were present.

The question of having a man in the employ of the city to devote his entire time to fire protection was discussed and favorably considered. It was also decided to replace the present cracked fire alarm bell by a new one, which will be located at a convenient place in the city

Suggestions were asked for and submilited by firstness present as to the selection of fire this, the council prof lering to abide by their choice. They however, thought the central should us the choice and the Mayor submilted the names of Robt Widdhon and James Bryne. The former being present defined the office, and David Morgan a name was presented.

However, the appointment was not settled until Theaday, when James Byrne was chosen if a will have an office in the city hall and his duties will be to pairot the city and see to defective flows, back yards, etc., and see that all pressless are kept free from combustibles, and have the same authority to make arrests as a polyceman. He will have full charge of the entire apparatus of the city and is responsible for the same being always in proner condition Wis compensation will be \$100 per imontia.

Managerse entered upon his daties Thursday trepping

Park Record 8/3/1901

# James Byrne Found Dead At Residence

James Byrne, pioneer resident of Park City, was found dead at his residence on Park avenue, last Friday afternoon. He had apparently died Titesday of natural causes.

"Jinmie," as he was affectionately "Jinmie," as he was affectionately known to everyone in town, was born in Bandy, Utah, and moved with his parents to this city some seventy-eight years ago. He was affiliated with the Byth Fargo Co. for many years before his retirement. Mr. Byrne was a charter member of the B, P. O. Elks and served as exalted ruler of that organization some thirty-eight years ago. Ho has always been an active member of the Elks and until some three years ago, he directed the activities of the "Old Timer's Nights," He was a life-long member of St. Mary's Catholic Church.

St. Mary's Catholic Church. "Jimmle" was always the "gentleman" and was the personification of good manners and congentality. He will be sorely missed by his hosts of friends in this community.

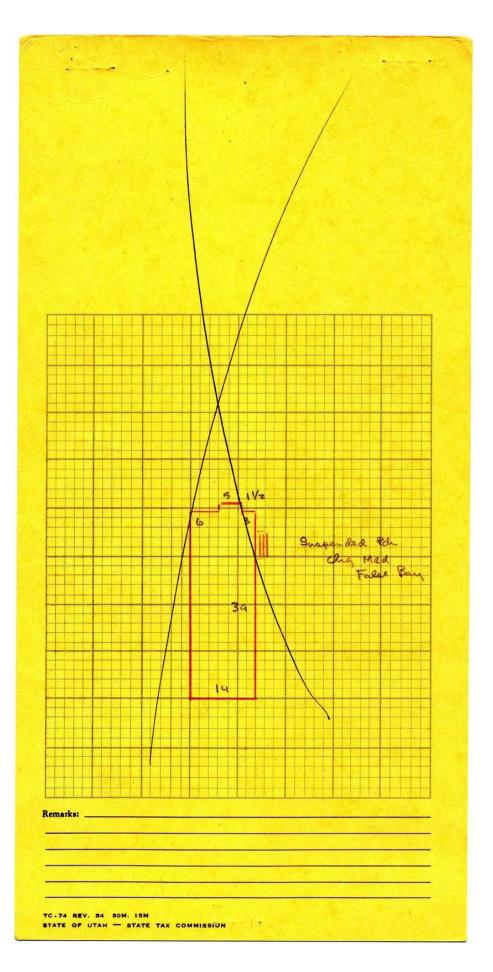
Survivors include a niece, Mrs. Jean York, Salt Lake City, and two nephews, R. E. Ware, professor of zoology at Clemson University, Clemson, S. C., and Cliff Mayne, advertising executive, Berkeley, California.

Recitation of the holy resary was Monday at 8 p.m. at Ofpin Mortuary chapel. Requirem high mass was celebrated Tuesday at 11 a.m. in St. Mary's Catholie Church.

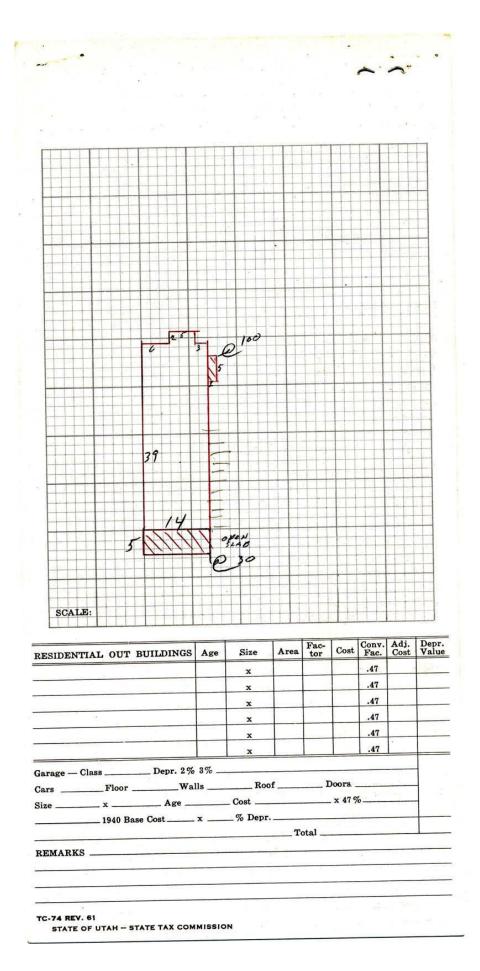
Burial was in the Elks plot in Glenwood cemetery.

Park Record 7/9/1953

100 M			0	111	2	~			-
			۲	C 14	2	1			
-	A BAR							1. 2. 1. C.	
			Sec. 1						
Location		B . 0	<u>EŞ</u>	St No	528		Pan	AR AVE.	
Kind of	Bldg	E Y K	Type 1	St. No.	Con 6	2	585	x 10	3%
Class	1 Ri	ms. <u>4</u>		A REAL PROPERTY AND A REAL		- 1	Factor	Totals	
Stories	Dime	nsions	Cu.	rt.	Sq. Ft. 55		Tuctor	\$ 266	2
2	x						200	-	
	x	×						/	
	x	x	-	Walls		Roof			
Att. Ga		1911 - 19	lr.			-	ditions	/	
-			n of Buildin		None	10			
Foundati	on- Stone	V	Conc	12 -1			/		
Ext. Wa	alls _ CON	MON	BRICK	Class	Sala P		1		
			Walls Mtl	B	U			Nr.	
	pe	1	Mtl Med				/		
	- Small_					1	35	R	
Bays- Small Med Large					P P				
	- Front	1				1		In .	
Rear@						K			
	t Entr.		1		a /			0	
Planters		14 14 74	34 Full	1.1.1			70	6	
				Unfi				a	
	Apt		1	nfin	1	1	The second	1.	
Attic R	ooms Fin.		TubZ		ways			my	1
	Basin	_	Sink	1000	oilet 2			10	
Plumbin	Urls.		Ftns		Shr	-	530	5	
			G		Disp			X	
Heat-	Stove _ H	I.A	_Steam_	_Stkr	Blr Radiant				
			I Pipele	×				R	
Air Cond.						2			
Finish- FirHd. Wd 60					. 4				
Floor- Fir Hd. Wd.					20				
CabinetsMantelsBlt. In TileWallsFloors									
				ixt	1			- de	
	al- Outlet:			Doors_	Sash			-	
	Sash— Wo	od						1	
	Awnings	DRO	LESCE	NCE	- 11- 1			63	
XUN		Jac	ated		1	- (	838	4	
No.	2 2 4 5	1							
Tetal	Additions	1				-	143		
Service - Frank	Built		vg. Do		uction Value			\$ 25	20
Tear I	June		lge 32	Depr. (	Col. 123	4 5 0	5 60 9	16 I E	17
Inf. b	, jou	vrer - Ter	nant -		al. Minus	Depr.			12
	(146		Record - Est.		or Rem.		e	5	
	lel Year	Est. (	and the second se	-	ldg. Value				TEL
Garage	- Class		_Depr. 2% 39	0	Test	De	ors		18
Cars_	Flo	100	Walls					16	
		^	.ge	_ Cost _					
Other_	1000	1		1.	Total Build	ling V	alue	\$	
								Contract of the	
		1		1000	Т_Ву_	1.00	-		



PC 142 Serial Number Owners Name Location Kind of Bldg. Kes Park Ave 528 St. No. \_\_ 3 Class\_ 2849 Type 1 2 3/4. Cost \$ x 102.3% Stories Dimensions Sq. Ft. Factor Totals Totals 556 x x 2915 \$ x x × Att. Gar.-C.P. x Flr. Walls\_ \_ Cl. Description of Buildings Additions Additions Foundation—Stone  $\chi$ Conc. Sills. Ext. Walls \_\_\_\_ Com B Br Roof Type Flat KK Mtl. Dormers-Small. Med. Large Bays-Small \_ Med Large Porches-Front 10 30 21 Rear 10 100 10 10 Porch 0 Planters a Ext. Base. Entry. 0 Cellar-Bsmt. - 1/4 1/2 1/2 1/2 3/4 Full 1/2 Floor Coast 735 Bsmt. Gar. Basement-Apt. Rms. Fin. Rms. Attic Rooms Fin. Unfin. 20 Class Tub. Trays \_ 550 Basin \_ 1 2 \_ Toilet \_2 \_Sink\_ 290 Plumbing Wtr. Sftr. Shr. St. \_ O.T. 5 T Ry Heat-Stove Dishwasher Garbage Disp. 429 H.A. \_ FA \_\_ HW X Stkr \_\_ Elec. Oil \_ \_\_\_ Gas \_Y\_ Coal \_\_\_\_ Pipeless \_ Radiant Air Cond. - Full \_ Zone Finish-Fir.\_ V Hd. Wd. Panel Floor-Fir\_ Hd. Wd Other. Cabinets Mantels. Tile-Walls \_ Wainscot - Floors 01 Storm Sash-Wood D. \_\_\_S. ; Metal D. \_\_ S. 30 Awnings - Metal . Fiberglass Celler 80 **Total Additions** 2145 Year Built 1923 Avg. 1./427 Replacement Cost 5060 Age 2 Obsolescence Owner Tenant-Adj. Bld. Value Inf. by Neighbor - Record - Est. 1.18% Conv. Factor Replacement Cost-1940 Base Depreciation Column 123 4 5 6 530 1940 Base Cost, Less Depreciation 31 Total Value from reverse side ě. Total Building Value 2 C 8 19 23 -Appraised ()\_ 10-JAN Appraised 2 328 .19 By



Philip F. Notarianni Researcher: August, 1978

Date:

Utah State Historical Society Historic Preservation Research Office Structure/Site Information Form

ION	Street Address:	528 Park Avenue		_	PlatPC B	l. 9 Lot 40
IDENTIFICATION	Name of Structure:				T. R.	S.
	Present Owner:	Bonnie K. Deffebach	c/o H.W. Deffe	ebach	UTM:	····
IDEN	Owner Address:	1534 N Beverly Dr., 1	Beverly Hills,	, CA 90210	Tax #:	PC-142
2	Original Owner:		Construction	n Date: @1923	Demolition	Date:
AGE/CONDITION/USE	Original Use:	residentia1				
	Present Use: Disingle-Family Multi-Family Public Commercial	□ Park □ Industrial □ Agricultural	<ul><li>Vacant</li><li>Religious</li><li>Other</li></ul>	12	Occupar	nts:
	Building Condition Excellent Good Deteriorated	: □ Site □ Ruins	Integrity: Unaltered Minor Alteratio Major Alteratio			
STAT	Preliminary Evalua Significant Contributory Not Contributory Intrusion	tion:		Final Register S National Landmark National Register State Register		galanuqua (kuniga (kuniga)
DOCUMENTATION	Photography: Date of Slides: 11/7 Views: Front 🗹 Side 🗆			hotographs: ont □ Side □ Rear □	) Other D	innendensen der "als-dienen von
	Research Sources:	<ul> <li>City Directories</li> <li>Biographical Encyclo</li> <li>Obituary Index</li> <li>County &amp; City Histori</li> <li>Personal Interviews</li> <li>Newspapers</li> <li>Utah State Historical</li> </ul>	es	<ul> <li>LDS Church Arcl</li> <li>LDS Genealogica</li> <li>U of U Library</li> <li>BYU Library</li> <li>USU LIbrary</li> <li>USU LIbrary</li> <li>SLC Library</li> <li>Other</li> </ul>		

Bibliographical References (books, articles, records, interviews, old photographs and maps, etc.):

Summit County Recorder and Assessor Records, Summit County Courthouse, Coalville, Utah The Descret News, July 6,1953, p.B-8. The Salt Lake Tribune, May 11,1970, p.28.

Planning Departme	ent/ Park City Corp	poration	

The 1920's structure is constructed of brick, which was a unique building material in the Park City residential district.

In 1889 the property of Hance O. Young, and in 1892 to Charles A. Tewksbury. Freda De Huff appears as owner in 1896 of lots 40-41. In 1916 it appeared on tax sale rolls, to Summit County. Tax Sale, 1921. During 1930's name of James Byrne and Ben Beveridge, were associated with parts of lots 40 and 41 respectively. In 1947 from Carl Taylor to Golden Taylor.

A brief obituary of James Byrne mentioned his residency in Park City, and at death his age at seventy-three, (July, 1953). Ben H. Beveridge, Sr. was born in 1888. He graduated from the University of Utah as a civil engineer. Beveridge was active in the Park City Masonic and Elks Lodges; and eventually moved to California. He died in 1970.

Statement of Historic	al Significance:
-----------------------	------------------

Aboriginal Americans D Agriculture

□ Architecture

The Arts

Commerce

**YROTSIH** 

5

ARCHITECTURE

Architect/Builder:unknown

**Building Materials:** 

Communication Conservation Education D Exploration/Settlement □ Industry

common brick

Description of physical appearance & significant architectural features:

□ Military Mining □ Minority Groups D Political Recreation

Building Type/Style:

(Include additions, alterations, ancillary structures, and landscaping if applicable)

foundation is stone. The facade now has only an entry with a stone lintel; however, a 1940 tax photo shows the existence at that time of six-over-six double hung frame window,

with stone lintel, just north of the entry. The opening has since been filled-in.

One-story rectangular structure constructed of common brick with a flat roof, the

Religion D Science Transportation

residential

- Socio-Humanitarian