

HISTORIC SITES INVENTORY HISTORIC SITE FORM

PARK CITY MUNICIPAL CORPORATION



USHS Preservation Files

IDENTIFICATION

Property Name (if any): John Prisk House

Address: 502 Park Avenue

Date of Construction: c. 1903 City, County: Park City, Summit County, Utah

Architect/Builder, if known: unknown

Tax Number: PC-144

Current Owner: Hughes Meador LLC

Legal Description (include acreage): ALL LOT 46 BLK 9 PARK CITY SURVEY HQC-431 IQC-85-673 1953-22

M29-657 449-686-687 1362-1119; 0.04 AC

| STATUS / USE | | | | | | | |
|-------------------------------|------------------------|---------------------|---------------|-------------------|--|--|--|
| Original Use: single dwelling | Current Use: single de | | | | | | |
| Property Type: | National Register of | Historic Places: | Evaluation: | | | | |
| Building | Eligible | | Landmark Site | | | | |
| Structure | Ineligible | | Signific | cant Site | | | |
| Site | ☐ Listed, Date: | | ☐ Non Hi | storic | | | |
| | | | | | | | |
| DOCUMENTATION | | | | | | | |
| Photographs: | Research Sources: | | | | | | |
| ☐ Tax Photos | Sanborn Maps | City/ County Histor | ries | Newspapers | | | |
| Prints: 1995 & 2006 | tax Card | Personal Interviews | | Other: | | | |
| Historic | Census Records | Park City Museum | | abstract of title | | | |

DESCRIPTION

| Architectural | Style: Foursquare/pyrar | mid type/Vernacular sty | /le | |
|----------------|----------------------------|----------------------------|------------------|---------------------------------|
| No. Stories: | 1 | | | |
| Number of A | ssociated Structures: | ☐ Accessory building | g(s).# | ☐ Structure(s). # |
| Condition: | Good | Fair | Poor | ☐ Uninhabitable/Ruin |
| Location: | Original location | ☐ Moved (Date: | original locat | ion:) |
| Materials: (D | escribe the visible mate | rials) | | |
| Exterior Walls | s: The exterior walls are | clad in clapboard sidir | ng | |
| Foundation: | The foundation is not vis | sible in the available pho | otographs and t | herefore its material or |
| existence be | verified | | | |
| Roof: The hip | oped roof is sheathed in | shake shingles | | |
| Windows/Do | ors: The façade window | s include a large fixed p | oane with a lead | ded glass transom and a pair of |
| one-over-one | e double-hung wooden s | sash in the same vertica | al opening with | simple wooden casing. The |
| door is panel | ed with a single light | | | |
| Additions: | Major | Minor | None | |
| Alterations: | ☐Major | Minor | None | |
| Describe Add | ditions/ Alterations (Date | es): | | |
| Essential His | toric Form: Retains | | □Do | es Not Retain |
| | | | | |

NARRATIVE DESCRIPTION OF PROPERTY

(Briefly describe the property and its setting. Include a verbal description of the location; a general description of the property including the overall shape, number of stories, architectural style, materials, shape of roof; identify and describe any associated structures; identify any known exterior additions and/or alterations.)

502 Park is a foursquare type house that has been well preserved. The foursquare house, also known as a pyramid house, is one of the three main house types built during the historic Park City mining era. The hipped roof is sheathed with wood shake shingles and has a gabled dormer projecting toward the front façade. A small brick chimney is seen through the rear part of the roof and is visible from the front of the house. The walls are clad in a clapboard wood siding. There is a pair of double hung sash type windows on the left side of the primary façade, and a smaller pair of the same type in the dormer. A large fixed pane window with a transom is present on the right

side of the primary façade next to the door. The door is a frame and panel door with an upper light. The porch is covered, incorporated under the main roof, with lathe turned posts for support. The porch has a decorative frieze atop the posts. The site slopes down significantly from the street and the lower levels are exposed above grade at the rear of the house. A stepped walkway runs along the south of the house. The overall form and materiality of the building remains intact and the building retains its historic value

SIGNIFICANCE

| Historic Era: |
|---|
| Settlement & Mining Boom Era (1868-1893) |
| Mature Mining Era (1894-1930) |
| ☐ Mining Decline & Emergence of Recreation Industry (1931-1962) |

Narrative Statement of Significance:

(Briefly describe those characteristics by which this property may be considered historically significant.)

A structure was present on this site during 1889, as shown on the Sanborn Insurance map of that year. It is likely that it was destroyed in the fire of 1898, and this house was built sometime between 1900 and 1907, again judging from the Sanborn maps. The title history shows that a mortgage was taken out by John Prisk in 1903, making that the most likely year that this house was constructed.

John Prisk appears on the 1900 census, living on Main Street at that time with his wife Emelynn. He is noted as working as a stationery engineer for a mine. They lived in Park City until 1914, when they moved to Salt Lake City, but retained ownership of the house, and rented it out.

During the 1920 census the house was rented by Donet Desrochers, his wife Leona and their two daughters. Donet was born in Canada, and is listed as working as a life insurance agent during 1920. No other information could be found on them. The house does not appear on the 1930 census, indicating that it was vacant at that time.

John Prisk moved back to the house in 1935. His wife had died in 1920 while they were living in Salt Lake, and he lived at this house with his aunt Elizabeth Williams. He worked as a butcher at Welch, Driscoll, and Buck grocery store at that time. He died in 1945 and the property was transferred to his brother Martin, who then transferred it to his other brother Charles. The house is currently owned by Hughes Meador LLC

REFERENCES

Boutwell, John Mason and Lester Hood Woolsey. *Geology and Ore Deposits of the Park City District, Utah*. White Paper, Department of the Interior, United States Geological Survey. Washington: Government Printing Office, 1912.

Carter, Thomas and Peter Goss. *Utah's Historic Architecture, 1847-1940*. Salt Lake City: Center for Architectural Studies, Graduate School of Architecture, University of Utah and Utah State Historical Society, 1988.

Hampshire, David, Martha Sonntag Bradley and Allen Roberts. *A History of Summit County*. Coalville, UT: Summit County Commission, 1998.

National Register of Historic Places. Park City Main Street Historic District. Park City, Utah, National Register #79002511. Peterson, Marie Ross and Mary M. Pearson. *Echoes of Yesterday: Summit County Centennial History*. Salt Lake City: Daughters of Utah Pioneers, 1947.

Pieros, Rick. Park City: Past & Present. Park City: self-published, 2011.

Randall, Deborah Lyn. *Park City, Utah: An Architectural History of Mining Town Housing, 1869 to 1907*. Master of Arts thesis, University of Utah, 1985.

Ringholz, Raye Carleson. Diggings and Doings in Park City: Revised and Enlarged. Salt Lake City: Western Epics, 1972.

Ringholz, Raye Carleson and Bea Kummer. Walking Through Historic Park City. Self-published, 1984.

Thompson, George A., and Fraser Buck. *Treasure Mountain Home: Park City Revisited*. Salt Lake City: Dream Garden Press, 1993.

PHOTOS

(Provide several clear historical and current photos of the property as well as locational maps indicating the location of the property in relation to streets or other widely recognized features.)







502 Park Avenue. Northwest oblique. November 2013.

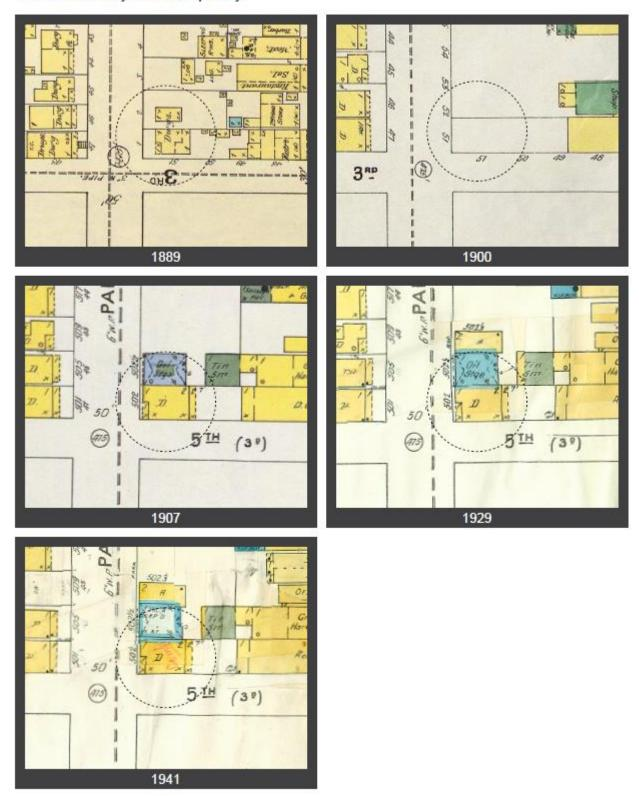


502 Park Avenue. West elevation. November 2013.

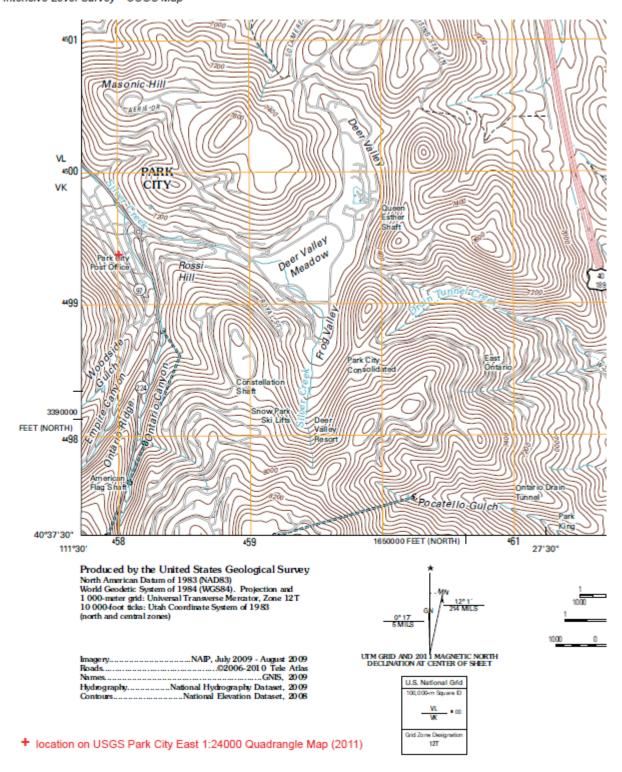


502 Park Avenue. Southwest oblique. November 2013

502 Park Avenue, Park City, Summit County, Utah Intensive Level Survey—Sanborn Map history







TITLE SEARCH FORM

[Obtain information from title abstract books at County Recorder's Office]

Tax Number: PC-144

Address: 502 Park Avenue

ity: Park City, UT

Current Owner: Hughes Meador LLC Address: (see historic site form for address)

Legal Description (include acreage): PC BK9 L46 (see historic site form for complete legal

description)

| (SELLER) | GR | ER) | TYPE OF DOLLAR TRANSACTION AMOUNT | DOLLAR AMOUNT | COMMENTS |
|--|---------------|-----------------------------|-----------------------------------|------------------|--|
| Edwd. P. Ferry David C. McLaughlin | David C. McL | aughlin. | Μ | | L1-2, 7-12, 22-23, 32, 35-39, 42-46] |
| David C. McLaughlin Arthur Harrison | Arthur Harris | ion | W | | "All L1,46. Part L2,45" |
| Arthur & May Harrison David C. McLaughlin | David C. M | cLaughlin | W | | "[All L1&46], S.5ft. of Lots 2 & 45" |
| David C. & Henrietta McLaughlin David D. Erwin | David D. E | Erwin | W | | "[All L1&46], S.5ft. of Lots 2 & 45" |
| David D. Erwin, et ux | Mm. Mon | Wm. Montague Ferry 2nd | W. | | "1,2 pt.3 pt.44,45,46, ex. 9ft. of N side of 3844" |
| Wm M. & Ednah T. Ferry John Prisk | John Pris | sk | W.D. | | "46" |
| John Prisk et ux | Nestern | Western Loan & S. Co. | Mortg. | \$1000.00 | "46" |
| Martin Prisk Chas T. Prisk | Chas T. F | Prisk | Q.C.D. | | "46" |
| Chas T. Prisk Mrs. Alta Collard | Mrs. Alta | Collard | W.D. | | "46" |
| Mrs. Alta Collard Kurt W. Lingman | Surt W. I | ingman | W.D. | | "46" |
| Kurt W. Lingman, et ux | loe Gro | ver | W.D. | | "46" |
| Joe Grover Timothy J | Fimothy J | Timothy J. & Lynn D. Heydon | Q.C.D. | | "46" |
| Timothy J. & Lynn D. Heydon Philip D. | Philip D. | Philip D. & Karen W. Hughes | W.D. | | "45,46" |
| Philip D. Hughes | Hughes | Hughes Meador LLC | Q.C.D. | | [L45 & L46] |
| | | | | | |
| | | | | | |

Researcher: John Ewanowski, CRSA Architecture

Date: 4/2/2014

John Prisk Called

Last Saturday morning John Prisk, a well known resident died at the Miners' hospital following a heart attack. Mr. Prisk had been in failing health for sometime, but continued with his work until he was taken to the hospital three days before his death.

Born February 10, 1871, in Ashley, Pennsylvania, a son of Martin and Mary J. Prisk, he moved to Park City in 1888, where he resided until 1914, when he moved to Salt Lake City. In 1934 he returned to Park City and had resided here since.

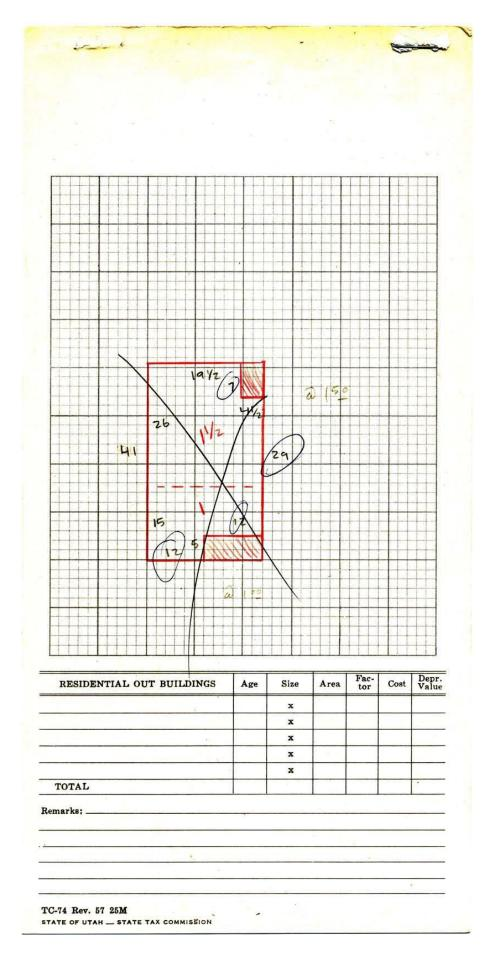
He was married to Emmlyne Freeman in Park City in 1898. She died in February, 1920, in Salt Lake City. At the time of his death Mr. Prisk was employed as a butcher at Welsh, Driscoll and Buck general store.

Survivors include two brothers, Martin Prisk, Detroit, Michigan, and Charles T. Prisk, Sait Lake City.

Funeral services were conducted Monday at 2 p. m. in the Community church by Rev. Robert L. Bates. Burial was in Mt. Olivet cemetery, Salt Lake,

Park Record 3/8/1945

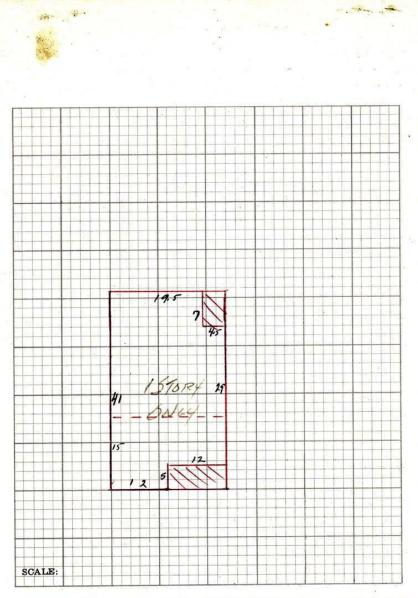
| * | ial No | | | * |
|--|--|---------------------------------------|--|------------|
| | | | | |
| Location Kind of Bldg. RES | St. No. | 507 | Parke | AVE |
| Class 3 | Type 1 2 34. | | | x% |
| Stories Dimensions | Cu. Ft. | Sq. Ft. | Factor | Totals |
| x x | | 892 | e de | \$ 1780 |
| 1½ x x | | 592 | | 640 |
| x x | | | | |
| | rWalls _ | Cl | _ | |
| Description o | f Buildings | None | Additions | V += 0 |
| Foundation—Stone | on S | None _ | | Vacated |
| Insulation—Floors \ Wa | lls Clgs. | 1 | | Boarded |
| Roof Type | MEY. S. De | a /zval | | up |
| Dormers—Small Med | | | | 20% |
| Bays — SmallMed. | Large . | 100 | 1.0 | 085 |
| | <u> </u> | @ | 46 | |
| Rear | 3 | <i>w</i> | 46 | |
| Porch | | @ — | | |
| Metal Awnings | Mtl.\Rail | @ / | | |
| Planters | | | | |
| Cellar-Bsmt. — ¼ ½ ½ ¾ ¾ | | | | |
| Bsmt. AptRooms F | | | | |
| Attic Rooms Fin. | Unfin. 🛆 | · · · · · · · · · · · · · · · · · · · | | |
| (Class I | TubTr | alvs | | |
| Plumbing Basin S Wtr. Sftr | | O.T. | | |
| Dishwasher | , | isp. | 315 | - |
| Built-in-Appliances | | | | |
| Heat—Stove V H.A. S | | 1 | | |
| Oil Gas X Coal | Pipeless | Radiant | | |
| Air CondHd. \ | wa / | | | |
| Floor— Fir Hd. Wo | | er | | |
| Cabinets Mantels | / | | 1 | - |
| Tile - WallsWains | | | - 5 | THE PERSON |
| Storm Sash- Wood D | S; Metal D. | s | | - |
| | | | | |
| | | - | 1401 | |
| Total Additions | Language | A Walus | 761 | \$ 2841 |
| Year Built 1906 Avg. | | it Value | 20 % | 1 |
| Owner - Tenant | 2273 | | | |
| Neighoot - Record | Dept. | Col. 1 2 3 4 5 | | \$ 818 |
| Remodel Year Est. Cos Garage – Class De | | nt Value Minus | The state of the s | 010 |
| Garage - Class De | | | | 1 2 |
| Size x Age | | | | 6 |
| | IS COLUMN TO SERVICE STATE OF THE SERVICE STATE STA | | | |
| Other | | | | |





.....OF

| ocation Res | St. : | No. 50 | 2 | Park | Au. | e |
|--|-----------------------------------|-------------|---------|-----------|-----|-----------|
| ind of Bldg. | Type 1 2 3 4 | Cost \$ | 4 | 023 | | x /64.5 % |
| tories Dimensions | Sq. Ft. | Factor | | Totals | | Totals |
| 1. (:) | 893 | | 8 4 | 1204 | | |
| 19N x 7 x | - 1 - | | | | | |
| x x | | | | | | |
| tt. Gar.—C.P X F | lr Walls | Cl. | | | | |
| tt. Gar.—C.Px F | me di aleman estati de disperso d | | | Additions | | Additions |
| | | C:lla | ~ | | | |
| oundation—Stone X | - 1 | 11 |) | | | |
| coof Type | Mu +/5 | She ! | qual | 200 FU | 4 | |
| oof Type | _ Mtl// | 7-77 | 7 5 5 5 | | | |
| ormers—Small Med | | | | | | |
| Bays-Small Med _ | Large. | 2# @ / | 50 | 90 | | |
| Porches—Front | 32 | # 7 | 25 | 40 | | |
| lear | | | | | | |
| | | | | | | 110 |
| Planters | | @ | | | | |
| Ext. Base. Entry | Full 593 | Floor | | 633 | | |
| | % Full | F 1001 | | | | |
| Bsmt. Gar. | 721 1 | Ďa | | | | |
| Basement-Apt Rms. Attic Rooms Fin | Fin | mis | | | | |
| Attic Rooms Fin. | Onlin. | Two rea | | | | |
| Plumbing Class / Basin / Wtr. Sftr. | Sink / | Toilet/ | | | | |
| Plumbing Wtr. Sftr. | Shr. St | O.T | | 550 | | |
| Dishwasher | Garbag | ge Disp | | | - | |
| Heat—Stove H.A FA | <u>У_нw</u> st | kr Elec | | 360 | | |
| Oil Gas X_ Coal | _ Pipeless | _ Radiant . | | | - | |
| Air Cond. — Full | Zone | | | | + | |
| Finish—Fir Hd. Wo | iF | Panel | | | - | |
| Floor-Fir. / Hd. W | d 0 | ther | | | + | |
| Cabinets/ Man | tels | | | | + | - |
| Tile -WallsWain | scot | Floors | | | + | - |
| Storm Sash-Wood DS | | | | | + | |
| Awnings — Metal | | | | 1-1- | + | |
| Allies and the state of the sta | | | | | + | |
| | | | | | + | - |
| | | | | | + | - |
| Total Additions | | | | 1873 | | |
| Year Built 1906 Avg. | 1. Repla | acement Co | st | 6077 | | |
| Age | | lescence | | | | |
| (Owner - Tenant- | | Bld. Value | • | | | |
| Inf. by Neighbor - Record | To a | . Factor | | 118 | | |
| Panla | cement Cost- | | 1 | 7/7/ | | |
| | ciation Colum | | | 31.08 | 00 | |
| | Base Cost, Less | CATA | | 2729 | | |
| Total Value from reverse sig | | . Dopreciat | | | | |
| TOTAL VALUE TROM TEVELSE SIG | | | | 2.22 | 4 | |
| | motel 1 | Building V | alne | 8 222 | 0.0 | 1 |



| RESIDENTIAL OUT BUILDINGS | Age | Size | Area | Fac- tor | Cost | Conv. Fac. | Adj. Cost | Depr. Value |
|--|-----|-----------------|------|-------------|--------|---------------|--------------|----------------|
| | | x | | | | .47 | | |
| | | x | | - 2 | 1 | .47 | | |
| | | × | | | | .47 | | |
| | | x | | | | .47 | | |
| | | x | | | | .47 | | |
| 1 2 - | | x | | | | .47 | | J. U. |
| Garage — Class Depr. 2 % Cars Floor Wal Size x Age | | | | | | | | |
| | _ | . Cost | | | x 47 % | 6 | | |
| CarsFloorWal | _ | . Cost | | | x 47 % | 6 | | |
| Cars Floor Wal Size x Age 1940 Base Cost | x | Cost _% Depr | T | | x 47 % | 6 | | |
| Cars Floor Wal Size x Age | x | Cost _% Depr | T | | x 47 % | 6 | | |
| Cars Floor Wal Size x Age 1940 Base Cost | x | Cost _% Depr | T | | x 47 % | 6 | | |
| Cars Floor Wal Size x Age 1940 Base Cost | x | Cost _% Depr | T | | x 47 % | 6 | | |

Researcher:

Philip F. Notarianni August,1978

Date:

SU-10-90 Site No..

Utah State Historical Society Historic Preservation Research Office

Structure/Site Information Form

| red. | | | | | | |
|-------------------|---|---|---|---|--------------|--|
| IDENTIFICATION至 | Street Address: | 502 Park Avenue | | | Plat po | Bl. ₉ Lot ₄₆ |
| CAT | Name of Structure: | | | | | R. S. |
| II. | Present Owner: | Timothy J. and Lynn I |). Heydon c/o Ph | nillip D. & F | | |
| IDEN | Owner Address: | W. Hughes, 1705 Tonal | | | | DC 144 |
| 2 | Original Owner: | m. magney. 1709 Tollar | Construction [| | Demolitic | PC-144 on Date: |
| | Original Use: | residential | | 61903 | | The date. |
| AGE/CONDITION/USE | Present Use: Single-Family Multi-Family Public Commercial | □ Park □ Industrial □ Agricultural | □ Vacant □ Religious □ Other | | Occupa | ants: |
| AGE/ | Building Condition Excellent Good Deteriorated | n: □ Site □ Ruins | Integrity: □ Unaltered □ Minor Alterations □ Major Alterations | | • | |
| STATI | Preliminary Evalua Significant Contributory Not Contributory Intrusion | ition: | _ N | nal Register S lational Landmark lational Register tate Register | | in in the second common and a second and a s |
| 4 | Photography: Date of Slides: 11/2 Views: Front Side © | | Date of Photo Views: Front | ographs: | Other 🗆 | and the state of t |
| DOCUMENTATION | Research Sources: Abstract of Title Plat Records Plat Map Tax Card & Photo Building Permit Sewer Permit Sanborn Maps | © City Directories ☐ Biographical Encyclop © Obituary Index © County & City Historie ☐ Personal Interviews ☐ Newspapers © Utah State Historical S | edias 🖂 | D LDS Church Arch LDS Genealogical U of U Library BYU Library USU LIbrary SLC Library Other | ives | |
| | Summit County Reco Sanborn Maps, Park | ferences (books articles record order and Assessor Reco c City, Utah, 1889,1900 The Past, Present, Fut | ords, Summit Cou | ınty Courthou | use, Coalvil | |

ARCHITECTURE

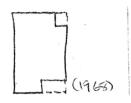
Architect/Builder: unknown **Building Materials:** wood Building Type/Style: residential

Description of physical appearance & significant architectural features: (Include additions, alterations, ancillary structures, and landscaping if applicable)

One-and-a-half story frame dwelling, having a hip style roof with a small roof dormer facing west. The structure is rectangular-shaped with a porch at the southwest corner. Ornamental wood work is still evident along the upper portion of the porch. Dormer windows remain double-hung, as do those on the north part of the facade. The window on the porch section if a picture window with transom. The building is assissed with aluminum siding.



Not on the 1900 Sanborn Map.



Statement of Historical Significance:

- ☐ Aboriginal Americans
 - ☐ Agriculture ☐ Architecture
 - ☐ The Arts
 - □ Commerce
- □ Communication □ Conservation
- □ Education
- □ Exploration/Settlement
- □ Industry
- □ Military
- □ Mining
- ☐ Minority Groups □ Political
- □ Recreation
- □ Religion
- ☐ Science
- ☐ Socio-Humanitarian
- ☐ Transportation

A dwelling owned by the Prisk family, Park City merchents, and remaining close to

its original appearance. Thus, contributory to the district.

Arthur Harrison appeared as owner of record in 1887. In 1903 John Prisk was granted a Warranty Deed by William M. Ferry; and in the same year took out a \$1000 mortgage from Western Loan and Savings Co. (redeemed 1907). Records indicate that during the 1930's John Prisk was "partially" paying tax payments. In 1945 property went from Charles F. Prisk to Mrs. Alta Collard; then "apparently" one of many homes owned by Joe Grover.

Charles T. Prisk operated a news, book, and stationery store in Park City, John Prick was his brother, who died in Park City at the age of seventy-three in March, 1945.