

HISTORIC SITES INVENTORY HISTORIC SITE FORM

PARK CITY MUNICIPAL CORPORATION



IDENTIFICATION

Property Name (if any): Howard V. Alston House

Address: 450 Park Avenue

Date of Construction: 1926 City, County: Park City, Summit County, Utah

Architect/Builder, if known: unknown

Tax Number: 447-MAIN-1-1AM

Current Owner: Mark W. Stemler

Legal Description (include acreage): LOT 1 FIRST AMENDED 447 MAIN STREET SUBDIVISION; ACCORDING TO THE OFFICIAL PLAT ON FILE IN THE SUMMIT COUNTY RECORDERS OFFICE CONT 3750 SQ FT OR 0.09 AC MARK W STEMLER TRUSTEE OF THE UTAH REVOCABLE TRUST AGREEMENT 1632-1582 & MARK STEMLER TRUSTEE OF THE UTAH TRUST1690-1721 AS THEIR INT MAY APPEAR

STATUS / USE					
Original Use: single dwelling	Current Use: single d	lwelling			
Property Type:	National Register of	Historic Places:	Evaluation	on:	
Building	Eligible		Landr	nark Site	
Structure	Ineligible		Signif	icant Site	
Site	☐ Listed, Date:		□ Non F	Historic	
DOCUMENTATION					
Photographs:	Research Sources:				
Tax Photos	Sanborn Maps	City/ County Histori	es	Newspapers	
Prints:	tax Card	☐ Personal Interviews		Other:	
Historic	Census Records	Park City Museum		abstract of title	

DESCRIPTION

Architectural	Style: Rectangular Bloc	ck type			
No. Stories: 1					
Number of As	ssociated Structures:	☐ Accessory building	g(s).#	☐ Structure(s). #
Condition:	Good	Fair	Poor	Uninhabitab	ole/Ruin
Location:	Original location	☐ Moved (Date:	original locati	on:)
Materials: (De	escribe the visible mate	rials)			
Exterior Walls	: Asbestos shingles				
Foundation: T	ax cards note a partial	concrete foundation			
Roof: Gable r	oof form sheathed in co	orrugated metal			
Windows/Doc	ors: large fixed casemer	nt type			
Additions:	Major	Minor	None		
Alterations:	Major	Minor	None		
Describe Add	litions/ Alterations (Date	es):			
Essential Hist	oric Form: Retains		Do	es Not Retain	

NARRATIVE DESCRIPTION OF PROPERTY

(Briefly describe the property and its setting. Include a verbal description of the location; a general description of the property including the overall shape, number of stories, architectural style, materials, shape of roof; identify and describe any associated structures; identify any known exterior additions and/or alterations.)

This house was originally constructed in the summer of 1926 but material deconstruction over time and a recent reconstruction render it ineligible for National Register consideration. As it stands now, the house is rectangular in shape with a gabled roof running perpendicular to the street (the west gable end fronts on Park Avenue). Dormers on both the north and south roof slopes create gable ends but stay within the rectangular footprint of the house. An approximately 6 foot square entryway projects out of the rectangular volume toward Park Avenue and has a small gable roof in line with the larger, taller roof of the house. The roof is clad in asphalt shingles. The exterior walls are clad in clapboard wood siding, which was not used as often as drop wood in Park City. The front entryway includes a wood panel door with a three-pane upper light. It is flanked on either side by a three vertically oriented casement window. Window and door trim is typically simple dimensioned lumber, painted red. Doors and windows are obviously replacements, as they do not match the historic materials or typology of those of historic Park City.

The house is a dramatic change from the original house. The enclosed entry structure was added after the historic period. The asbestos siding called out on 1950s tax cards has been removed and replaced with clapboard siding. The setting has been dramatically changed. 456 and 460 Park Avenue have been demolished, leaving no other houses between 450 Park and the corner of Fifth. The historic feeling of a dense mining housing neighborhood, typical of Old Town, was essentially lost when these neighboring houses were torn down. The most recent renovation of 450 Park (c. 2014) included disassembly of the house, and virtually all of the historic materials remaining at that time have been lost. The scale of the house was expanded drastically, and historically inaccurate materials were used in the reconstruction. The cumulative formal and material changes have diminished its historic value.

SIGNIFICANCE
Historic Era:
Settlement & Mining Boom Era (1868-1893)
Mature Mining Era (1894-1930)
☐ Mining Decline & Emergence of Recreation Industry (1931-1962)
Narrative Statement of Significance:
(Briefly describe those characteristics by which this property may be considered historically significant.)

Howard V. Alston bought this property in 1926 from Summit County, which had acquired it after unpaid taxes by the previous owner, Alice Thiriot. A previous house on the property was built around 1900 by Alice and her husband Joseph P. Thiriot. Alston began work on a new house immediately after buying the property, as noted by the July 23, 1926, Park Record, "Among the new home owners this summer will be Supt. H.V. Alston. Mr. Alston is now building a five room house on Park Avenue." Born in Sanpete County, Utah, in 1887, Alston grew up in Salt Lake City, eventually attending the University of Utah. He is credited as being one of the engineering students who designed the block U on a mountainside northeast of campus, now an icon of the university. Alston married Maude Clare MacNamara in 1917. He went on to get a Ph.D. from the University of California and started his career as a principal at various Utah schools. He became the superintendent of the South Summit School District and finally the Park City superintendent in 1921, a job he had until his death in 1937. Maude continued to own the house, living at 450 Park with their son Howard Jr. and daughter Maxine, until she sold the property to Arthur and Mary Lefler in 1946.

The Leflers owned 450 Park until 1951, when they sold it to longtime owners Keith and Thelma Lindsay. The Lindsays owned the house until 1984. It has had numerous owners since that time, and is currently owned by trustee Mark Stemler, who was the owner at the time of the recent reconstruction.

REFERENCES

Boutwell, John Mason and Lester Hood Woolsey. *Geology and Ore Deposits of the Park City District, Utah*. White Paper, Department of the Interior, United States Geological Survey. Washington: Government Printing Office, 1912.

Carter, Thomas and Peter Goss. *Utah's Historic Architecture, 1847-1940.* Salt Lake City: Center for Architectural Studies, Graduate School of Architecture, University of Utah and Utah State Historical Society, 1988.

Hampshire, David, Martha Sonntag Bradley and Allen Roberts. *A History of Summit County*. Coalville, UT: Summit County Commission, 1998.

National Register of Historic Places. Park City Main Street Historic District. Park City, Utah, National Register #79002511. Peterson, Marie Ross and Mary M. Pearson. *Echoes of Yesterday: Summit County Centennial History*. Salt Lake City: Daughters of Utah Pioneers, 1947.

Pieros, Rick. Park City: Past & Present. Park City: self-published, 2011.

Randall, Deborah Lyn. *Park City, Utah: An Architectural History of Mining Town Housing, 1869 to 1907.* Master of Arts thesis, University of Utah, 1985.

Ringholz, Raye Carleson. *Diggings and Doings in Park City: Revised and Enlarged*. Salt Lake City: Western Epics, 1972. Ringholz, Raye Carleson and Bea Kummer. *Walking Through Historic Park City*. Self-published, 1984.

Thompson, George A., and Fraser Buck. *Treasure Mountain Home: Park City Revisited*. Salt Lake City: Dream Garden Press, 1993.

PHOTOS

(Provide several clear historical and current photos of the property as well as locational maps indicating the location of the property in relation to streets or other widely recognized features.)











450 Park Avenue. Northwest oblique. April 2016.



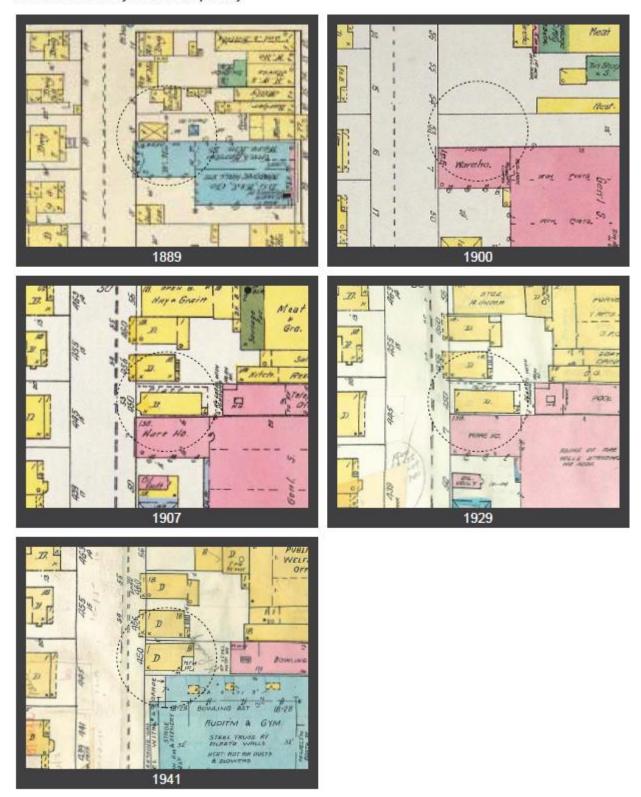
450 Park Avenue. West elevation. April 2016.

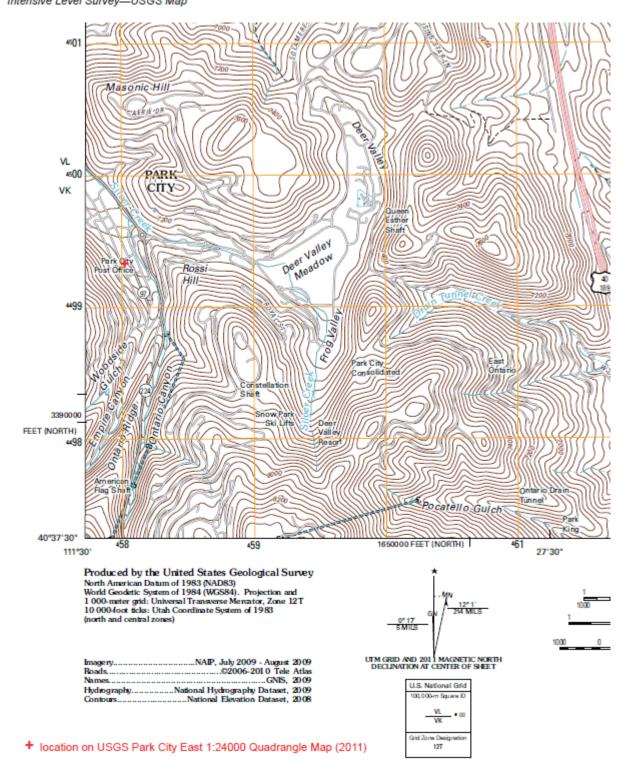


450 Park Avenue. Southwest oblique. April 2016.

MAPS

450 Park Avenue, Park City, Summit County, Utah Intensive Level Survey—Sanborn Map history





TITLE SEARCH FORM
[Obtain information from title abstract books at County Recorder's Office]

Tax Number: 447-MAIN-1-1AM (parent: PC-160)

Address: 450 Park Avenue Park City, UT

Legal Description (include acreage): Lot 1 447 Main Street Sub., fmr. PC BK10 L20

Current Owner: Mark Stemler (tr.)
Address: (see historic site form for address) Address:

TRANSACTION DATES	GRANTOR (SELLER)	GRANTEE (BUYER)	TYPE OF DOLLAR TRANSACTION AMOUNT	DOLLAR AMOUNT	COMMENTS
12/10/1879	Frederick A. Nims	Joseph & Edward Thiriot	M		"20"
7/12/1889	Edward Thiriot, et al	Joseph P. Thiriot	W		"13,20"
4/12/1894	Jos. P. Thiriot & wife	Sam J. Kenyon, trustee	Trust Deed	\$1,000.00	"13,20"
2/15/1897	Joseph P. Thiriot	Alice Thiriot	War. D.		"13,20"
11/12/1898	Alice Thiriot	J.H. Deming	Mortgage	\$1,000.00	"13,20"
12/11/1899	Alice H. & J.P. Thiriot	Thomas Quayle	Mortgage	\$1,000.00	"13,20"
7/12/1926	Summit County	Howard V. Alston	Deed		[after 1919 tax sale] "20, except Ely 10 ft."
7/31/1926	Howard V. Alston, et ux	Columbia Savings & Loan Assn.	Mtg.		"20, except E"ly 10 ft."
11/1/1929	Ketchum Builders Supply Co.	H.V. Alston	N. of Lien		"20 with exceptions"
4/5/1930	Howard V. Alston vs.	Alice Thiriot et al	Lis Pendens		
9/17/1930	Howard V. Alston	vs. Alice Thiriot et al	Decree		[judgement clearing title]
4/20/1937	Howard V. Alston	Maude Claire Alston	W.D.		"20 except rear 10 ft"
4/18/1946	Maude Claire Alston, widow	Arthur W. & Mary M. Lefler	W.D.		
11/20/1951	Arthur W. Leffer, et ux	Jean L. Prather	W.D.		
11/20/1951	Jean L. Prather	Keith & Thelma Lindsay	W.D.	\$1,400	
6/19/1984	Keith & Thelma Lindsay	L'Deane Trueblood	W.D.		

Researcher: John Ewanowski, CRSA Architecture

Date: 4/22/2016

Planning Department/ Park City Corporation

TITLE SEARCH FORM
[Obtain information from title abstract books at County Recorder's Office]

Tax Number: 447-MAIN-1-1AM (parent: PC-160)

Legal Description (include acreage): Lot 1 447 Main Street Sub., fmr. PC BK10 L20

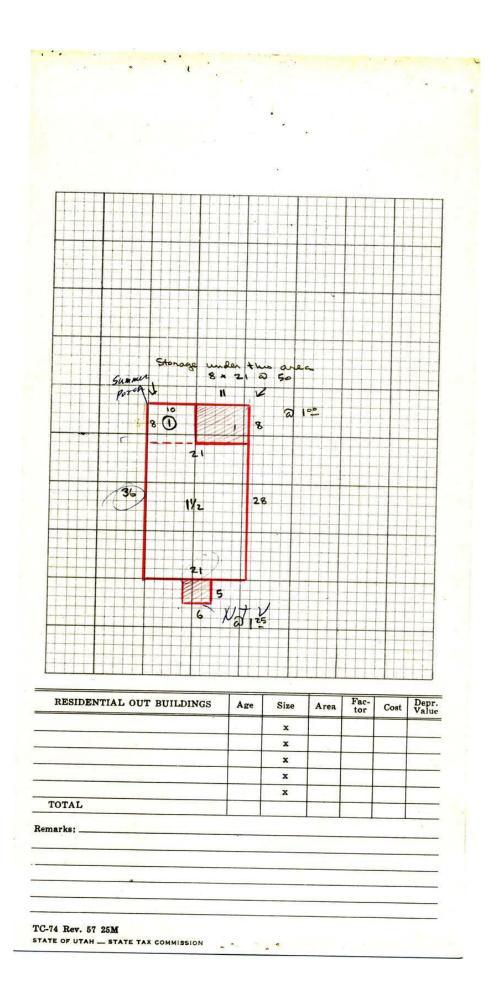
City: Park City, o. Current Owner: Mark Stemler (tr.) (see historic site form for address) Address: 450 Park Avenue

TRANSACTION DATES	GRANTOR (SELLER)	GRANTEE (BUYER) TRANSACTION AMOUNT	TYPE OF TRANSACTION	DOLLAR AMOUNT	COMMENTS
4/13/1998	L'Deane Trueblood	Capricorn Creations LLC	W.D.		
5/1/1998	Capricorn Creations LLC	L'Deane Trueblood	W.D.		
5/5/1998	L'Deane Trueblood	KH Traveller Dev. Inc.	W.D.		
1/4/1999	KH Traveller Dev. Inc.	Harriet Henry	W.D.		
1/11/1999	Hamiet Henry	Harriet W. & David S. Henry	W.D.		
2/28/2003	Harriet W. & David S. Henry	David S. Henry Mark & Heather Stemler	W.D.		
10/16/2003	Mark & Heather Stemler	Whiskey Works II LLC	W.D.		
1/22/2004	Whiskey Works II LLC	SL Exchange Accom. 85 LLC	W.D.		
4/11/2005	SL Exchange Accom. 85 LLC	Mark Stemler (tr.)	Q.C.D.		

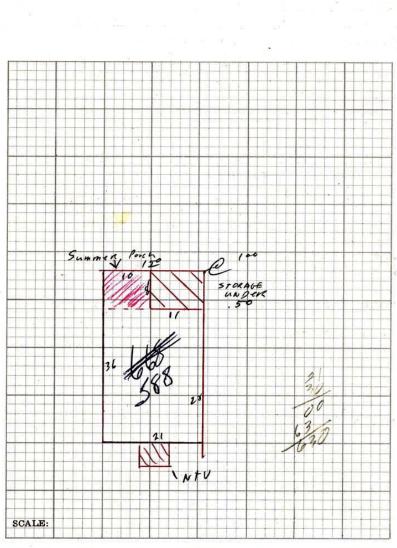
Researcher: John Ewanowski, CRSA Architecture

Date: 4/22/2016

	n			100		2	/	2
Kind of	Bldg. RES		_ St. No.	430	1-14	gar,	M	ane
Class _	. 3			Cost \$	12 0	14	_	X%
Stories	Dimensions		Cu. Ft.	Sq. Ft.		Factor		Totals
1	x x			676			\$	1417
1/2	But X			596				614
	x x							
Gar.—C	Carport x	Flr	Walls _	Cl				
	Descriptio				Ad	ditions		
Foundat	tion-Stone	_ Conc	/	None 🗸				
	alls ASB, SH	IAKES	ON SI	DING	-		j 77.	
	on—Floors				-	127		
Roof Ty	pe GABL	Mtl.	SHI	ír	-			
Dormer	s-SmallN	Ied	Large					
	SmallMed				-			
Porches-Front 30" @ 125						38		
Rear _			880	100	-	88		
Porch _		-	@	2				
Metal A	wnings	Mtl.	Rail		-			
Basement Entr@							l.	
Planters@								
Cellar-Bsmt. — ¼ ¼ ½ ¾ ¾ Full Floor								
	ptRooms	61		15				
Attic R	ooms Fin.		Unfin					
Class Tub Z Trays 3						50		
Basin Sink Toilet						50		
Flumbii	Wir. Sitr.				+			
220 907 0	Dishwasher	G	arbage Dis	p	-			
	-Appliances			1/	-			
	Stove H.A				1			
Oil	Gas \ Coal _	Pipel	lessI	Radiant	- 0	109		
Air Con					-			
	FirHd.				1			
	Fir Hd. V				-			
	sMante				-	70		
	VallsWair		00-		-	- 4		
	Sash— Wood D		Metal D.	L_ s	-			
Stone	age 8 × 21 a	50			-	84		
			-,		-			_,
Total A	dditions				LU	16		15/6
Year Bu	ailt 28 1944 Ave	. 22	Current	Value			\$	3547
Jan In	Age			ion Adj.		%		
Inf. by	Owner - Tenant - Neighbor - Record			dg. Value		The state of		
Remode	abt I Year 1954 Est. Co			l. 1 2 3 4 Value Minu	-	54%	\$	1014
	- Class D			The same of the sa		•	4	717
	Floor							
	x Ag					- 1		
		-	COST	The second secon	X	V/0		



-			_			
			Do	110		
	-		Soviel	160)	OF Card Number
	27A*1		Seriai 1	umber		Card Number
	Name			(0)		
Location		0 .			20 0 1	
	Bldg	K-es			50 Park	
Class	3		Type 1 2 3 4.	Cost \$ _		x_/oc
Stories	Dimens	ions	Sq. Ft.	Factor	Totals	Tota
/	x	x	588		\$ 2758	\$
	x	х				e la l
16 NO 1882	x	х				
Att. Gar.			Flr Walls_	Cl		
	Des	scription	n of Buildings		Additions	Addition
Foundati	on—Stone _	,	Conc	≼Sills. ≯		
Ext. Wal	lls Na Lop 5.	X	(A)			
			Mtl 52			
			ed Larg			
			Large _			
Porches-	Front		87	@		
Rear	-		87	0 10	0 88	
			80			
			il .		100	
		1/2 1/3	3/4 Full _X F	loor <u>ton</u>	629	
Bsmt. Ga				2	7-101	
			Fin. Rm		323	
Attic Roo	ms Fin		Unfin			
	Class _	1	Tub. * ? * To	rays	550 370	
Plumbing	Wtr. Sf	tr.	Shr St	let	105	
	Dishwas	sher	Garbage I	O.1	105	
Ieat—Sto			X HW Stkr		293	
			_ Pipeless R		Partin St.	
ir Cond.	— Full _		Zone			
inish—F	ir. <u>/</u> I	Id. Wd	lPane	el		
Floor—Fin	r	Hd. W	dOther	r		
Cabinets	-	_ Mant	cels			
			scot Flo			
			; Metal D	_ s	30	
			Fiberglass	the C		
STO	RAGE	-	83	PC 50	0 44	
			2			1
otal Addi	itions	u			2754	
ear Buil	t/924	Avg.	1. /924 Replacem	ent Cost	5512	
	1954	Age	2. Obsolesce	2:		Pa.1
lem ,	Owner - Tea	ant	Adj. Bld.	Value		
(Record .	- Est. Conv. Fac	tor	115 %	r,
(Neighbor - 1		CONTRACTOR OF THE PROPERTY OF	Rage	7	1
lem of the first term of the f		Replace	ment Cost—1940	Dase		
(45	ation Column		345	
(Depreci		2 3 4 5 6		
nf. by {		Depreci 1940 Ba	ation Column	2 3 4 5 6	SA LA	
nf. by {		Depreci 1940 Ba	ation Column	2 3 4 5 6 reciation	s DEC	- 1050



RESIDENTIAL OUT BUILDINGS	Age	Size	Area	Fac- tor	Cost	Conv. Fac.	Adj. Cost	Depr. Value
		x				.47		, ,
		x	1		5	.47		
		x				.47		
4		x	:~			.47		
		x				.47	10	
¥8		x				.47		
Cars Floor Wall Size x Age 1940 Base Cost :	100-	Cost			x 47 %			80
10/00	u14		То	tal		V.		
REMARKS	N.							
			_					

Researcher: Date:

Philip F. Notarianni August, 1978

SU-10-91 Site No. -

Utah State Historical Society Historic Preservation Research Office

Structure/Site Information Form

IDENTIFICATION EXAM	Street Address: Name of Structure: Present Owner: Owner Address:	450 Park Ave. Keith and Thelma Lind P.O. Box Park City ,U			Plat _] T. UTM: Tax #	R.	10 ^{Lot} 20 S.	
2	Original Owner:	Howard V. Ashton	Construction Date	: @1924/2	₂₆ Demolit	A STATE OF THE PERSON NAMED IN	The second secon	
	Original Use:	residential						
AGE/CONDITION/USE	Present Use: Solve Single-Family Multi-Family Public Commercial	□ Park □ Industrial □ Agricultural	□ Vacant □ Religious □ Other		Occu	pants	:	
AGE/	Building Condition Excellent Good Deteriorated	☐ Site ☐ Ruins	Integrity: □ Unaltered Ø Minor Alterations □ Major Alterations					
STA"	Preliminary Evalua Significant Contributory Not Contributory Intrusion	tion:	□ Nation	Register S al Landmark al Register Register		ırce		
4 z	Photography: Date of Slides: 11/77 Views: Front ♥Side □	Rear Other	Date of Photograp Views: Front □ Si		Other 🗆			
DOCUMENTATION	Research Sources: Abstract of Title Plat Records Plat Map Tax Card & Photo Building Permit Sewer Permit Sanborn Maps	☐ City Directories ☐ Biographical Encyclop ☐ Obituary Index ☐ County & City Historie ☐ Personal Interviews ☐ Newspapers ☐ Utah State Historical S	pedias DDS DVU olis BYU DSU DSU DSU	6 Church Arch 6 Genealogica f U Library J Library J Llbrary C Library er				

Bibliographical References (books, articles, records, interviews, old photographs and maps, etc.):

Summit County Recorder and Assessor Records, Summit County Courthouse, Coalville, Utah. Sanborn Maps, Park City, Utah, 1889,1900,1907.

ARCHITECTURE

Architect/Builder: unknown

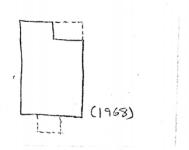
Building Materials: wood Building Type/Style: residential

Description of physical appearance & significant architectural features:

(Include additions, alterations, ancillary structures, and landscaping if applicable)

One-story frame dwelling with gable roof, housing a shingle covering. A rectangular shaped structure, the building has asbestos shake siding, painted pink. The entry is flanked by two aluminum frame windows, that replaced frame openings having many window panes. Above the entry is a porch overhang of a clipped gable type of construction.

Sanborn Maps show the site of this structure as having been residential, directly gehind the present "Alamo Saloon," on.



6

Statement of Historical Significance:

- ☐ Aboriginal Americans
- [] Agriculture
- ☐ Architecture
- ☐ The Arts
- □ Commerce
- ☐ Communication ☐ Conservation
- □ Education
- ☐ Exploration/Settlement
- □ Industry
- ☐ Military

 Mining
- ☐ Minority Groups
- □ Political
- □ Recreation
- ☐ Religion
- ☐ Science
- ☐ Socio-Humanitarian☐ Transportation☐

A later constructed dwelling, 1920's, yet contributory as a typical mining rown ype of structure.

Joseph and Edward Thirst owned the lot in 1879; but in 1883 William H. Dodge obtained a Quick Claim deed, and in 1884 William J. Hardin('with all rights of purchase'). However, in 1889 Joseph P. Thirst obtained sole possession with a building explicitly mentioned. In 1891 lots 14 and 20 leaned to James Quinn and Bartley McDonough. ALice Thirst mortgaged the property several times during the late 1890's. In 1920's (1924) on tax sale block, to Summit County 1924. In 1926 the property purchased by Howard V. ALston, who quickly obtained a mortgage from Columbia Savings and Loan Association, to apparently build the home.

Alston was born in Utah in 1887, and graduated from the University of Utah. As an engineering student at the University he was among those who built the original block "U" on the mountainside. Howard V. Alston received a PhD. in Education from the University of California. In 1921 he was appointed Superintendent of Park City Schools, a position he held until his death, December 8,1937. He was active in the Park City LDS Ward.