

# HISTORIC SITES INVENTORY HISTORIC SITE FORM

PARK CITY MUNICIPAL CORPORATION



### **IDENTIFICATION**

Property Name	(if any):	Milton &	& Minerva	Thomas	House

Address: 445 Park Avenue

Date of Construction: c. 1880 City, County: Park City, Summit County, Utah

Architect/Builder, if known: unknown Tax Number: PC-58

Current Owner: WEISENBURG WILSON T & LORILEE G H/W (JT)

Legal Description (include acreage): LOTS 12 & 13 BLK 4 PARK CITY SURVEY; Acres 0.09

STATUS / USE					
Original Use: Residential	Current Use: Reside	ntial			
Property Type:	National Register of	Historic Places:	Evalu	ation:	
Building	Eligible		Lai	ndmark Site	
Structure	☐ Ineligible		Sig	nificant Site	
Site	☐ Listed, Date:		☐ Noi	n Historic	
DOCUMENTATION					
Photographs:	Research Sources:				
Tax Photos	Sanborn Maps	City/ County Histori	es	Newspapers	
Prints:	tax Card	☐ Personal Interviews		Other:	
Historic	☐ Census Records	☐ Park City Museum			

### **DESCRIPTION**

Architectural	Style: Hall-Parlor House	е			
No. Stories: 1	.5				
Number of As	ssociated Structures:	☐ Accessory building	g(s). #	☐ Structure(	6).#
Condition:	Good	□Fair	Poor	Uninhabita	ble/Ruin
Location:	Original location	☐ Moved (Date:	original locat	ion:	)
Materials: (De	escribe the visible mate	rials)			
Exterior Walls	s: Drop siding				
Foundation: S	Stone				
Roof: Gable r	oof form sheathed with	standing seam metal m	naterials		
Windows/Dod	ors: Double-hung sash t	type and multi-pane Fre	ench doors in do	ormer	
Additions:	Major	Minor	None		
Alterations:	Major	Minor	None		
Describe Add	ditions/ Alterations (Date	es):			
Essential Hist	oric Form: Retains		□Do	es Not Retain	

### NARRATIVE DESCRIPTION OF PROPERTY

(Briefly describe the property and its setting. Include a verbal description of the location; a general description of the property including the overall shape, number of stories, architectural style, materials, shape of roof; identify and describe any associated structures; identify any known exterior additions and/or alterations.)

The 1 ½-story frame hall-parlor house has been altered only slightly from what is described in the national register nomination form (see Structure/Site Form 1983).

Alterations include a replacement door that is not compatible with the house and the addition of a pediment on the shed roof projecting from the dormer. The Sanborn Insurance maps indicate a series of additions on the rear of the house, their existence--in whole or part--was not verified.

Setting (The physical environment--natural or manmade--of a historic site. Describe the setting and how it has changed over time.): The setting has not been altered from what is described in the national register nomination or seen in early photographs.

Workmanship (The physical evidence of the crafts of a particular culture or people during a given period in history. Describe the distinctive elements.): The physical evidence from the period that defines this as a typical Park City mining era house are the simple methods of construction, the use of non-beveled (drop-novelty) wood siding, the plan type, the simple roof form, the informal landscaping, the restrained ornamentation, and the plain finishes.

Feeling (Describe the property's historic character.): The physical elements of the site, in combination, convey a sense of life in a western mining town of the late nineteenth and early twentieth centuries.

Association (Describe the link between the important historic era or person and the property.): The Hall-Parlor house form is the earliest type to be built in Park City and one of the three most common house types built in Park City during the mining era.

This site was listed on the National Register of Historic Places in 1984 as part of the Park City Mining Boom Era Residences Thematic District. It was built within the historic period, defined as 1872 to 1929 in the district nomination, and retains its historic integrity. As a result, it meets the criteria set forth in LMC Chapter 15-11 for designation as a Landmark Site.

### SIGNIFICANCE

0.01411 107 4402
Historic Era:
Settlement & Mining Boom Era (1868-1893)
☐ Mature Mining Era (1894-1930)
☐ Mining Decline & Emergence of Recreation Industry (1931-1962)
Narrative Statement of Significance:
(Briefly describe those characteristics by which this property may be considered historically significant.)


### **REFERENCES**

Blaes, Dina & Beatrice Lufkin. "Final Report." Park City Historic Building Inventory. Salt Lake City: 2007. Carter, Thomas and Goss, Peter. Utah's Historic Architecture, 1847-1940: a Guide. Salt Lake City, Utah: University of Utah Graduate School of Architecture and Utah State Historical Society, 1991. McAlester, Virginia and Lee. A Field Guide to American Houses. New York: Alfred A. Knopf, 1998. Roberts, Allen. "Final Report." Park City Reconnaissance Level Survey. Salt Lake City: 1995. Roper, Roger & Deborah Randall. "Residences of Mining Boom Era, Park City - Thematic Nomination." National Register of Historic Places Inventory, Nomination Form. 1984.

### **PHOTOS**


(Provide several clear historical and current photos of the property as well as locational maps indicating the location of the property in relation to streets or other widely recognized features.)

445 Park Avenue, Park City, Summit County, Utah Intensive Level Survey—Biographical and Historical Research Materials




c. 1900






Planning Department/ Park City Corporation



Planning Department/ Park City Corporation



Planning Department/ Park City Corporation



445 Park Avenue. Northeast oblique. November 2013.



445 Park Avenue. East elevation. November 2013.



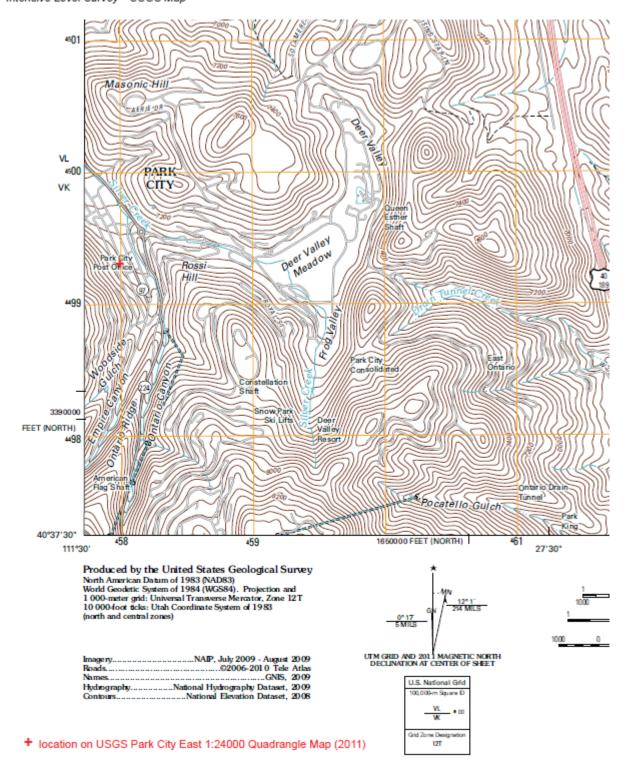
445 Park Avenue. Southeast oblique. November 2013.

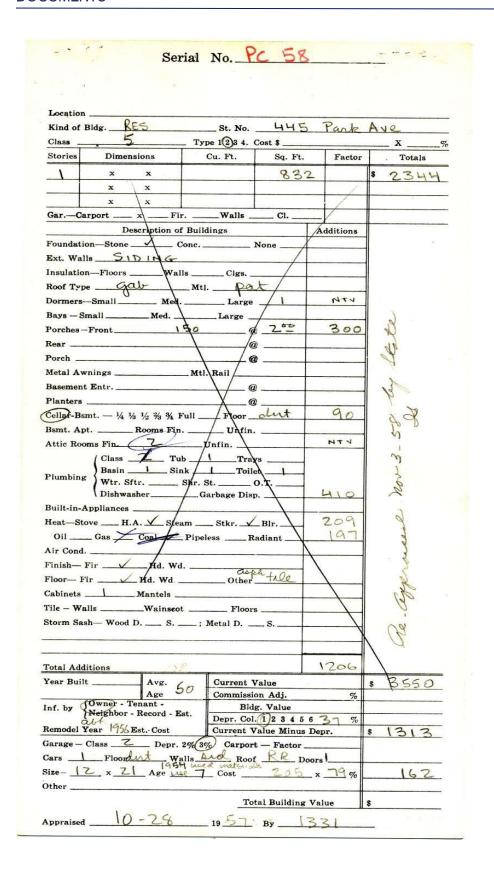
## MAPS

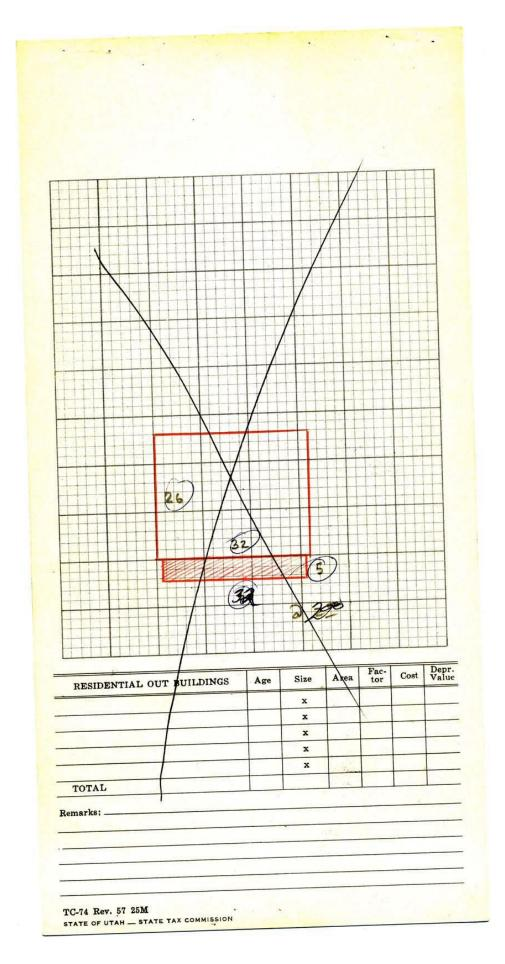
445 Park Avenue, Park City, Summit County, Utah Intensive Level Survey—Sanborn Map history



### 445 Park Avenue, Park City, Summit County, Utah Intensive Level Survey—USGS Map

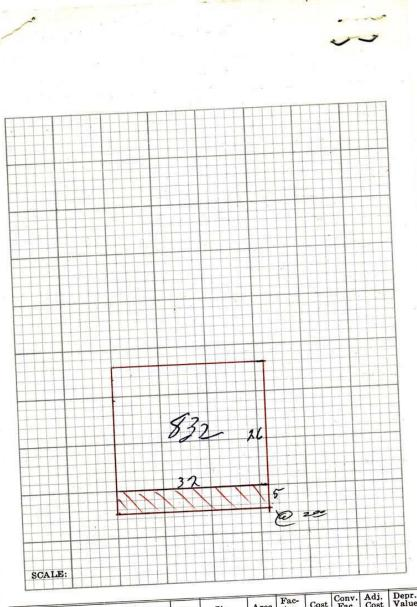






	61	61	61	61	61	61	61	
8561	5561	0%1	1961	7961	61	61	61	
156	50	143	137	131				
1278	1242	1350	1171	1136				
515	555	540	525	505				

			_				
		P.C.	58 Number			/	or /
	7	Serial	Number			Card 1	OF / Number
Owners :	15. 400 1 400			-			
Location	1				Va	ik !	Citi
Class	Bldg. Nes	St.			Par	KAU	e 1
Stories	7	Type 12 3 4	. Cost \$			x	
Stories	Dimensions	Sq. Ft.	Factor		_Totals		Total
	x x	832		\$ 44	138	s	,-
	x x						
Att. Gar	x x						
ritt. Gar		Flr Walls_	Cl				
		of Buildings		A	dditions	I	Additions
Foundation	n—Stone X	Conc.	_Sills				
	51d		1)				- 12-4 X
Roof Type	GAB	_ Mtl Pa7	-				
Dormors—	Small Med	l Large					1
Bays Sma	allMed	Large	DORA		160		
Porches—F	ront	1604	@ 200	)	320		
Rear			@				
Plants			. @				
Planters			@				
College Base. I	Entry		@				
Bsmt. Gar.	. — ¼ ¼ ½ % ¾	Full Flo	or	2	80		
		NAME OF THE PARTY					
Attic Rooms	pt Rms Fin2	Fin. Rms.		-			
Ztooms	Class /	Unfin		5	25		
	Basin / Cia	TubTra	ays	5	50		
Plumbing	Class T Basin Sir Wtr. Sftr	Shr St Toile	t	-			
,	- Ibii washer	Garbage Die		1			
Heat—Stove_	_ H.A FA 🗶	HWStkr	Elec				
Oil G	as Coal P	ipeless Rad	iant	34	7		
Air Cond. —	Full	Zone				+	
inish—Fir	Hd. Wd	Panel					
loor-Fir_	Hd. Wd	Othor					
Cabinets	/ Mantels.						
ile -Walls _	Wainscot	Floor	's				-
torm Sash—	Wood D S	_: Metal D	S.				
wnings — ]		_ Fiberglass					
		200 000 000					
12 10 20000000							
otal Additions				198	12		
ar Built 🖊	907 Avg. 1/9/	Replacement	Cost	642			
764 Fu	Age 2.	Obsolescence		44 %			
f. by Own	er Tenant hbor - Record - Est.	Adj. Bld. Val					_
Neig	hbor Record - Est.	Conv. Factor					
	Replacement	Cost-1940 Bas	se	x.47			
	Depreciation	Column 12 3	456				
	1940 Base Co	st, Less Deprecia	ition				
al Value from	n reverse side	Lar.		22"	2		
		Total Building	Value •	237			_
raised (1)_	10-17	64	17.00	tora	0.0.00	26	_
raised ②		19 <u></u> By	1108	UEL	40 19	133	3
	8	19 By	Ac .		122	8	
					100	120	



ESIDENTIAL OUT BUILDINGS	Age	Size	Area	Fac- tor	Cost	Conv. Fac.	Adj. Cost	Depr. Value
ESIDENTIAL OUT BUILDING		x				.47		-
1		x				.47		
***		x				.47		-
		x				.47	-	
	-	×				.47	- 8	-
		x				.47		
Cars Floor VIFT Wa	Ils 5,	_ Cost =			Doors. _ x 47	%		
Cars Floor D/+T Was Size /2 x 2/ Age	Ils 5,	Cost 5			Doors. _ x 47	%		
Cars Floor Prt Was Size /2 x 1/ Age /	111s <u>5</u> ,	Cost 2 % Der	or. 2	37				
Cars Floor D/FT Was Size /2 x 1/ Age  1940 Base Cost  Average Year	x 44	Cost 2 % Der	or. 2	37 Fotal _	ation		551	0
Cars	of Co	Cost = % Der	or. 2	omput	ation		551	5
Cars	of Co	Cost = % Der	cion Co	omput Ye	ation		551	
Cars	of Co	Cost = % Der	cion Co	omput Ye	ation		551	5

### **Utah State Historical Society**

Property Type:

### Historic Preservation Research Office

Site No	
---------	--

### Structure/Site Information Form

1 DENTIFICATION Street Address:

445 Park

UTM: 12 458070 4499100

Park City, Summit County, Utah Name of Structure: Milton and Minerva Thomas House

T.

R.

Present Owner:

Greg N. and Nancy G. Orrell

Owner Address:

1236 9th Street #2, Santa Monica, CA 90401

Year Built (Tax Record):

Effective Age: Kind of Building: Tax#: PC 58

Legal Description

Lots 12 & 13, Block 4, Park City Survey.

Less than one acre.

-	Original Owne	r: probably Thomas	Milton & Minerva	Construction	on Date: c. 188	0 [	Demolition	Date:	
	Original Use:	Residenc	e	Present Use	<b>e</b> :				
	Building Cond	ition:	Integrity:	Preliminary Eva	luation:	Fina	l Register	Status:	
	Excellent	□ Site	☐ Unaltered	Significant	□ Not of the	□ Na	ational Landma	rk 🗆 District	
	□ Good	□ Ruins	☐ Minor Alterations	□ Contributory	Historic Period		ational Register	☐ Multi-Re	source
	☐ Deteriorated		■ Major Alterations	☐ Not Contributory		□ St	ate Register	☐ Thematic	
3	Photography:	Date o	f Slides: 1983	Slide No.:	Date of Photo	graphs:	1983	Photo No.:	
		Views: ☐ Front	☐ Side ☐ Rear ☐ Other	Vie	ews: 🗆 Front 🗆 Side	□ Rea	r 🗆 Other		
	Research Soul	rces:							
	Abstract of Title	☐ San	born Maps	Newspapers		☐ U of	U Library		
	☐_Plat Records / Ma	p □ City	Directories	<ul> <li>Utah State Histo</li> </ul>	rical Society	□ BYU	Library		
	rax Card & Photo	D □ Biog	graphical Encyclopedias	□ Personal Interview	ews	□ USU	Library		
	<ul> <li>Building Permit</li> </ul>	₫ <b>_O</b> bit	turary Index	<ul> <li>LDS Church Arc</li> </ul>	hives	□ SLC	Library		
	Sewer Permit	[d_Gou	inty & City Histories	<ul> <li>LDS Genealogic</li> </ul>	al Society	<b>Othe</b>	er Census	Records	

1880 Census Records. Summit County, Park City Precinct, pp. 4, 13.

1900 Census Records. Summit County, Park City Precinct.

Researcher:

Roger Roper

Date: 4/84

5

HISTORY

Street Address: 445 Park

Architect/Builder: Unknown

Building Materials: Wood

Building Type/Style: Hall & Parlor House

Description of physical appearance & significant architectural features: (Include additions, alterations, ancillary structures, and landscaping if applicable)

This house is a one and one half story frame hall and parlor house with a gable roof. It is set on a raised stone foundation. The arrangement of openings on the facade is atypical, compared with other examples of this vernacular type. The facades of hall and parlor houses are generally symmetrical with a door centered between windows. The openings of this facade, however, are arranged with two windows on one side of the door and a single window on the other. The asymmetrical arrangement of openings corresponds with the internal division of the floor plan. The two rooms at the front of the house are of unequal size. It is likely that there were originally two rooms of identical size at the back of the house, but that space has been altered to include two small rooms and one large room. The size of the front door has been reduced, but that change is minor. A front porch, which was formed by an extension of the roof edge, spans the facade. It is supported on square columns and has a straight post balustrade. A monumental dormer projects from the roof. Styling of the dormer and evidence of the dormer in an old photograph of the area indicate that it was an ೆರ್ಡಿಂಗn-period addition. It has a gable roof and drop siding that matches the siding of the original building. Fishscale shingles highlight the gable. The shed roof porch attached to the front of the dormer has square posts and a (See continuation sheet)

Statement of Historical Significance:

Construction Date: c. 1880

Site No:

Built c. 1880, the Milton and Minerva Thomas House at 445 Park is architecturally significant as one of 76 extant hall and parlor houses in Park City, 22 of which are included in this nomination. The hall and parlor house, the earliest house type to be built in Park City, and one of the three most common house types that were built during the early period of Park City's mining boom era, significantly contributes to the character of the residential area.

This house was built by at least 1889, as indicated by the Sanborn Insurance Maps, having probably been built in the late 1870s by Milton and Minerva Thomas. Although the Thomases did not receive legal title to the property until 1882, it was not unusual during the early decades of Park City's settlement for individuals to build their houses on land which they had obtained through informal rather than legal transactions. 1880 census records indicate that the Thomases were living in this neighborhood at that time, so it is possible that this house was built and being used by them before 1880. Milton was a native of Texas (b. c.1849) and a miner, and Minerva was a Utah native (b. 1860). They had at least two children while living in this house.

The Thomases sold this house in 1884 to Thomas and Rebecca Cupid, who lived here for only one year. Thomas served for many years as a U.S. deputy sheriff in Park City. Henry Newell bought this house in 1885 and owned it until 1897. His relatively long length of residence apparently prompted townsfolk to refer to this as the "Newell residence." Henry was a butcher from New York. It was under Newell's ownership, perhaps, that the large dormer was added to the roof of the house.

(See continuation sheet)

445 Park Description continued:

straight post balustrade. The porch is probably a more recent addition than the dormer itself. Every effort was made, however, to create a structure that complements the original building. This house, with the addition of the dormer, reflects a common method of expansion of a simple rectangular house. The top half story of the building was opened up by adding a dormer. In this case, the addition of the dormer is particularly sympathetic with and complementary to the design of the original house. No other major changes are reflected on the exterior of the building, therefore it retains its original character.

### History continued:

Other owners of the house include Alfred Thompson (1897-1901), who apparently rented it out,  $^2$  Mathias Jurgensen (1901-05), M.D. Hurlburt (1905-20), and Julius Olsen and family (1920-38).

Park Record, August 25, 1900, p. 3. See 364 Park structure/site form. 2 Ibid.

TITLE SEARCH FORM
[Obtain information from title abstract books at County Recorder's Office]

Tax Number: PC-58

Address: 445 Park Avenue

City: Park City, UT Current Owner: Wilson T. & Lorilee G. Weisenburg (see historic site form for address) Address:

Legal Description (include acreage): PC BK4 L12 & 13 (see historic site form for complete legal description)

TRANSACTION DATES	GRANTOR (SELLER)	GRANTEE (BUYER)	TYPE OF DOLLAR TRANSACTION AMOUNT	DOLLAR AMOUNT	COMMENTS
5/23/1882	Edwd P. Ferry	Minerva Thomas	Μ		"12,13"
8/30/1884	Minerva Thomas	Thomas Cupit	Μ		"12, 13"
10/14/1885	Thomas Cupit	Henry Newell	Μ		"12,13"
1/20/1897	Henry Newell & wife	Alfred Thompson et al	War.		"12,13,20,21"
1/20/1897	Alfred Thompson et al	Henry Newell	Mortgage	\$2100.00	"12,13,20,21"
10/31/1901	Alfred Thompson	Mathias Jurgensen	W.D.		"1/2 [interest] 12,13,20,21"
2/4/1905	S.M. Jurgensen & wife	M.D. Hurlburt	W.D.		"12, 13,20,21"
6/29/1920	F.B. Hurlburt, et ux	Julius Olsen	W.D.		"12, 13,20,21"
11/2/1926	Julius Olsen et ux	Lawrence H. Olsen et ux	W.D.		"12, 13" [rest of form]
12/12/1947	Stena Olsen	Robert Birch, et ux	W.D.		
6/7/1954	Summit Co.	Wm. H. & Eva Neil	Q.C.D.		[following 5/28/1954 Admin. Deed]
6/22/1960	William & Eva Neil	Alan & Idea Gines	W.D.		
4/26/1967	Allan & Iclea Gines	Louis & Myrtle Arko	W.D.		
10/20/1978	Louis & Myrtle Arko	Ronald R. Whaley	W.D.		
4/5/1979	Ronald R. Whaley	Greg N. & Nancy G. Orrell	W.D.		
6/27/1985	Greg N. Orrell, aka Gregg N. Orrel Nancy G. Orrell	Nancy G. Orrell	Q.C.D.		

Researcher: John Ewanowski, CRSA Architecture

Date: 4/2/2014

# TITLE SEARCH FORM

[Obtain information from title abstract books at County Recorder's Office]

Tax Number: PC-58

Address: 445 Park Avenue, page 2

ity: Park City, UT urrent Owner: Wilson T. & Lorilee G

Current Owner: Wilson T. & Lorilee G. Weisenburg Address: (see historic site form for address)

Legal Description (include acreage): PC BK4 L12 & 13 (see historic site form for complete

legal description)

COMMENTS TYPE OF DOLLAR
TRANSACTION AMOUNT Μ.D. GRANTEE (BUYER) Wilson T. & Lorlibe G. Weisenburg GRANTOR (SELLER) Nancy G. Orrell TRANSACTION DATES 3/15/2000

Researcher: John Ewanowski, CRSA Architecture

Date: 4/2/2014