



IDENTIFICATION

Property Name (if any): James T. Kescel House

Address: 351 Park Avenue

Date of Construction: c. 1895

Architect/Builder, if known: unknown

City, County: Park City, Summit County, Utah Tax Number: 351-PA-1

Current Owner: Jordan R. and Helen Hutchinson Leven (H/W jt.)

Legal Description (include acreage): LOT 1 351 PARK AVENUE SUBDIVISION; ACCORDING TO THE OFFICIAL

PLAT ON FILE IN THE SUMMIT COUNTY RECORDERS OFFICE CONT 4,387 SQ FT OR 0.10 AC

STATUS / USE

Original Use: single dwelling	Current Use: single d	welling			
Property Type:	National Register of Historic Places:		Evaluation:		
Building	Eligible		Landm	nark Site	
Structure	Ineligible		Significant Site		
Site	Listed, Date:		Non Historic		
DOCUMENTATION					
Photographs:	Research Sources:				
Tax Photos	Sanborn Maps	City/ County Histor	ies	Newspapers	
Prints: 2006, 1995, 1940s	tax Card	Personal Interviews		Other:	
Historic	Census Records	Park City Museum		abstract of title	
				USHS Preservation Files	

Architectural S	Style: Foursquare type /	Vernacular style				
No. Stories: 2						
Number of Associated Structures:		Accessory building(s). #		Structure(s). #		
Condition:	Good	Fair	Poor	Uninhabitable/Ruin		
Location:	Original location	Moved (Date:	,original locatio	on:)		
Materials: (Des	scribe the visible mater	als)				
Exterior Walls: The exterior walls are clad in wooden drop/novelty siding.						
Foundation: Th	ne foundation is not visi	ble in the available pho	tographs and th	nerefore its material or		
existence canr	not be verified.					
Roof: The roof	appears to be sheathe	d in metal shingles in th	ne 2006 photog	raph. The two corbelled brick		
chimneys visib	le in the c.1940 tax pho	oto had been removed	by the time of th	ne 1995 photograph.		
Windows/Door	s: The visible windows	are one-over-one doub	le-hung sash w	ith simple casing and slightly		
protruding sills	. The second floor faça	de has three windows,	symmetrically p	blaced. The first floor has two		
pairs of window	ws, set in two vertical o	penings flanking the en	try door. The do	oor is wooden paneled with a		
large single lig	ht.					
Additions:	Major	Minor	None			
Alterations:	Major	Minor	None			
Describe Addit	tions/ Alterations (Dates	s):				
	_		_			

Essential Historic Form: Retains

NARRATIVE DESCRIPTION OF PROPERTY

(Briefly describe the property and its setting. Include a verbal description of the location; a general description of the property including the overall shape, number of stories, architectural style, materials, shape of roof; identify and describe any associated structures; identify any known exterior additions and/or alterations.)

351 Park is a foursquare type house that has not undergone any major alterations or additions in its lifespan. The foursquare house, also called a pyramid house, is one of the main three house types built during the historic Park City mining era. The hipped roof is sheathed with metal shingles. The walls are clad with drop-novelty wood siding.

The windows that are visible are the one-over-one double hung sash type, with three arranged symmetrically on the upper level and two pairs arranged symmetrically on the lower level, around a centrally placed door. The door is a wood frame and panel with a large upper light and transom window. The porch wraps around from the front façade to the north façade and is covered by a hip roof with a small gable over the entrance. The hip roof is supported by posts topped with decorative brackets with a simple balustrade running between them. The porch is concrete, and it is assumed the foundation is concrete as well, but this is not verified. The stone retaining wall lining the sidewalk was installed sometime after 1995, replacing a concrete retaining wall that stood prior to that. The site within the retaining is landscaped, with several small trees. A garage was added to the side of the house sometime between 1995 and 2006. The overall form and materiality of the building remains intact and the building retains its historic value.

SIGNIFICANCE

Historic Era:

 Settlement & Mining Boom Era (1868-1893)

 Mature Mining Era (1894-1930)

 Mining Decline & Emergence of Recreation Industry (1931-1962)

Narrative Statement of Significance:

(Briefly describe those characteristics by which this property may be considered historically significant.)

This house was built between 1889 and the 1900, judging from the Sanborn maps of those years. It was built while the property was under the ownership of James and Emma Kescel, who acquired it in 1881. The 1900 census shows a James Kescal living on Park Avenue, but due to the lack of addresses, it is unknown if it was this house or not. James worked as a foreman at a quartz mill. Emma died in 1899, and the 1900 census shows James living there with his three children, a servant and a lodger at that time. He sold the house in 1911 to Richard Hales.

Richard Hales lived in this house for most of the historic period. He worked as a superintendent at a mine at the time of the 1920 census, and living at the house with his wife Lizzie and their two sons, as well as a boarder. By the time of the 1930 census, their sons had moved out and Richard was working as a foreman at a concentrating mill. Richard continued to live there through the 1940 census. He transferred the property to his sons in 1941, and it stayed with his family until 1999. The current owners are Jordan and Helen Leven.

REFERENCES

Boutwell, John Mason and Lester Hood Woolsey. *Geology and Ore Deposits of the Park City District, Utah*. White Paper, Department of the Interior, United States Geological Survey. Washington: Government Printing Office, 1912.

Carter, Thomas and Peter Goss. *Utah's Historic Architecture, 1847-1940.* Salt Lake City: Center for Architectural Studies, Graduate School of Architecture, University of Utah and Utah State Historical Society, 1988.

Hampshire, David, Martha Sonntag Bradley and Allen Roberts. A History of Summit County. Coalville, UT: Summit County Commission, 1998.

National Register of Historic Places. Park City Main Street Historic District. Park City, Utah, National Register #79002511. Peterson, Marie Ross and Mary M. Pearson. *Echoes of Yesterday: Summit County Centennial History*. Salt Lake City: Daughters of Utah Pioneers, 1947.

Pieros, Rick. Park City: Past & Present. Park City: self-published, 2011.

- Randall, Deborah Lyn. Park City, Utah: An Architectural History of Mining Town Housing, 1869 to 1907. Master of Arts thesis, University of Utah, 1985.
- Ringholz, Raye Carleson. *Diggings and Doings in Park City: Revised and Enlarged*. Salt Lake City: Western Epics, 1972. Ringholz, Raye Carleson and Bea Kummer. *Walking Through Historic Park City*. Self-published, 1984.

Thompson, George A., and Fraser Buck. *Treasure Mountain Home: Park City Revisited*. Salt Lake City: Dream Garden Press, 1993.

PHOTOS


(Provide several clear historical and current photos of the property as well as locational maps indicating the location of the property in relation to streets or other widely recognized features.)

351 Park Avenue, Park City, Summit County, Utah

Intensive Level Survey-Biographical and Historical Research Materials



c. 1925









351 Park Avenue. Northeast oblique. November 2013.

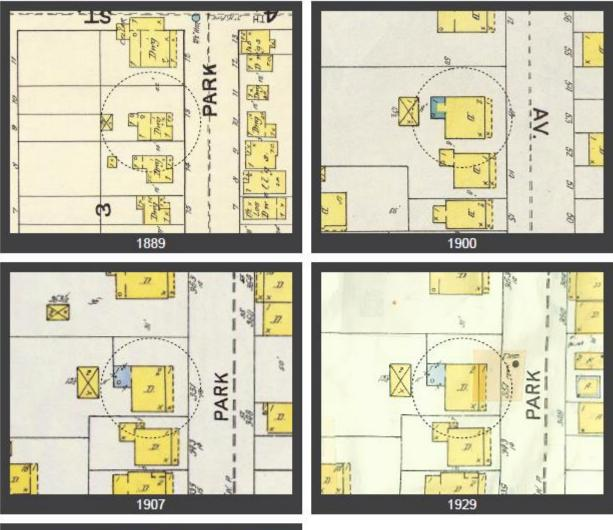


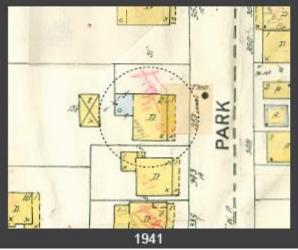
351 Park Avenue. East elevation. November 2013.



351 Park Avenue. Southeast oblique. November 2013.

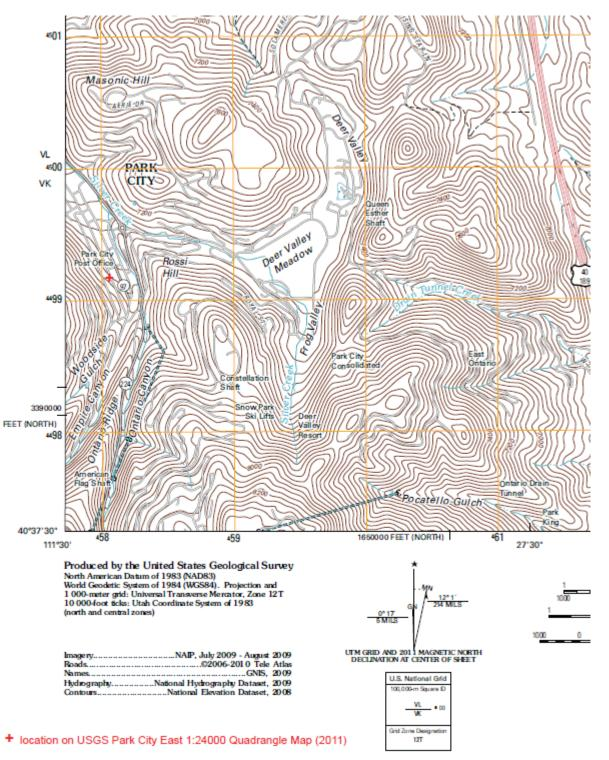
351 Park Avenue, Park City, Summit County, Utah Intensive Level Survey—Sanborn Map history





351 Park Avenue, Park City, Summit County, Utah

Intensive Level Survey—USGS Map



11

TITLE SEARCH FORM mation from title abstract books at County Re

[Obtain information from title abstract books at County Recorder's Office] Tax Number: 351-PA-1

Address: 351 Park Avenue City: Park City, UT Current Owner: Jordan R. & Helen Hutchinson Leven

Legal Description (include acreage): 351 Park Avenue Sub., platted 11/13/2003 (PC BK3 pt.L12, L13, pt.L14 (see historic site form for complete legal description)

Address: (%	(see historic site form for address)	()		legal description)	egal description)
TRANSACTION DATES	GRANTOR (SELLER)	GRANTEE (BUYER)	TYPE OF DOLLAR TRANSACTION AMOUNT	DOLLAR AMOUNT	COMMENTS
3/9/1881	Edwd. P. Ferry	Emma L. Kesœl	M		"13"
9/11/1911	James T. Kescel & wife	Richard Hales	W.D.		"N1/2 12, 13,14"
2/18/1941	Richard F. Hales	Mont. Richard & William M. Hales	Q.C.D.		"N1/2 12,13,14,17,18,19,20,N1/2 21"
3/4/1942	William Mansfield Hales, et ux	Mont R. Hales	Q.C.D.		"13, 14,17,18,19,20,N1/2 21"
2/9/1944	Mont R. Hales	Jessie Goff Hales [his wife]	Q.C.D.		"13, 14,17,18,19,20,N1/2 21"
4/29/1999	Wayne C. Goff (P.R.)	Nancy Fishelson	W.D.		[P.R. of the estate of Jessie E. McAevy]
4/18/2003	Nancy Fishelson	Jordan R. & Helen H. Leven	W.D.		[Jessie E. McAlevy, a.k.a. Jessie Goff Hales]
Researcher: John E	Researcher: John Ewanowski, CRSA Architecture		Date: 4/2/2014		

Intensive Level Survey—Biographical and Historical Research Materials

<section-header><section-header><section-header><text><text><text><text><text><text><text><text><text><text><text><text><text><text><text><text>

Mary A. Kescel

The following was taken from the Monroe, New York, Gazette, of February 30th, and will be of interest to the neary friends of the late Minnie Rescel: Miss blary A. Kessel passed away at the home of her father, J. T. Rescel in the Ood Village Saturday morning, Febru-ary 25th, at the age of fifty years. Miss Esseed, who had lives in Monroe the past three years, had been in poor health for some time but still her death was unaxpected. The immediate cause was parentonia.

Ehe was born in Warwick on May 9,

Eho was born in Warwick on May 9, 1877, daughter of James T. and Emma S. (Scoble); Escet: Before coming to Mon-ice she had lived in Cattornia, in Park City and in New York City.
Ehe is curvived by one brother, Josephi T. Kencel, of New York, buildes her father. Much sympathy is expressed for her father, who only five weeks ago builed his wils.
The functul services for Miss Escet were held at her inte home Tucaday af-ternoon, with Rev. C. F. Robson, paetor of the Monroe Presbyterian Church, offi-ciating. There were present many friends and relatives from Chester, Goshen, War-wick and Washingtonville and the many besuting floral tribules showed the es-teen in which the deceased was held.

Desuting Jorni tributes showed the es-teem in which the deceased was held. Internetit was in the Seamanville Gemetery, Monroe, in charge of Under-taker Elloworth Merritt and with the fol-lowing acting as pailbearers: G. Arthur Brooks, Frank M. Rood, Hunter Ferrill, Sumuel G. Emch, Thomas Maloney and M. M. Gescorf.

B. H. Gregory. Miss Essel was a member of Haw-thorns Chapter, O. E. S.

Park Record 3/16/1928

to No. and 27m. Fire Specimes.

piniai at out

Park Record 9/9/1911

Researcher: Philip F. Notarianni Date: June, 1978

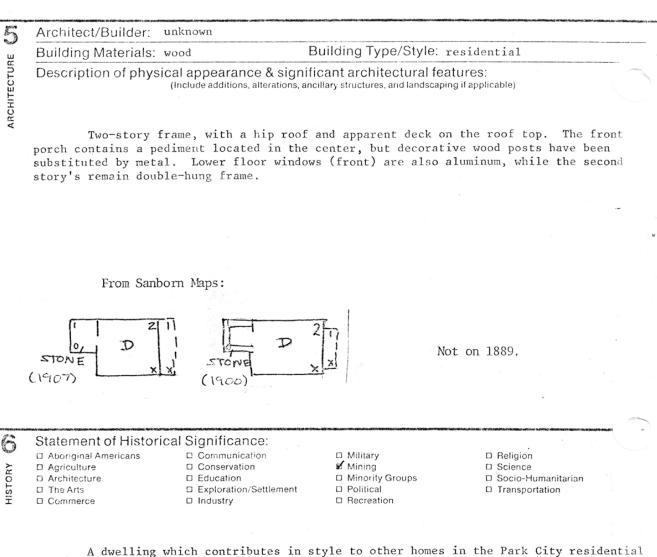
.

Utah State Historical Society Historic Preservation Research Office Structure/Site Information Form

N. Salar	กรรรมของ มีขณะที่สาวสุดรู้เสียงสามสุดที่สาย สอง รายสิตการสามารถที่สุดสุดราย เป็นสา	anda murkan Carillan Calinda ang ang ang ang ang ang ang ang ang an	nin Marine Sarah - Austra di Parandari ang kanakan di	1999-99-99-99-99-99-99-99-99-99-99-99-99	din tedi te gon na sel e ten a dege	langangan daar teesti siya ngangganggang arawa sa ma	uliyi memblahan a
IDENTIFICATION SERVICE	Street Address:	351 Park Ave.			Plat PC	BI.3 Lot	12=13
	Name of Structure:				T. I	R. S.	
	Present Owner:	Jessie G. hales			UTM:		
DE	Owner Address:	P.O. Box, Park City	, Utah, 8406	0	Tax #:	PC-45	
AGE/CONDITION/USE	Original Owner:		Construction [Date: @189	9 Demoliti	on Date:	
	Original Use:	residential					
	Present Use: Single-Family Multi-Family Public Commercial	□ Park □ Industrial □ Agricultural	VacantReligiousOther		Occup	oants:	
	Building Condition: Excellent Good Deteriorated	□ Site □ Ruins →	Integrity: Unaltered Minor Alterations Major Alterations				
STAT	Preliminary Evaluation Significant Contributory Not Contributory Intrusion 	n:		nal Register S National Landmark National Register State Register		e	
DOCUMENTATION	Photography: Date of Slides: Views: Front & Side D Rea	r 🗆 Other 🗆	Date of Phot Views: Front	tographs: t □ Side □ Rear □	Other D		
	Research Sources:						-
	 Abstract of Title Plat Records Plat Map Tax Card & Photo Building Permit Sewer Permit Sanborn Maps 	 City Directories Biographical Encyclop Obituary Index County & City Historie Personal Interviews Newspapers Utah State Historical S 	edias c s c c	□ LDS Church Arch □ LDS Genealogica ✔ U of U Library □ BYU Library □ USU LIbrary □ SLC Library □ Other			

Bibliographical References (books, articles, records, interviews, old photographs and maps, etc.):

Summit County Recorder and Assessor Records, Summit County Courthouse, Coalville, Utah. Sanborn Maps, Park City, 1889,1900,1907. ARCHITECTURE



area.

In 1881 Emma L. Kescel obtained the property (lot #13) from Edward P. Ferry. In 1911 the deed went from James T. Kescel and wife to Richard Hales. The dwelling that appears on the 1889 Sanborn Map was different; apparently burned in the 1898 fire.

The Kescels could have had the present structure built shortly after.