



IDENTIFICATION

Property Name (if any): House at 257 McHenry Street

Address: 257 McHenry Street

Date of Construction: c. 1905

Architect/Builder, if known: unknown

Current Owner: Armstrong Park City LLC

City, County: Park City, Summit County, Utah Tax Number: PC-500-1

Legal Description (include acreage): THAT PART OF LOT 16 LYING E'LY OF ROADWAY ALL LOTS 17 & 18 BLK

60 PARK CITY SURVEY M31-688 M67-542 M90-364 M250-514 1815-642 (1972-1648)

STATUS / USE

Original Use: single dwelling	Current Use: single dv	velling		
Property Type:	National Register of H	Historic Places:	Evaluat	ion:
Building	Eligible		Land	Imark Site
Structure	Ineligible		Signi	ificant Site
Site	Listed, Date:		Non I	Historic
DOCUMENTATION				
Photographs:	Research Sources:			
Tax Photos	Sanborn Maps	City/ County Histori	ies	Newspapers
Prints:	tax Card	Personal Interviews	[Other:
Historic	Census Records	Park City Museum		

DESCRIPTION

Architectural S	Style: T/L cottage type			
No. Stories: 1				
Number of As	sociated Structures:	Accessory building	(s). #	Structure(s). #
Condition:	Good	Fair	Poor	Uninhabitable/Ruin
Location:	Original location	Moved (Date:	original locatio,	n:)
Materials: (De	scribe the visible mater	ials)		
Exterior Walls:	Brick-tex, aluminum si	iding		
Foundation: N	lot verified			
Roof: Cross-w	ving roof form sheathed	in metal and rolled mate	erial	
Windows/Doo	rs: Large fixed casemer	nt and WWII-era fixed ca	asement with mu	ultiple horizontal panes, and fourover-
four double-hu	ung sash type in additio	n		
Additions:	Major	Minor	None	
Alterations:	Major	Minor	None	
Describe Add	itions/ Alterations (Date	s):		
Essential Histo	oric Form: 🗖 Retains		Does	s Not Retain

NARRATIVE DESCRIPTION OF PROPERTY

(Briefly describe the property and its setting. Include a verbal description of the location; a general description of the property including the overall shape, number of stories, architectural style, materials, shape of roof; identify and describe any associated structures; identify any known exterior additions and/or alterations.)

257 McHenry is T/L cottage that was under reconstruction when the most recent available photos were taken. The T/L cottage was one of the main three house types built during the historic Park City mining era. The extent of the proposed reconstruction is unknown. The house has undergone significant alterations, including an addition onto the stem wing. The roof is sheathed with standing seam metal and a rolled asphalt material. The covered porch is a shed roof that extends off the stem wing roof. The original porch supports have been replaced by metal supports. The house had been clad in aluminum siding with a bricktex siding in the gable; these appear to have been placed over the original wood drop siding but have recently been removed exposing the original drop novelty siding on the original house. A section of the gable front is missing the original siding and the vertical wood planking underlayment is exposed. A large aluminum multi-pane slider window is centered below the front gable and a large fixed single pane window is underneath the covered porch. A paired four-over-four double hung sash type is on in stem wing addition. A tall concrete block chimney has been built to the right of the front façade. The foundation is

not visible and its material is unknown. Although the overall form remains legible, the cumulative formal and material changes have diminished its historic value

SIGNIFICANCE

Historic Era:

Settlement & Mining Boom Era (1868-1893)

Mature Mining Era (1894-1930)

Mining Decline & Emergence of Recreation Industry (1931-1962)

Narrative Statement of Significance:

(Briefly describe those characteristics by which this property may be considered historically significant.)

Little is known about the early history of this house, as deeds were not recorded in the conventional manner. 257 McHenry sits in Park City block 60, but the land was owned by the Townsite Company and later United Park City Mines and land development companies while the improvements were sold through quit claim deeds recorded in the "miscellaneous" pages of records. These abstracts feature vague property descriptions, and the early owners are thus unclear. A 1926 record of Park City landowners lists the landowner as the Townsite Company, though they did not own the improvements (the house in this case).

One of the few confirmed residents of 257 McHenry, which was built at some point prior to the 1907 Sanborn map, is James Hayes, who was renting the house as of the 1940 census. Hayes was born on May 10, 1903, in Leadville, Colorado. He mined in Park City until his death of congestive heart failure on October 1, 1955. Hayes's landlord was probably "Yates," whose name was handwritten on the 1941 Sanborn map, indicating ownership at that time. There were a couple of Yates families at the time in Park City, however, and it is unclear which one owned the house.

The first personal owner of the lot was Herbert Armstrong, who purchased the land from the Coalition Land Company in 1983. Currently owned by Armstrong Park City LLC, the house is under a renovation that was approved through a historic district design review and appears to include a new concrete foundation and recladding

REFERENCES

Boutwell, John Mason and Lester Hood Woolsey. *Geology and Ore Deposits of the Park City District, Utah*. White Paper, Department of the Interior, United States Geological Survey. Washington: Government Printing Office, 1912.

Carter, Thomas and Peter Goss. *Utah's Historic Architecture, 1847-1940.* Salt Lake City: Center for Architectural Studies, Graduate School of Architecture, University of Utah and Utah State Historical Society, 1988.

Hampshire, David, Martha Sonntag Bradley and Allen Roberts. A History of Summit County. Coalville, UT: Summit County Commission, 1998.

National Register of Historic Places. Park City Main Street Historic District. Park City, Utah, National Register #79002511. Peterson, Marie Ross and Mary M. Pearson. *Echoes of Yesterday: Summit County Centennial History*. Salt Lake City:

Daughters of Utah Pioneers, 1947.

Pieros, Rick. Park City: Past & Present. Park City: self-published, 2011.

Randall, Deborah Lyn. Park City, Utah: An Architectural History of Mining Town Housing, 1869 to 1907. Master of Arts thesis, University of Utah, 1985.

Ringholz, Raye Carleson. *Diggings and Doings in Park City: Revised and Enlarged*. Salt Lake City: Western Epics, 1972. Ringholz, Raye Carleson and Bea Kummer. *Walking Through Historic Park City*. Self-published, 1984.

Thompson, George A., and Fraser Buck. Treasure Mountain Home: Park City Revisited. Salt Lake City: Dream Garden Press,

1993

PHOTOS

(Provide several clear historical and current photos of the property as well as locational maps indicating the location of the property in relation to streets or other widely recognized features.)









257 McHenry Street. Southwest oblique. November 2013.



257 McHenry Street. West elevation. November 2013.



257 McHenry Street. Northwest oblique. November 2013.

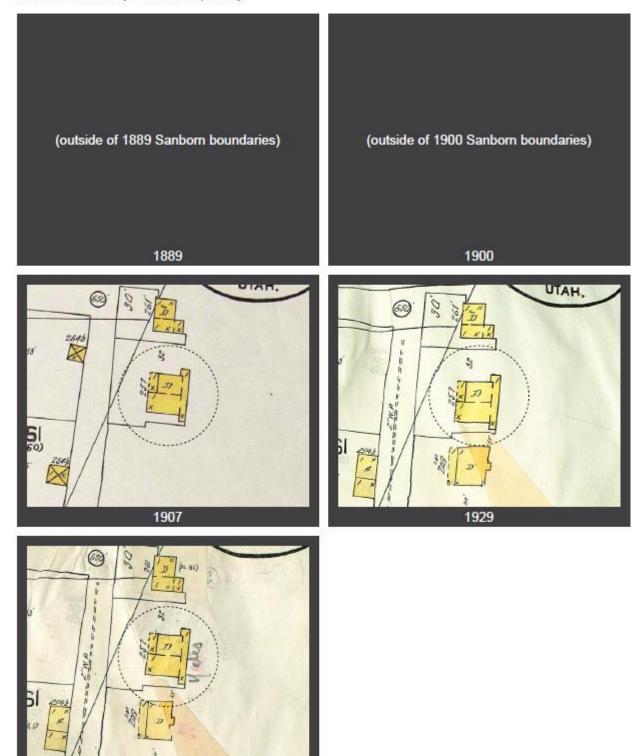


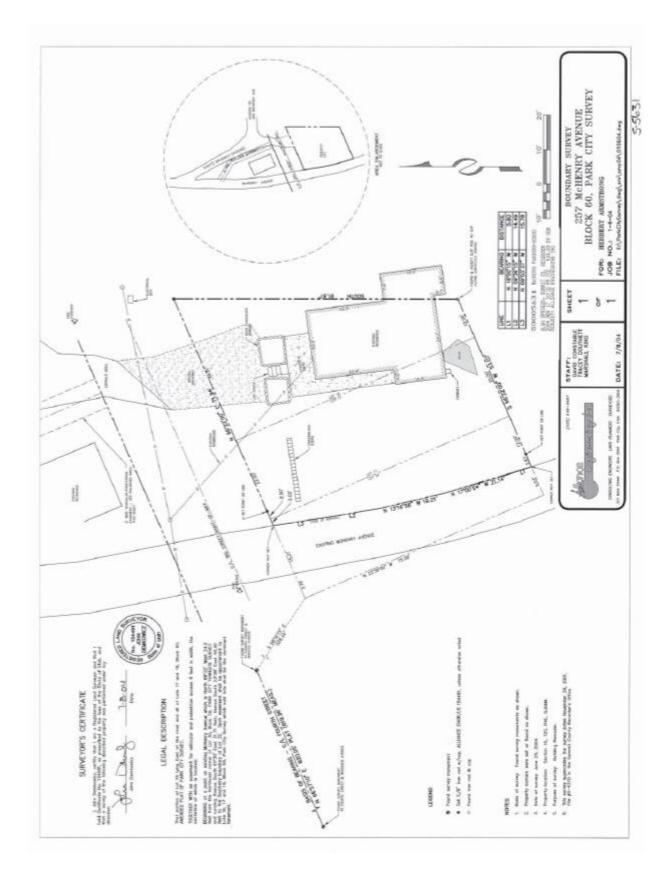
257 McHenry Street. Construction sign. November 2013.

MAPS

257 McHenry Street, Park City, Summit County, Utah Intensive Level Survey—Sanborn Map history

1941

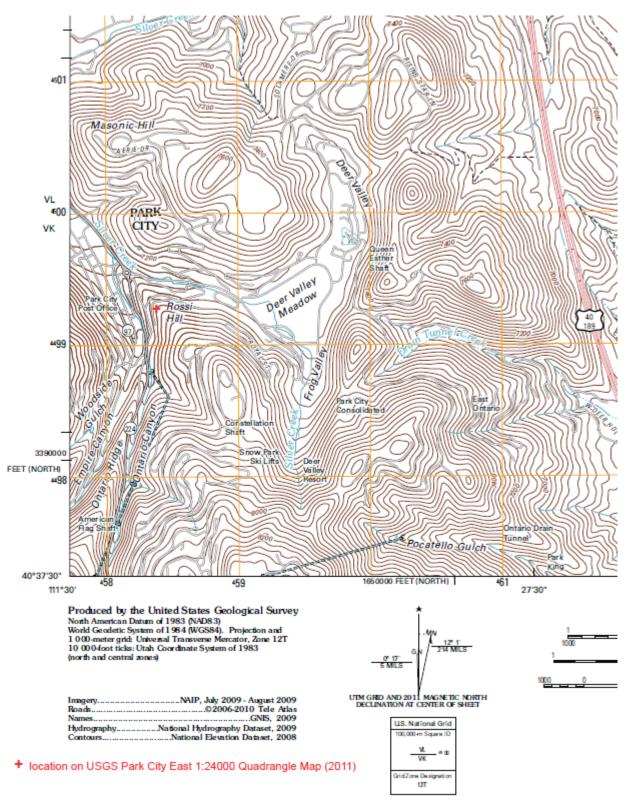




10

257 McHenry Street, Park City, Summit County, Utah

Intensive Level Survey-USGS Map



TITLE SEARCH FORM

City: Park City, UT Current Owner: Armstrong Park City LLC Address: (see historic site form for a Address: 257 McHenry Street

[Obtain information from title abstract books at County Recorder's Office] Tax Number: PC-500-1 Legal Description (include acreage): PC BK 60 E'ly pt. L16, L17, L18 (see historic site form LLC

	(ddress)
2	for ad
2	form
5	site
'n	historic
Dio solita	a his
	SPB
	.000
	Adre

Address: (%	(see historic site form for address)	3)			
TRANSACTION DATES	GRANTOR (SELLER)	GRANTEE (BUYER)	TYPE OF TRANSACTION	DOLLAR	COMMENTS
12/22/1882	Edwd. P. Ferry	David C. MdLaughlin	M		[L1-18]
11/21/1916	P.F. Ryan (sheriff)	Park City Townsite	Sheriff's Deed		"pt.5,6,7,8,9,16,17,18"
12/7/1959	Summit County	United Park City Mines Co.	Q.C.D.		[following tax sale, L1-13, 16-18]
1/1/1971	United Park City Mines Co.	Treasure Mt. Resort Co.	Agreement		"pt. 16,17,18" [rest of form]
6/11/1971	United Park City Mines Co.	Greater Park City Co.	Sp. W.D.		
6/12/1975	Gr. P.C. Co. & Tr. Mtn. Resort Co.	Ramshire, Inc.	Sp. W.D.		
2/10/1977	Ramshire, Inc.	Coalition Land Company	Q.C.D.		
2/10/1983	Coalition Land Company	Herbert Armstrong	Q.C.D.		
9/5/2006	Herbert Armstrong	Armstrong Park City LLC	W.D.		
Researcher: John E	Researcher: John Ewanowski, CRSA Architecture		Date: 5/5/2014		

257 McHenry Street, Park City, Summit County, Utah

Intensive Level Survey—Biographical and Historical Research Materials

Cartonians. Leased and Historical Research Materials
Cartonians. Leased has caused as a strength in January 1953. These would not normally justify a new consistory, but it is believed that the Pope is anxious to bestow the cardinalate on one of the outstanding figures of the church. This is being figures of the church. This is being and Archibishop of Milan and up year old Archibishop of Milangery year old Archibishop old Archibishop of Milangery year old Archibishop old heav re

VISITORS TO ST. MARY'S SUNDAY

A GOLDEN JUBILEE OF MARRIAGE 1905-1953 Mrs. Chick Lloyd's purents, living Twenty-first street, Salt Lake, elebrate man Mrs. Rohicson, formerly of Pasadens, Californis, but now trans-their fiftieth year of wedlock happintss on Sunday next, October 9, first with gem on the hill, although as Californ-church services, in the morning at St. iais they must have seen majestic Ann's, and then will have open house, churches, There also to 1130 at Memor-from 3 pan. till 6, with anticipation of alt building, Heber City came Mr. and 200 relatives and friends gathered to orgatulate jubilstians. Mr. and Mrs. Connecticut and Carlbou, Maine, on



Park Record, 10/6/1955