

HISTORIC SITES INVENTORY HISTORIC SITE FORM

PARK CITY MUNICIPAL CORPORATION



IDENTIFICATION

Property Name (if any): Hugh McDonald House

Address: 338 Marsac Avenue

Date of Construction: c. 1905

Architect/Builder, if known: unknown

Current Owner: David E. Myers

City, County: Park City, Summit County, Utah Tax Number: PC-443

Legal Description (include acreage): PC 443 ALL LOT 10 & N1/2 LOT 9 BLK 54 PARK CITY SURVEY (SURFACE ONLY) IQC-389 EQC-460 SWD-577 JQC-121 M80-322 1949 63M6-242 M47-162 M47-163 356-112 (1575-1799) (1581-1732) 2073-1480; 0.06 AC

STATUS / USE

Original Use: single dwelling	Current Use: single d	welling	
Property Type:	National Register of I	Historic Places:	Evaluation:
Building	Eligible		Landmark Site
Structure	Ineligible		Significant Site
Site	Listed, Date:		Non Historic
DOCUMENTATION			
Photographs:	Research Sources:		
Tax Photos	Sanborn Maps	City/ County Histori	es Newspapers
Prints:	tax Card	Personal Interviews	Other:
Historic	Census Records	Park City Museum	

Architectural Style: Pyramid / Foursqu	uare type / Vernacular s	style		
No. Stories: 1				
Number of Associated Structures:	Accessory building	(s). #	Structure(s)). #
Condition: Good	🗆 Fair	Poor	Uninhabitab	le/Ruin
Location: Original location	Moved (Date:	original locati,	on:)
Materials: (Describe the visible mater	ials)			
Exterior Walls: The walls are clad in v	vooden drop or novelty	siding		
Foundation: The 1968 tax card states	s that the foundation is	concrete. The f	oundation is not	visible in the
photographs and therefore its materia	al cannot be verified			
Roof: In the available 2006 photograp	oh the hipped roof and	gabled dormer	are obscured by	vegetation and
the roofing materials cannot be deter	mined			
Windows/Doors: The entry door is sca	arcely visible in photog	raphs but it app	ears to be wood	en with a
single large light. The modern caseme	ent window of the roof	dormer on the p	orincipal elevatio	n replaces a
one-over-one double-hung wooden w	vindow with simple casi	ng seen in the c	c. 1940 tax photo	o. The first floor
façade windows appear to be tall nam	row casements in vertic	cal openings		
Additions: Additions	Minor	None		
Alterations: Alteration	Minor	None		
Describe Additions/ Alterations (Date	s):			
Essential Historic Form: 🗖 Retains			es Not Retain	

NARRATIVE DESCRIPTION OF PROPERTY

(Briefly describe the property and its setting. Include a verbal description of the location; a general description of the property including the overall shape, number of stories, architectural style, materials, shape of roof; identify and describe any associated structures; identify any known exterior additions and/or alterations.)

338 Marsac is a pyramid type house that has undergone several alterations. The Pyramid house type is one of the three main house types built during the historic Park City mining era, and of those three it is the most recent, occurring mostly during the end of that era. The hip roof is covered with asphalt shingles and has a large gable dormer on the front façade. The house is clad with wood drop-novelty wood siding. There is a small shed addition on the south façade and the yard in front of the home has been excavated since the 1940s tax photo, allowing for

a basement addition. Based on visual analysis it appears that the original porch was inset below the hipped roof. This has been infilled sometime between the 1990s tax photo and today. The basement addition has been extended out and a new porch has been added above having a hipped roof that sits below the eave of the main house. The porch roof is supported by square posts with decorative brackets and with a simple square post railing. The façade is asymmetrical, with the door being just south of center with two pairs of tall, narrow vertical casement windows to the north of the door and one pair to the south. The door is a wood frame and panel door with a large upper light. The basement level is also asymmetrical with the door being just north of center with four smaller casement windows on either side of the door. The basement level is clad in stucco. The casement window in the dormer replaced a one-over-one double hung sash window shown in the early tax photo. The foundation is concrete. The cumulative formal and material changes have diminished its historic value

SIGNIFICANCE

Historic Era:

Settlement & Mining Boom Era (1868-1893)

Mature Mining Era (1894-1930)

Mining Decline & Emergence of Recreation Industry (1931-1962)

Narrative Statement of Significance:

(Briefly describe those characteristics by which this property may be considered historically significant.)

This house was built between the 1900 and 1907 Sanborn maps of Park City, probably soon after the time Hugh McDonald purchased the property in May 1905. This transaction split lot 9 in half, with McDonald buying the north half and lot 10, indicating that a building probably was not there at the time he bought the land.

McDonald was born in Nova Scotia, Canada, in 1854. He moved to the United States to mine in the west, marrying Bessie McKeagen (b. 5/1/1856, Nova Scotia) in Eureka, Nevada, in 1883. Bessie and Hugh moved to Park City the following year, where Hugh worked as a miner and manager at the mines, including the Little Bell and as superintendent of the Silver King Consolidated. The couple had four children. Hugh died suddenly in July 1912 after being accidentally shot at the Mother Lode area of Yuba County, California. Bessie died shortly thereafter, in 1915, with the Park Record noting that she "answered the summons with a smile and a true Christian fortitude so characteristic of the well-known and beloved lady."

The McDonald children and heirs sold this house to Leonard P. McGarry in 1919, and he would own the house for the next twenty-seven years. McGarry was born in Eureka, Nevada, on October 7, 1878. He married Rose M. Rolley on March 7, 1915, in Salt Lake City, and the couple moved to Park City shortly thereafter. A partner in the Kopp and McGarry Contracting Co., L.P. was also a marshal for the Summit County sheriff. The family moved to Salt Lake City in 1935, where McGarry worked as a liquor commission officer before retiring in 1949. L.P. McGarry died in the city in 1951.

The house has been owned by many people since McGarry and has undergone substantial renovations and additions, including a basement apartment and southern addition that has since been removed

REFERENCES

Boutwell, John Mason and Lester Hood Woolsey. *Geology and Ore Deposits of the Park City District, Utah*. White Paper, Department of the Interior, United States Geological Survey. Washington: Government Printing Office, 1912.

Carter, Thomas and Peter Goss. *Utah's Historic Architecture, 1847-1940*. Salt Lake City: Center for Architectural Studies, Graduate School of Architecture, University of Utah and Utah State Historical Society, 1988.

Hampshire, David, Martha Sonntag Bradley and Allen Roberts. A History of Summit County. Coalville, UT: Summit County Commission, 1998.

National Register of Historic Places. Park City Main Street Historic District. Park City, Utah, National Register #79002511. Peterson, Marie Ross and Mary M. Pearson. *Echoes of Yesterday: Summit County Centennial History*. Salt Lake City:

Daughters of Utah Pioneers, 1947.

Pieros, Rick. Park City: Past & Present. Park City: self-published, 2011.

Randall, Deborah Lyn. Park City, Utah: An Architectural History of Mining Town Housing, 1869 to 1907. Master of Arts thesis, University of Utah, 1985.

Ringholz, Raye Carleson. Diggings and Doings in Park City: Revised and Enlarged. Salt Lake City: Western Epics, 1972.

Ringholz, Raye Carleson and Bea Kummer. Walking Through Historic Park City. Self-published, 1984.

Thompson, George A., and Fraser Buck. Treasure Mountain Home: Park City Revisited. Salt Lake City: Dream Garden Press,

1993

PHOTOS

(Provide several clear historical and current photos of the property as well as locational maps indicating the location of the property in relation to streets or other widely recognized features.)

338 Marsac Avenue, Park City, Summit County, Utah

Intensive Level Survey-Biographical and Historical Research Materials



c. 1941 (Summit County)



c. 1960s (Summit County)











338 Marsac Avenue. Southwest oblique. November 2013.

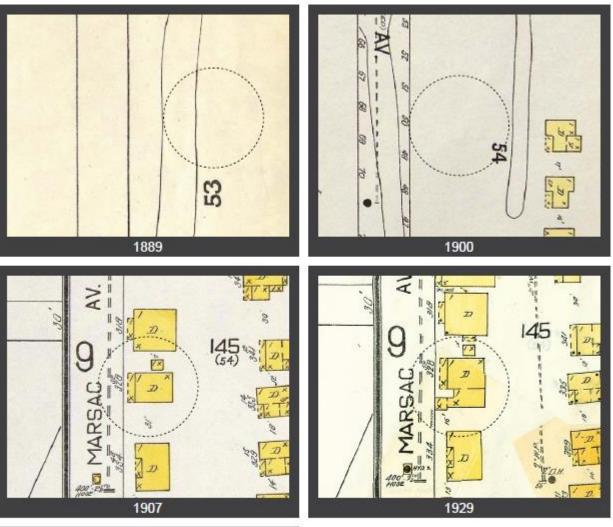


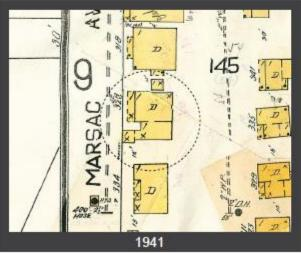
338 Marsac Avenue. West elevation. November 2013.



338 Marsac Avenue. Northwest oblique. November 2013.

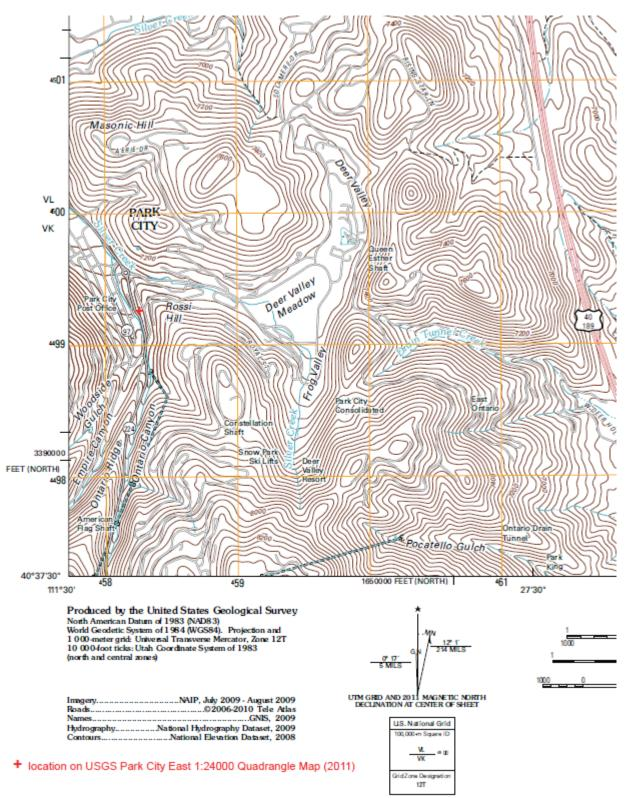
338 Marsac Avenue, Park City, Summit County, Utah Intensive Level Survey—Sanborn Map history





338 Marsac Avenue, Park City, Summit County, Utah

Intensive Level Survey—USGS Map



TITLE SEARCH FORM [Obtain information from title abstract books at County Recorder's Office] Tax Number: PC-443

Legal Description (include acreage): PC BK54 N1/2L9, L10 (see historic site form for complete legal description)

(see historic site form for address) City: Park City, UT Current Owner: David E. Myers Address:

Address: 338 Marsac Avenue

TRANSACTION DATES	GRANTOR (SELLER)	GRANTEE (BUYER)	TYPE OF DOLLAR TRANSACTION AMOUNT	DOLLAR	COMMENTS
9/10/1881	Ed. P. Ferry	George Goddard	W.D.		"6"
1/13/1886	George Goddard	Elizabeth Goddard	W.D.		"6"
1/26/1891	Elizabeth Goddard	George Huddy	M		6
11/7/1896	George Huddy	William Coleman	War.		"9"
12/15/1903	Wm. Coleman & wife	Patrick Lynch	W.D.		"6"
5/15/1905	Patrick Lynch	Hugh McDonald	W.D.		"N1/2 9, 10"
10/20/1919	Alex H. McDonald, et al	L.P. McGarry	Q.C.D.		
9/13/1946	L.P. McGarry, et ux	Carlo Citerio	W.D.		
9/14/1946	Carlo Citerio	David F. Eley, et ux	W.D.		
12/7/1959	Summit County	United Park City Mines Co.	Q.C.D.		"L1-7, 9-10, 15-16, 20, 25, 29-32" [tax sale]
4/8/1966	United Park City Mines Co.	R.S., M.C. Kimball & N, A.S. Parker	Sp. W.D.		
10/30/1967	R.S., M.C. Kimball & N, A.S. Parker	Script Workshop Inc.	W.D.		
5/9/1973	Script Workshop Inc.	James D. Jr. & Judy B. Fahs	W.D.		
5/9/1973	James D. Jr. & Judy B. Fahs	Jan V.T. Jr. & Kathyann B. Wilking	W.D.		
5/26/1976	Jan V.T. Jr. & Kathyann B. Wilking	H. Gregory & Julie Ann Lawson	W.D.		
9/27/1985	H. Gregory & Julie Ann Lawson	Jonathan J. & Kim P. Stein	W.D.		
Researcher: John E	Researcher: John Ewanowski, CRSA Architecture		Date: 5/2/2014		


TITLE SEARCH FORM [Obtain information from title abstract books at County Recorder's Office] Tax Number: PC-443

Address: 338 Marsac Avenue, page 2 City: Park City, UT Current Owner: David E. Myers

Legal Description (include acreage): PC BK54 N1/2L9, L10 (see historic site form for complete legal description)

338 Marsac Avenue, Park City, Summit County, Utah

Intensive Level Survey-Biographical and Historical Research Materials



t The many friends of Hugh Me-Donald were shocked and surprisde Wednesday last to hear that: the had been accidently shot, at the Mother Lode property in Yuba county, California, where he had been employed for ceveral-

Ū,

had been employed for ceveralmonths past. The remains arrived in the Park to-day, and a like funeral will be held from residence on Rossie Hill, to-morrow siternoon at 2 s'clock.

Deceased was a native of Nova. Scotia and was 58 years- of age. He was one of the best known miners in the camp, where he had worked at different properties for the past thirty years. For years he was in charge of the Little Bell, and later was superintendent of the Silver King Consolidated. His untimely death will be incurned by legions of friends

and admirers. Ita is survived by a widew and four children, to whom thesincers sympathy of the entire community goes out in this dark, hour of trial and sorrow.

Park Record, 7/6/1912



Hugh McDonald portrait, date unknown (ancestry.com)

Death of Mrs. McDonald

Another of Park City's good women has been called to her final rest. Thursday afternoon Mrs. Bessie Mc-Donald, widow of the late Hugh Mc-Donald, was called and answered the summons with a smile and a true Christian fortitude so characteristic of the well-known and beloved lady. Mrs. McDouald had been conflued to ' her bed since July 1st, and while her condition had been serious at times, she seemed to rally the past week, and hopes were expressed that she would recover, but a relapse came Wednesday and despite medical skill and loving, devoted attention by loved ones. Death proved victorious, and the spirit of a good Christian woman, an ideal mother, and a true and staunch friend, passed to the eternal realms of peace. Her death leaves four fatherless and motherless children, and to these heartfelt sympathy is extended in their hour of trial and sorrow because of the taking away of that priceless treasure—a good mother

Mrs. McDonald, nee Bessie Mc-Keagen, was born in Nova Scotia, on May 1, 1356. When a young woman she came with her parents to Nevada, and it was at Eureka, Nevada, in 1883, when she married Mr. Hugh McDonald. A year later the young married couple moved to Park City, where they made their home and lived happily together until three years ago when Death claimed Mr. McDonald—who was at the time one of the best known mining men in the state. Four children, Alexander, and

Misses Bessle, Christine and Myra, blessed the union, and these were at the bedside of the mother when the end came.

Funeral services will be held at the family residence to-morrow. Sunday, afternoon, at 2 o'clock, and friends of the family are invited to be present.

Park Record, 7/31/1915

Former Marshal Dies In Salt Lake Hospital

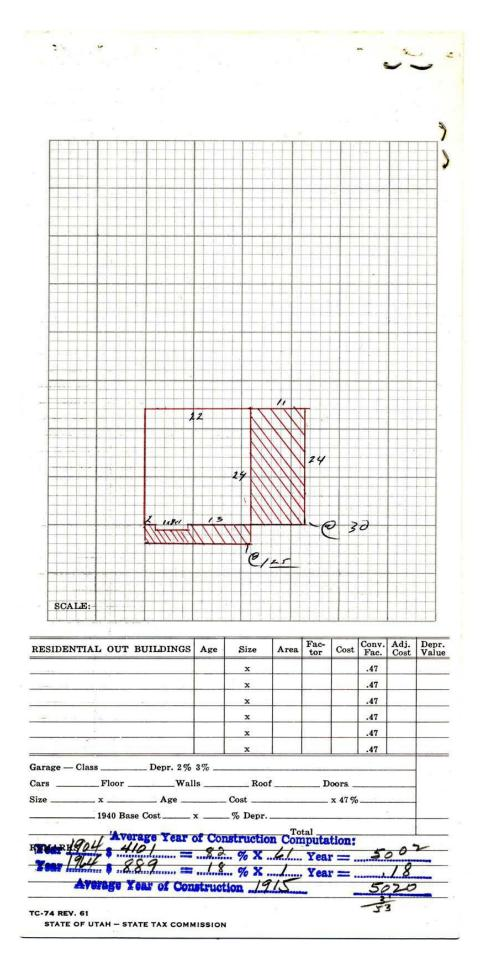
III SAIU LAKE HOSPITAL Requiem mass for Leonard Peter Me-Garry, 72, Sait Lake City, enforcement officer for the Utah Liquor Control com-mission for 14 years, was celebrated Tuesday at 10 a.m. at Cathedral of the Madeleine, 331 E. South Temple, Sait Lake City. Mr. McGarry died Saturday at 4:30 p.m. in a Sait Lake hospital of pneu-monia. He was born in Eureka, Nevada, Oct. 7, 1878, a son of Michael and Mary Ann Murphy McGarry. A resident of Fark City for 25 years, he was a partner in Kopp and McGarry. Contracting Co. He moved to Sait Lake City in 1935, serving from then until his retirement two years ago as a liquor commission officer. Mr. McGarry was a member of the cathedral parish. He morried Rose M. Rolley March 7, 1015, in Sait Lake City. Surviving ore his widow; three sons and two daughters: Leonard S. McGarry, Midvale; Bernard D. McGarry, Provo; Donsid W. McGarry, San Mateo, Calif-ornia, Mrs. Bette Anne Calderwood, Sait Lake City, and Mra, Rosemary Lynch, Le Sueur, Minesota; 10 grandchildren; two sisters, Mrs. Anna M. Kopp, Ban Mateo, and Mrs. Ethel M. Agnew, Cotonwood, Idabo. Recitation of the holy rosary was Mr. McCatry was B partner, two sisters, Mrs. Anna M. Kopp, Ban Mateo, and Mrs. Ethel M. Agnew, Cotonwood, Idabo. Recitation of the holy rosary was

Idaho. Recitation of the holy rosary was Monday at 8 p.m. Burial was in Mt. Calvary cemetery.

Park Record, 3/22/1951

(Spinst) - allan PC-443 328 Marsac av Well Cand for Class 4 The 1966 9 500 @ Near 62 ent shall N West View over ooking Can't felice that there Que 3 fms. in al

	me Tax	1	443 Number		OF Card Number
Location/	BIK 5	APC L	T 10	Pt lot i	7
				and the second se	sac AUP
Lina	7	Type 1	No.		
Pinny.			7	T	X <u>100</u> 9
ories	Dimensions	Sq. Ft.	Factor	Totals	Totals
4	x x	535		\$ 2586	\$
+	x x			2	
	x x		1	L	
Att. Gar		Flr Walls	Cl	_	
		of Buildings		Additions	Additions
Foundatio	n—Stone	Conc			
Ext. Walls	sid		a		
	-bab			00	
	Small Mo		ge	80	
	all Med _	0	1	5	
Porches-	Front	21.		Contraction of the Contraction o	
				0 79	
Ext. Base.		THE REAL PROPERTY OF		0 377	
	t 1/4 1/3 1/2 3	3/4 Full I	floor Cor	C 3/2	
Bsmt. Gar.		ALLA 100		3.0	
	Apt Rms.			315	
Attic Roon	is Fin7	Unfin		325	
	$\begin{cases} Class & \underline{2} \\ Basin & \underline{/} \\ Wtr. Sftr. & \end{cases}$	Tub. /	Trays		
Plumbing	Wtr. Sftr.	Shr St			
	Dishwasher	Garbage	Disp	650	
Heat—Stov	e H.A FA	X HW_ Stkr	Elec	1	
Oil	Gas X_ Coal	_ Pipeless I	Radiant	382	
Air Cond.	— Full	Zone			
Finish—Fin	Hd. Wd	Par	nel		
	Hd. W				
	Mant				
Tile – Walls	Wains	scot F	loors		
Storm Sash	-Wood DS	; Metal D.	S		
Awnings -	– Metal	Fiberglass			
	2				
_		-			
				-	
Total Addit				2404	
Year Built	1904 Avg.	1915 Replacer	nent Cost	4990	
964 fur				110	
10	wner - Tenant		a date and		
Inf. by {1	wner - Tenant Neighbor Record	- Est.) Conv. Fa		x.47	
	Replace	ment Cost-194			
	Card I	ation Column 4	/		
		se Cost, Less De			
Fotal Value	from reverse side				
		Total Build	ding Value	s	
				17	



20