



# **IDENTIFICATION**

Property Name (if any): Henry Tikkanen House

Address: 81 King Road

Date of Construction: c. 1890s

Architect/Builder, if known: unknown

Current Owner: WCB Holdings Inc.

City, County: Park City, Summit County, Utah Tax Number: ANCH-4-2AM

Legal Description (include acreage): LOT 4 ANCHOR DEVELOPMENT SECOND AMENDEDPLAT MILLSITE RESERVATION SUBDIVISION #1; ACCORDING TO THE OFFICIAL PLAT ONFILE IN THE SUMMIT COUNTY RECORDERS OFFICE CONT 4643 SQ FT OR 0.11 AC

# STATUS / USE

Original Use: single dwelling	Current Use: single dv	velling		
Property Type:	National Register of H	Historic Places:	Evaluation:	
Building	Eligible		Landmark Site	
Structure	Ineligible		Significant Site	
Site	Listed, Date:		Non Historic	
DOCUMENTATION				
Photographs:	Research Sources:			
Tax Photos	Sanborn Maps	City/ County Histori	es Newspapers	
Prints:	tax Card	Personal Interviews	Other:	
Historic	Census Records	Park City Museum		

## DESCRIPTION

Architectural Style: hall-parlor type				
No. Stories: 1.5				
Number of Associated Structures:	Accessory building	(s). #	Structure(s	).#
Condition: Good	□ Fair	Poor	Uninhabitat	ble/Ruin
Location: Original location	Moved (Date:	,original locatio	on:	)
Materials: (Describe the visible material	ials)			
Exterior Walls: Wooden shingles				
Foundation: 1949, 1957 & 1968 tax c	ard indicate no foundat	ion or foundatio	on of wooden si	lls, nor verifed
Roof: Gable roof form sheathed in asp	ohalt shingles			
Windows/Doors: Two large fixed case	ement windows, double-	hung sash type	e, small caseme	nt
Additions: 🗌 Major	Minor	None		
Alterations: 🗌 Major	Minor	None		
Describe Additions/ Alterations (Dates	s):			
Essential Historic Form: 🗖 Retains		Doe	s Not Retain	

# NARRATIVE DESCRIPTION OF PROPERTY

(Briefly describe the property and its setting. Include a verbal description of the location; a general description of the property including the overall shape, number of stories, architectural style, materials, shape of roof; identify and describe any associated structures; identify any known exterior additions and/or alterations.)

The structure at 81 King is a hall-parlor type house that has undergone minor alterations to its overall form though many material changes have been made. The hall-parlor is one of the main three house types built during the historic Park City mining era. The side gable roof is covered with asphalt shingles which is the same material as is noted on the historic tax cards. The exterior walls are currently clad in wood shingles though the 1940s tax photo shows wood drop siding with the 1949, 1957, and 1968 tax cards noting "bricktex on siding." The existing shingles may be covering the original drop siding. The façade is symmetrical with a large fixed casement window on both sides of the door. The door is wood frame and panel with an upper lite. The door frame has a decorative pediment, and a transom window, and appears original. The large casement windows were put in at some point between the 1940s tax photo and the 1995 photo, each replacing a pair of double hung windows. The window frames with the decorative pediment appear to be original. Other windows on the house include two small casement windows and two double-hung sash type windows. The nearly full width covered porch has a metal shed roof though in the early tax photo a shingled hip roof is shown. It is unknown when this modification was made, but the porch structure is

newer and not original. The tax cards state that the foundation is wood sills but this remains unverified. Although the overall form remains legible, the cumulative material changes have diminished its historic value.

# SIGNIFICANCE

Historic Era:

Settlement & Mining Boom Era (1868-1893)

Mature Mining Era (1894-1930)

Mining Decline & Emergence of Recreation Industry (1931-1962)

#### Narrative Statement of Significance:

(Briefly describe those characteristics by which this property may be considered historically significant.)

This house was built prior to the 1900 Sanborn Map of Park City and can be seen in a photo taken in between 1900 and 1904.

The early owners and builder of this house are unknown due to the nature of the title records of the property; the land was owned by the Townsite Company until 1916, while improvements (building) were owned by individuals. The first known owner of the property was Henry Tikkanen, who was deeded the fee simple property in 1916 from the Townsite Company. It is unknown how long he had been living in the house.

Henry Tikkanen was born August 2, 1888, in Finland. He married Saima Rintala in 1922 in Utah after immigrating to the United States. Tikkanen worked in the silver mills of the area. Henry and Saima eventually moved to California, a common practice amongst Park City retirees, and he died in Reedley, Fresno County, in 1967.

The Tikkanens had sold the property to Frank Pintar in 1945. Frank and Cecilia Pintar sold it to William and Dulcie Bauer in 1952, who sold to Eudora M. Owens in 1957. Denny and Jeraldene Martin owned the house from 1957 to 1968. It is currently owned by WCB Holdings, Inc.

# REFERENCES

Boutwell, John Mason and Lester Hood Woolsey. *Geology and Ore Deposits of the Park City District, Utah*. White Paper, Department of the Interior, United States Geological Survey. Washington: Government Printing Office, 1912.

Carter, Thomas and Peter Goss. *Utah's Historic Architecture, 1847-1940.* Salt Lake City: Center for Architectural Studies, Graduate School of Architecture, University of Utah and Utah State Historical Society, 1988.

Hampshire, David, Martha Sonntag Bradley and Allen Roberts. A History of Summit County. Coalville, UT: Summit County Commission, 1998.

National Register of Historic Places. Park City Main Street Historic District. Park City, Utah, National Register #79002511.

Peterson, Marie Ross and Mary M. Pearson. *Echoes of Yesterday: Summit County Centennial History*. Salt Lake City: Daughters of Utah Pioneers, 1947.

Pieros, Rick. Park City: Past & Present. Park City: self-published, 2011.

Randall, Deborah Lyn. Park City, Utah: An Architectural History of Mining Town Housing, 1869 to 1907. Master of Arts thesis, University of Utah, 1985.

Ringholz, Raye Carleson. *Diggings and Doings in Park City: Revised and Enlarged*. Salt Lake City: Western Epics, 1972. Ringholz, Raye Carleson and Bea Kummer. *Walking Through Historic Park City*. Self-published, 1984.

Thompson, George A., and Fraser Buck. *Treasure Mountain Home: Park City Revisited*. Salt Lake City: Dream Garden Press, 1993.

## PHOTOS

(Provide several clear historical and current photos of the property as well as locational maps indicating the location of the property in relation to streets or other widely recognized features.)

81 King Road, Park City, Summit County, Utah

Intensive Level Survey—Biographical and Historical Research Materials





site prior to construction, c. 1900 (Park City Historical Society & Museum

81 King Road, Park City, Summit County, Utah Intensive Level Survey—Biographical and Historical Research Materials



c. 1941 (Summit County)









81 King Road. Southwest oblique. November 2013.



81 King Road. West elevation. November 2013.

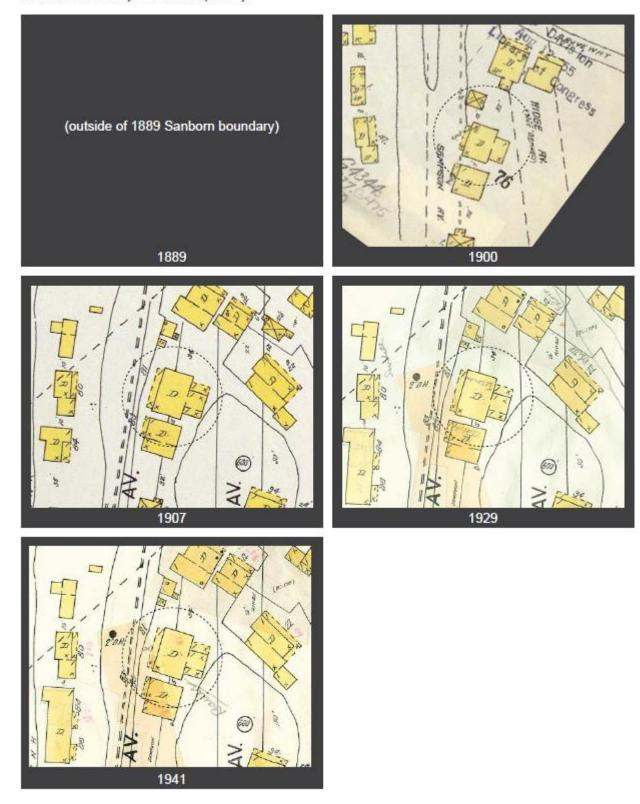


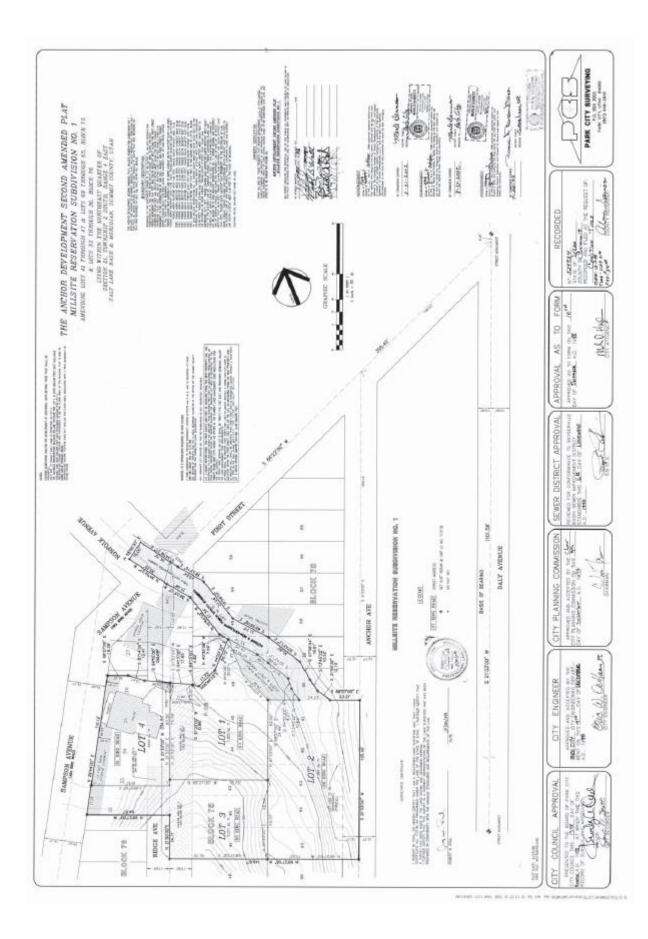
81 King Road. Northwest oblique. November 2013.



81 King Road in context. Northwest oblique. November 2013.

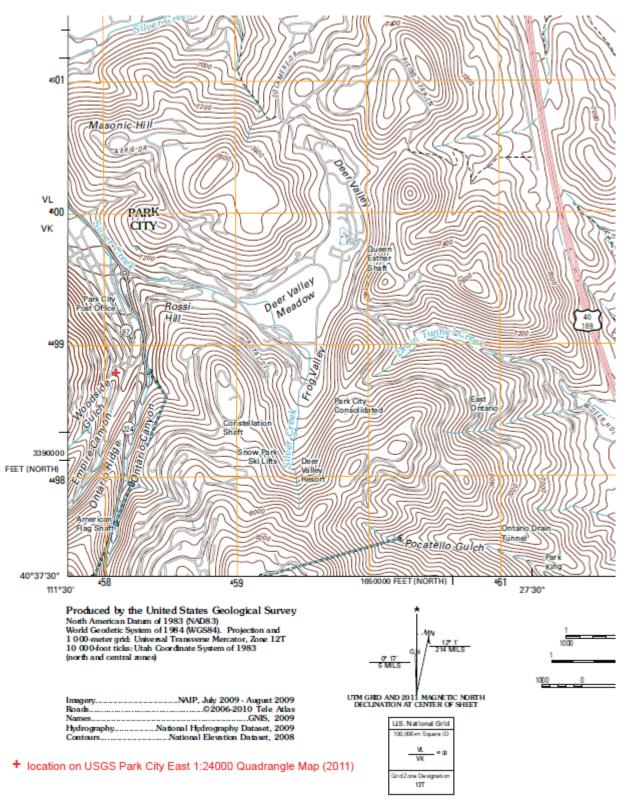
81 King Road, Park City, Summit County, Utah Intensive Level Survey—Sanborn Map history





#### 81 King Road, Park City, Summit County, Utah

Intensive Level Survey—USGS Map

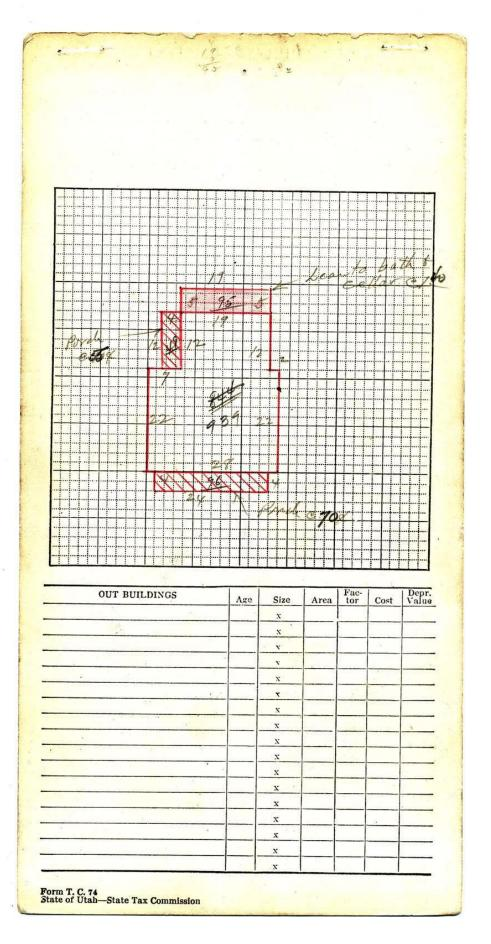


**TITLE SEARCH FORM** [Obtain information from title abstract books at County Recorder's Office] Tax Number: ANCH-4-2AM

Address: 81 King Road

Current Owner: WCB Holdings Inc. Address: (see historic site fo	WCB Holdings Inc. (see historic site form for address)	(\$		12/11/200 historic si	12/11/2008 (PC BK76, pt.L33, L34, L35, L36) (see historic site form for complete legal description)
TRANSACTION DATES	GRANTOR (SELLER)	GRANTEE (BUYER)	TYPE OF TRANSACTION	DOLLAR AMOUNT	COMMENTS
5/9/1916	W.I. Snyder	Henry Tikkanen	.D.W		"N22ft. 35, S21ft. 36"
8/11/1945	Henry Tikkanen, et ux	Frank Pintar	a.c.p.		"N22ft. 35, S21ft. 36"
6/23/1952	Cecilia Pintar	Wm. L. Bauer et ux	a.c.p.		"N22ft. 35, S21ft. 36"
5/26/1955	William L. & Dulcie D. Bauer	Eudora M. Owens	Q.C.D.		"N22ft. 35, S21ft. 36"
2/7/1957	Eudora M. Owens	Denny & Jeraldene Martin	Q.C.D.		"N22ft. 35, S21ft. 36"
12/26/1968	Denny & Mabs Martin	Leslie W. Davis	W.D.		"N22ft. 35, S21ft. 36"
4/3/1969	Leslie W. Davis	Henning & Mary Aa	.d.w		[pt.L35&pt.L36]
2/10/1977	Henning & Mary Aa	Rudolf & Eugenia Riet	.d.W		"33,34,35, pt.36" [rest of form]
3/14/1996	Eugenia K. Riet	Rudolf A. Riet	Q.C.D.		
6/13/2013	Rudolf A. Riet	WCB Holdings, Inc.	.D.W		
Researcher: John E	Researcher: John Ewanowski, CRSA Architecture		Date: 5/1/2014		

1 Street	RE-A	PPR	AISA	LPC	1RD	the contraction of the contracti
owner's Na	III S lele	aner	Speake	r	NEW AP	PRAISAL
Owner's Ad	11/11	TIT	14140	111	-	
Location	V/4/ 52	5 8	36 B	12 7	6.Mills	ito
Kind of Bu	P			t No.	21 Kina	Road
	inding FOT	Base Fa	Fil	St NO.	B	1.0.000
		Dase re	actor		- FC	699
Stories	Dimensions	C	u. Ft.	Sq. Ft.	Actual Factor	Totals
	x			844	\$	\$ 166
	Tx 5 Jax				\$	8:
••••••	XX				\$	
	xx					
No. of Roo	ms	. Condit	tion			
-X 2 X.	00		1	1	1 8	
	Description of Build			Add	Deduct	
	-Stone Conc	1 L	ine		124	
Ext. Walls.	C. 11	at ch	alet			
Roof-Type	mall	lat.				
	Med			,		
Porches—:	4	76 @	10	67		
ail 1	Rear 4	8 0	55	26	•	
Basement	a callar & Ball	rdir	ty wood	133	<u> </u>	. é .
Attic-Roon	IS					
Plumbing_	Class		rays.	315	-	
	H. A Ste		and the second			
Finish- (	Hd. Wd Floors-		t. Wd			
2	Fir.	ί Fi	r	10		
1000 V VV-Rat	Mantel	.s		70		
	Valls					
Lighting-L	1 . 1	Fix.				
Lumb	er lined				115	
	<mark></mark>					
Total Ad		•••••		581	999	175
	ditions and Deduction or Deductions		8.02		and for for	787
			-		ð	
sc 43 a	Est.	REPR	ODUCTIO	N VALUE	ss	2034
AgeYrs	. by Tenant Neighbors	Depre	ciation	261	4 % S	0.4
	Records		duction V		12.00	895
	Est. Cost		Remodeli	ing Inc	% \$	
	_C	•••••	·		····· \$	
Cars				•••••		
	Sizex		Accession of the second second second			
	Cost		Lucas-astron			907
emarks					\$2000000000000000000000000000000000000	073
					%	
			Total Bui	lding Valu	ıe <b>\$</b>	
					/	
riginal Rea	ord			algod	Istif.	Ja



	Seri	ial No.	26699		_
		Crantering			
	~			<b>8</b>	
Location	Block 76	PH	Lots 31	5+36	
Kind of	Bldg	St. No.	-	The second	(leine Road)
Class	37	Type 1 2 3 4.	Cost \$ 19	843	X - %
Stories	Dimensions	Cu. Ft.	Sq. Ft.	Factor	Totals
1	x x		939		\$ 1843
	x x	and the second s	1.51		• 1075
	x x				
Gar.—Ca	arport x Flr.	Walls _	Cl		
	Description of l		1	Additions	
	on-Stone Con		None		
Ext. Wall	18 Bricktex of	n Siding			
Insulation	n-FloorsWalls	Clgs	-		
	e Gable		, V		
	-Small Med		dan.		
	mall Med	Large	-		
	Front		-80	22	
Rear		48 0	80	38	
			!		
	nings	Contract Successive and the successive statement of the successive statement of the successive statement of the			
	Entr	@			
	nt. — ¼ ¼ ½ ½ ¾ ¾ Ful				
	Rooms Fin.			p e i	
Attic Roon	ns Fin. <u>2</u>			350	
	Class Tub	Tray	s	2 - 1	
Plumbing	Basin Sink Sh	Toile		0000	
	Dishwasher				
Built-in-Ap	ppliances				
Heat-Stov	ve H.A Steam	Stkr	Bir.	175	
Oil	. Gas 🖌 Coal Pi	pelessRa	diant	10	
Air Cond.			V		
Finish- Fi	irHd. Wd.				
Floor— Fir	Hd. Wd	Other			
Cabinets	Mantels				
Tile – Wall	sWainseot	- Floors			
Storm Sash	— Wood D. <u> </u>	; Metal D. 🔔	. S		
Total Addit	ions		9	90	
Year Built		Current Va	lue	\$	1422
Ive and 19	14 - 43 Age Weer - Tenant -	Commission		%	
Inf. by {N	leighbor - Record - Est.		Value	1	Real Providence
Remodel Yes		Depr. Col.	1 2 3 4 5 6 lue Minus Dep	00 %	aat-
Garage - Cl	ass Depr. 2%	3% Carport	- Factor	r. \$	172
Cars	_Floor Walls_	Roof			
Size		Cost			
Other			x _		
		Total	Building Valu	10	
	5 8		2 444	1e \$	28 AND 11 A
Appraised _	0-0-	1958	By 1207	home	

			501	20				
	e		PC6					7
		~	Serial N	Number			Card N	umber
Owners	Name	1 22	Tartise					<i></i>
			5+36 B					
Kind of	Bldg. Re	5	St. 1	No. 81	Ker	ng Re	rd	
Class	2		Type 1 2 3 🧭			0	x	9
Stories	Dimensi	ons	Sq. Ft.	Factor		Totals		Totals
1	x	x	939		\$ 2	863	s	
	x	x						
	x	x						
Att. Gar.	-C.P	x I	Flr Walls	Cl			-	
	Desc	eription	of Buildings			Additions	A	dditions
Foundatio	on-Stone _		. Conc	_Sills.	/			
			on Fran					
Roof Type	e Dek	4	Mtl					
Dormers-	-Small.	Med	l Large	•				
Bays-Sm	all	Med	Large					
Porches-	Front		96	@ 125	-	120		
Rear			48	10/25		60		
Porch								
Planters_				@				
Ext. Base.	Entry	-		@				
Cellar-Bsn	nt. — ¼ ⅓	1/2 1/3 3/4	4 Full Fle	oor				
Bsmt. Gar	the state of the s				_			
Basement-	Apt	Rms.	Fin. Rms	s				
Attic Roon	ns Fin		Unfin		0	265		
	Class		TubT ink Toil	rays				
Plumbing	Basin	Si	ink Toil . Shr. St	et _/	- 1			
	Dishwash	er	Garbage D	0.T	-	550		
Heat—Stov	eH.A.	FA	HW Stkr	Floo		220		
			Pipeless Ra		3	71		
			Zone		-	6 )		
			Panel					
			Other					
Tile-Walls	3	Wainsco	ot Flo	ors				
			; Metal D					
			Fiberglass					
							1	
Fotal Addit	ions				1	366		
lear Built.	1906	Avg. 1/0	9/2 Replaceme	nt Cost	1	1229	-	
1968		Age 2.	Obsolescen		17	1		
nf. by {N	wner - Tena leighbor - Re	ecord - E	St. Conv. Fact			x.47		
	Re	eplaceme	ent Cost-1940					
			ion Column a 2					
			Cost, Less Depre					
otal Value	from reverse		-		-			the second second
			Total Buildin	g Value	\$			
			a court artain					

-

