

# HISTORIC SITES INVENTORY HISTORIC SITE FORM

PARK CITY MUNICIPAL CORPORATION



	IT.	$CA^{-}$	$\Gamma$	ΝI
 -п	M I I	L.A	1 IC 1	IN

STATUS / USF

Property Name (if any): House at 74 King Road

Address: 74 King Road

Date of Construction: c. 1904 City, County: Park City, Summit County, Utah

Architect/Builder, if known: unknown Tax Number: PC-722-A

Current Owner: Brenda S. Bennett

Legal Description (include acreage): ALL OF LOTS 18,19 & THE S1/2 OF LOT 20 BLK 77 MILLSITE

RESERVATION TO THE PARK CITY SURVEY; ACCORDING TO THE OFFICIAL PLAT THEREOF ON FILE & OF

RECORD IN THE OFFICE OF THE SUMMIT COUNTY RECORDER CONT 0.11 AC 1035-37 1588-1059

017 (100 7 00 L					
Original Use: single dwelling	Current Use: single d	dwelling			
Property Type:	National Register of	Historic Places:	Evalua	ation:	
Building	Eligible		☐ Lar	ndmark Site	
Structure	☐ Ineligible		Sign	nificant Site	
Site	☐ Listed, Date:		□Nor	n Historic	
DOCUMENTATION					
Photographs:	Research Sources:				
☐ Tax Photos	Sanborn Maps	City/ County Histor	ries	Newspapers	
Prints:	tax Card	Personal Interviews	3	Other:	
Historic	Census Records	Park City Museum			

### **DESCRIPTION**

Architectural	Style: modified T-cottag	ge			
No. Stories: 1					
Number of As	ssociated Structures:	Accessory building	g(s). #	☐ Structure(s). #	
Condition:	Good	☐ Fair	Poor	☐ Uninhabitable/Ruin	
Location:	Original location	☐ Moved (Date:	original locat	ion: )	
Materials: (De	escribe the visible mater	rials)			
Exterior Walls	:: Drop siding				
Foundation: N	Not verified, assumed to	be concrete. 1968 tax	card indicates	concrete	
Roof: cross-w	ving roof form sheathed	in asphalt shingles			
Windows/Dod	ors: Paired double-hung	sash type and three gr	roupings of cen	ter rectangle flanked by narro	)W
rectangular c	asement windows				
Additions:	Major	☐ Minor	None		
Alterations:	Major	Minor	None		
Describe Add	ditions/ Alterations (Date	es):			
Essential Hist	oric Form: Retains		□Do	es Not Retain	

### NARRATIVE DESCRIPTION OF PROPERTY

(Briefly describe the property and its setting. Include a verbal description of the location; a general description of the property including the overall shape, number of stories, architectural style, materials, shape of roof; identify and describe any associated structures; identify any known exterior additions and/or alterations.)

74 King is a modified "T" or "L" cottage that was built according to site restrictions rather than traditional form. The T/L cottage is one of the main three house types built during the historic Park City mining era, though due to the shallow site, the stem-wing was placed parallel to the roadway. Many changes in material have occurred throughout its lifespan, but a recent project has restored many of the lost historic elements. The side gable roof is sheathed with asphalt shingles. Previous photos show a combination of aluminum siding, faux stone veneer and another unidentified material. The most recent images show that these have all been removed and replaced by a wooden drop siding. It appears that this is not original, but it is an appropriate replacement. The façade of the stem wing is symmetrical with a covered porch on both sides and both having an entry door. Four windows are spaced evenly between the doors, having a tripartite division. A wooden stair leads to the center of the stem wing from the street side. The front facing gable is on the north side of the stem wing and contains a pair of double-hung sash windows. The covered porches are both supported by square wood posts, which are smaller than the posts shown

in the 1940s tax photo but similar in appearance. The foundation is noted as being concrete in the 1968 tax card but it is not visible in any images and, thus, unverified. The only major site differences between now and the 1940s tax photo are a large concrete block retaining wall that runs along the sidewalk and a small wood fence that encloses the area north of the stairway. Though many alterations have been made to this house, the recent restoration enhanced the homes historic integrity. The overall form and materiality of the house remains intact and the house retains its historic value.

	CAN	

Historic Era:	
Settlement & Mining Boom Era (1868-1893)	
Mature Mining Era (1894-1930)	
☐ Mining Decline & Emergence of Recreation Industry (1931-1962)	
Narrative Statement of Significance:	

(Briefly describe those characteristics by which this property may be considered historically significant.)

This house was constructed as a T-cottage between the 1900 and 1907 Sanborn maps of Park City.

The early history of this site is not well known, as it was owned by the Park City Townsite Company as of 1926, as evidenced by land value records of that year. The 1930 census showed six Finnish boarders living in the house, which was expanded to a boarding house between the 1907 and 1929 Sanborn maps. It is possible that this was the King Road Boarding House, advertised in 1928, as there was only one other boarding house on King Road highlighted in the 1930 census.

The first recorded owner of the property was Jacob Melrose Mathie, a Utah native and miner. Mathie was born June 4, 1909, in Huntington, Emery, Utah, marrying LaVerne Staker June 11, 1934. The couple moved to Park City in 1935, likely the time when they bought the house. The Mathies owned the house until their deaths, J. Melrose in 1966 and LaVerne in 1992.

Following LaVerne's death, son Lawrence sold the house to Tim Henney, who owned the house for five years before selling to current owner Brenda Bennett in 1997.

### **REFERENCES**

Boutwell, John Mason and Lester Hood Woolsey. *Geology and Ore Deposits of the Park City District, Utah*. White Paper, Department of the Interior, United States Geological Survey. Washington: Government Printing Office, 1912.

Carter, Thomas and Peter Goss. *Utah's Historic Architecture*, 1847-1940. Salt Lake City: Center for Architectural Studies, Graduate School of Architecture, University of Utah and Utah State Historical Society, 1988.

Hampshire, David, Martha Sonntag Bradley and Allen Roberts. *A History of Summit County*. Coalville, UT: Summit County Commission, 1998.

National Register of Historic Places. Park City Main Street Historic District. Park City, Utah, National Register #79002511.

Peterson, Marie Ross and Mary M. Pearson. *Echoes of Yesterday: Summit County Centennial History*. Salt Lake City: Daughters of Utah Pioneers, 1947.

Pieros, Rick. Park City: Past & Present. Park City: self-published, 2011.

Randall, Deborah Lyn. *Park City, Utah: An Architectural History of Mining Town Housing, 1869 to 1907.* Master of Arts thesis, University of Utah, 1985.

Ringholz, Raye Carleson. Diggings and Doings in Park City: Revised and Enlarged. Salt Lake City: Western Epics, 1972.


Ringholz, Raye Carleson and Bea Kummer. Walking Through Historic Park City. Self-published, 1984.

Thompson, George A., and Fraser Buck. *Treasure Mountain Home: Park City Revisited*. Salt Lake City: Dream Garden Press, 1993.

### **PHOTOS**

(Provide several clear historical and current photos of the property as well as locational maps indicating the location of the property in relation to streets or other widely recognized features.)

74 King Road, Park City, Summit County, Utah Intensive Level Survey—Biographical and Historical Research Materials






site prior to construction, c. 1900 (Park City Historical Society & Museum

74 King Road, Park City, Summit County, Utah Intensive Level Survey—Biographical and Historical Research Materials



c. 1941 (Summit County)



Planning Department/ Park City Corporation



Planning Department/ Park City Corporation

Planning Department/ Park City Corporation



74 King Road. Southeast oblique. November 2013.

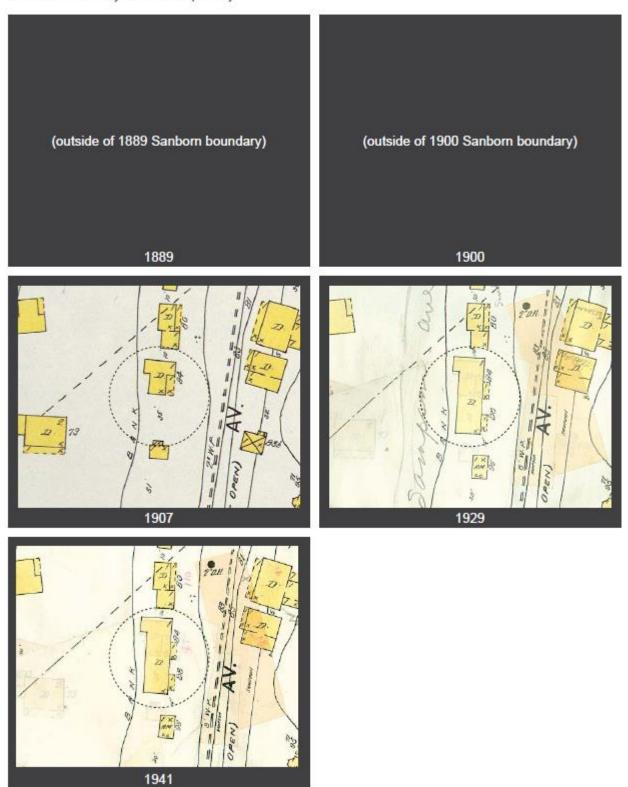


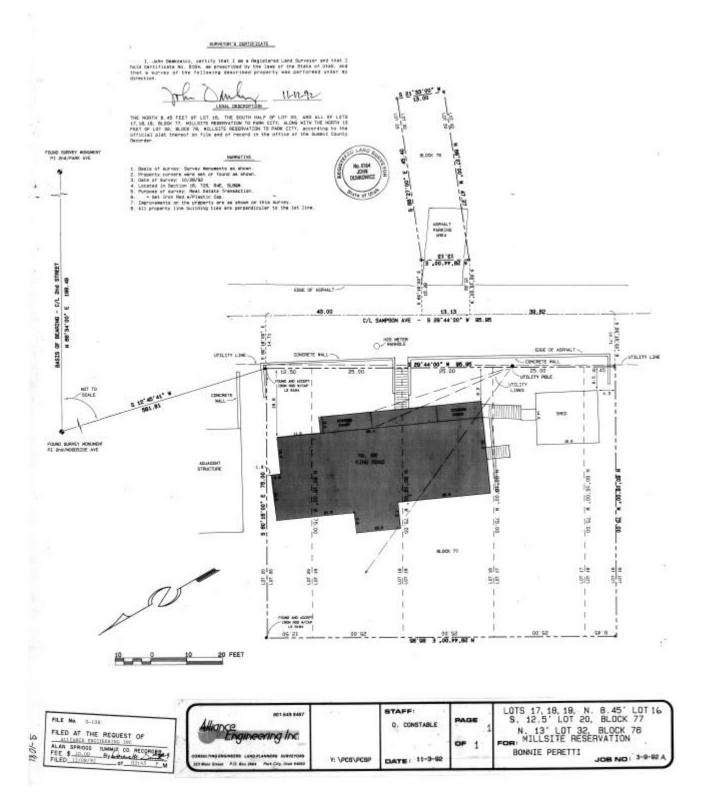
74 King Road. East elevation. November 2013.



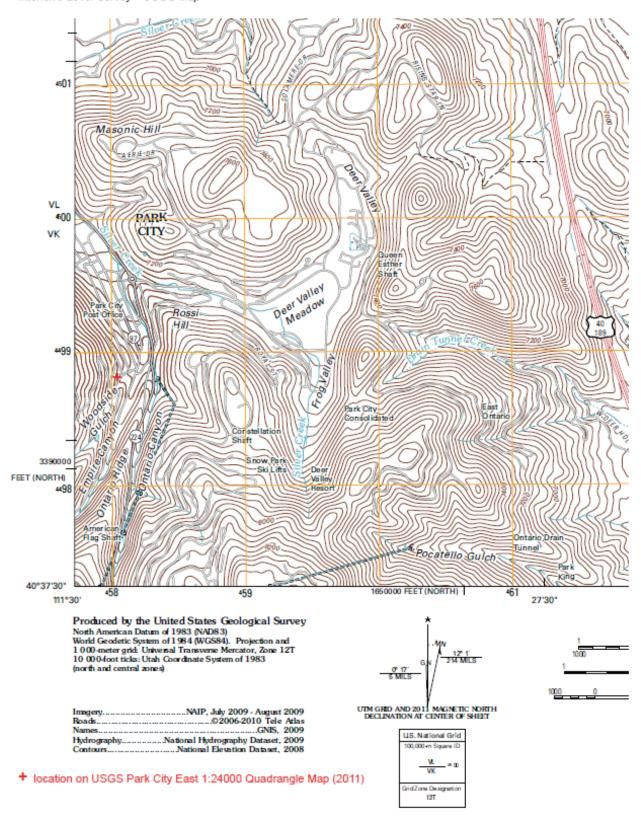
74 King Road. Northeast oblique. November 2013.

74 King Road, Park City, Summit County, Utah Intensive Level Survey—Sanborn Map history





74 King Road, Park City, Summit County, Utah Intensive Level Survey—USGS Map



# TITLE SEARCH FORM

[Obtain information from title abstract books at County Recorder's Office]

Tax Number: PC-722-A

Address: 74 King Road

City: Park City, o. Current Owner: Brenda S. Bennett (see historic site form for address)

Legal Description (include acreage): PC BK77, L18, L19, S1/2 L20 (see historic site form

for complete legal description)

TRANSACTION DATES	GRANTOR (SELLER)	GRANTEE (BUYER)	TYPE OF DOLLAR TRANSACTION AMOUNT	DOLLAR AMOUNT	COMMENTS
12/20/1909	W.M. Ferry, et al vs.	H.M. McLaughlin, et al	Decree		[L1-41]
12/7/1959	Summit County	United Park City Mines Co.	Q.C.D.		[L1-19, 24-41]
1/1/1971	United Park City Mines Co.	Treasure Mt. Resort Co.	Agreement		[L1-19, 24-41]
6/12/1975	Gr. P.C. Co. & Treasure Min. Corp.	Ramshire, Inc.	Sp. W.D.		[L1-19, 24-41]
2/10/1977	Ramshire, Inc.	Coalition Land Company	Q.C.D.		"16,17,18,19"
7/15/1980	Coalition Land Company	Laverne Mathie	Q.C.D.		"pt.16,17,18,19"
11/25/1992	Lawrence M. Mathie, P.R.	Tim B. Henney	P.R. Deed		"pt.L16, 17,18,19,S1/2 20" [estate of L. Mathie]
3/27/1997	Tim Henney	Eric D. & Brenda S. Bennett	W.D.		
12/15/2003	Eric D. & Brenda S. Bennett	Brenda S. Bennett	W.D.		

Researcher: John Ewanowski, CRSA Architecture

Date: 5/1/2014

## Good Boarding House

Mrs. Augusta Sarlo will open the King Road Roanding House (formerly the Sav-age Boording House, June 25th, Renty popered and pathted with modern con-viences and first thus board. Rates rea-sonable.

Park Record, 6/22/1928

# J. M. Mathie Dies at Work

Verne Staker June 11, 1934, Cas-tle Dale, Park City resident since member Park City Lions Club.

Survivors: widow; eons, daughter, Howard Layne, Lawrence Melrose, Mrs. Richard (Ramona) Blaicdell, all Salt Lake City; five grandchildren; mother, Salt Lake City; brothers, sisters, Arthur Orlando, Mrs. Clair (Elizabeth) Johnson, Mrs. Elvera Olsen, all Salt Lake City; Ellis Leonard, Gerald H., both Huntington; Mrs. Paul (Naomi) Breslin, Pottatown, Pa.; Mrs. Emery (Dorothy) Dur-rand, Huntsville, Ga.

Funeral services were conduct-

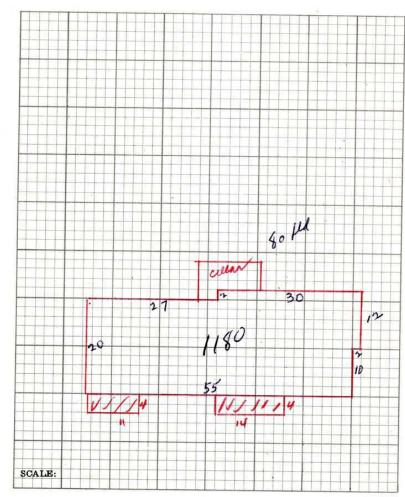
ed Saturday Park City LDS Ward Chapel, Burial, Park City Cemetery.

Impressive services were held at the Park City Ward Chapel, Jacob Melrose Mathle, 57, Park at the Park City Ward Chapel, under the direction of Bishop bauses July 27 at 6 p.m., while working in the Park Utah Mine. Ho was born June 4, 1409, Hunthington, Emery County, to William Truman and Margaret Berthene Staker, Bishop Ivan McCourt, Westerstein Mathle and Bishop David Berthene David Truman and Margaret Berthene Staker. Bishop Ivan McCourt, Westenockow Mathie. Married La Gerald Mathie and Bishop David Loertscher.

"Mel" Mathie was one of Park 1925. Elder, LDS Church, Mine City's best known miners and worker over 20 years. Member had a large circle of friends who Steel Workers Union; charter mourn his passing, and offer sym-symbol Park City Lives Control of the Lives City Lives Cit pathy to his family in their sor-

Park Record, 8/4/1966

.....OF ...... Card Number Owners Name Kind of Bldg. x/045 % Type 1 2 3 (C) Cost \$ Totals Sq. Ft. Factor Stories Dimensions 3499 1180 Att. Gar.-C.P. Flr. Additions Additions Description of Buildings Foundation-Stone Large \_\_ Med \_ Porches - Front 2 PORCHES \$6+14-100@/25 Rear Porch Ext. Base. Entry\_ 1/8 1/2 % % Full Bsmt. Gar.. \_\_ Rms. \_\_\_\_ Fin. Rms. Basement-Apt. \_ Attic Rooms Fin. \_ Tub. -Basin \_\_\_\_\_ Sink\_\_ Plumbing \_\_ Shr. St.\_\_\_ Wtr. Sftr. \_\_ 550 Dishwasher \_ \_ Garbage Disp. Heat\_Stove\_\_ H.A. \_\_ KA\_\_ HW\_\_ Stkr \_\_ Elec. 424 Oil \_\_\_ Gas \_\_\_ Coal \_\_\_ Pipeless \_\_\_ Radiant Air Cond. - Full \_ Finish-Fir. Hd. Wd. \_ Hd. Wd Floor-Fir. \_ Mantels. \_\_\_Wainscot Tile-Walls \_\_\_ Storm Sash-Wood D. \_\_\_S.\_\_\_; Metal D. \_\_\_S. Awnings — Metal \_\_\_\_\_ Fiberglass 1179 Total Additions 4678 Year Built 1901 Avg. 1.1907 Replacement Cost Obsolescence 1964 Owner - Tenant- -Neighbor - Record - Est. Adj. Bld. Value Inf. by x.47 Conv. Factor Replacement Cost-1940 Base Depreciation Column 1 2 3 4 5 6 1940 Base Cost, Less Depreciation 58 Shed Total Value from reverse side Total Building Value NOV 2 1968 By 133.3 Appraised ① //-/ Appraised @\_



RESIDENTIAL OUT BUILDINGS	Age	Size	Area	Fac-	Cost	Conv. Fac.	Adj. Cost	Depr. Value
Storage for and	1990	14 ×17	238	good	233		.25	58
		x				.47		
		x				.47		
		x				.47		
	1	x				.47		
E.		x				.47		
CarsFloorWal	ls	Roof		Do	ors	0		
CarsFloorWal Size xAge1940 Base Cost:								) e
	x	_% Depr.	Tot	tal				
1940 Base Cost	of Co	_% Depr.	Tot	tal	tion•			
REMARKS Average Year Year 90 \$ 4262	of Co	% Depr.	on Cor	nputa	tion:		2 9 1	
REMARKS 90 \$ 4262 Year 1964 \$ 4262	of Co	nstruction % X	on Cor	nputa Yea	tion:		2 9 1	7
1940 Base Cost	of Co	nstruction % X	on Cor	nputa Yea	tion:		2 9 1	93

TC-541 (M-20) (URBAN LAND CARD)

ASSESSED VALUE

230

TOTAL

1162

LaVerne Mathie Box 125 Park City Utah 84060

PC 722 Blk 78 HQC147

(Serial No.-Owner-Add.-Desc. of Property)

M113-558 OUT

85 ft front & rear X 62 ft back on Blk 78 MR Park City #88 Woodside Canyon. Also desc. as beg at pt on W line Sampson Ave. S 29°44' W 12.25 ft fr most E'ly cor Lot 20. Blk 77.

Millsite Reservation, th. S. 29°44' W 96.20 ft, N. 60° 16' W 75.0 ft, N 29°44' E 96.2 ft S 60°16' E. 75.0 ft to beg.

PARCEL NO. 851 462 FRONTAGE OR AREA PACTOR RATE