

# HISTORIC SITES INVENTORY HISTORIC SITE FORM

PARK CITY MUNICIPAL CORPORATION



## **IDENTIFICATION**

Property Name (if any): John and Mary Bircumshaw House

Address: 304 Grant Avenue

Date of Construction: c. 1905 City, County: Park City, Summit County, Utah

Architect/Builder, if known: unknown

Tax Number: PC-599

Current Owner: John E. Haney

Legal Description (include acreage): BEING ONE STORY HOUSE 1ST HOUSE S FROHIO ROW ON GRANT AVE & 1ST HOUSE NO OF HOUSE OF JOHN ANDERSON ALSO DESC AS LOT8 BLK 72 MILLSITE RESERVATION TO PARK CITY & ALSO BEG SW COR LOT 7 BLK 72 MSRUN TH N 24\*56' E 2.50 FT; N65\*04' E 49.39 FT TO E LINE LOT 7, TH S 19\*43' EALG SD E LINE 13.55 FT TO SE COR LOT 7; TH S 77\*55'40" W 49.39 FT TO BEG.IQC363-507 M41-274-276 1953-68 XWD-121 M221-236; 0.05 AC

#### STATUS / USE Original Use: single dwelling Current Use: single dwelling **Evaluation:** Property Type: National Register of Historic Places: ☐ Eligible Building ☐ Landmark Site Structure Ineligible Significant Site Site Listed, Date: ☐ Non Historic **DOCUMENTATION** Photographs: Research Sources: Tax Photos City/ County Histories Sanborn Maps Newspapers Prints: tax Card Other: Personal Interviews

Historic	Census Records	Park City Museun	n
DESCRIPTION			
Architectural Style: hall-parlor va	riation / vernacular style		
No. Stories: 1			
Number of Associated Structures	s: Accessory buildi	ng(s). #	Structure(s). #
Condition: Good	Fair	Poor	☐ Uninhabitable/Ruin
Location: Original location	on	original locat	tion:
Materials: (Describe the visible m	naterials)		
Exterior Walls: The exterior walls	are clad in asbestos shir	ngles and non-be	veled (drop-novelty) siding in some
areas where the shingles have be	een removed or failed. Th	ne full-span shed	roof porch is supported by
simple square posts and has a si	mple handrail		
Foundation: Tax cards indicate n	o foundation and there is	no evidence to s	suggest that the foundation has
been upgraded			
Roof: The gable roof form (cross-	-wing extending to the rea	ar) is sheathed in	asphalt shingles that show
signs of deterioration			
Windows/Doors: Windows appear	ır to be original wood dou	ıble-hung units, th	hough they are in poor condition.
Doors also appear to be the original	nal frame-and-panel doo	rs	
Additions: Major	Minor	None	
Alterations: Major	Minor	None	
Describe Additions/ Alterations (I	Dates):		
Essential Historic Form: Retai	ns	□Do	pes Not Retain

# NARRATIVE DESCRIPTION OF PROPERTY

(Briefly describe the property and its setting. Include a verbal description of the location; a general description of the property including the overall shape, number of stories, architectural style, materials, shape of roof; identify and describe any associated structures; identify any known exterior additions and/or alterations.)

304 Grant is a hall-parlor variant that has fallen into major disrepair. The hall-parlor house type was one of the main three house types built in Park City during the historic mining era. The gabled house is roofed with a mix of metal,

flat metal, and a shingle material. It was originally shingled, but was modified sometime after the 1995 tax photo. The house is clad in asbestos shingles, with the original drop novelty siding showing where the shingles have fallen off. The windows appear to be the original wood frame double-hung sashes, and the door also seems to be the original frame and panel. A rear addition was built since the original construction, sometime between the drawing of the 1941 Sanborn map and the 1971 tax card. Other small additions also appear to have been built throughout the lifetime of the house including the enclosing of part of the porch. The covered porch runs the full width of the front façade with simple wooden posts and railing. While the posts may be original, the railing was added sometime after the 1940s tax photo. There is no indication of any foundation on either the tax cards or in any images. The site is overgrown with vegetation and does not appear to be maintained. The majority of the house is in disrepair. Although the overall form remains legible, the cumulative formal and material changes have diminished its historic value.

### **SIGNIFICANCE**

Historic Fra:

Settlement & Mining Boom Era (1868-1893)

Mature Mining Era (1894-1930)

☐ Mining Decline & Emergence of Recreation Industry (1931-1962)

Narrative Statement of Significance:

(Briefly describe those characteristics by which this property may be considered historically significant.)

The house at 304 Grant Avenue was built between the 1900 and 1907 Sanborn maps of Park City, replacing a hall-parlor house that previously stood on the site.

While John and Mary Bircumshaw did not purchase the house until 1901, they were living there as renters by the 1900 census with their seven children. John Willard Bircumshaw was born in England in 1856, immigrating as a boy in 1864. The family moved to Park City when it was a nascent mining camp. Mary (nee White) was born in St. Louis, Missouri, in 1858, immigrating to Utah as a part of the James Wareham Company of Mormon pioneers in 1862. Notably, John and Mary were married in 1876 at the Salt Lake City Endowment House that formerly stood on Temple Square by Daniel H. Wells, a prominent Mormon and eventual apostle in the Church of Jesus Christ of Latter-Day Saints. John Bircumshaw was a butcher by trade and was the chief of the Park City volunteer fire department. They would have eight children before moving to Salt Lake City around 1920. John Bircumshaw died in that city in 1944, four years after Mary passed away.

Ray Bircumshaw, Mary and John's son, was residing in the house as of the 1920 census with wife Ella May. Ray was a miner who stayed in Park City after his parents moved to the Salt Lake Valley.

304 Grant seems to have been vacant for a time after the Bircumshaws moved on, as evidenced by delinquent taxes in the 1950s, a time when the population of Park City was dramatically shrinking. The house was purchased by current owner John Haney in 1982. It has fallen into disrepair and appears to be uninhabited.

### **REFERENCES**

Boutwell, John Mason and Lester Hood Woolsey. *Geology and Ore Deposits of the Park City District, Utah*. White Paper, Department of the Interior, United States Geological Survey. Washington: Government Printing Office, 1912.

Carter, Thomas and Peter Goss. *Utah's Historic Architecture, 1847-1940*. Salt Lake City: Center for Architectural Studies, Graduate School of Architecture, University of Utah and Utah State Historical Society, 1988.

Hampshire, David, Martha Sonntag Bradley and Allen Roberts. *A History of Summit County*. Coalville, UT: Summit County Commission, 1998.

National Register of Historic Places. Park City Main Street Historic District. Park City, Utah, National Register #79002511. Peterson, Marie Ross and Mary M. Pearson. *Echoes of Yesterday: Summit County Centennial History*. Salt Lake City: Daughters of Utah Pioneers, 1947.

Pieros, Rick. Park City: Past & Present. Park City: self-published, 2011.

Randall, Deborah Lyn. *Park City, Utah: An Architectural History of Mining Town Housing, 1869 to 1907.* Master of Arts thesis, University of Utah, 1985.

Ringholz, Raye Carleson. *Diggings and Doings in Park City: Revised and Enlarged*. Salt Lake City: Western Epics, 1972. Ringholz, Raye Carleson and Bea Kummer. *Walking Through Historic Park City*. Self-published, 1984.

Thompson, George A., and Fraser Buck. *Treasure Mountain Home: Park City Revisited*. Salt Lake City: Dream Garden Press, 1993.


#### **PHOTOS**

(Provide several clear historical and current photos of the property as well as locational maps indicating the location of the property in relation to streets or other widely recognized features.)


304 Grant Avenue, Park City, Summit County, Utah Intensive Level Survey—Biographical and Historical Research Materials



c. 1941 (Summit County)



Planning Department/ Park City Corporation

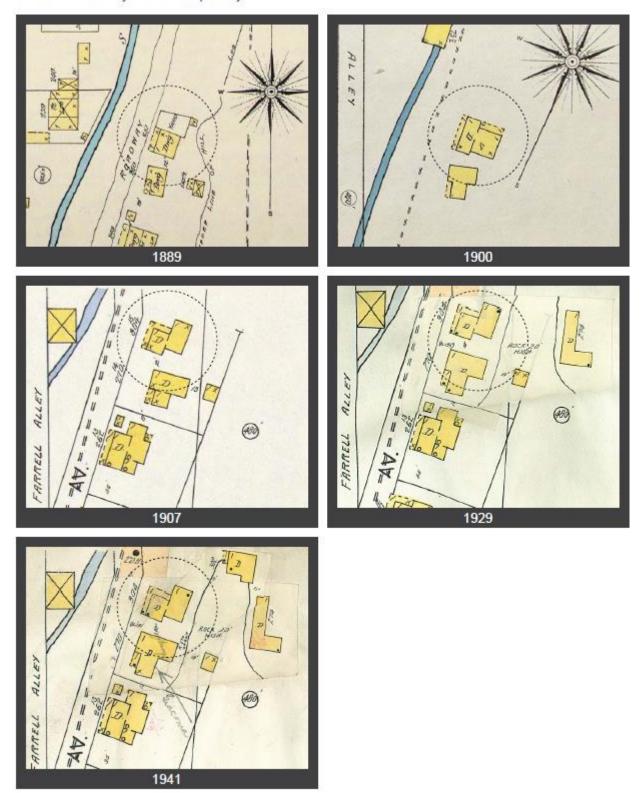


Planning Department/ Park City Corporation

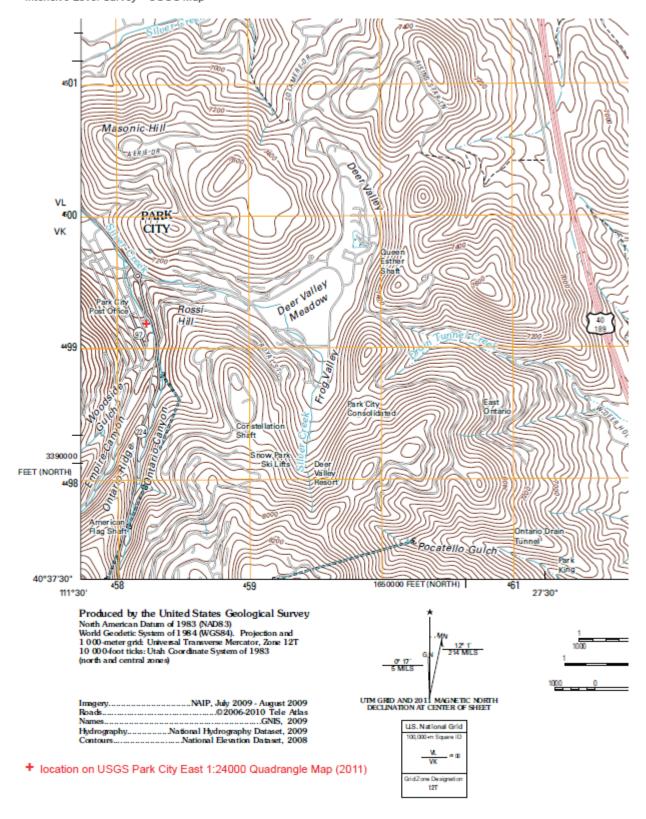


Planning Department/ Park City Corporation

304 Grant Avenue, Park City, Summit County, Utah Intensive Level Survey—Sanborn Map history



304 Grant Avenue, Park City, Summit County, Utah Intensive Level Survey—USGS Map



TITLE SEARCH FORM
[Obtain information from title abstract books at County Recorder's Office]

Tax Number: PC-599

Park City, UT

Address: 304 Grant Avenue

Current Owner: John E. Haney

(see historic site form for address) Address:

Legal Description (include acreage): PC BK 72 L8 (see historic site form for complete legal

description)

DOLLAR AMOUNT COMMENTS								[tax sale delinquent 1953-1957 ind.]		"All of Lot 8," etc.	"All of Lot 8," etc.			
TYPE OF DOLLAR TRANSACTION	Q.C.	O.C.	O.C.	O.C.	Q.C.	W.D.	W.D.	Q.C.D.	Order	W.D.	W.D.			
GRANTEE (BUYER)	John J. Woods	Frank Frates	Wm. Curtis	James H. McDonald	Mary J. Bircumshaw	Aivin L. & Margaret G. Young	Mary Giacoma	Joseph & Genevieve Giacoma	Estate: Robert T. Banks	Richard W. Gilmore	John E. Haney			
GRANTOR (SELLER)	David L. Wilson	John J. Woods	Frank Frates, et ux	Wm. Curtz & wife	James H. McDonald	Clifford L Snyder & Martin V. Motto	Alvin L. & Margaret G. Young	Summit County	District Court Summit County	Nettie A. Hanley (a.k.a. Davis)	Richard W. Gilmore			
TRANSACTION DATES	5/21/1886	10/22/1888	2/14/1891	12/10/1900	4/26/1901	4/26/1944	7/8/1946	7/30/1959	8/21/1972	12/23/1972	5/25/1982			

Researcher: John Ewanowski, CRSA Architecture

Date: 4/30/2014

F2, 20	2 - Remoded	PC-5	99		1 200
-	" - 600	Serial Nu	mber		Card Number
Owners		tie A. War	is		
Location	Lot 8	Blk. 72		Park	n.t.
Kind of	Bldg.	St. No.	30	4 0	12 4 12.
Class	2	_ Type 1 2 3 @ C	CATALON STORY		
Stories	Dimensions	1 1 1 1 1 1 1 1 1 1 1 1 1 1 1 1 1 1 1	actor		x/04,
_/	x x	782	The second secon	Totals	Total
	x x	102	\$	2607	\$
	x x				
Att. Gar.		lrWalls	CI		
	Description of	of Buildings	_ CI	411111	-
Foundation	98.91 - 200			Additions	Additions
Ext. Wall	s as la A	GoncS	ills		-
			M		
Dormore	Small sa	Mtl			
Bave Cm	-Small Med.	Large			
Porches	all Med	Large			
Rear	Front			186	
		@			-
Planters_					
		@			
Collan Dase.	Entry	@			
Bsmt. Gar.	t. — ¼ ⅓ ½ ¾ ¾	Full Floor			
Aut. D	Apt Rms	Fin. Rms			
Attic Room	s Fin.	Unfin			
	Class T	ubTrays		550	
Plumbing	Basin/Sin Wtr. SftrS	kToilet_	/	200	
	Dishwasher	Garbage Dies	•——		
Heat-Stove		HW Sthe E	1		2)
Oil (	Gas Coal Pi	neless P-3	lec.	NC	
Air Cond	- Full	Zone Radian	t		
Finish—Fir.	Hd. Wd.	Zone			
Floor-Fir.	Hd. Wd	ranel			
Cabinets _	/ Mantels.	Other		-	+
Tile Wells	450				
Storm Sash-	-Wood DS	CL 2 Floors _		7-	1
Awnings —	Metal	.; Metal D S.		30	
1950		Fiberglass			
					-
otal Addition	ne			- / /	
ear Built.	2-1	. 1		766	
ear Built Z	701 Avg. 1901	Replacement Co	st =	3373	
**	Age 2.	Obsolescence			
nf. by \ \ Nei	ner - Tenant ghbor - Record - Est.	Adj. Bld. Value			
(=,c;		Conv. Factor		X.47	//
	Replacement	Cost-1940 Base			
	Depreciation	Column D2 3 4 5	5 6		
41	1940 Base Cos	st, Less Depreciatio	n	5	
	om reverse side				
otal Value fro					
otal Value fro		Total Building Val	ue s		
	17 / - 1	Total Building Val			

-,									
							*1.		
· ×									
			- 1						
				111					
					1				
	12	6							
			14						
	28								Ш
			15						Ħ
				4					
	8								
	9 5		22	12					
	1	11	M	V					
SCALE:	62	11	22	A.					
ESIDENTIAL OUT I	BUILDINGS	Age	Size	Area	Fac- tor	Cost	Conv. Fac.	Adj. Cost	Depr Value
			x				.47		
			x		20		.47		
			x				.47	- 34	
							.47		
			х				.41		
No C			х				.47		
rage — Class			х				.47		ů.
// O Class Floor	Walls	s	x Roof		Do	oorsx 47%	.47		9
rage — Class rs Floor e x	Walls	3	x Roof		:	oors x 47%	.47		2
ráge — Class	Walls	s	x Roof Cost % Depr	Tot	: al	x 47%	.47		
rage — Class	Walls		Roof Cost % Depr	Tot	al	x 47%	.47		
rage — Class	Walls Age Cost x		Roof Cost % Depr	Tot	al	x 47%	.47 Nep		