

HISTORIC SITES INVENTORY HISTORIC SITE FORM

PARK CITY MUNICIPAL CORPORATION



IDENTIFICATION

Property Name (if any): House at 632 Deer Valley Loop Road

Address: 632 Deer Valley Loop Road

Date of Construction: c. 1900 City, County: Park City, Summit County, Utah

Architect/Builder, if known: unknown

Tax Number: PC-537

Current Owner: William T. and Juli M. Bertagnole (trustees)

Legal Description (include acreage): 11TH HOUSE S SIDE DEER VALLEY PARK CITY(#632 DEER VALLEY); ALSO DESC AS BEG S 42*52'44" E 1038.31 FT FROM E1/4 COR SEC 16 T2SR4E SLBM; TH S 76*43' E 116.60 FT; TH S 9*17' W 83.58 FT; TH S 80*29' W 129.40 FT; TH N 14*51' E 51.12 FT; TH N 10*39' E 82.35 FT TO BEG CONT 0.29 AC IMPROVEMENTS ONLY IQC652 M41-553 M157-388 M170-353 (REF:1207-493)1755-1955 (1758-1754) WILLIAM T BERTAGNOLE & JULI M BERTAGNOLE TRUSTEES OF THE JULI M BERTAGNOLE FAMILY TRUST 1755-1955;

STATUS / USE

Original Use: single dwelling	Current Use: single dwelling (not in use)	
Property Type:	National Register of Historic Places:	Evaluation:
Building	☐ Eligible	☐ Landmark Site
Structure	Ineligible	Significant Site
Site	☐ Listed, Date:	☐ Non Historic

DOCUMENTATION

Photographs:		Resea	rch Sources:				
☐ Tax Photos		San	born Maps	City	/ County Hist	ories	Newspapers
Prints:		tax tax	Card	Pers	sonal Interviev	WS	Other:
Historic		Cen	sus Records	Park	City Museur	n	
DESCRIPTION							
Architectural S	tyle: Rectangula	ar or "H	all-Parlor" Hou	se			
No. Stories: 1.	5						
Number of Ass	ociated Structu	res:	Accessory	building((s). #	Stru	ucture(s).#
Condition:	Good		Fair		Poor		☐ Uninhabitable/Ruin
Location:	Original loca	ation	☐ Moved (Da	te:	original loca	ition:)
Materials: (Des	scribe the visible	e materi	als)				
Exterior Walls:	Vertical woode	n board	s, wooden trim	n, decora	ative metal po	rch suppo	orts (no railings)
Foundation: No	ot visible and the	erefore i	its material car	not be v	rerified		
Roof: Undeterr	nined shingle m	aterial (asphalt?) with	metal ca	p endings ald	ong rooflin	ne edge
Windows/Door	s: Collaboration	of pictu	ure windows, a	luminum	single hung	windows,	and window openings
(windows miss	ing)						
Additions:	Major		Minor		None		
Alterations:	Major		Minor		None		
Describe Addit	ions/ Alterations	s (Dates	3):				
Essential Histo	ric Form: Re	tains				oes Not R	detain

NARRATIVE DESCRIPTION OF PROPERTY

(Briefly describe the property and its setting. Include a verbal description of the location; a general description of the property including the overall shape, number of stories, architectural style, materials, shape of roof; identify and describe any associated structures; identify any known exterior additions and/or alterations.)

632 Deer Valley Loop Road is a hall parlor type in poor condition. The hall-parlor type is one of the three main types of homes built during the historic Park City mining era. The original house, first shown in the 1907 Sanborn

Map, was added onto to the north to include the front porch before the 1929 Sanborn. The side gable roof is shingled with what may be asphalt shingles, but that is unverified. The vertical board siding is most likely not original, and the 1949 building card shows no side addition to the south, making this another alteration to the overall form. The window configuration is not typical of the mining era, and from the most recent pictures available, all of the windows have been boarded up or removed. The porch is covered by an extension of the roof supported by metal posts, with no railing present. The porch supports are likely a later addition to the house. Due to the incline of the site, the front of the house is raised above the ground level, and the porch is raised up, with wooden stairs leading up to it from the south. The foundation is covered by the siding and is therefore impossible to verify. The alterations to the home diminish the historic value of the house.

SIGNIFICANCE

Historic Era:	
Settlement & Mining Boom Era (1868-1893)	
Mature Mining Era (1894-1930)	
☐ Mining Decline & Emergence of Recreation Industry (1931-1962)	

Narrative Statement of Significance:

(Briefly describe those characteristics by which this property may be considered historically significant.)

Like many houses outside of the original Park City Townsite survey, fee simple ownership of this property has not occurred until recently. The mining companies owned this land into the 1970s, while improvements (the house itself) were transacted through quit claim deeds. In a sense, this was a form of leasehold on the house, although the property owners probably did not charge rent.

As a result of this nuanced ownership structure, property records are relatively vague. Property descriptions in Summit County title abstracts often link owners to the owners of adjacent properties or natural landmarks, rather than a metes-and-bounds legal description, making it difficult to discern early owners of the property. The earliest record on this house, known as the "11th house south side Deer Valley," is a 1954 quit-claim deed from Summit County to Clarence and Lola Jordan. The property had been sold for taxes following the death of owner Harold Johnson, who died May 26, 1943. Johnson was born in Lake View, Utah, on December 14, 1906. He married Lola Winterton in 1929, and the couple moved to Park City between 1930 and 1935.

Lola Jordan was Harold Johnson's widow. She evidently stayed in the house following his death, eventually owning it with second husband Clarence Jordan. Clarence, born in 1909, died on December 24, 1964. Lola died on April 24, 1980, at the age of sixty-eight. The Johnsons had sold the house in 1962 to Karl and Phyllis Gillett, who sold it to Harold and Hary Dudly in 1972.

Bill and Juli Bertagnole bought the house in 1980, and eventually purchased the land in 2013 from the BLM and Talisker, who owned the mineral rights. The house has been uninhabited for over a decade and was damaged by a 1999 fire.

REFERENCES

Boutwell, John Mason and Lester Hood Woolsey. *Geology and Ore Deposits of the Park City District, Utah*. White Paper, Department of the Interior, United States Geological Survey. Washington: Government Printing Office, 1912.

Carter, Thomas and Peter Goss. *Utah's Historic Architecture, 1847-1940.* Salt Lake City: Center for Architectural Studies, Graduate School of Architecture, University of Utah and Utah State Historical Society, 1988.

Hampshire, David, Martha Sonntag Bradley and Allen Roberts. *A History of Summit County*. Coalville, UT: Summit County Commission, 1998.

National Register of Historic Places. Park City Main Street Historic District. Park City, Utah, National Register #79002511.

Peterson, Marie Ross and Mary M. Pearson. *Echoes of Yesterday: Summit County Centennial History*. Salt Lake City: Daughters of Utah Pioneers, 1947.

Pieros, Rick. Park City: Past & Present. Park City: self-published, 2011.

Randall, Deborah Lyn. *Park City, Utah: An Architectural History of Mining Town Housing, 1869 to 1907*. Master of Arts thesis, University of Utah, 1985.

Ringholz, Raye Carleson. Diggings and Doings in Park City: Revised and Enlarged. Salt Lake City: Western Epics, 1972.

Ringholz, Raye Carleson and Bea Kummer. Walking Through Historic Park City. Self-published, 1984.

Thompson, George A., and Fraser Buck. *Treasure Mountain Home: Park City Revisited*. Salt Lake City: Dream Garden Press, 1993.

PHOTOS

(Provide several clear historical and current photos of the property as well as locational maps indicating the location of the property in relation to streets or other widely recognized features.)

















632 Deer Valley Loop Road. West elevation. November 2013.



 $632\ Deer\ Valley\ Loop\ Road.\ Northwest\ oblique.\ November\ 2013.$



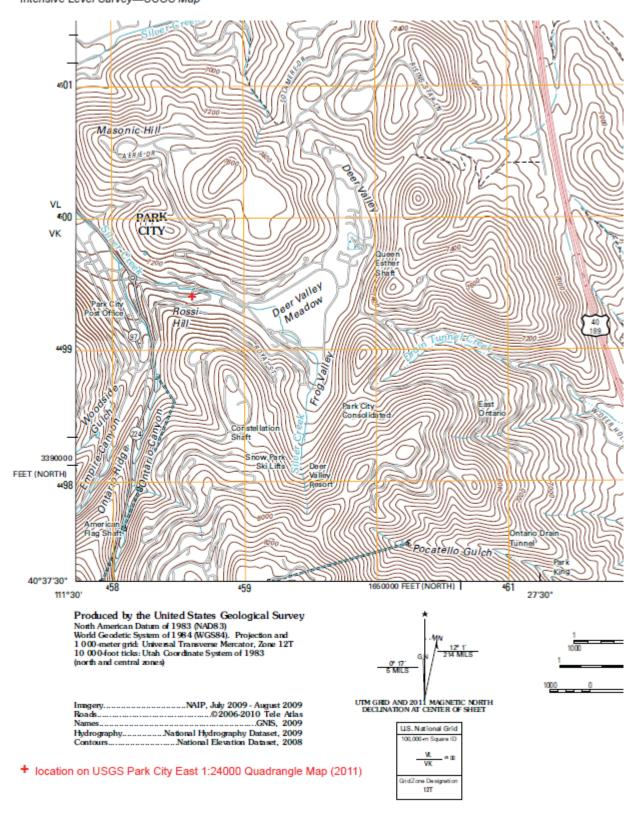
 $632\ Deer\ Valley\ Loop\ Road.\ Northeast\ oblique.\ November\ 2013.$

632 Deer Valley Loop, Park City, Summit County, Utah Intensive Level Survey—Sanborn Map history





632 Deer Valley Loop, Park City, Summit County, Utah Intensive Level Survey—USGS Map



TITLE SEARCH FORM

[Obtain information from title abstract books at County Recorder's Office]

Tax Number: PC-537

Address: 632 Deer Valley Loop Road City: Park City, UT

Current Owner: William T. and Juli M. Bertagnole Address: (see historic site form for address)

Tax Number: Pc-537 Legal Description (include acreage):

age): 11th House S Side Deer Valley Park City (see historic site form for complete legal description)

TRANSACTION DATES	GRANTOR (SELLER)	GRANTEE (BUYER)	TYPE OF DOLLAR TRANSACTION AMOUNT	DOLLAR AMOUNT	COMMENTS
	Land:				
6/17/1903	United States	Henry Newell	Patent		[Assignee of Alf. B. Mulhall]
5/6/1903	Henry Newell	Alfred B. Mulhall	O.C.		
5/11/1903	A.B. Mulhall	Daly West M Co	Q.C.		
9/1/1926	Park City Mg. & Smelt. Co.	Park Utah Con. Mines Co.	peeq		
6/8/1953	Park Utah Consolidated Mines Co.	United Park City Mines Co.	Deed & Convey.		
10/11/1975	United Park City Mines Co.	Greater Park City Co.	Sp. W.D.		[approx. NW 1/4 SW 1/4 Sec 15 T2S R4E]
10/14/1975	Greater Park City Co.	Royal Street Land Co.	Sp. W.D.		[approx. NW 1/4 SW 1/4 Sec 15 T2S R4E]
10/4/2006	William Bertagnole	United Park City Mines Co.	Lis Pendens		
5/2/2013	United States (BLM)	William T. & Juli M. Bertagnole	Patent		
	Improvements:				
	early history is vague in	Summit Co. abstracts			
4/6/1954	Summit County	Clarence R. & Lola Jordan	Q.C.D.		[1944 tax sale, in name of Harold Johnson]
3/28/1962	Clarence & Lola Jordan	Karl & Phyllis Gillett	Q.C.D.		
9/29/1972	Karl & Phyllis Gillett	Harold E. & Mary Dudley	Q.C.D.		

Date: 9/21/2015

PARK FLOAT

Obituaries

James Garland Woolsey.

James Garland Woolsey,
32. died April 25, 1980, in a
Salt Lake City hospital.
Born Aug. 12, 1947, St.
Louis, Mo., to Dr. Carl T. and
Connie Mortensen Woolsey.
Married Cheryl Psay, Aug. 2,
1975, Salt Lake City 1975, Salt Lake City. Later divorced. Graduate of East High School, Westminster College and the University of Utah. Social worker at University Medical Center in physical and rehabilitative medicine. Member, Wasatch Presbyterian Church. -

Survivors: son, Adam James, Salt Lake City; his father and stepmother. Dr and Mrs. Carl T. Woolsey. Park City; two brothers, Dr. Carl T. Jr. and William C., and his grandmother, Mrs. Ray T. Woolsey, all of Salt Lake City.

Funeral services Tuesday noon at Wasatch Presbyterian Church, 6126-1700 East. Family suggests friends make contributions to Woolsey Memorial Fund, School of Social Work, University of Utah, in his name. Interment, Wasatch Lawn Memorial Park.

Lola May Jordan Lola May Jordan, 68, died April 24, 1980, at home.

Born March 23, 1912, in Charleston, Utah, to Hyrum and Margaret Thompson Win-retton: Married Harold John-son. He died May 26, 1943. Married Clarence Ray Jordan. He died Dec. 24, 1964. Member, LDS Church.

Survivors: children, Mrs. Jim (Yvonne) Murnin, and Mrs. Michael (Carol) Weaver, both Park City; Arlen J. Johnson, Midvale; Barbara Hartwell, Raymond Dale Jordan, both Salt Lake City; Mrs. Howard (Marlene) Miller, ·Taylorsville: 21 grandchildren: six great-grandchildren; brothers and sisters. Darwin and Max Winterton, both California; Mrs. Thelma Pennel, Colorado; Mrs. Zella Peterson, Mrs. Lucille Bircumshaw, both California; Mrs. Vilda Green, Midvale Mrs. LaPrele Hamilton, Park

Funeral services were Saturday at Park City Olpin Funeral Home. Burial at Park City Cemetery.

Park Record, date

Owner's Name			
Owner's Address			
Location	20 Sec.	-	
Kind of Building	Street No		
	-4 Cost \$_	Astual	X9
Stories Dimensions Cu. Ft.	Sq. Ft.	Actual Factor	Totals
/ x x	677	- 1	1 /33
x x	-	\$	\$
x / x			8
No. of Rooms Condition	1-AIR		
Description of Building	Add	Deduct	
Foundation Stone Conc. None	1	10 H	
Ext. Walls BRICK TEX			
Insulated-Floors Walls Cles			
Roof-Type GAB Mat. TAT SH6	-		
Dormers—Small Med Lg.			
Bays—Small Med. Lg.	7		
Porches Front 112 1/0	10.		
Rear@			
Cellar Basm't 1/4 1/4 1/4 1/4 full-floor 1/127		$\overline{}$	
Basement Apts.—Rooms Fin.		_	
Attic Rooms Fin Unfin.	-		
Plumbing Basin Sink Toilet Urls Ftns Shr.	120		
Dishwasher Garbage Disp. Heat—Stove H. A. Steam S. Blr.			
Oil Gas Coal			
Air Conditioned Incinerators	-		
Radiant—Pipeless	-		
Finish— Hd. Wd Floors— Hd. Wd Fir. Conc.			
Cabinets Mantels			
Tile— { WallsWainscot			
Lighting—Lamp Drops Fix.	-		
WOOD LINED.		100	
	-		
	. 0	- 1	1001
Total Additions and Deductions	90	204	1331
Net Additions or Deductions	2	190.	- 6
Age Yrs. by Est. REPRODUCTION Owner Tenant Neighbory Records Reproduction Val.	50/	4× % 8	1325
	leling Inc.		
Garage—S 8CDepr. 2% 3% Obsole	scence		
CarsWallsOut B	lldgs		
Roof Size x Age	0.171-7.7		
Floor Cost Depreciated	Value Gara	ge\$.	
Romarks AV. AGE 37 VRS KecelDED Total B	Building Val	ue\$	

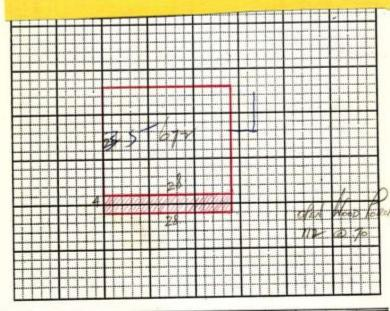
RECORD OF ASSESSMENT OF IMPROVEMENTS

Summit COUNTY SERIAL NO.

OWNER'S NAME Johnson, Harold

OWNER'S ADDRESS Park City

LOCATION 11th House S. Side of Deer Valley

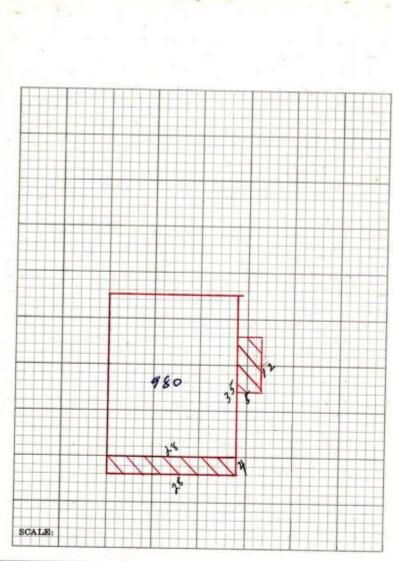


OUT BUILDINGS	Age	Size	Area	Fac- tor	Cost	Depr. Value
		×				
		x				
		x				
		×				
		x				
		x				
		x				
		x				
		x				
		x	1			
		x				
		×				
*		x				
		×				
		x				
		x				
-		×		N. L.		

Form T. C. 74 State of Utah State Tax Commission

Se	rial No	2007		_
AND CO.				
ind of Bldg. RES	MEAN.	623 Da	er Val	ev
		Cost \$ 13		X 100 %
tories Dimensions	Cu. Ft.	Sq. Ft.	Factor	Totals
	Cu. Ft.	-	-	1383
, x x	-	672		7000
x x x				
	irWalls	Cl	-	
Description		- 1	Additions	
1.1. 0.	come Brick	None _		
walls Boicker	do Sid			2
nsulation-FloorsW	alls Clgs.	-/-		1
toof Type Fab		/		N
William Printing	d Larg	te /		N.
Bays — Small Med.		0/9	90	
orches - Front	117	4	,	2
lear	1	6		No.
Porch	My. Rail			
Metal Awnings		a	= - 40-5-	
Planters		6		
Cellar-Bsmt. — ¼ ¼ ½ % 9	Full Floor			10
Bsmt. Apt Rooms I				111
Attic Rooms Fin.	ynfin			
(Class	TubT	rays		1
Plumbing Basin Wtr. Sftr	Sink T			
Dishwasher	Garbage I	Disp.	350	
Built-in-Appliances	/			To the
Heat-Stove H.A				3
Oil Gas Coal _				0
Air Cond.				2
Finish- Fir	Wd			08
Floor-Fir Hd. W		ber		13
CabinetsMantel				
Tile - WallsWain				1
Storm Sash— Wood D. =	S; Metal D	- 8.		1
			440	440
Year Built Avg	Corre	nt Value	- Lois	\$ 1123
Year Built Ave Ave Gan 1949- 45 Age	The second second	aission Adj.	7	
Inf. by Owner - Tenant -		Bldg. Value		
(Neignbor - Record	Depri	Col. 1 2 3 4 5		\$ 602
Remodel Year EstCo	epr. 2% 3% Ca	nt Value Minus		1 600
	- Walls			
Size- x Ag			_x 9	6
Other	-			
		Total Building	Value	8
	6 - 195			

				Pc 5	37 Number			Care	OF
Owners N	ame								
Location -		0							
Kind of I	Bldg.	Res		St.	No. 6	33	Der	a l	Valley
Class	2		Ty	po 1603 4	. Cost &_				x 100
Stories	Dimen	sions	1	Sq. Ft.	Factor	T_	Totals	T	Totals
1	x	x	-	780		s	2788		
	x	x						1	
	x	x							
Att. Gar	-C.P	х	Flr.	Walls	Cl				
	De	scriptio	n of Bu	ildings			Additions		Additions
Foundation	-Stone	BrK	Cone		Sille			П	
Ext. Walls	Be	K-T+	×		(A)			\Box	
Roof Type				il Pal				\forall	
Dormers-								Н	
Bays-Smi				200	te			\Box	
Porches-1					. 71	-	84	\Box	
Rear	10111			60	0.10	2	60	†	
Porch							- 40	+	
Planters_								†	
Ext. Base.					- @	-		$^{+}$	
Cellar-Bam	2000							+	
Bsmt. Gar.		3 72 73	74 Fui	r	100r	\neg		\forall	
Basement-			ess i	10 W	2617	\neg		\forall	
Attic Room									
		1		1				+	
Plumbing	Rasin	i	Tub.	1 7	Trays			П	
Plumbing	Wtr. S	ftr.	Shr.	St.	O.T.				
	Dishwa	sher_		Garbage	Disp		550		
Heat-Stove	XH.A.	FA	н	VStkr	Elec.			П	
					adiant_				
Air Cond.									
Finish—Fir	_/_	Hd. W	d	Pan	el		- 50		
Floor-Fir.	V	Hd. W	'd	Othe	r.				
Cabinets _	1	Man	tels.						
Tile-Walls					loors				
Storm Sash					W. P. C. C.				
Awnings -				liberglass					
	-			iner ginas				\Box	
				- 3					
						7			
Total Additi	ons						694		
Year Built			.10		3.200	+		-	
		2000		Replacen		-	3482		
No AVE		-	2.	Obsoleso		+		-	
Inf. by	wner Te	nant Record	- Est	Adj. Bld		+		-	
(-		circ Order	District Co.	Conv. Fa		+	x.47	-	
				Cost—1940	-	+		+	
				DANS CLASS OF THE	23456	1		1	
			•	, Less Der	reciation	-		_	
Total Value	from reve	erse side						_	
			T	otal Build	ling Value	8			



RESIDENTIAL OUT BUILDINGS	Age	Size	Area	Fac- tor	Cost	Conv. Fac.	Adj. Cost	Depr. Value
		x				.47		
		×	-			.47		
		x	1			.47		-
		x				.47		
	-	x				.47		
		х				.47		
Wall	s	Roo	f	D	oors _		-	
Cars Floor Walk Size x Age x 1940 Base Cost x		Cost			x 47 %			
X Age X Age X Age X X X X X X X X X	_	Cost		_	x 47 %			
x Age x 1940 Base Cost x	_	Cost % Depr.		_	x 47 %			
x Age x 1940 Base Cost x	_	Cost % Depr.		_	x 47 %			
X	_	Cost % Depr.		_	x 47 %			