

HISTORIC SITES INVENTORY HISTORIC SITE FORM

PARK CITY MUNICIPAL CORPORATION



IDENTIFICATION

Property Name (if any): House at 560 Deer Valley Drive

Address: 560 Deer Valley Drive

Date of Construction: c. 1914 City, County: Park City, Summit County, Utah

Architect/Builder, if known: unknown Tax Number: PC-553

Current Owner: Michael and Robert D. Carnahan (jt.)

Legal Description (include acreage): BEG AT A PT ON A EXISTING FENCELINE, SDPT BEING S 0*30'11" W 511.70 FT ALG THE SEC LINE, & E 402.97 FT FR THE E 1/4 COROF SEC 16,T2SR4E,SLBM, SD PT ALSO BEING ON THE S'LY R/W LINE OF DEER VALLEY ROAD TH S 8*16'W 82.79 FT ALG SD FENCE LINE;

TH N 81*44' W 66.60 FT M/L TO THE E'LYLINE OF THE PROPERTY DESC IN THE QCD-425-483 RECORDS IN SUMMIT COUNTY; THN 7*31'48" E 78.42 FT TO THE S R/W LINE OF SD DEER VALLEY ROAD TO A PT ON A 988.405 FT RAD CUR TO THE RIGHT (CHORD BEARS S 85*53'58" E 29.44 FT); TH E'LYALG THE ARC OF SD CUR 29.44 FT TO THE PTOF TANGENCY OF SD CUR; TH S 85*02'26" E17.83 FT TO A PT OF CURVATURE OF A 7411.71 FT RAD CUR TO THE LEFT (CHORDBEARS S 85*06'41" E 20.48 FT); TH E'LY ALG THE ARC OF SD CUR 20.48 FT TO THE PT OF BEG CONT 0.12 ACRES 255-729 468-230

611-737 2110-1599

STATUS / USF

<u> </u>		
Original Use: single dwelling	Current Use: single dwelling	
Property Type:	National Register of Historic Places:	Evaluation:
Building	Eligible	☐ Landmark Site
Structure	Ineligible	Significant Site
Site	Listed, Date:	☐ Non Historic

DOCUMENTATION

Photographs:	Rese	earch Sources:			
☐ Tax Photos	■ S	anborn Maps	City/ County H	istories	Newspapers
Prints:	■ ta	x Card	Personal Interv	iews	Other:
Historic		ensus Records	☐ Park City Muse	eum	
DESCRIPTION	N				
Architectural S	Style: Hipped Roof/ Py	ramid House			
No. Stories: 1					
Number of Ass	sociated Structures:	Accessory	building(s).#	Stru	ucture(s). #
Condition:	Good	Fair	Poor	Unii	nhabitable/Ruin
Location:	Original location	☐ Moved (Da	te: ,original lo	cation:)
Materials: (De	scribe the visible mat	erials)			
Exterior Walls:	: Colored aluminum s	iding with raw wo	od trim for porch s	upports and	railings
Foundation: N	ot appropriately visibl	e and therefore it	s material cannot b	e verified	
Roof: Not app	ropriately visible on al	I sides except fro	nt porch façade wh	ich appears	a corrugated metal.
Indication of c	entral chimney appar	ent but not visible	enough to deciphe	er materials	
Windows/Doo	rs: Raw wood casing	surrounding doub	ole-hung windows c	of undetermi	ned material. View of doors
obstructed bu	t appears to be match	ning raw wood ma	aterial of porch		
Additions:	Major	Minor	None		
Alterations:	Major	Minor	None		
Describe Addi	itions/ Alterations (Da	tes):			
Essential Histo	oric Form: Retains			Does Not R	etain

NARRATIVE DESCRIPTION OF PROPERTY

(Briefly describe the property and its setting. Include a verbal description of the location; a general description of the property including the overall shape, number of stories, architectural style, materials, shape of roof; identify and describe any associated structures; identify any known exterior additions and/or alterations.)

560 Deer Valley Drive is a pyramid type house with only minor modifications made to the overall form. The pyramid house is the most recent of the three common types of homes built during the historic mining era. Up until at least the 1929 Sanborn map drawing, it was a simple square building, and the first documentation of a modification is in the 1949 tax card drawing, where a front and back porch is shown. The front porch was centered on the house, but did not stretch the full length of the front façade until after the 1968 tax card was drawn and before the 1995 tax photo was taken. The current aluminum siding does not reflect the Park City mining era, and was certainly installed sometime after the original construction but after the 1948 tax card description, which describes the siding as "Bricktex". The hip roof was originally a shingled material, but has since been changed to the current corrugated metal roof between the 1995 and 2006 photos. A concrete retaining wall stands near the sidewalk edge. There is unpainted wood trim on the cladding, windows, and doors, along with the posts and railing supporting the porch. Thought the original form is still evident, the material modifications, as well as the modifications made to the site have diminished the historical value of the home.

SIGNIFICANCE

Historic Era:	
Settlement & Mining Boom Era (1868-1893)	
Mature Mining Era (1894-1930)	
☐ Mining Decline & Emergence of Recreation Industry (1931-1962)	

Narrative Statement of Significance:

(Briefly describe those characteristics by which this property may be considered historically significant.)

Early census records do not identify all area homes by their modern address, and this lot and the surrounding land were leasehold arrangements made with the landlord mining companies. These factors combined make it very difficult to determine the early owners and a possible construction date for the house at 560 Deer Valley Drive. The first fee simple personal owners of the property were Neil and Deloris Clegg, who purchased the real estate in 1977. Previously, the land was owned by one of the many Park City mining companies, which were consolidated into the Park Utah Consolidated Mines Company in 1925. This company became the United Park City Mines Company in 1953. In 1975, as real estate was becoming lucrative with the growth of the ski-tourism industry, Greater Park City Company, a developer, bought a large chunk of United Park City's land holdings.

While the precise early owners are not known, this part of town was located close to Main Street and many residents supported the mining industry by working at the downtown mills. This house was built during the mining period in a type and style of other mining cabins and would be contributing to the Mining Boom Era Residences

Thematic District if not for the alterations and material changes that have occurred since its initial construction. Therefore, it is a contributing building to the Park City historic sites inventory but is not eligible for state or national listing at this time.

REFERENCES

Boutwell, John Mason and Lester Hood Woolsey. *Geology and Ore Deposits of the Park City District, Utah*. White Paper, Department of the Interior, United States Geological Survey. Washington: Government Printing Office, 1912.

Carter, Thomas and Peter Goss. *Utah's Historic Architecture, 1847-1940.* Salt Lake City: Center for Architectural Studies, Graduate School of Architecture, University of Utah and Utah State Historical Society, 1988.

Hampshire, David, Martha Sonntag Bradley and Allen Roberts. *A History of Summit County*. Coalville, UT: Summit County Commission, 1998.

National Register of Historic Places. Park City Main Street Historic District. Park City, Utah, National Register #79002511. Peterson, Marie Ross and Mary M. Pearson. *Echoes of Yesterday: Summit County Centennial History*. Salt Lake City: Daughters of Utah Pioneers, 1947.

Pieros, Rick. Park City: Past & Present. Park City: self-published, 2011.

Randall, Deborah Lyn. *Park City, Utah: An Architectural History of Mining Town Housing, 1869 to 1907.* Master of Arts thesis, University of Utah, 1985.

Ringholz, Raye Carleson. Diggings and Doings in Park City: Revised and Enlarged. Salt Lake City: Western Epics, 1972.

Ringholz, Raye Carleson and Bea Kummer. Walking Through Historic Park City. Self-published, 1984.

Thompson, George A., and Fraser Buck. *Treasure Mountain Home: Park City Revisited*. Salt Lake City: Dream Garden Press, 1993.

(Provide several clear historical and current photos of the property as well as locational maps indicating the location of the property in relation to streets or other widely recognized features.)







560 Deer Valley Drive. Northeast oblique. November 2013.

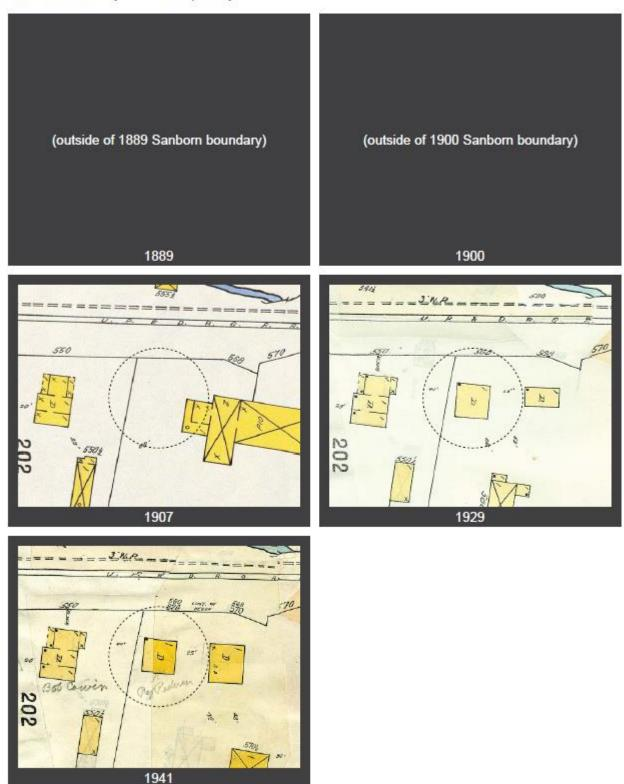


560 Deer Valley Drive. East elevation. November 2013.

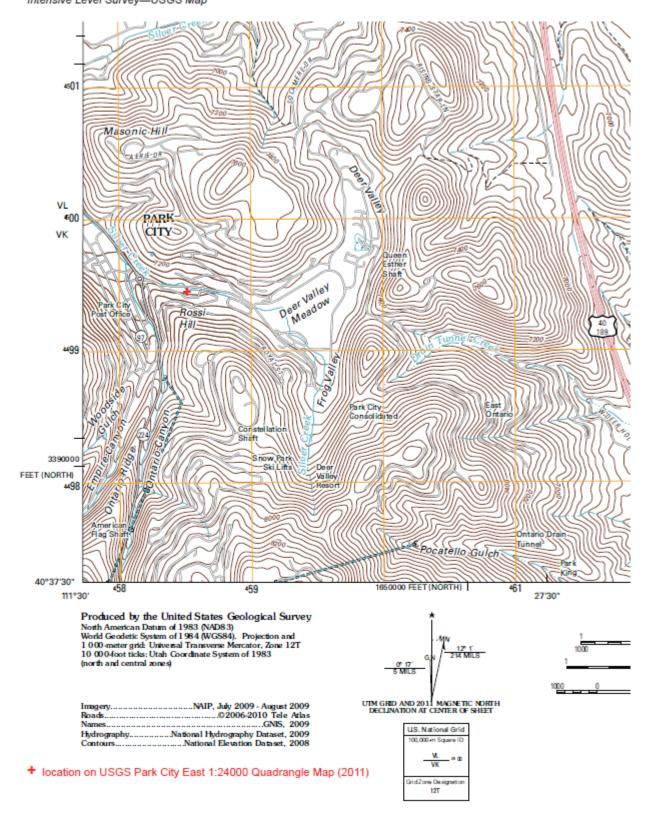


 $560\ Deer\ Valley\ Drive.\ Northwest\ oblique.\ November\ 2013.$

560 Deer Valley Drive, Park City, Summit County, Utah Intensive Level Survey—Sanborn Map history



560 Deer Valley Drive, Park City, Summit County, Utah Intensive Level Survey—USGS Map



TITLE SEARCH FORM
[Obtain information from title abstract books at County Recorder's Office]

Tax Number: PC-553

Address: 560 Deer Valley Drive Park City, UT

Current Owner: Michael and Robert D. Carnahan (it.) (see historic site form for address) Address:

parcel in NW1/4 SW1/4 Section 15 (see historic site Legal Description (include acreage):

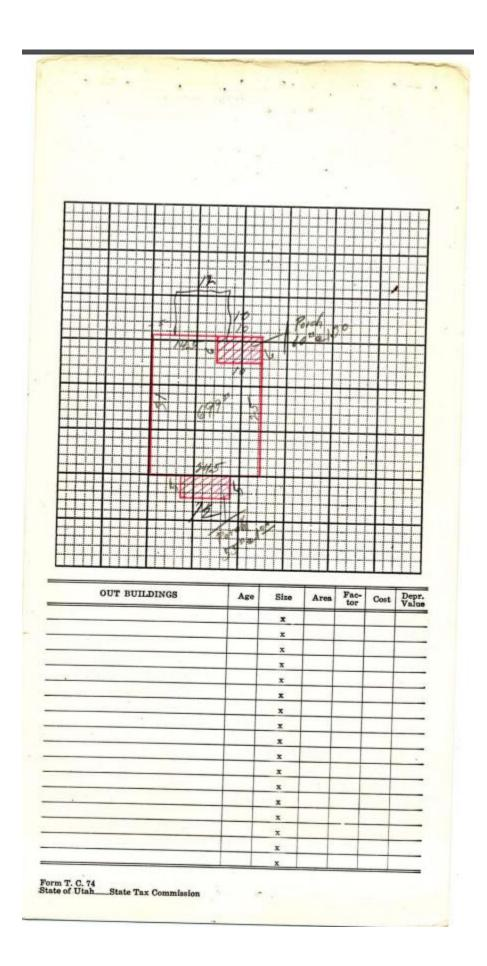
form for complete legal description)

TRANSACTION DATES	GRANTOR (SELLER)	GRANTEE (BUYER)	TYPE OF DOLLAR TRANSACTION AMOUNT	DOLLAR AMOUNT	COMMENTS
_	[mining company land, but	not clear which company]			
	Park Ut. Con. Mines Co.	United Park City Mines Co.	Conveyance		
	United Park City Mines Co.	Greater Park City Co.	Sp. W.D.		
	Greater Park City Co.	Royal Street Land Co.	Sp. W.D.		
	Royal Street Land Co.	Neil J. & Deloris Clegg	Sp. W.D.		[including land to the south, now
	Neil J. & Deloris Clegg	W. Frederick Marshall	Sp. W.D.		Deer Valley Loop Condo.]
	W. Frederick Marshall	Breckenridge Resort Equities Corp	W.D.		
	Breckenridge Resort Equities Corp	First Interstate Bank of Utah	Trustee's Deed		
	First Interstate Bank of Utah	Daniel Trimper IV	W.D.		
	Daniel Trimper IV	Michael Carnahan	W.D.		
	Michael Carnahan	Michael & Robert D. Carnahan	W.D.		

Researcher: John Ewanowski, CRSA Architecture

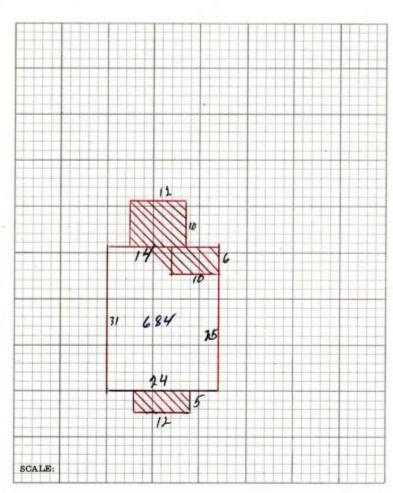
Date: 9/9/2015

Owner's Add	ress				-
Location	In Res				
Kind of Build	7		street No		
Stories Stories	Class	Type 1-2-8	_	Actual	X_%
Stories	Dimensions	Cu. Ft.	Sq. Ft.	Factor	Totals
_/	х х	-	677	\$	8 1406
	x x	-	-	\$	\$
	x x			\$	
No. of Room			-		-
7777 4	Description of Buildin	ng	Add	Deduct	
Foundation-	StoneConc	None		///	10
Ext. Walls_	DATE OF STREET				7
Insulat	ed-FloorsWalls		-		0.0
Roof-Type_	/	to buthe			10
100000000000000000000000000000000000000	nallMed	-3.51			1
	Med. —	I.e. / **			
Porches-Fro	101		20		0
			35		1
	't—¼ ¼ ¼ % ¼ f		20		1
115	ts.—Rooms Fin.				0
Attic Rooma	Fin_Un				1
		/ Toilet /	0.11		
Heat_Store	DishwasherGarbag	re Disp.	245		1.
Oil	GasC	Coal			1
Air (ConditionedInc	inerators		-	3
	ant—Pipeless			-	3
Finish— {Fi	. Wd. Floors-	Hd. Wd.			8
Cabinets	Mantels	(Cone			8
(Wa)		100			5
Tile— { Floo	-11.	cou			000
Lighting—La	/	Fix.			13
141 31 /	med- 4 = 20	44		20	1
Storaholin-					
Total Ad	ditions and Deduction	18	4/3	191	1406
Net Additions	or Deductions		-/9/		+ 222
	(Est. REI	PRODUCTION	VALUE		1628
Age 35 Yrs. b	Owner	or. 1-2-3-4-5-6	48/52	% \$	allere of the
	Neighbors	production Val. I	finus Depr.		847
Remodeled	Est. Cost		ling Inc.	% \$_	
Garage—S 8_	CDepr. 2%				
	_Walls	Out B	dgs		
Roof	Size_x_Ag	e			
Ploor	Cost	Depreciated '	Value Garag	e\$_	
Remarks 27	- Ave Use [- 194]	Total B	uilding Valu	\$_	
		O Charles		-	



	Se	rial No.	531		
					-
	Hous		, n	0 V	111.
Location	P-2				
	Bldg. RES		560	1 -	
Stories _	Dimensions	Type 1 2 3 4.	_	1	x%
Stories		Cu. Ft.	Sq. Ft.	Factor	Totals
23	x x		699		1451
-	x x			-	
Gar. C	x x	W-II-	01	+	
Gar.—Co	Description o		CI		
Foundati	ion—Stone		None -	Additions	
	110 Brickter				
	n-FloorsWa		() () () () () () () () () ()		
	pe Hip	and the same of th			
	-Small Med				
Bays -S	SmallMed	Lance		20,4000	
Porches-	-Front	55 1	60	33	
		60		36	
Porch _	-		a		
Metal Av	wnings	_Mtl. Rail =			
	t Entr				
Planters		1	2		ľ
Cellar-Ba	smt ¼ ¼ ½ % %	Full Floor_			
Bsmt. Ap	ptRooms Fir	Unfin			1
Attie Roc	oms Fin	Unfin			
	Class/_ To	tb_/_Tra	ys	Carlos Constant	
Plumbing	Basin Si Wtr. Sftr	rkToil	let /	315	
	Dishwasher	Shr. St	O.T. =		
Built-in-	Appliances	Gardage Dis	D		
	ove H.Aste	am Stkr.	Rie		
	Gas Coal				
Air Cond	The second secon	**************************************			
Finish-	Fir Hd. We	d			
Floor- F		Other			
Cabinets	Mantels _				
Tile - Wa	allsWainsec	t Floor	15		
	sh-Wood D. S.			60	
-					
Total Add	litions		18	444	
Year Buil	tAvg.	7./ Current	Value		11895
aveage	1949_31 Age	Commissi		%	Manches Manch
Inf. by	Owner - Tenant - Neighbor - Record - E		ig. Value	./2	
22mm2024	Year Est. Cost	Depr. Co.	l. (1) 2 3 4 5 6 Value Minus I		\$ 415
	Class Depr.		t — Factor _	Aepr.	\$ 7 / 0
	Floor W				
	x Age			CARLES CO.	
Other				~	
531/1/15 = 40		Te	otal Building	Value	
	5 16	The state of the s			1 5 75
Appraised	5-16-	19> 8	Ву / 20	12	

-	-		553 Number		OF
Owners N	Name				5852 10.000 No. 1000 N
Location .					
Kind of I	Bldg Res				ber Ave
Stories	Dimensions	Type 1 2/5/	4. Cost \$		x/00
-		eq. Pt.	Factor	Totals	Totale
-/	x x	684		: 3138	8
	15555	_	-		_
Att. Gor.	X X	N1 21 11	_		
Terri Gari		of Buildings	Cl	_	
-				Additions	Additions
	n—Stone		_Sills_X	6	
Ext. Walls	AL WAN	510	(A)		
Roof Type	mp_	Mtl A	7	_	
	Oman, me	d- Lar	re	-	
Bays-Sma	all Med _	Large _			
Porches-I	Pront	6	20 /2	75	
Rear		180	0/5	270	
Porch			_ @	- 45439	
Planters_					
Ext. Base.	Entry				
Cellar-Bami	14 14 14 16 1	Full	Corl		
Bamt. Gar.					
Basement-A	pt Rms.	Fin Re	10		
Attic Room	- ***	122			
	1 Class /	- 1	4		
20000	Basin/ S Wtr. Sftr.	link / To	ilet /		11
Plumbing	Wtr. Sftr.	Shr. St.	O.T		
	Dishwasher	Garbage I	Disp	550	
Heat-Stove	H.A FA _	_HWStkr	Elec		
Oil (Gas Conl	Pipeless X R	adiant	156	
	- Full				
	Hd. Wd.			1 2	
Floor-Fir.	Hd. Wd	Other			
Cabinets _	/ Mantel				
	Wainse				
Storm Sash-	-Wood D S	. 455 p	7.0	60	-
Awnings —	Metal	metal D	£8	60	-
	metali	Fibergians .			_
					-
					-
Potal Additio	20				-
				1/11	
fear Built. 4	Avg. 1/	916 Replaceme	ent Cost	4249	
	Age 2.	Obsolesce	nce		
nf. b JOw	Tenant -	Adj. Bld.	Value	Low second	
(146	ighbor - Record - I	Conv. Fac	tor	x.47	
	Replacem	ent Cost-1940	Вязе		
		ion Column D2			
		Cost, Less Depr			
otal Value fi	rom reverse side	- 751			
		Total Buildin	ve Velue		-
	12- 5		By	8	wint



RESIDENTIAL OUT BUILDINGS	Age	Size	Area	Fac- tor	Cost	Conv. Fac.	Adj. Cost	Depr. Value
		x				.47		
		x				.47		
		x				.47		
		x				.47		
		x	-	-		.47		
		x				.47		
Cars Floor Wal Size x Age								
Size x Age		Cost		- 3	x 47%		_	
1940 Base Cost				6.3				
Average Year	of Con	structi	on Con	iputa	tion:			
REMARKS 14 4095	96	% X	52	Year	r = .	4	9 9	-
			-	_				
Year .196 5 156	4	- % X	*************	Yea:	r = .		04	

TC-74 REV. 61