



IDENTIFICATION

Property Name (if any): House at 732 Crescent Tram Address: 732 Crescent Tram Date of Construction: c. 1904 City, County: Park City, Summit County, Utah Architect/Builder, if known: unknown Tax Number: PC-338-B Current Owner: Old Town Lands LLC Legal Description (include acreage): BEG AT A PT WH IS N 89*56'24" E 385.96 FT; S 27*00'12" E 15.89 FT & S 42*57'14" E 3.40 FT M/L FROM THE CENTER OF SEC 16T2SR4E SLBM; ALSO BEING S 78*05'18" E 426.39 FT M/L FROM A PARK CITY MONUMENTAT THE INT/SEC OF LOWELL AVE & SHEPARD ST & RUN TH S 42*57'14" E 23.77 FT; TH S 22*51'01" E 7.57 FT; TH S 22*52'53" E 21.31 FT; TH N 67*07'07" E 0.69 FT; TH S 24*27'09" E 13.25 FT; TH S 65*32'51" W 5.20 FT; TH S 24*27'09" E 16.89 FT; TH S 65*06'24" W 7.15 FT; TH S 24*53'35" E 22.85 FT; TH S 60*08'27" W 28.14 FT; THN 57*40'08" W 109.20 FT; TH N 55*53'00" E 93.90 FT TO THE PT OF BEG CONT 0.15 AC 338-416 p475-613 1410-1079-1083 1410-1085 1479-585 1670-1098

STATUS / USE



| Photographs: | | Research Sources: | | |
|-----------------|--------------------|--------------------------|---------------------------|-----------------------------|
| Tax Photos | 5 | Sanborn Maps | City/ County Histori | es Newspapers |
| Prints: | | tax Card | Personal Interviews | Other: |
| Historic | | Census Records | Park City Museum | |
| | | | | |
| DESCRIPTION | ١ | | | |
| Architectural S | Style: Rectangula | ar or "Hall-Parlor" Hous | Se | |
| No. Stories: 1. | 5 | | | |
| Number of Ass | sociated Structu | res: Accessory | building(s). # | Structure(s). #1 |
| Condition: | Good | Fair | Poor | Uninhabitable/Ruin |
| Location: | Original loca | ation Doved (Da | te: ,original locatio | n:) |
| Materials: (De | scribe the visible | e materials) | | |
| Exterior Walls: | Drop-novelty w | ood siding and trim. Ev | vidence of shingles in up | per ½ storey (based on 2006 |
| photo) | | | | |
| Foundation: N | ot visible and the | erefore material canno | t be verified | |
| Roof: Metal ro | ofing. Central br | ick chimney appears e | encompassed in cement | sheathing except for top |
| portion of expo | osed brick | | | |
| Windows/Door | rs: Single hung a | aluminum windows | | |
| Additions: | Major | Minor | None | |
| Alterations: | Major | Minor | None | |
| Describe Addi | tions/ Alterations | s (Dates): | | |
| | | | | |
| Essential Histo | oric Form: 🗖 Re | tains | Does | s Not Retain |

NARRATIVE DESCRIPTION OF PROPERTY

(Briefly describe the property and its setting. Include a verbal description of the location; a general description of the property including the overall shape, number of stories, architectural style, materials, shape of roof; identify and describe any associated structures; identify any known exterior additions and/or alterations.)

The house at 732 Crescent Tram is a hall-parlor type house that has not been majorly modified since the historic period. The hall-parlor is one of the main three house types built during the historic Park City mining era, and is the earliest of those three, occurring mostly toward the beginning of that time period. The form of the house is a bit different than the usual hall-parlor house, as it has a rear extension and an upper gable

atop the roof. These elements have been present since the early tax photo, and the overall form of the house appears to be the same as is shown on the Sanborn maps. The roof is a bit more complex than the traditional side gable roof of a hall-parlor house, and is sheathed with standing seam metal. The walls are clad with drop-novelty wood siding, and wood shingles can be seen in the upper gable. The windows are one over one single hung windows, the same type as is shown in the c. 1940 tax photo but they have been replaced with a newer material such as aluminum. There are four windows placed almost evenly on the east façade, and another window on the far right of the porch area. There is a window that appears to be a casement type window in the upper gable section, but it is obscured and difficult to determine. The door type is difficult to determine from available photos, but appears to have a square upper light. The porch is covered by a shed extension of the main roof, which is supported by square wood posts. A simple railing runs between the posts and down the stairs that connect to the east side of the porch. A path leads from the stairs to the street, and it is lined by concrete and stone retaining walls. The overall form and materiality of the building remains intact and the building retains its historic value.

SIGNIFICANCE

Historic Era:

Settlement & Mining Boom Era (1868-1893)

Mature Mining Era (1894-1930)

Mining Decline & Emergence of Recreation Industry (1931-1962)

Narrative Statement of Significance:

(Briefly describe those characteristics by which this property may be considered historically significant.)

Due to the idiosyncratic position of the house outside of the Townsite survey and originally built next to the Crescent Tramway, very little is known about the early history of this house. Further complicating the matter, The "PC-331" tax number listed on the 1940s tax photo of the property seems to have been replaced by the "PC-338-B" designation that is currently used. The property often is confused with "PC-338," a house which stood at 662 Norfolk Avenue in the shadow of the second Silver King aerial tram tower but has been demolished.

According to the 1930 census, Carl Winters lived at 732 Tramway ("between 7 & 8 streets"). Winters was born on November 7, 1896, in Hoytsville, Utah. He married Ruby Willoughby in 1922 and moved to Park City in the late 1920s to become a school teacher at the high school. He would eventually become the superintendent of the Park City School District. After the high school moved to its current location in the 1970s, the old building was used as a grade school, named the Carl Winters School. Winters died in Orem, Utah, on January 12, 1975.

G. Leo and Margaret Rodgers owned the property in the early 1980s, according to tax documents published in the Park Record, although they may not have lived in the house or in Park City in general, as there is little record of the couple. The house is currently owned by Old Town Lands LLC but is in disrepair and is uninhabitable.

REFERENCES

- Boutwell, John Mason and Lester Hood Woolsey. *Geology and Ore Deposits of the Park City District, Utah.* White Paper, Department of the Interior, United States Geological Survey. Washington: Government Printing Office, 1912.
- Carter, Thomas and Peter Goss. *Utah's Historic Architecture, 1847-1940*. Salt Lake City: Center for Architectural Studies, Graduate School of Architecture, University of Utah and Utah State Historical Society, 1988.
- Hampshire, David, Martha Sonntag Bradley and Allen Roberts. A History of Summit County. Coalville, UT: Summit County Commission, 1998.
- National Register of Historic Places. Park City Main Street Historic District. Park City, Utah, National Register #79002511.
- Peterson, Marie Ross and Mary M. Pearson. *Echoes of Yesterday: Summit County Centennial History*. Salt Lake City: Daughters of Utah Pioneers, 1947.


Pieros, Rick. Park City: Past & Present. Park City: self-published, 2011.

Randall, Deborah Lyn. *Park City, Utah: An Architectural History of Mining Town Housing, 1869 to 1907.* Master of Arts thesis, University of Utah, 1985.

- Ringholz, Raye Carleson. *Diggings and Doings in Park City: Revised and Enlarged*. Salt Lake City: Western Epics, 1972.
- Ringholz, Raye Carleson and Bea Kummer. Walking Through Historic Park City. Self-published, 1984.
- Thompson, George A., and Fraser Buck. *Treasure Mountain Home: Park City Revisited*. Salt Lake City: Dream Garden Press, 1993

(Provide several clear historical and current photos of the property as well as locational maps indicating the location of the property in relation to streets or other widely recognized features.)

732 Crescent Tram, Park City, Summit County, Utah Intensive Level Survey—Biographical and Historical Research Materials



1912 (Utah State Historical Society), detail below




732 Crescent Tram, Park City, Summit County, Utah


Intensive Level Survey-Biographical and Historical Research Materials



c. 1941 (Summit County)









732 Crescent Tram. Northeast oblique. November 2013.

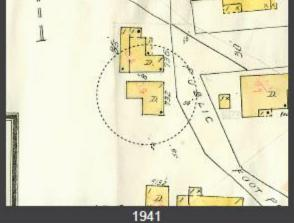


732 Crescent Tram. Northeast oblique. November 2013.

MAPS

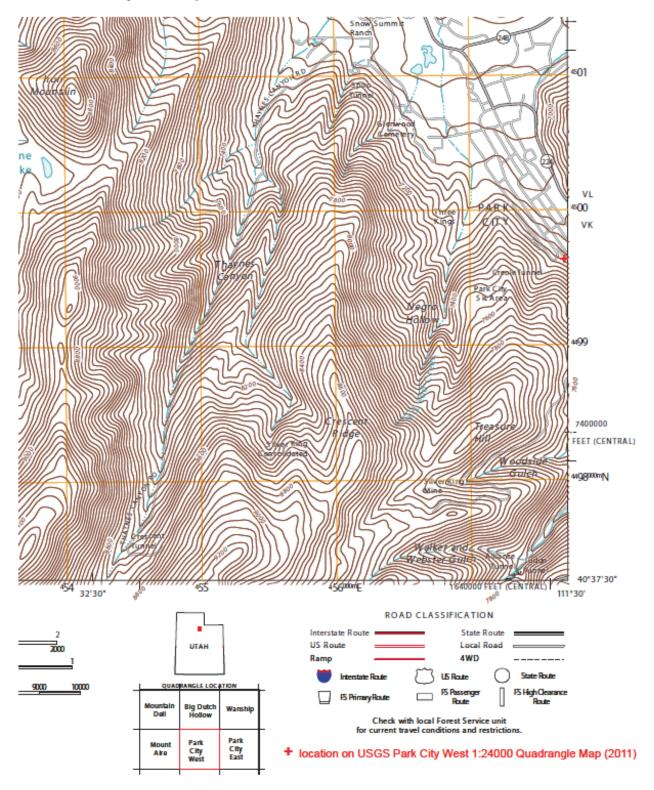
732 Crescent Tram, Park City, Summit County, Utah Intensive Level Survey—Sanborn Map history





732 Crescent Tram, Park City, Summit County, Utah

Intensive Level Survey-USGS Map



TITLE SEARCH FORM

[Obtain information from title abstract books at County Recorder's Office] Tax Number: PC-338-B

Address: 732 Crescent Tram

Legal Description (include acreage): see historic site form for complete legal description

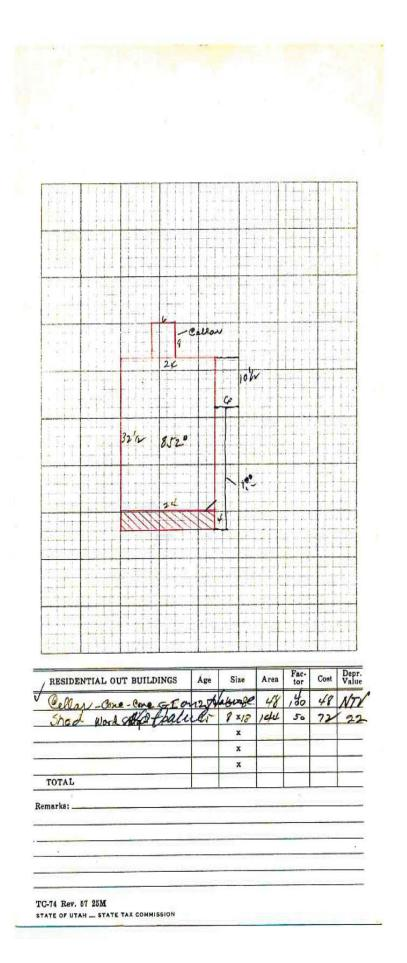
City: Park City, U1 Current Owner: Old Town Lands LLC Arldress: (see historic site form for address)

| Address: (a | | 1 | | | |
|----------------------|---|------------------------------|--------------------------------------|--------|----------|
| TRANSACTION DATES | GRANTOR (SELLER) | GRANTEE (BUYER) | TYPE OF DOLLAR TRANSACTION AMOUNT | DOLLAR | COMMENTS |
| | [early records not found] | | | | |
| 4/17/1985 | Sweeney Land Company | Leo G. & Margaret H. Rodgers | Q.C.D. | | |
| 11/14/2001 | Margaret Hanley Rodgers | Salt Lake Exchange Accom. | W.D. | | |
| 10/10/2002 | Salt Lake Exchange Accom. | Thomas C. Peek | W.D. | | |
| 1/3/2005 | Thomas C. Peek | Old Town Lands LLC | W.D. | | |
| | | | | | |
| | | | | | |
| | | | | | |
| | | | | | |
| | | | | | |
| | | | | | |
| | | | | | |
| | | | | | |
| | | | | | |
| | | | | | |
| | | | | | |
| Researcher: John E | Researcher: John Ewanowski, CRSA Architecture | | Date: 1/14/2015 | | |

Serial No. Park City

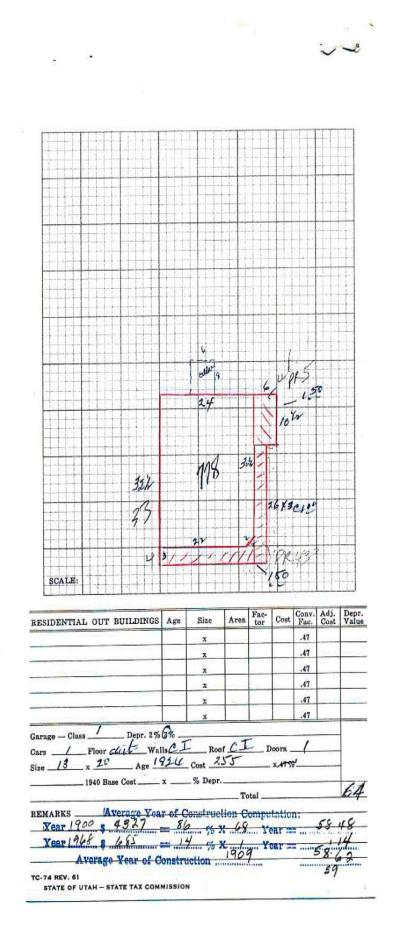
Caleb Cullen

Location EGY Nor Folk St. No. Kind of Bldg RAM 3 -Class Type 123 4. Cost \$ 639 x % Stories Dimensions Cu. Ft. Sq. Ft. Factor Totals x x 852 1639 x x x x Gar.-Carport _Walls x _____Flr. __ ACI. Description of Buildings Additions Foundation-Stone Conc. one Ext. Walls 1 na Insulation-Floors Walls Clg Roof Type . MU Dormers-Small. Med. Large Bays - Small Me Vacant Large 96 @ 180 Porches-Front. HX 77 -Rear @ -Porch 0 Metal Awnings Mtl. Rail _--Basement Entr @ 4 Planters 0 Cellar-Bsmt. - 1/4 1/4 1/4 1/4 1/4 1/4 Full Floor Bamt. Apt. _ Rooms Fin. Unfin. = Attic Rooms Fin Unfin. . Tub Class Trays Basin 1 350 Sinl Toilet / Plumbing Wtr. Sftr. nr. St. _ O.T. Dishwasher Garbage Disp. . Built-in-Appliances _ Heat-Stove / H.A. Steam Stkr. Blr. Oil ____ Gas ___ Coal x _ Pipeless Radiant Air Cond. Finish- Fir 1 Hd Wd. Floor- Fir Hd. Wd. Other Cabinets Mantels Tile - Walls ____ ____Wainseot ____ Floor Storm Sash- Wood D. . S. ____: Metal D. . S. 427 **Total** Additions 427 Year Built 1900 Avg. **Current Value** 2066 Age Commission Adj. Obs Inf. by Mar - Tenant 10% Bldg. Value 1859 Neighbor - Record - Est. Depr. Col. (1) 2 3 4 5 6 30% Remodel Year Est.-Cost Current Value Minus Depr. \$ Garage - Class 1 Depr. 2% 3% Carport - Factor Cars ____ Floor Dict Walls CT Roof CI Size _____ x 20 Age 1924 Cost _____ _ Doors 27 x 30 % Other She over 22 Total Building Value \$ 20-Appraised _ 5-1958 By 1302



Planning Department/ Park City Corporation

| | | | Serial | - 338 Number | | | OF Card Number |
|--|--|--|---|---|-------------|--|---------------------------------|
| Owners N | lame | Z | finball | | | | |
| Location . | | 1 | | | | | 1 |
| Kind of I | Bldg | w | St. | No. 662 | Ner Fe | IK a | rl- |
| Class_3 | | | Type 1 D3 4 | | | | X% |
| Stories | Dimensi | | Sq. Ft. | Factor | 1 | Fotels | % |
| _/ | x | x | 778 | anti- | \$ 33 | | The second second second second |
| | x | x | 1.1.8 | | | 17 | 8 |
| | x | x | | | | - | |
| Att. Gar | -C.P | Fir. | Walls_ | Cl., | | - | |
| - | | ription of | | | Add | itions | Additions |
| Foundation | -Stone | C | one. 📂 | Sille | | The second s | - |
| Ext. Walls | | dint | | | | - | |
| Roof Type | Jable | / | Mtl. Hand | liftable | 6 | 570 | 1 |
| Dormers-S | Small. | Med. | Larg | e contraction | | | 2 |
| Bays—Sma | | | 1 | | | | in |
| Porches-F | ront | | 9. | 8 150 | 14 | 17 | 3. |
| Rear | | | 6.5 | @100 | | 18 | 12 |
| Porch | | | 71 | 30 100 | - | 8 | 11 |
| Planters | | | | | 1 | - | 1 |
| Ext. Base. I | Entry | | | | | | 81 |
| Cellar-Bsmt | - 14 1/3 | 16 % att | ull F) | Gno | 8 | 0 | 0 |
| Bsmt. Gar | | | | | | | 3 |
| Basement-A | pt | Rms. | Fin. Rm: | | | | 9 |
| Attic Rooms | Fin | | _ Unfin | | - | | R |
| | Wtr. Sftr. Dishwashe | Sh r | r. St Toil Garbage Di | O.T | 55 | 0 | |
| oil 6 | H.A as Cor | _E& H | W Stkr_ eless Ra | _ Elec diant | 33 | .5 | |
| ir Cond. — | Full | | Zone | older on a | | | |
| inish—Fir | V_ Hd. | Wd. | Panel | | | | |
| loor-Fir. | H | d. Wd | Other | | | | |
| abinets | | Mantels | | - | | | |
| | | | Floo | | | | |
| orm Sash- | Wood D. | S; | Metal D. | _ S | | | |
| wnings - | Metal | | Fiberglass | | - | | |
| | | | | | | | |
| | | | | - | | | |
| | | | | | | | |
| | | | | | | | |
| tal Addition | | | | | 163 | 8 | |
| tal Addition ar Built L | | VE. 1.190 | Replacemer | | 163 | 8 | |
| tal Addition ar Built L 968 140 | 900 A | re 2. | | nt Cost | 163 | 8 | |
| tal Addition ar Built L 968 ika mitter(Own | 900 A | re 2. / | Replacemer | nt Cost | 163 | 8 | |
| tal Addition ar Built L 968 ika mitter(Own | 900 A | re 2. / | Replacemer | nt Cost ce 'alue | 163 501- | 8 | |
| tal Addition ar Built L 968 ika mitter(Own | 960 A 4 544 As ter - Tenan shbor - Rec Rep | re 2. t ord - Est. | Replacemer Obsolescend Adj. Bid. V Conv. Facto Cost-1940 E | at Cost ce alue or Base | 501 | 8 | |
| tal Addition ar Built L 968 ika mitter(Own | 900 A 4 6444 As her - Tenan shbor - Rec Rep Dep | re 2. t ord - Est. lacement | Replacemer Obsolescend Adj. Bid. V Conv. Facto Cost-1940 E Column() 2 | it Cost 20 ialue or iase 3 4 5 6 | 501 | 8 | |
| tal Addition ar Built L 968 ika 968 ika 968 ika 968 ika 969 ika 960 ik | 900 A 4644 As her - Tenan shbor - Rec Rep Dep 1940 | te 2. tr - ord - Est. lacement reciation) Base Cost | Replacemer Obsolescend Adj. Bid. V Conv. Facto Cost-1940 E | it Cost 20 ialue or iase 3 4 5 6 | 501 | 8 | |
| tal Addition ar Built L 968 ika mitter(Own | 900 A 4644 As her - Tenan shbor - Rec Rep Dep 1940 | te 2. tr - ord - Est. lacement reciation) Base Cost | Replacemer Obsolescent Adj. Bid. V Conv. Facto Cost-1940 E Column () 2 | it Cost ie ialue or iase 3 4 5 6 | 501 | 8 | |
| tal Addition ar Built L 968 ika 968 ika 968 ika 968 ika 969 ika 960 ik | 900 A 4644 As her - Tenan shbor - Rec Rep Dep 1940 | re 2. t ord - Est. lacement reclation) Base Cost side | Replacemer Obsolescend Adj. Bid. V Conv. Facto Cost-1940 E Column() 2 | it Cost is islue in isase 3 4 5 6 ciation | 501 | 8 | |



13