

HISTORIC SITES INVENTORY HISTORIC SITE FORM

PARK CITY MUNICIPAL CORPORATION



	ICAT	

Dronartv	Nama	lit anv/\	Hannah		HALICA
	INGILIC	(II al IV).	ı ıaıııaı	V V C 113	I IUUSE

Address: 1103 Woodside Avenue

Date of Construction: c. 1905 City, County: Park City, Summit County, Utah

Architect/Builder: Unknown Tax Number: SA-73

Current Owner: William Forrest et al

Legal Description (include acreage): LOT 1 BLK 8 SNYDERS ADDTION TO PARK CITYM37-449 SWD-603 VWD-

230 M50-123 M127-587WILLIAM FORREST & OLGA ELLEN CHAPMANTRUSTEES; 0.04 AC

STATUS / USE							
Original Use: Single dwelling	Current Use:	Single dwelling					
Property Type:	National Register of	Historic Places:	Evaluation:				
Building	Eligible		☐ Landmark Site				
Structure	☐ Ineligible		Sign	nificant Site			
Site	Listed, Date: 1984	ŀ	☐ Not Historic				
DOCUMENTATION							
Photographs:	Research Sources:						
Tax Photos	Sanborn Maps	City/ County Histor	ies	Newspapers			
Prints	Tax Card	Personal Interviews	;	Other:			
Historic	Census Records	Park City Museum					

DES	CRIP	TION

Architectural Sty	le: T/L cottage type				
No. Stories: 1					
Number of Asso	ciated Structures:	☐ Accessory building((s). # 0	Structure(s). #	0
Condition:	Good	Fair	Poor	☐ Uninhabitable/Ruin	
Location:	Original location	☐ Moved (Date:	on:)	
Materials: (Descr	ribe the visible materia	als)			
Exterior Walls: D	prop-novelty wood sign	ding			
Foundation: Not	verified				
Roof: Cross-win	ng form sheathed in a	asphalt shingle. Cross	-wing addition	also sheathed in asph	alt shingles
Windows/Doors:	: Two-over-two doub	ole-hung sash type. In	original section	n and in addition	
_	_				
Additions:	Major	☐ Minor	None		
Alterations:	Major	Minor	None		
		_			
Essential Historic	c Form:	Retains	☐ Does Not R	etain	

NARRATIVE DESCRIPTION OF PROPERTY

(Briefly describe the property and its setting. Include a verbal description of the location; a general description of the property including the overall shape, number of stories, architectural style, materials, shape of roof; identify and describe any associated structures; identify any known exterior additions and/or alterations.)

1103 Woodside was described in a 1984 National Register nomination form as follows:

"This house is a one story frame T/L cottage with a gable roof. A porch spans the east side of the stem-wing. It has tapering squared off porch piers and a simple straight post balustrade, both of which may be original. The simple pediment attached to the porch roof is a more recent addition, one that is in keeping with the character of the building. The house was probably built in two sections because the general proportions of the house and the window arrangement of the stem-wing are atypical of a house that was built as an original T/L cottage. A cross-wing was probably added to an existing hall and parlor house to form a T/L cottage. This was a common and acceptable method of expanding and at the same time updating a small house. The hall

and parlor house, the older folk type, was effectively changed to resemble the popular T/L cottage. Both the hall and parlor house and the added cross-wing were built between 1889 and 1900, because the house first shows up as a T/L cottage on the Sanborn Insurance map in 1900. A slight bump in the roof line indicates where the two roof sections were joined. Houses that were built as T/L cottages usually have only a single window and door on the stem-wing. T/L cottages by addition, however, usually reflect the facade arrangement of the original hall and parlor house on the stem-wing. Such is the case with this house. The door centered between two windows is the typical façade. This house is a one story frame T/L cottage with a gable roof. A porch spans the east side of the stem-wing. It has tapering squared off porch piers and a simple straight post balustrade, both of which may be original. The simple pediment attached to the porch roof is a more recent addition, one that is in keeping with the character of the building. The house was probably built in two sections because the general proportions of the house and the window arrangement of the stem-wing are atypical of a house that was built as an original T/L cottage. A cross-wing was probably added to an existing hall and parlor house to form a T/L cottage. This was a common and acceptable method of expanding and at the same time updating a small house. The hall and parlor house, the older folk type, was effectively changed to resemble the popular T/L cottage. Both the hall and parlor house and the added crosswing were built between 1889 and 1900, because the house first shows up as a T/L cottage on the Sanborn Insurance map in 1900. A slight bump in the roof line indicates where the two roof sections were joined. Houses that were built as T/L cottages usually have only a single window and door on the stem-wing. T/L cottages by addition, however, usually reflect the facade arrangement of the original hall and parlor house on the stem-wing. Such is the case with this house. The door centered between two windows is the typical façade."

The original house remains largely as described in the 1984 nomination; however, a large two story addition with similar materials has been built on the rear of the house and is visible from the front of the house. Although the form remains legible, the cumulative formal and material changes have diminished its historic value.

SIGNIFICANCE Historic Era: Settlement & Mining Boom Era (1868-1893) Mature Mining Era (1894-1930) Mining Decline & Emergence of Recreation Industry (1931-1962) Narrative Statement of Significance: (Briefly describe those characteristics by which this property may be considered historically significant.)

This house as built between 1889 and 1900, judging from the Sanborn Insurance maps. It was likely under the ownership of the Park City Townsite Corporation at the time of its construction, but came under the

ownership of Hannah Wells sometime after its construction. The only Hannah Wells that could be found lived in Salt Lake, thus it is likely that she either rented out the house or left it vacant during the time she owned it. It was sold in 1908 to A.F. Redding.

Arthur Redding appears on the 1910 census living in a neighboring house, 1107 Woodside Avenue. This house does not appear on that census indicating that it may have been vacant at that time. Arthur was a machinist who worked for a mine. He lived in Park City with his wife Eva and their three children. The property came under the ownership of the county, and was purchased by George Sykes around 1930.

George Sykes lived at the house with his wife Luella and their daughter at the time of the 1930 census. He worked as an assistant manager at a retail lumber company at that time, but was promoted to be the general manager the next year. George had lived in Park City for much of his life, and later moved to Pocatello, Idaho. The property has changed hands a few times since then, and is currently owned by William Forrest Chapman.

REFERENCES

- Boutwell, John Mason and Lester Hood Woolsey. Geology and Ore Deposits of the Park City District, Utah.
 White Paper, Department of the Interior, United States Geological Survey. Washington: Government Printing Office, 1912.
- Carter, Thomas and Peter Goss. Utah's Historic Architecture, 1847-1940. Salt Lake City: Center for Architectural Studies, Graduate School of Architecture, University of Utah and Utah State Historical Society, 1988.
- Hampshire, David, Martha Sonntag Bradley and Allen Roberts. A History of Summit County. Coalville, UT: Summit County Commission, 1998.
- National Register of Historic Places. Park City Main Street Historic District. Park City, Utah, National Register #79002511.
- Peterson, Marie Ross and Mary M. Pearson. Echoes of Yesterday: Summit County Centennial History. Salt Lake City: Daughters of Utah Pioneers, 1947.
- Pieros, Rick. Park City: Past & Present. Park City: self-published, 2011.
- Randall, Deborah Lyn. Park City, Utah: An Architectural History of Mining Town Housing, 1869 to 1907. Master of Arts thesis, University of Utah, 1985.
- Ringholz, Raye Carleson. Diggings and Doings in Park City: Revised and Enlarged. Salt Lake City: Western Epics, 1972.
- Ringholz, Raye Carleson and Bea Kummer. Walking Through Historic Park City. Self-published, 1984.
- Thompson, George A., and Fraser Buck. Treasure Mountain Home: Park City Revisited. Salt Lake City: Dream Garden Press, 1993.

PHOTOGRAPHS

(Provide several clear historical and current photos of the property.)



Photo 1: 1103 Woodside Avenue. East elevation. 2020



Photo 2: 1103 Woodside Avenue. Southeast oblique. November 2013



Photo 3: 1103 Woodside Avenue. East elevation. November 2013



Photo 4: 1103 Woodside Avenue. Northeast oblique. November 2013



Photo 5: 1103 Woodside Avenue. East elevation. 2006



Photo 6: 1103 Woodside Avenue. in 1995



Photo 7: 1103 Woodside Avenue in 1983 (Utah State Historical Society, Photo by: Debbie Temme)



Photo 8: 1103 Woodside Avenue in 1981 (Historic Architectural Survey, 1982)



Photo 9: 1103 Woodside Avenue. c. 1941 (Tax Photos, Summit County)

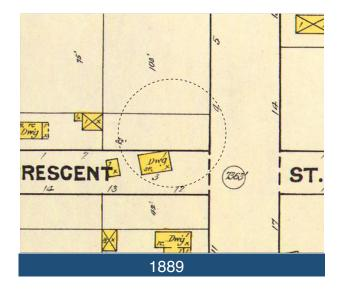
MAPS

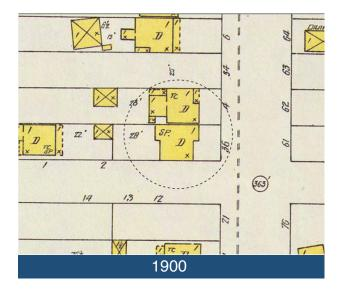
(Provide several clear historical and current maps indicating the location of the property in relation to streets or other widely recognized features.)

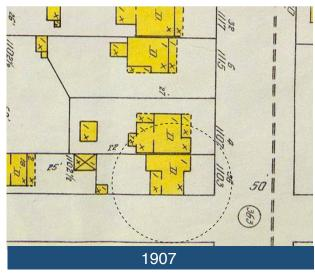


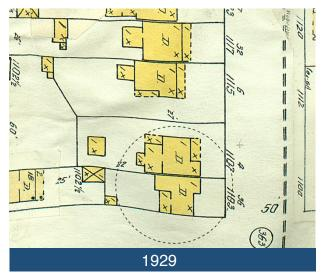
Figure 1: Aerial view showing the location of 1103 Woodside Avenue. (ESRI 2020)

Sanborn Maps











Planning Department/ Park City Corporation

TITLE SEARCH FORM

[Obtain information from title abstract books at County Recorder's Office]

Tax Number: SA-73

Address: 1103 Woodside Avenue City: Park City, UT

Current Owner: William Forrest Chapman, et al Address: (see historic site form for address)

Legal Description (include acreage): SA BK8 L1 (see historic site form for complete legal

description)

COMMENTS	[L1-32]	"1, Hannah Wells"		[under 1919 tax sale]	"redeemed 10-6-34, George Sykes"								
DOLLAR AMOUNT													
TYPE OF DOLLAR TRANSACTION AMOUNT	W	Tax Sale	W.D.	Red. Cert.	Tax Sale	W.D.	W.D.	W.D.	W.D.				
GRANTEE (BUYER)	David C. McLaughlin	Summit County	A.F. Redding	A.J. Redden	Summit Co.	Willard Ballantyne, et ux	James L. & Carol B. Santy	Standley & Beverly Pace	William F. & Olga E. Chapman				
GRANTOR (SELLER)	Geo. G. Snyder	County Treasurer	Hannah Wells	Summit County	County Treasurer	George Sykes, et ux	Willard & Louise W. Ballantyne	James L. & Carol B. Santy	Standley & Beverly Pace				
TRANSACTION DATES	11/14/1883	12/17/1906	11/14/1908	11/22/1920	12/21/1933	9/24/1945	7/1/1954	1/30/1959	3/2/1973				

Researcher: John Ewanowski, CRSA Architecture

Date: 1/9/2015