### PARK CITY MUNICIPAL CORPORATION BOARD OF ADJUSTMENT 445 MARSAC AVENUE CITY HALL COUNCIL CHAMBERS November 28, 2017



### AGENDA

MEETING CALLED TO ORDER - 5:00 PM ROLL CALL ADOPTION OF MINUTES OF June 20, 2017 PUBLIC COMMUNICATIONS – Items not scheduled on the regular agenda STAFF AND BOARD COMMUNICATIONS/DISCLOSURES

**REGULAR AGENDA** – Discussion, possible public hearing, and possible action as outlined below

302 McHenry Ave – Applicant is requesting a variance to Section 15-2.1-PL-17-03694033(A) Lot Size of the Park City Land Management Code (LMC) for thePlannerpurpose of expanding the footprint to construct a garage addition withMorlanliving space above it on a substandard size parcel that does not meet theminimum lot size.

Public hearing and possible action.

ADJOURN

A majority of Board of Adjustment members may meet socially after the meeting. If so, the location will be announced by the Chair person. City business will not be conducted.

Pursuant to the Americans with Disabilities Act, individuals needing special accommodations during the meeting should notify the Park City Planning Department at (435) 615-5060 24 hours prior to the meeting.





Subject:	302 McHenry Avenue	
Author:	Tippe Morlan, Planner II	
Date:	November 28, 2017	
Type of Item:	Variance	

Project Number:	PL-17-03694	
Applicant:	Mark Pyper	
Location:	302 McHenry Avenue	
Zoning:	Historic Residential – Low Density (HRL)	
Adjacent Land Uses:	Residential single-family dwellings	
Reason for Review:	: Variances require Board of Adjustment approval	

#### **Proposal**

The applicant would like to undergo a plat amendment to combine four remnant parcels (partial lots) located at 302 McHenry Avenue into one lot of record. The applicant is requesting a variance to the minimum lot size of 3,750 square feet since the proposed lot of record will be 2,930 square feet. The subject property consists of portions of Lots 29, 30, 31, and 32 within Block 59 of the Park City Survey. A house was built at 302 McHenry Avenue over the parcel lines in 1980. At that time, a lot of record was not required to build a home. The applicant does not own additional adjacent lots, parcels, or property.

#### **Summary Recommendations**

Staff recommends that the Board of Adjustment (BOA) hold a public hearing and grant the applicant's request for a variance to Section 15-2.1-3 (A) Lot Size of the Park City Land Management Code (LMC) as described in this report for the purposes of allowing a plat amendment to create a lot of record so the applicant can consider an addition to the existing non-historic house expanding the garage with a new bedroom above.

#### Variance Requested

A variance to Section 15-2.1-3 (A) requiring a lot size of 3,750 square feet is requested. The proposed lot to be created is 2,930 square feet. At the time the existing non-historic house was built, the minimum property size for a single-family structure was 2,812 square feet. If the variance is granted, it would allow the existing property at 302 McHenry Avenue to be officially combined into one existing lot of record.

#### **Background**

**August 28, 1979** – The Board of Adjustment granted a request for a decrease in setback from McHenry Avenue on Lots 31-32 of Block 59 of the Park City Survey from 15 feet to 10 feet "with the condition that: 1. All parts of the house must meet setbacks, including stairs and decks; and 2. The house must conform to the spirit of the HR1

zoning to include double-hung windows and horizontal clapboard siding; 3. Leave the natural grade by digging out the basement instead of cutting into the bank." At that time the property was located in the HR-1 District.

**April 17, 1980** – A Certificate of Occupancy was issued for the home constructed at this address. There was no maximum footprint or house size in the 1979 and 1980 LMC regulations.

**August 26, 1983** – The Historic Residential – Low Density (HRL) zone was established by the City Council. The subject property was rezoned from HR-1 to HRL with the establishment of this zone.

**August 10, 2017**– The City received a plat amendment application for the 302 McHenry Avenue Plat Amendment which was deemed complete on August 25, 2017.

**October 25, 2017** – The City received an application for a variance to the minimum lot size of the subject property after a Staff review of the proposed plat amendment determined that a lot of 2,930 square feet could not be created in the HRL zone without a variance as the minimum lot size in the HRL zone is 3,750 square feet.

#### <u>Purpose</u>

The purpose of the Historic Residential Low-Density (HRL) District is to:

- A. reduce density that is accessible only by substandard Streets so these Streets are not impacted beyond their reasonable carrying capacity,
- B. provide an Area of lower density Residential Use within the old portion of Park City,
- C. preserve the character of Historic residential Development in Park City,
- D. encourage the preservation of Historic Structures,
- E. encourage construction of Historically Compatible Structures that contribute to the character and scale of the Historic District, and maintain existing residential neighborhoods.
- F. establish Development review criteria for new Development on Steep Slopes which mitigate impacts to mass and scale and the environment, and
- G. define Development parameters that are consistent with the General Plan policies for the Historic core.

#### <u>Analysis</u>

The property located at 302 McHenry Avenue is the subject of an ongoing plat amendment application requesting to combine portions of Lots 29-32 of Block 59 of the Park City Survey. The applicant would like to remove the parcel lines of these 4 partial lots in order to create a single lot of record, however the lot would not meet the minimum lot size of the District. Built McHenry Avenue exists on the west side of this property, platted McHenry Avenue exists on the east side of this property, and both streets intersect along the north of this property. A building permit was granted for the property at the time of development in 1979 when the minimum property size was 2,812 square feet. The existing house was built over the partial lot lines and on the parcels. A variance is requested to allow the creation of a new lot under the minimum lot size of 3,750 square feet as required by current LMC standards.

#### HRL Zone Requirements

The existing single-family dwelling is an allowed use in the Historic Residential-Low Density District. A Historic District Design Review application is required for any new development, addition, or renovation proposed at this address. Table 1 shows applicable development parameters in the Historic Residential-Low Density District:

LMC Regulation	Requirements	Compliance
Lot Size	3,750 square feet	No – Variance Requested 2,930 square feet
Building Footprint	1,242.6 square feet maximum (based on lot size)	Yes Approximately 542 square feet
Front/Rear Yard Setbacks	10 feet minimum, 20 feet total	Yes Front: 10 feet, Rear: 10 feet, Total: 20 feet
Side Yard Setbacks	10 feet minimum, 24 feet total.	Existing non-complying North: 55 feet, South: 7.5 feet No changes are proposed to the non-complying side yard which met the 1979 requirements (5 feet minimum)
Building (Zone) Height	27 feet maximum height from Existing Grade.	Existing grade at the time of construction could not be verified to establish Building Height. The height from current grade is 30.5 feet. No changes are proposed to the building height
Parking	Single-Family Dwelling: 2 per Dwelling Unit	Yes 2 off-street spaces

Table 1:

The existing house met the standards of the 1979 LMC for the Historic District at the time of construction including a variance on setback requirements reducing the front yard setback from 15 feet to 10 feet, and there are no documented changes since then. The subject property was in the HR-1 (Historic Residential) district in 1979. When evaluated against current zoning requirements for the HRL district, the lot size and south side yard setback are out of compliance.

The south side yard has a setback of approximately 7.5 feet and is an existing noncomplying setback. The applicant will not change the footprint of the existing house along this setback and will not increase the level of non-compliance that exists. The applicant has indicated a desire to construct an addition to the garage area along the north side of the house which would not impact the existing south side yard setback. In order to construct an addition to the north side of the house, the applicant would be expanding the footprint of the house over existing parcel lines. This would necessitate a plat amendment to remove the interior lot lines so that a structure is not constructed over property lines; however, removing the interior property lines would create a new substandard lot of 2,930 square feet. At the time the house was built, the 1979 LMC only required 2,812 square feet of property for a single-family dwelling regardless of any existing lot lines interior to the property, although current LMC standards require 3,750 square feet.

#### Encroachments

There are existing encroachments along the south and east boundaries of this triangular lot. On the south side of the property, half of the existing deck encroaches into the setback area, over the property line, and onto City Right-of-Way (ROW) (Platted Third Street). There are also stone retaining walls surrounding the deck. Along the east side of the lot, there are also large stone retaining walls and landscaping along the original platted portion of McHenry Avenue. These encroachments will be removed to the satisfaction of the City Engineer before a building permit or certificate of occupancy may be issued; this will be proposed as a conditional of approval with the plat amendment and the variance.

#### LMC Review Criteria for a Variance

In order to grant the requested variances to the aforementioned code sections, the Board of Adjustment must find that <u>all</u> five (5) criteria located in LMC § 15-10-8 are met. The applicant bears the burden of proving that all of the conditions justifying a variance have been met (see Exhibit A).

In determining whether or not enforcement of the zoning ordinance would cause unreasonable hardship under Subsection 15-10-9(C)(1), the BOA may not find an unreasonable hardship unless the alleged hardship is located on or associated with the Property for which the variance is sought and comes from circumstances peculiar to the Property, not from conditions that are general to the neighborhood. In determining whether or not the enforcement of the LMC would cause unreasonable hardship the BOA may not find an unreasonable hardship if the hardship is self-imposed or economic.

In determining whether or not there are special circumstances attached to the Property the BOA may find that special circumstances exist only if the special circumstances relate to the hardship complained of and deprive the Property of privileges granted other Properties in the same zone.

# Criteria 1. Literal enforcement of the LMC would cause an unreasonable hardship for the Applicant that is not necessary to carry out the general purpose of the LMC.

The applicant argues that literal enforcement of the LMC standards would prevent them

from pursuing property improvements due to the existence of several lot fragments. The existing constraints on the site are a function of the LMC standards at the time house was constructed. All four parcels were constructed under one address under 1979 standards which allowed a smaller lot size and interior lot lines as long as ownership of all lots or parcels was the same.

Staff finds that the general purpose of the LMC has been carried out as approved in 1979. Interior property lines running through an existing structure is not uncommon for properties in the Historic District in general; however, denying the applicant's ability to create a new substandard lot by removing interior lot lines would still leave the property at 2,930 square feet in size. The size of the property addressed at 302 McHenry Avenue will not change whether or not there are interior property lines, and the property met the lot size standards at the time a building permit was issued. If the property owner had removed the interior lot lines in 1979, which was not a requirement for the development of a house at the time, the lot could be deemed as an existing legal and non-complying lot today.

Staff finds that literal enforcement of the current minimum lot size standard would prevent the applicant from constructing an addition over the interior lot line between the parcel of Lots 30 and 31of Block 59 of the Park City Survey. The size of any addition to the existing home would be very limited by setback requirements due to the triangular shape of the lot and its frontage along three streets. This hardship is not self-imposed as the original construction of the house met the standards of the zone at the time the building permit was issued. The existing lot size and setbacks are a function of those standards.

The HRL zoning district seeks to preserve the character of the Historic District and reduce density accessible by substandard streets, including McHenry Avenue. The proposed variance in lot size would not change the boundaries of the property addressed at 302 McHenry and would maintain all other existing lot conditions. The potential addition expanding the garage area and the space above it would not increase the density of the property or the neighborhood. Staff finds that the proposed lot size and addition will not negatively impact the neighborhood.

## Criteria 2. There are special circumstances attached to the Property that do not generally apply to other Properties in the same zone.

The applicant argues that the site has existing constraints from being comprised of several portions of different lots. Typically, homes in the Historic District have been built on one or two Park City Survey lots. These four parcels were constructed under one address under 1979 standards which allowed a smaller lot size with interior lot lines. The applicant believes that the general purpose of the LMC has been carried out as approved in 1979.

Staff finds that this hardship is particular to this property and is not due to conditions that are general to the neighborhood. The way McHenry Avenue was constructed

through the existing Park City Survey parcels has created many irregularly shaped parcels in this neighborhood; however, this lot is unique in that it has street frontage on all sides. Platted McHenry Avenue to the east and built (existing) McHenry Avenue to the west are existing constructed roads, and platted Third Street to the south is not constructed and continues to be City ROW.

Staff has found that this was a unique case and there may be no other examples of developed lots that received similar variances lot size in this neighborhood. The existing street is characterized by both new and historic development. There are two historic homes in this neighborhood including a landmark structure at 243 McHenry Avenue and a significant structure at 257 McHenry Avenue. Additionally, all structures on McHenry Avenue have found a way to accommodate the road as it was built to cut through the existing Park City Survey lots rather than in the platted Right-of-Way. 302 McHenry Avenue is the only lot which fronts both the built road and the portion of the road which was built in the original platted Right-of-Way. The most oddly shaped parcels created by the location of built McHenry Avenue have been addressed as follows:

- **277 McHenry Avenue** A plat amendment has been approved for this lot creating two appurtenant parcels directly across the street from each other. The property owner has proposed an accessory apartment on the smaller parcel across from the existing residential structure. The lot size is measured as the combination of both parcels with one parcel measuring at 2,557 square feet and the other at 1,824 square feet.
- **253 McHenry Avenue** The Baer Subdivision recorded in 2001 dedicated the smaller portion of the lot into McHenry Avenue Right-of-Way. The developable portion of this lot which has an existing house is 3,667 square feet.

Additionally, 129 Main Street was granted a variance for a substandard lot size as an existing platted lot of 1,250 square feet in size while the code required 1,875 square feet. This property was in the Historic Residential (H-2) zone, and it received the variance as an undeveloped lot.

## Criteria 3. Granting the variance is essential to the enjoyment of a substantial Property right possessed by other Property in the same zone.

The applicant argues that granting the variance for a substandard sized lot will not change the physical conditions of the lot and will allow them to pursue improvements to the property. Lots constructed under the 1979 LMC requirements which are under 3,750 square feet in size and do not have interior lot lines would typically be allowed under a non-complying structure analysis to construct an addition to the garage of the house that meets all other current lot requirements without a variance so long as the addition wouldn't cause the structure to increase the degree on non-compliance.

Staff finds that the variance is essential for the applicant to remove internal lot lines on what otherwise would be a legal existing non-complying lot since it met the lot size requirements for a single-family dwelling in the Historic District in 1979. Without a

variance, the applicant does not have enough property to create a conforming lot of 3,750 square feet or more. Additionally, it is surrounded by road Right-of-Way which cannot be incorporated into the lot to provide additional square footage.

The proposed variance would not change the maximum Building Footprint allowed on this lot since the boundaries of the property will remain the same. This standard is based on a calculation in Section 15-2.1-3 (D) of the Land Management Code as follows:

(Lot Area/2) x  $0.9^{\text{Lot Area}/1875}$  = Maximum Building Footprint (2930/2) x  $0.9^{2930/1875}$  = 1242.6 Square Feet

If the interior lot lines remain, the applicant may not propose any changes to the exterior of the property whether they are improvements or additions; therefore, Staff finds granting the variance is essential to the enjoyment of a property right possessed by other property owners in this zone.

## Criteria 4. The variance will not substantially affect the General Plan and will not be contrary to the public interest.

The applicant again argues that the variance would allow them to consolidate their property into one lot rather than owning portions of several lots. Without the presence of interior lot lines, the applicant would not need a variance to conduct exterior improvements or additions to the structure. Allowing a variance for lot size will not be contrary to the public interest since the potential addition would otherwise be allowed and the physical conditions of the lot would not change if the variance was granted.

Staff finds that the variance will not substantially affect the General Plan. Goal 15 of the General Plan seeks to preserve the integrity, mass, scale, compatibility, and historic fabric of the nationally and locally designated historic resources and districts. Staff finds that this proposal meets the intent of Goal 15 since the potential addition and plat amendment are compatible with the existing neighborhood and the greater Historic District. A Historic District Design Review (HDDR) application must be submitted to approve the design of the addition, and Staff will review the plans to ensure that the addition is compatible and maintains the character, context, and scale of the historic district in line with Objective 15B of the General Plan (to maintain character, context and scale of local historic districts with compatible infill development and additions).

The proposed addition and plat amendment will not be contrary to public interest and is consistent with the intent of the General Plan, Design Guidelines, and Land Management Code.

## Criteria 5. The spirit of the Land Management Code is observed and substantial justice done.

The applicant has worked with many entities to ensure that the proposed applications

meet LMC standards. The applicant will have to go through the HDDR process for any exterior improvements or additions which will be built according to the City's Historic District Design Standards, thus meeting the spirit of the LMC. By granting the lot size variance and allowing the applicant to remove interior lot lines, the owner will be able to better utilize their property and make improvements to the design of the house. The HDDR process will ensure that such improvements meet the standards of the LMC and of the Historic District.

Staff finds that the proposed lot meets the intent of the LMC. The LMC seeks to reduce the mass and scale of new additions and construction in the Historic Districts in order to maintain the historic character and integrity of the Old Town neighborhood. The applicant's desire to consolidate the existing lots and potentially construct an addition to the garage with living space above does not change the lot requirements, and the design must be approved through the HDDR process consistent with other non-historic additions in the Historic District.

#### Future Process

Approval of this variance by the Board of Adjustment constitutes Final Action that may be appealed following the procedures found in LMC § 15-10-13. Approval of a Historic District Design Review (HDDR) for the design of the addition is necessary prior to the issuance of a building permit. Standards for new construction as listed within the Historic District Design Guidelines will apply. HDDRs are an administrative approval and are processed by the Planning Staff.

#### **Department Review**

This project has gone through an interdepartmental review. Through this review, staff has indicated that Public Utility Easements, including a public snow storage easement along the built McHenry Avenue, need to be shown and recorded on the plat.

#### **Notice**

On November 14, 2017, the property was posted and notice was mailed to property owners within 300 feet. Legal notice was also published in the Park Record on November 11, 2017 according to requirements of the Land Management Code.

#### Public Input

No public input has been received by the time this report was written.

#### **Alternatives**

- The Board of Adjustment may grant the variance request according to the findings of fact, conclusions of law and conditions of approval drafted below and/or as amended; or
- The Board of Adjustment may deny the variance request and direct staff to make findings of fact to support this decision; or
- The Board of Adjustment may continue the discussion and request additional information on specific items.

#### Significant Impacts

There are no significant fiscal or environmental impacts from this application.

#### Consequences of not taking the Suggested Recommendation

The applicant will not be permitted to proceed with a plat amendment to remove interior lot lines creating a substandard sized lot. The construct of an addition over internal property lines will not be allowed. Existing encroachments will not be resolved with the plat, and the site would continue to have a lot line running through the middle of the existing house and two additional lot lines running through the rest of the property at this address.

#### **Recommendation**

Staff recommends the Board of Adjustment review the proposed request for a variance to LMC Section 15-2.1-3 (A) to the required minimum lot size of 3,750 square feet. The BOA should conduct a public hearing and consider **granting** the variances based on the findings of facts and conclusion of law stated below.

#### Findings of Fact:

- 1. The property is located at 302 McHenry Avenue in the Historic Residential-Low Density (HRL) District.
- The property consists of all of remnant portions of Lots 29, 30, 32, and 32 of Block 59 of the Park City Survey. The applicant owns no other adjacent property to these Lots.
- 3. The rest of the four Lots have been incorporated into McHenry Avenue right-of-way and into the 321 McHenry Avenue Subdivision.
- 4. McHenry Avenue right-of-way issues will be resolved with a future plat amendment.
- 5. On August 10, 2017, the City received a Plat Amendment application for the 302 McHenry which was deemed complete on August 25, 2017.
- 6. On October 25, 2017, the City received an application for a variance to the minimum lot size of the subject property.
- 7. On November 14, 2017, the property was posted and notice was mailed to affected property owners within 300 feet.
- 8. Legal notice was published in the Park Record on November 11, 2017.
- 9. Adjacent land uses are residential single-family homes.
- 10. In the HRL zone, a single-family dwelling is an allowed use
- 11. The existing home was constructed in 1979 and 1980. At the time of construction this property was located in the HR-1 Zoning District.
- 12. The property line between Lots 31 and 32 bisects the existing structure on the site.
- 13. The minimum lot size in the HRL zone is 3,750 square feet.
- 14. The subject site contains a total of 2,930 square feet. The property met the minimum lot size of the 1979 LMC which required a minimum of 2,812 square feet.
- 15. The maximum building footprint allowed is 1,242.6 square feet.
- 16. The existing building footprint is 542.2 square feet.
- 17. Front and rear yard setbacks are 10 feet minimum and 20 feet combined.
- 18. Side yard setbacks are 10 feet minimum on each side and 24 feet combined.
- 19. The existing house met standards of the 1979 LMC for the Historic District at the

time of construction including a variance on setback requirements reducing the front yard setback from 15 feet to 10 feet granted on August 28, 1979, and there are no documented changes since then.

- 20. When evaluated against current zoning requirements, the lot size and south side yard setback are out of compliance.
- 21. The side yard is an existing non-complying setback as long as the applicant does not change the southern footprint of the existing house. Currently no changes are proposed to this side yard setback and all new construction will have to comply with current setbacks.
- 22. The applicant has indicated a desire to construct an addition to the garage area along the north side of the house which would not impact the existing south side yard setback and would not increase the level of non-compliance for this standard.
- 23. The subject property is a shallow lot due to its triangular shape, and its depth ranges from 11 feet to 45 feet.
- 24. The minimum lot width allowed in the HRL zone is 35 feet.
- 25. The proposed lot width is 100 feet.
- 26. Parking requirements for a Single Family home are 2 spaces per dwelling unit.
- 27. The existing house has 2 off-street parking spaces.
- 28. Built McHenry Avenue exists on the west side of this property, platted McHenry Avenue exists on the east side of this property, and both portions of the street bisect to the north of this property.
- 29. On the south side of the property, half of the existing deck encroaches onto City property (Platted Third Street). There are also stone retaining walls surrounding the deck encroaching onto City property.
- 30. Along the east side of the lot, there are large stone retaining walls and landscaping along the original platted portion of McHenry Avenue encroaching onto City property.
- 31. Staff finds that the size of the property addressed at 302 McHenry Avenue will not change whether or not there are interior property lines.
- 32. If the property owner had removed the interior lot lines in 1979, which was not a requirement for the development of a house at the time, the variance request would not be necessary and the lot would be deemed legal and non-complying.
- 33. Literal enforcement of the current minimum lot size standard would prevent the applicant from expanding the existing garage over the interior lot line between the parcel of Lots 30 and 31 of Block 59 of the Park City Survey within the current setback and footprint requirements for the HRL zone.
- 34. This hardship is not self-imposed as the original construction of the house met the standards of the zone at the time the building permit was issued. The existing lot size and setbacks are a function of those standards.
- 35. The proposed variance in lot size would not change the boundaries of the property addressed at 302 McHenry and would maintain all other existing lot conditions.
- 36. The proposed addition expanding the garage area also does not increase the density of the property or the neighborhood.
- 37. There are special circumstances attached to this property that do not generally apply to other Properties in the same zone. This property is unique in that it has street frontage on all sides. Platted McHenry Avenue and built McHenry Avenue are

existing constructed roads, and platted Third Street is not constructed and belongs to the City.

- 38. Lots constructed under the 1979 LMC requirements which are under 3,750 square feet in size and do not have interior lot lines would be allowed to construct an addition to the garage of the house that meets all other current lot requirements.
- 39. A Historic District Design Review (HDDR) application must be submitted to approve the design of the addition, and Staff will review the plans to ensure that the addition is compatible and maintains the character, context, and scale of the historic district in line with Objective 15B of the General Plan.
- 40. The proposed addition and plat amendment will not be contrary to public interest and is consistent with the intent of the General Plan, Design Guidelines, and Land Management Code.
- 41. All findings within the Analysis section and the recitals above are incorporated herein as findings of fact.

#### **Conclusions of Law:**

- 1. Literal enforcement of the HRL zoning district requirements for this property causes an unreasonable hardship that is not necessary to carry out the general purpose of the zoning ordinance.
- 2. There are special circumstances attached to the property that do not generally apply to other properties in the same district.
- 3. Granting the variance is essential to the enjoyment of substantial property right possessed by other property owners in the same district.
- 4. The proposal is consistent with the General Plan.
- 5. The spirit of the zoning ordinance is observed by this application.
- 6. It can be shown that all of the conditions justifying a variance, pursuant to LMC § 15-10-9, have been met.

### **Conditions of Approval**

- 1. Conditions of Approval from the variance granted by the Board of Adjustment on August 28, 1979 shall continue to apply in reference to the HR-L zone.
- 2. A Plat Amendment, Historic District Design Review, and Building Permit are required before any construction may take place on this lot.

### <u>Order</u>

- 1. A variance to LMC Section 15-2.1-3 (A) that requires a minimum lot size of 3,750 square is hereby granted to allow a plat amendment creating a 2,930 square foot lot located at 302 McHenry Avenue.
- 2. The variance runs with the land.

### Exhibits

- Exhibit A Applicant's Statement
- Exhibit B Existing Conditions Survey
- Exhibit C Proposed Plat
- Exhibit D Aerial Photograph
- Exhibit E County Tax Map

Exhibit F – Applicant's Plat Narrative Exhibit G – Site Photographs

Variances shall be granted only if all of the following conditions are found to exist:

1. Literal enforcement of the Land Management Code would cause an unreasonable hardship for the Applicant that is not necessary to carry out the general purpose of the Land Management Code;

The lot fragments, and internal lot lines, at 302 McHenry Avenue are impractical (one owner; one building; one piece of property) AND prevent us from separately pursuing property improvements (according to necessary processes and within approved guidelines).

### 2. There are special circumstances attached to the Property that do not generally apply to other Properties in the same zone;

302 McHenry Avenue is currently comprised of 6 partial lots. From what we understand, the vast majority of homes in the area are on 1 lot.

**3.** Granting the variance is essential to the enjoyment of a substantial Property right possessed by other Property in the same zone;

Consolidating these lot fragments into 1 parcel will allow us to proceed with improvements to the home (according to necessary processes and within approved guidelines).

4. The variance will not substantially affect the General Plan and will not be contrary to the public interest;

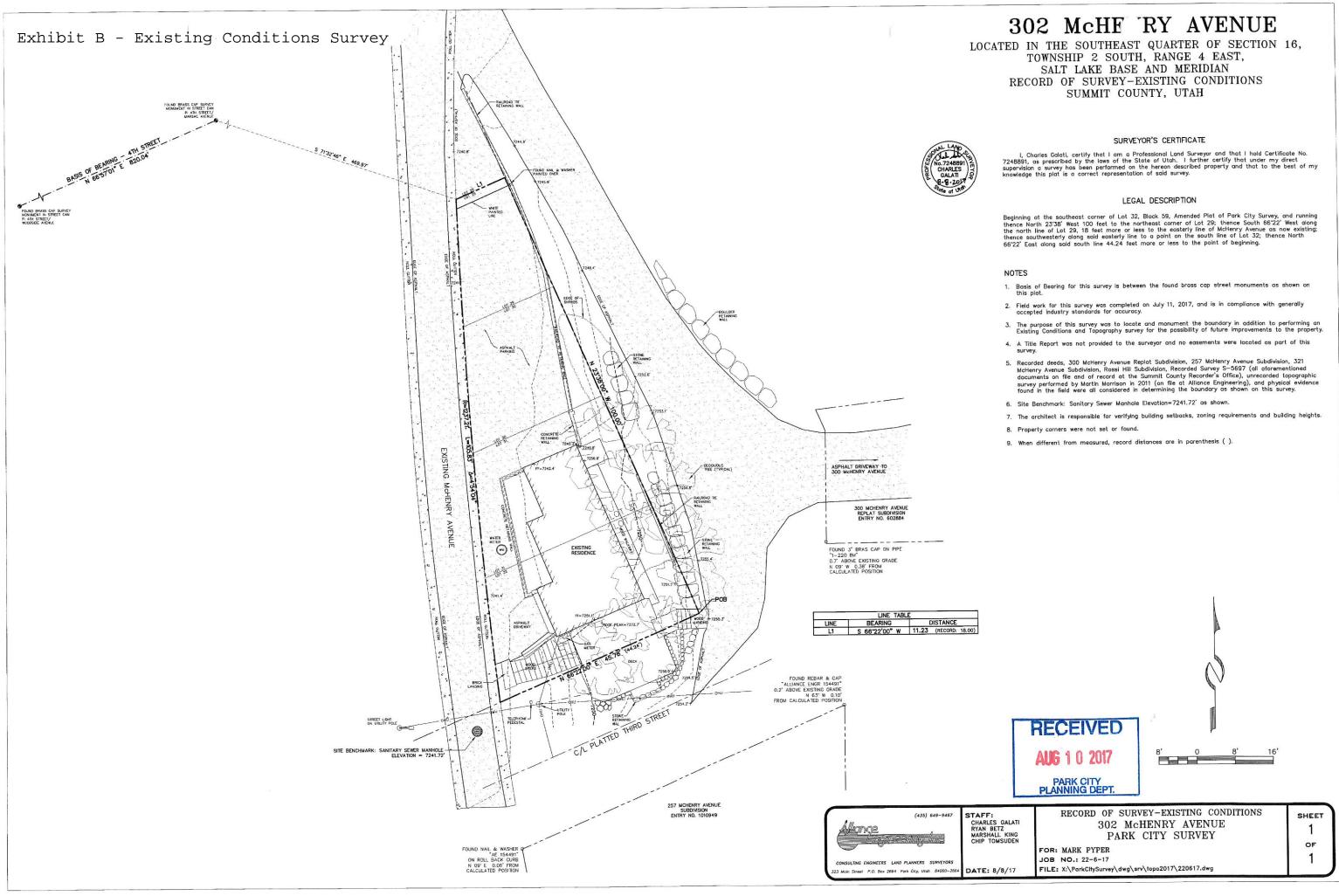
From what we understand, the vast majority of homes in the area are on 1 lot, and we seek the same result.

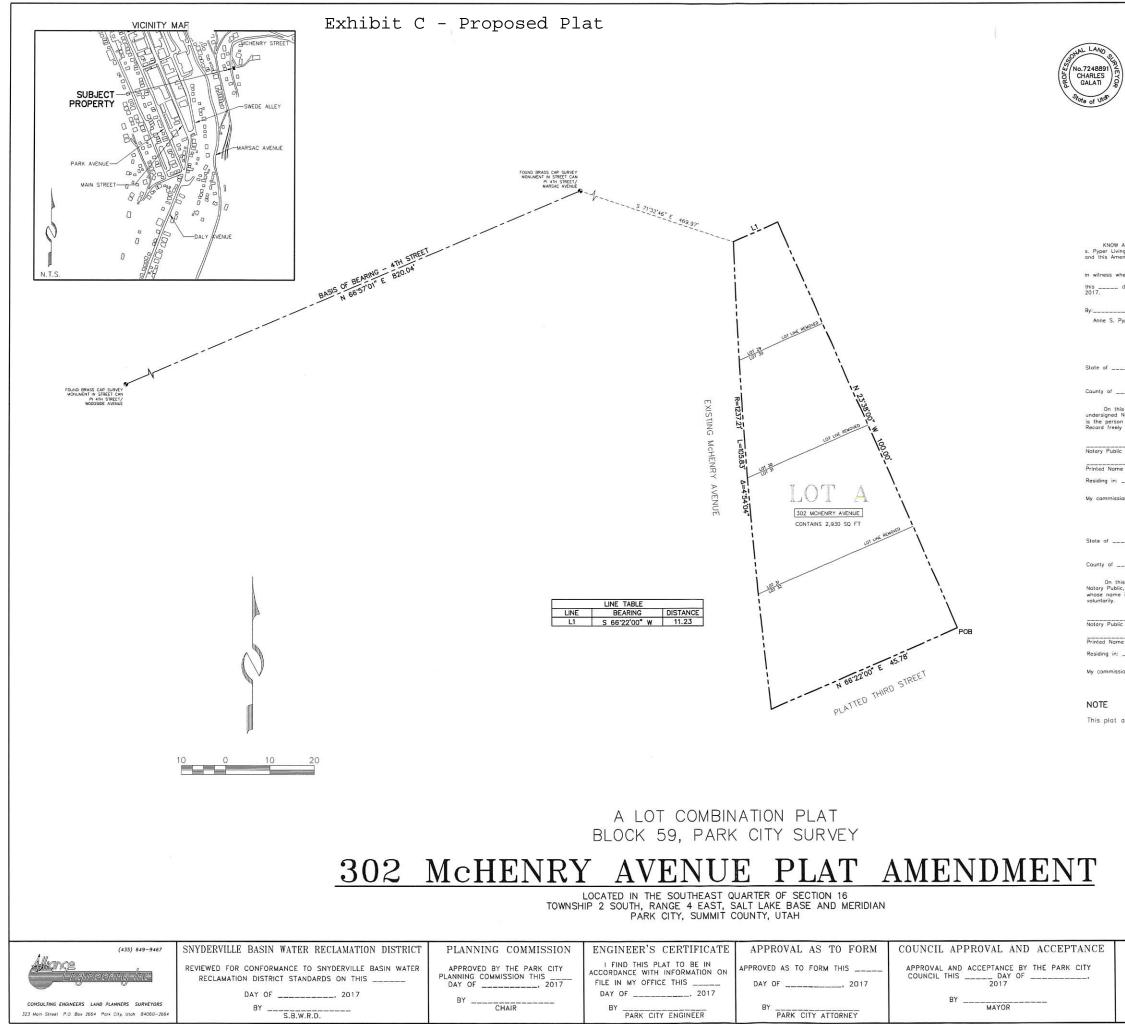
5. The spirit of the Land Management Code is observed and substantial justice done.

When we purchased the home in April of 2017, we were told that Park City prefers old partial lot properties to be "replatted" into 1 lot. We have spent money and time with reputable Park City companies to accomplish this, including a thorough title report review and a detailed survey.

Thank you for your consideration, and please let us know if we can provide additional information.

Mark and Randi Pyper Owners 302 McHenry Avenue markpyper@comcast.net 801 641-1501



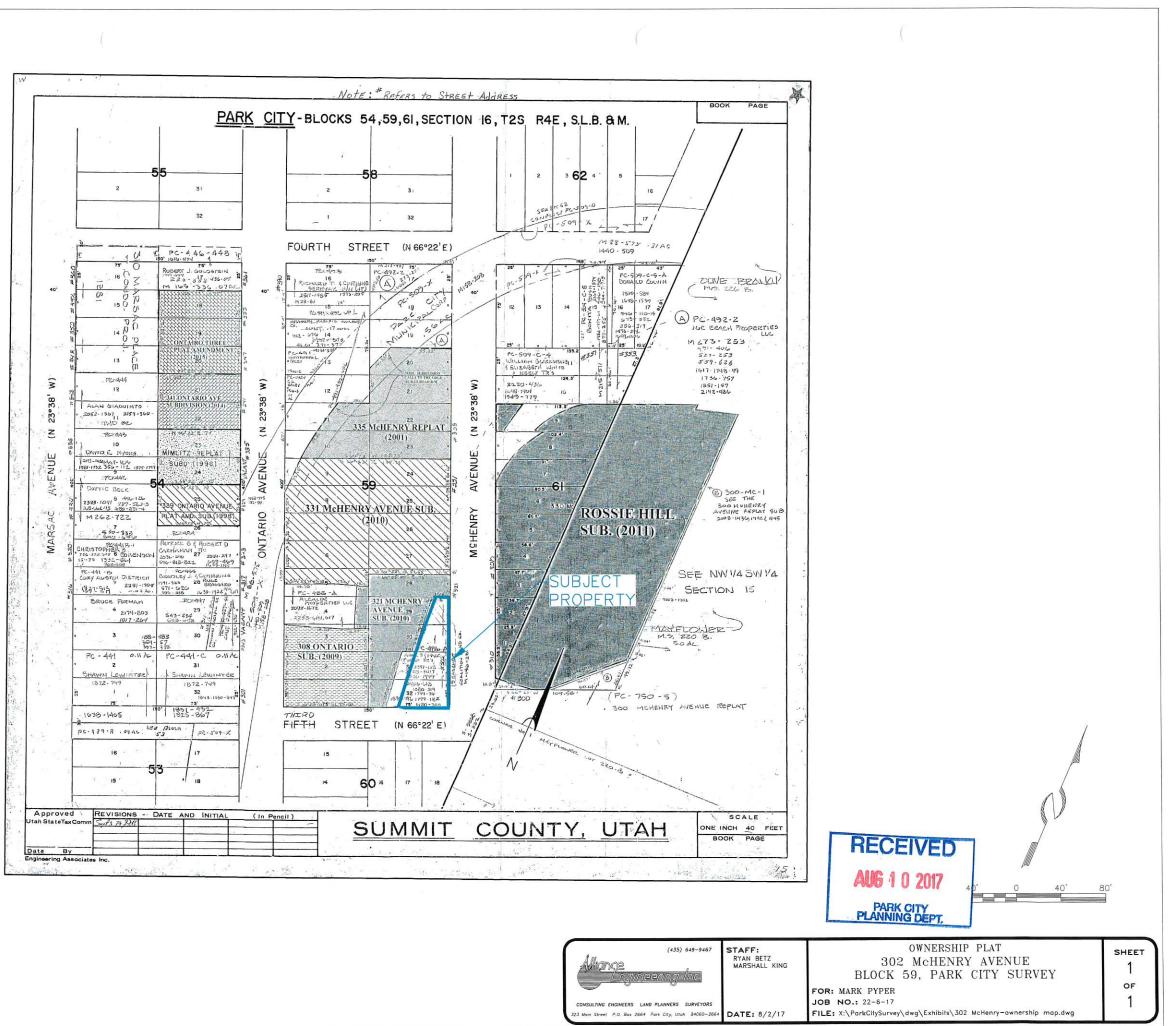


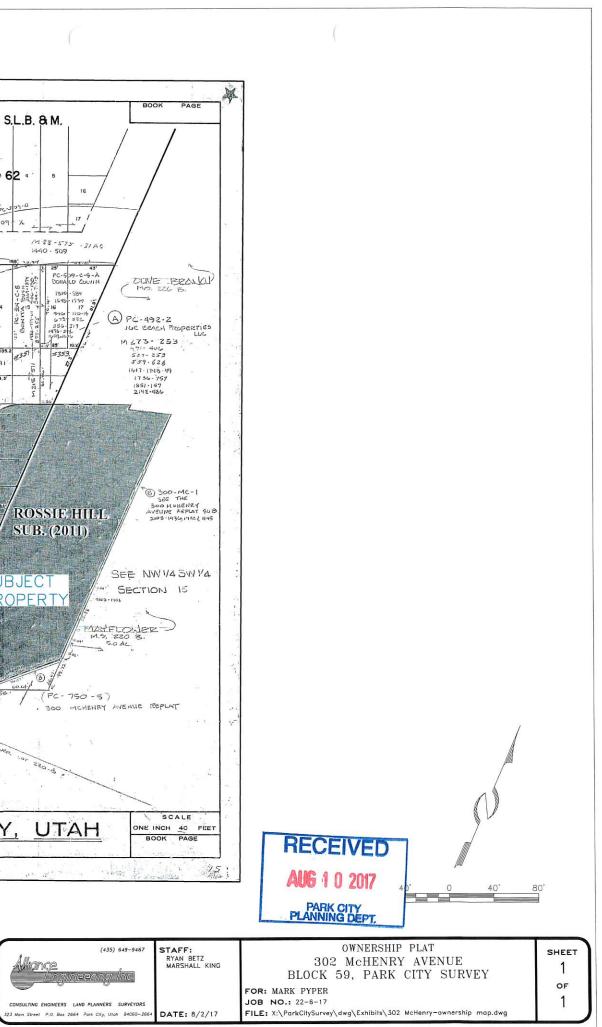
SUR	2'S CERTIFICATE		
I. Charles Galati, certify that	I am a Registered Land Surveyor and that I hold Certificate		
owners, 302 McHÉNRY AVENUÉ PLA that the same has been monument that the information on this plat is	laws of the State of Utah, and that by authority of the T AMENDMENT has been prepared under my direction and ted on the ground as shown on this plat. I further certify a accurate.		
BOUN	DARY DESCRIPTION		
Survey, and running thence North 2 29; thence South 66'22' West along the easterly line of McHenry Avenue	of Lat 32, Block 59, Amended Plat of Park City 23'38' West 100 feet to the northeast corner of Lat g the north line of Lat 29, 18 feet more or less to e as now existing: thence southwesterly along said th line of Lat 32; thence North 66'22' East along said to the point of beginning.		
OWNER'S DEDICATION AN	SERVE PERSONAL REPORT OF A CONTRACT OF A CON		
ALL MEN BY THESE PRESENTS THAT, Anne S. Pyper or ng Trust, dated March 21, 2007, and any amendmen nded Plat to be prepared and hereby consent to the	and Mark Pyper, trustees, or their successors in trust, under the Anne ts thereto, hereby certify that they have caused a survey to be made e recordation of this Amended Plat.		
nereof, the undersigned set her hand day of, 2017.	In witness whereof, the undersigned set hi hand this day of,		
	By:		
yper, Trustee	Mark Pyper, Trustee		
ACKNOWLEDGMENT			
ss: :			
s day of 2017, Natary Public, in and for said state and county. Ho whose name is subscribed to this instrument, and and voluntarily.	Anne S. Pyper, trustee, personally appeared before me, the wing been duly sworn, Anne S. Pyper acknowledged to me that she that she signed the above Owner's Dedication and Consent to		
2			
on expires:			
ACKNOWL	EDGMENT		
t			
\$ <b>5</b> :			
in and for said state and county. Having been d	, Mark Pyper, trustee, personally appeared before me, the undersigned uly sworn, Mark Pyper acknowledged to me that he is the person d the above Owner's Dedication and Consent to Record freely and		
	*		
a			
ion expires:			
amendment is subject to the Conditions o	f Approval in Ordinance 2017		
	DEACHUED		
	RECEIVED		
	AUG 1 0 2017		
	PARK CITY		
	PARK CITY PLANNING DEPT.		
	SHEET 1 OF 1		
B/10/17 JOB NO.: 22-6- CERTIFICATE OF ATTEST	17 FILE: X:\PCS\dwg\srv\plat2017\220617.dwg RECORDED		
I CERTIFY THIS PLAT MAP	STATE OF UTAH, COUNTY OF SUMMIT, AND FILED		
WAS APPROVED BY PARK CITY COUNCIL THIS DAY OF, 2017	AT THE REQUEST OF		
BYRCUTY RECORDER	FEE RECORDER		
FARE CITE RECORDER	TIME DATE ENTRY NO		





#### Exhibit E - County Tax Map





#### PARK CITY SURVEY, BLOCK 59, LOTS 29, 30, 21, & 32 (302 McHenry Avenue) August 4, 2017


#### PROJECT INTENT

The property at 302 McHenry Avenue is currently occupied by a single family residence. The historic lot lines as platted for portions of Lots 29, 30, 31, and 32 still exist. The owner desires to remove the lot lines and unify the property into one lot of record with the ultimate goal of remodeling the existing residence. Note that the legal description of record for the property calls to the easterly line of existing McHenry Avenue and that no portion of existing McHenry Avenue is owned by the applicant.





302 McHenry Avenue – looking northeasterly



302 McHenry Avenue – looking southwesterly



302 McHenry Avenue – looking south



302 McHenry Avenue – looking westerly