When recorded return to:

Snell & Wilmer L.L.P. 15 West South Temple, Suite 1200 Salt Lake City, UT 84101 Attention: Brad Cahoon 01062990 B: 2395 P: 1272

Page 1 of 26
Mary Ann Trussell, Summit County Utah Recorder
01/31/2017 04:18:57 PM Fee \$69.00
By Snell & Wilmer LLP
Electronically Recorded

EASEMENT AGREEMENT

Affects the following parcels: PC-S-55, RA-1, RA-2, RA-3

EASEMENT AGREEMENT

This EASEMENT AGREEMENT ("Agreement") is made as of this 17th day of January, 2017, between **SHARI LEVITIN**, as Trustee of the SHARI LEVITIN LIVING TRUST, dated January 30, 2009, and **LEE S. GERSTEIN**, as Trustee of the LEE S. LIVING TRUST, dated September 2, 2008, as tenants in common, of P.O. Box 1852, Park City, Utah (collectively "Grantor"), and **KING DEVELOPMENT GROUP, LLC**, a Utah limited liability company and **123-129 Ridge, LLC**, a Utah limited liability company, located in Park City, Utah (collectively "Grantee"). Grantor and Grantee are sometimes collectively referred to herein as "Parties" and individually as "Party".

RECITALS:

- A. Grantee owns real property situated in Park City, State of Utah, described on **Exhibit 1** to this Agreement ("**Grantee's Parcel**").
- B. Grantee is in the process of obtaining land use development, subdivision, and plat amendment approvals from Park City Municipal Corporation ("City") pertaining to a nine-home subdivision to be developed within the Grantee's Parcel (collectively, "Subdivision Plat").
- C. Grantor owns real property with a street address of 135 Ridge Avenue, Park City, Utah and more fully described on **Exhibit 2** to this Agreement ("**Grantor's Parcel**"); and
- D. Grantee desires to acquire the Easement (defined below) over a limited portion of Grantor's Parcel to provide, among other things, access and utilities to Grantee's Parcel, and Grantor desires to grant to Grantee the Easement on the terms and conditions set forth below.
- NOW, THEREFORE, in consideration of the matters set forth in the foregoing Recitals, the mutual covenants contained in this Agreement, and other good and valuable consideration, the receipt and sufficiency of which are hereby mutually acknowledged, the Parties agree as follows:
- 1. **Recitals.** The foregoing recitals to this Agreement are incorporated and made a part of this Agreement.
- 2. **Easement Grant.** Grantor hereby grants, bargains, sells and conveys to Grantee, its successors, assigns, transferees, lessees, and grantees, a non-exclusive right of way and easement over Grantor's Parcel for ingress to Grantee's Parcel and egress from Grantee's Parcel and for utilities over and within the Grantor's Parcel and to and from Grantee's Parcel as more particularly described on **Exhibit 3** to this Agreement ("**Easement**"). The Easement includes rights benefiting Grantee's Parcel and obligations burdening Grantor's Parcel. The Easement is perpetual and non-exclusive. The Easement includes (i) access for ingress to and egress from the Grantee's Parcel by vehicles and pedestrians; (ii) grading, regrading, constructing, reconstructing, repairing and maintaining a paved improved roadway and corresponding shoulders ("**Road**") that connects Grantee's Parcel to the intersection of Ridge Road, Sampson ^{24671665.5}

Avenue, and King Road and depicted on **Exhibit 3** to this Agreement; (iii) installing, maintaining, replacing and repairing infrastructure improvements and utilities (collectively "**Utilities**"); (iv) installing, constructing, erecting, maintaining, replacing and repairing a retaining wall within the area of the Easement depicted on **Exhibit 4** to this Agreement; (v) planting, maintaining, replacing, cultivating and pruning landscape vegetation within the area of the Easement depicted on **Exhibit 4** to this Agreement; and (vi) erecting, repairing, replacing and maintaining signs. The Road, Utilities and all other improvements described in this Section 2 or otherwise permitted under this Agreement in the Easement collectively comprise the "**Improvements**." Upon submitting Improvements plans to the City, Grantee shall submit a courtesy copy of the Improvements plans to Grantor. Upon its completion of the Improvements within the Easement, Grantee shall restore to its condition prior to its use or disturbance by Grantee that portion of the surface of Grantor's Property (other than the Improvements themselves) impacted by the construction of the Improvements within the Easement.

- 3. **Title.** Subject to all matters of record or otherwise discoverable by an inspection or survey of the Easement area, Grantor represents and warrants to Grantee that Grantor holds good title to Grantor's Parcel free and clear of any liens and encumbrances.
- 4. Covenants. Grantor's Parcel is burdened by and subject to the Easement and Grantee's Parcel is benefited by and subject to the Easement. The Easement touches and concerns and runs with both the Grantor's Parcel and Grantee's Parcel and is given for the sole benefit of persons owning an interest in Grantee's Parcel and their guests and invitees. The Easement may not be transferred, assigned or encumbered, nor may any sub-easements be granted, except as an appurtenance to the Grantee's Property or to an owner's association pertaining to Grantee's Property. Grantor's Parcel is held, transferred, sold, conveyed, used, occupied, rented, leased mortgaged or otherwise encumbered and subject to the Easement. Grantor will ensure that no building, structure or other above- or below-ground obstruction that may interfere with the purposes for which the Easement is granted is placed, erected, maintained, installed or permitted within the Easement by, on or in behalf, or at the direction of Grantor. The grants of the Easement, rights and privileges in this Agreement are independent of any contractual agreements undertaken by the Parties in this Agreement and a breach by either Party of any such contractual agreements will not result in any forfeiture or reversion of the Easement, rights and privileges granted in this Agreement.
- 5. **Indemnity & Insurance.** Grantee shall indemnify, defend and hold Grantor, its assignees and affiliates harmless from and against all claims (including, without limitation, personal injury and property damage claims), suits, judgments, settlements or demands, including reasonable attorney's fees, arising from the acts or omissions or the willful misconduct of Grantee, its contractors, agents, employees, successors and assigns, in improving, maintaining or otherwise using the Easement. Grantee shall obtain a comprehensive public liability insurance policy in an amount not less than \$3,000,000 covering personal injury, death or property damage occurring within the Easement ("**Insurance**"). The Insurance shall contain a waiver of subrogation clause whereby the insurer agrees to waive its right of subrogation against Grantor for any damage caused by any peril or event covered by the Insurance. Prior to the

commencement of grading on the Easement for the Road, Grantee will provide an original certificate of Insurance in a form reasonably acceptable to Grantor showing Grantor as an additional insured.

6. **Notices.** All notices are deemed to be duly given if personally served or sent by overnight express mail or courier service to the Parties at the following addresses and shall be complete upon receipt or refusal to accept delivery as indicated in the return receipt or in the receipt of such express mail or courier service:

If to Grantor:

Shari D. Levitin Lee S. Gerstein 1960 Sidewinder Drive, Suite 208 Park City, Utah 84060

with a copy to:

Ballard Spahr Andrews & Ingersoll 201 South Main Street, Suite 600 Salt Lake City, Utah 84111 Attn: Mark R. Gaylord

If to Grantee:

c/o Jerry Fiat Street Address for Delivery: PO Box 4581 Park City, Utah 84060

with a copy to:

Sheldon L. Baskin Suite 2300, 2 N. LaSalle Street Chicago, IL 60602

and with a copy to:

Bradley R. Cahoon, Esq. Snell & Wilmer L.L.P. 15 West South Temple St., Ste 1200 Salt Lake City, UT 84101

Joseph E. Tesch, Esq. Tesch Law Offices, P.C. PO Box 3390 Park City, Utah 84060 Any Party may, by notice to the other Party from time to time in the manner herein provided, specify a different address for notice purposes.

7. Payments & Easement Recording.

- a. Upon execution of this Agreement by the Parties, Grantee shall pay to Grantor the sum of \$25,000.00 U.S. in cash or immediately available funds ("First Payment"). The First Payment is nonrefundable to Grantee but shall be applied to the Final Payment (defined below). After Grantor receives the First Payment from Grantee, (i) Grantee may record this Agreement in the Office of the Recorder of Summit County, Utah ("Recorder") against the Grantor's Parcel and Grantee's Parcel, and (ii) Grantor immediately shall cease opposing Grantee's Subdivision Plat and withdraw Grantor's pending appeal of Grantee's Conditional Use Permit granted by the City.
- b. Grantee shall pay to Grantor the sum of \$387,500.00 U.S. in cash or immediately available funds (\$412,500.00 minus the \$25,000 First Payment) ("**Final Payment**") upon the earliest to occur of the following: (i) not more than 90 days after the recording with the Recorder of the Subdivision Plat, or (ii) not more than one year after Grantee abandons effort to obtain approvals for or to develop pursuant to the Subdivision Plat. Grantee shall have no right to access or use the Easement in any way until the Final Payment has been delivered to Grantor.

8. Construction and Maintenance.

- a. Grantee shall have the sole authority and responsibility to construct and maintain any Improvements placed by Grantee within the Easement area. Grantee shall maintain any such Improvements in good condition and repair at its sole expense. Notwithstanding the initial construction and location of any of the Improvements, Grantee may repair, modify, replace, upgrade, and reconstruct the Improvements installed by Grantee within the Easement area.
- b. Grantee shall (i) protect the Easement and Grantor's Parcel from mechanic's, materialmens' and other liens arising in connection with the construction and maintenance of the Improvements and (ii) indemnify and defend Grantor from and against any such liens and cause any such liens to be removed by payment or bonding within thirty (30) days of recording thereof.
- 9. **Compliance with Laws.** Grantee shall utilize the Easement in accordance with all federal, state, and local laws and regulations applicable to Grantee's use thereof. Grantee shall comply with all requirements and specifications of all applicable utility and similar providers and governmental authorities while using the Easement area.

10. **Miscellaneous.**

a. <u>Waiver</u>. No consent or waiver, express or implied, by any Party to or any breach or default by any other Party in the performance by such other Party of the obligations

thereof under this Agreement is a consent to or waiver of any other breach or default in the performance by such other Party of the same or any other obligations of such other Party under this Agreement. Failure on the part of any Party to complain of any act or failure to act of any other Party or to declare such other Party in default, irrespective of how long such failure continues, is not a waiver by such Party of the rights thereof under this Agreement.

- b. <u>Severability</u>. If any provision of this Agreement or the application thereof to any entity or circumstances is invalid or unenforceable to any extent, the remainder of this Agreement and the application of such provisions to any other entity or circumstance is not affected thereby and shall be enforced to the greatest extent permitted by law.
- c. <u>Status Reports</u>. Recognizing that any party may find it necessary from time to time to establish to third parties such as government agencies, accountants, banks, mortgagees or the like, the then current status of performance hereunder, the Parties each agree, upon the written request of the other Party, made from time to time by notice as provided in **Section 6** hereof, to furnish promptly a written statement (in recordable form, if requested) containing any reasonably requested information which pertains to (i) the status of this Agreement, or (ii) whether there are any defaults hereunder qualified to the best of the knowledge and belief of the party making such statement.
- d. <u>Terminology</u>. All personal pronouns used in this Agreement, whether used in the masculine, feminine or neuter gender, include all other genders; the singular includes the plural; and the plural includes the singular. Titles of sections of this Agreement are for convenience only, and neither limit nor amplify the provisions of this Agreement, and all references in this Agreement to sections thereof refer to the corresponding sections of this Agreement unless specific reference is made to the sections of another document or instrument.
- e. <u>Counterparts</u>. This Agreement may be executed in any number of counterparts, each of which is an original and all of which together comprise but a single instrument.
- f. <u>Exhibits Incorporated</u>. The exhibits attached hereto are incorporated in and made a part of the Agreement by this reference.
- g. <u>Binding Agreement</u>. The provisions of this Agreement apply to, inure to the benefit of and bind the Parties hereto and their respective heirs, transferees, successors and assigns thereof, including, without limitation, any mortgagee or trustee of a deed of trust acquiring an interest in any portion of the Grantor's Parcel or Grantee's Parcel thereon by reason of foreclosure, deed or assignment in lieu of foreclosure or purchase at foreclosure sale; but any such mortgagee or trustee of a deed of trust shall not incur or be required to assume any obligation under this Agreement unless and until such mortgagee or trustee of a deed of trust has so acquired an interest in any portion of the Grantor's Parcel or Grantee's Parcel, and then only such as may arise by operation of law by reason of privity of estate as limited by the provisions of this Agreement. Subject to the above, whenever in this Agreement a reference to any Party is

made, such reference includes a reference to the heirs, transferees, executors, legal representatives, successors and assigns of such Party.

- h. <u>Interpretation</u>. Each of the Parties has participated in the preparation of this Agreement, and no rule of construction applies construing this Agreement against either Party based on the claim that one Party was the drafter of the Agreement. This Agreement is deemed to have been made in Summit County, Utah.
- i. <u>Relationship of Parties</u>. No express or implied term, provision or condition of this Agreement constitutes the Parties as partners or joint venturers nor does anything herein create the relationship of landlord and tenant.
- j. <u>Non-Terminable Agreement</u>. No breach of the provisions of this Agreement entitle any fee title owner of the Grantor's Parcel or the Grantee's Parcel or other Party to cancel, rescind or otherwise terminate this Agreement, but such limitation does not affect, in any manner, any other rights or remedies which any Party may have hereunder by reason of any breach of the provisions of this Agreement. No breach of the provisions of this Agreement defeats or renders invalid the lien of any mortgage or deed to secure debt made in good faith for value covering the Grantor's Parcel or the Grantee's Parcel or any portion thereof or any improvements thereon.
- k. Remedies. In addition to any other rights or remedies available to Grantor at law or equity, in the event Grantee fails to comply with the provisions of this Agreement, Grantor may (but is not obligated to), after giving at least thirty (30) days' written notice to Grantee (or such shorter notice as may be reasonable under the circumstances, in case of an emergency), perform or cause to be performed such work or pay such sums as are necessary to comply with the terms of this Agreement. In such event, all sums reasonably expended and all costs and expenses reasonably incurred by Grantor in connection with such work shall bear interest from the date expended or incurred (as the case may be) until paid or otherwise satisfied in full at that rate of three percent (3%) per annum above the rate of interest established from time to time by Bank of America, N.A. or its successor as its prime rate, whether or not such rate is published, which rate of interest shall be adjusted with each change in such prime rate, and shall be paid promptly to Grantor by Grantee on written demand. Notwithstanding any provision in this Agreement to the contrary, in no event shall any party be liable to any other party for indirect, special, punitive, or consequential damages, including, without limitation, lost profits. All rights and remedies provided under this Agreement are cumulative and may be pursued singularly, in any combination, and in any order. The failure to enforce any of the terms and provisions contained herein is not a waiver of the right to thereafter strictly enforce the terms and provisions hereof.
- l. <u>Term</u>. This Agreement and the Easement, rights, restrictions, obligations and liabilities created hereby are perpetual to the extent permitted by law. To the extent applicable law limits the term of any of the foregoing, the term thereof shall be automatically

renewed for a period equal to the greater of twenty (20) years or the longest period permitted by applicable law.

- m. <u>Governing Law</u>. This Agreement is governed by and construed in accordance with the laws of the State of Utah.
- n. <u>Modifications</u>. This Agreement may be modified, amended or terminated in whole or in part, only by a written instrument executed and acknowledged by the then fee title owner of the Granter's Parcel and the then fee title owner of the Grantee's Parcel.
- o. <u>Non-Merger</u>. In the event that fee simple title to the Grantor's Parcel and the Grantee's Parcel is held simultaneously by a single owner, the Easement and the terms, covenants, and obligations set forth in this Agreement shall not automatically merge into the combined fee simple estate.
- p. <u>Non-Dedication</u>. Nothing in this Agreement is a gift or dedication of all or any portion of the Easement area for the general public or for any public purposes whatsoever, it being the intention of the Parties that the rights granted herein be strictly limited to the purposes expressed in this Agreement. However, a general easement is hereby granted to all police, sheriff, fire protection, ambulance, and all other similar emergency agencies or persons to enter upon the Easement area in the proper performance of their duties.
- q. <u>Attorneys' Fees</u>. If there is a dispute under or otherwise relating to the enforcement of this Agreement that is not resolved by mutual agreement between the Parties, the prevailing Party in such dispute shall be entitled to reimbursement by the non-prevailing Party for the costs and expenses (including without limitation attorneys' and arbitrators' fees) incurred by the prevailing Party in such dispute.

[Signatures On Following Page]

IN WITNESS WHEREOF, the parties hereto have executed this Agreement as of the day and date first above written.

GRANT SHARI	OR: D. LEVITIN, as Trustee of the SHARI
	N LIVING TRUST, dated January 30, 2009
By:	ri D. Levitin
	GERSTEIN, as Trustee of the LEE S. EIN LIVING TRUST, dated September 2, S. Gerstein
GRANT	TEE:
	DEVELOPMENT GROUP, LLC, mited liability company
Ву:	PCP, LLC, a Illinois limited liability company
By:	
	Ridge, LLC, imited liability company
Ву:	PCP, LLC, a Illinois limited liability company
Ву:	
ita.	

IN WITNESS WHEREOF, the parties hereto have executed this Agreement as of the day and date first above written.

GRANTOR: SHARI D. LEVITIN, as Trustee of the SHARI LEVITIN LIVING TRUST, dated January 30, 2009			
By: Shari D. Levitin			
GRANTOR: LEE S. GERSTEIN, as Trustee of the LEE S. GERSTEIN LIVING TRUST, dated September 2, 2008			
By: Lee S. Gerstein			
GRANTEE:			
KING DEVELOPMENT GROUP, LLC, a Utah limited liability company			
By: PCP, LLC, a Illinois limited liability company			
By: Sull Back- Its: Manager			
123-129 Ridge, LLC, a Utah limited liability company			
By: PCP, LLC, a Illinois limited liability company			

8

STATE OF Wah)	
COUNTY OF <u>Summi</u>) ss.	
On the day of LEVITIN, Trustee of the SHARI LEVIT acknowledged before me that she executed the	
	Notary Public
My commission expires: File 17,19	My residence is: Rock at
	NOTARY PUBLIC 1, ANCE FIRE 507497 COMMISSION EXPIRES FEBRUARY 17, 2018 STATE OF UTAH
STATE OF V	
STATE OF Vincology) ss. COUNTY OF Summit)	
GERSTEIN, Trustee of the LEE S. GERS	, 2017, personally appeared before me LEE S. FEIN LIVING TRUST, dated September 2, 2008, who igned the foregoing instrument on behalf of
	Notary Public
My commission expires: Feb 17, 19	My residence is: The City
	NOTARY FUBLIC LANCE FIRME 807497 COMMISSION EXPIRES FEBRUARY 17, 2018 STATE OF UTAM

9

24671665.5

STATE OF ILLINOIS) SS. COUNTY OF COOK)
On the 17th day of JANUARY, 2017, personally appeared before me SHELDON BASKIN who acknowledged before me that he signed the foregoing instrument on behalf of PCP, LLC, a Illinois limited liability company, the manager of KING DEVELOPMENT GROUP, LLC.
Notary Public
My commission expires: 12/14/18 My residence is: Z110 OAK AVE. NORTHBROOK, 16 60062
OFFICIAL SEAL JAMES T BUCHHOLZ NOTARY PUBLIC - STATE OF ILLINOIS MY COMMISSION EXPIRES:12/14/18
STATE OF ILLINOIS) SS. COUNTY OF COOK)
On the 17th day of JANUAR!, 2017, personally appeared before me 5 HELDON BASEIN who acknowledged before me that he signed the foregoing instrument on behalf of PCP, LLC, a Illinois limited liability company, the manager of 123-129 RIDGE, LLC.
Notary Public
My commission expires: 12/14/18 My residence is: 2110 OAK AVE.
OFFICIAL SEAL JAMES T BUCHHOLZ NOTARY PUBLIC - STATE OF ILLINOIS MY COMMISSION EXPIRES: 12/14/18

EXHIBIT 1 to Easement Agreement

[Grantee's Parcel Legal Description to Alice Claim and 123 and 129 Ridge to be added]

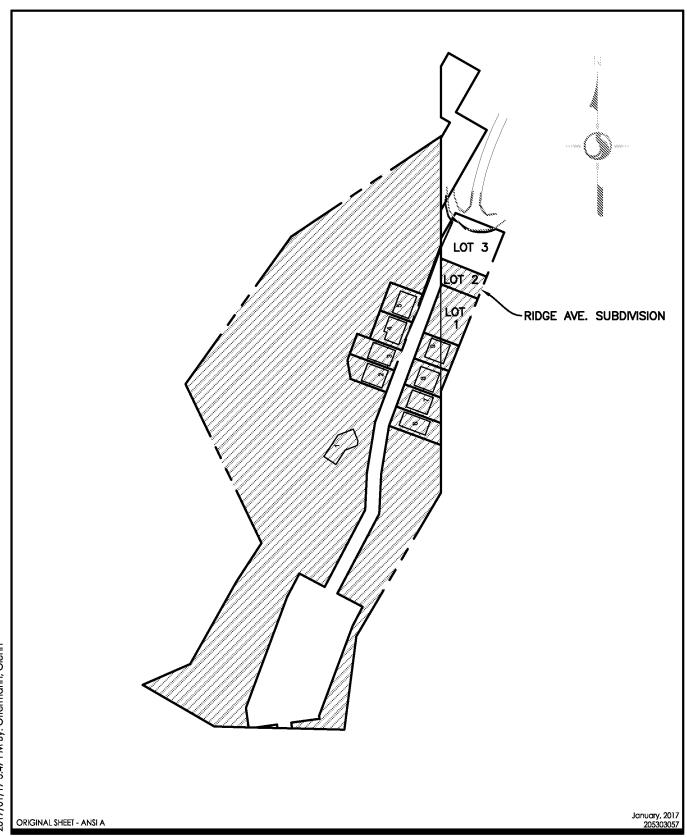




EXHIBIT 1
Grantee's Parcel

3995 South 700 East, Suite 300 Salt Lake City UT



Stantec Consulting Services Inc. 3995 South 700 East Suite 300, Salt Lake City UT 84107-2540

January 17, 2017

Tax Serial No. PC-S-55

Alice Lode Mining Claim, designated by the Surveyor General as Lot 3331, embracing a portion of the Northeast quarter of Section 21, Township 2 South, Range 4 East, SLB&M, and more particularly described as follows:

Beginning at corner No. 1, a pine post 4 inches square, marked 1-3331, with a mound of stone, from which corner No. I of Lot No. 655, the Park View lode claim, bears South 64 °26' West 283.4 feet distant; and the quarter section corner between Sections 16 and 21, Township 2 South, Range 4 East, Salt Lake Base and Meridian, bears North 22°33' West 1671 feet; distant; thence first course, magnetic variation 16°30' East, South 59°30' East 99 feet intersect line 1-2 of Lot No. 256, the Huron Mine lode claim at South 65°45' West 101 feet from corner No. 1; 267.4 feet intersect line 1-2 of said Lot No. 655; 566 feet to corner No. 2; thence second course, magnetic variation 16°33' East; North 7°34' East 145.2 feel intersect line 1-2 of said Lot No. 655; 340.3 feet to corner No. 3; thence third course, magnetic variation 16°40' East, North 30°54' East 301.9 feet intersect the West boundary line of the Northeast quarter of the Northeast quarter of said Section 21, 349.7 feet to No. 4; thence fourth course, magnetic variation 16°35' East, North 17°20' East, 788 feet to corner No. 5 on top of dividing ridge between Woodside and Empire Canyons, and not established; thence fifth course, magnetic variation 16°50' East, North 59°30' West 3 7 feet to witness corner to said corner No. 5, a pine post 4 inches square marked W.C. 5-3331, in mound of stones; 137.6 feet intersect line 2-3 of Lot 653, the Newell lode claim; 300.9 feet intersect West boundary line of the Northeast quarter of the Northeast quarter of said Section 21; 308.1 feet to a point from which discovery monument bears South 17°20' West 906 feet distant, 318.1 feet to corner No. 6; thence sixth course, magnetic variation 16°50' East, South 36° West 462.3 feet intersect line 2-3 of said Lot No. 653; 1, 122.2 feet to corner No. 7 identical with corner No. 2 of Lot 56, the Woodside lode claim; thence seventh course, magnetic variation 16°30' East, South 2°06' West 223.2 feet intersect line 3-4 of said Lot No. 56 at South 65°45' West 99.1 feet from corner No. 3, also intersect line 3-4 of said Lot 256, at South 65°45' West 99.1 feet from corner No. 4 and from said corner No. 4 corner No. 1 of said Lot No. 256 bears South 24°15' East 200 feet distant, 356.2 feet to corner No. 1, the place of beginning.

Expressly excepting and excluding from these presents all that portion of the ground, hereinbefore described, embraced in said mining claims or Lot No's. 56, 256, 653 and 655 and the Northeast quarter of the Northeast quarter of said Section 21, also those portions of survey No. 3057, the Grade Lode claim, in conflict with said Lot No's. 56, 256 and 655.

Also, Excepting therefrom, the following described tracts:

Design with community in mind

01062990 Page 15 of 26 Summit County



Beginning at Corner No. 7 of the Alice Claim, Mineral Survey No. 3331 (a part of Section 21, Township 2 South, Range 4 East, Salt Lake Base and Meridian); and running thence along the Westerly boundary of the Alice Claim North 36°05'04" East 185 feet; thence South 25°11' East 375 feet; thence South 29°44'07" West 198.23 feet; thence running North 25°11' West 400 feet, more or less, to the point of beginning.

Beginning at a point North 36°05'04" East 185 feet from the corner No. 7 of the Alice Claim, Mineral Survey No. 3331 (a part of Section 21, Township 2 South, Range 4 East, Salt Lake Base and Meridian); and running thence along the Westerly boundary of the Alice Claim North 36°05'04" East 94 feet; thence South 25°11' East 370 feet; thence South 33°28'50" West 96.50 feel; thence North 25°11' West 375 feet, more or less, to the point of beginning.

Also, excepting therefrom the following:

A strip of land thirty feet in width, i.e., fifteen feet on either side of a line located as follows:

Commencing at a point 110 feet Westerly from the Southeast corner of the Alice Lode Mining Claim, patented as lot 3331, located in the Northeast quarter of Section 21, Township 2 South, Range 4 East, Salt Lake Base and Meridian, and in the Uintah Mining District, Summit County, Utah; and running thence North 7°20' West 125 feet; thence North 20°49' East 224.3 feet; thence North 28°8' East 236.5 feet; thence North 3°13' East 80.7 feet; thence North 9°39' East 105 feet; thence North 20°47' East 730.6 feet, to the North end line of said claim; with the addition of 60 feet on either side of said strip of land commencing 100 feet from the Southerly end of said strip and extending 300 feet Northerly on each side of said of land.

Lot 1, Ridge Avenue Subdivision

All of Lot 1 of Ridge Avenue Subdivision, according to the official plat on file and recorded at the Summit County Recorder's Office as Entry No. 444460.

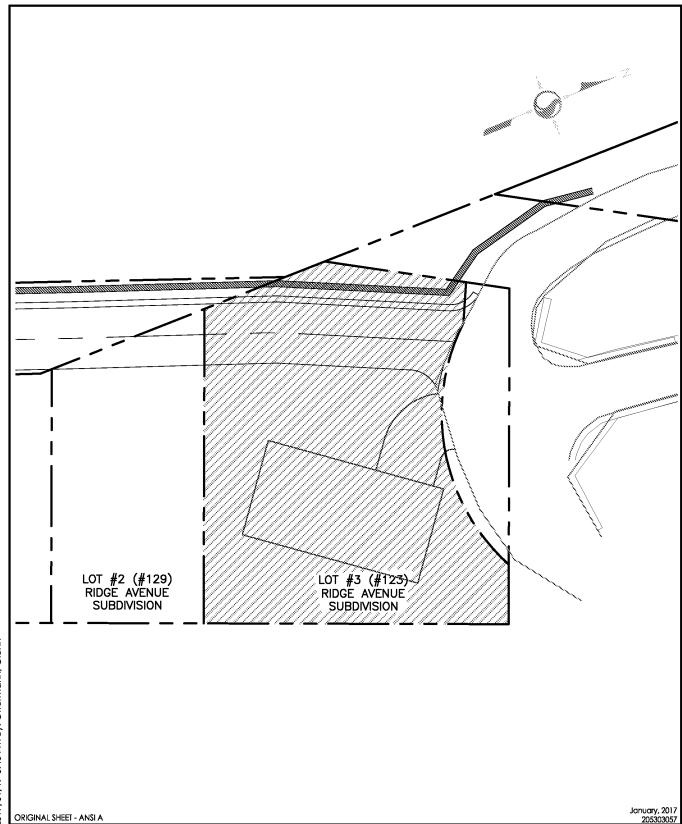
Lot 2, Ridge Avenue Subdivision

All of Lot 2 of Ridge Avenue Subdivision, according to the official plat on file and recorded at the Summit County Recorder's Office as Entry No. 444460.

EXHIBIT 2 to Easement Agreement

[Grantor's Parcel Legal Description to be added]

24671665.5





itle F)

EXHIBIT 2 Grantor's Parcel



Stantec Consulting Services Inc. 3995 South 700 East Suite 300, Salt Lake City UT 84107-2540

January 17, 2017

Exhibit #2

Lot 3, Ridge Avenue Subdivision

All of Lot 3 of Ridge Avenue Subdivision, according to the official plat on file and recorded at the Summit County Recorder's Office as Entry No. 444460.

Contains: 9,775 sq.ft

EXHIBIT 3 to Easement Agreement

[Easement maps and legal descriptions to be added]

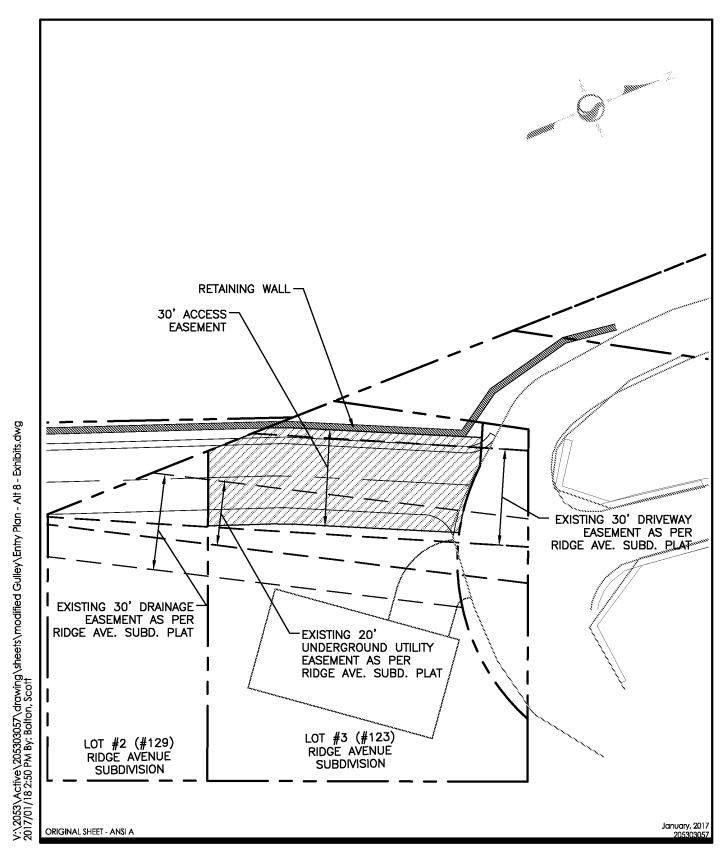




EXHIBIT 3
Access Easement

3995 South 700 East, Suite 300 Salt Lake City UT Tel. 801.261.0090

01062990 Page 21 of 26 Summit County



Stantec Consulting Services Inc. 3995 South 700 East Suite 300, Salt Lake City UT 84107-2540

January 11, 2017

Easement Across Lot 3, Ridge Avenue Subdivision

A 30.00 foot wide access easement, being a part of Lot 3 Ridge Avenue Subdivision, as recorded in the Summit County Recorder's Office as Plat Entry No. 444460, further described as follows:

Beginning on the southwest line of said Lot 3 which is 1312.81 feet North 89°06′26″ West along the section line and 678.70 feet South 0°26′00″ West from the Northeast corner of Section 21, Township 2 South, Range 4 East, Salt Lake Base and Meridian; running thence North 20°20′43″ East 1.33 feet to a point of curvature; thence northeasterly along the arc of a 115.00 foot radius curve to the right a distance of 9.17 feet (central angle equals 4°34′12″ and long chord bears North 22°37′49″ East 9.17 feet); thence North 24°54′55″ East 57.00 feet to the south line of a public street right of way; thence along said south line (2) two courses as follows: South 64°42′37″ East 8.65 feet to a non-tangent point on a curve and southeasterly along the arc of a 66.34 foot radius curve to the left a distance of 22.14 feet (central angle equals 19°07′10″ and long chord bears South 50°43′36″ East 22.04 feet) along said right of way to a point of non-tangency; thence South 24°54′55″ West 51.48 feet to a point of curvature; thence southwesterly along the arc of a 85.00 foot radius curve to the left a distance of 6.78 feet (central angle equals 4°34′12″ and long chord bears South 22°37′49″ West 6.78 feet); thence South 20°20′43″ West 20.29 feet to the south line of said Lot 3; thence along said Lot (2) two courses as follows: North 67°52′42″ West 23.41 feet and North 0°26′00″ East 19.39 feet to the point of beginning.

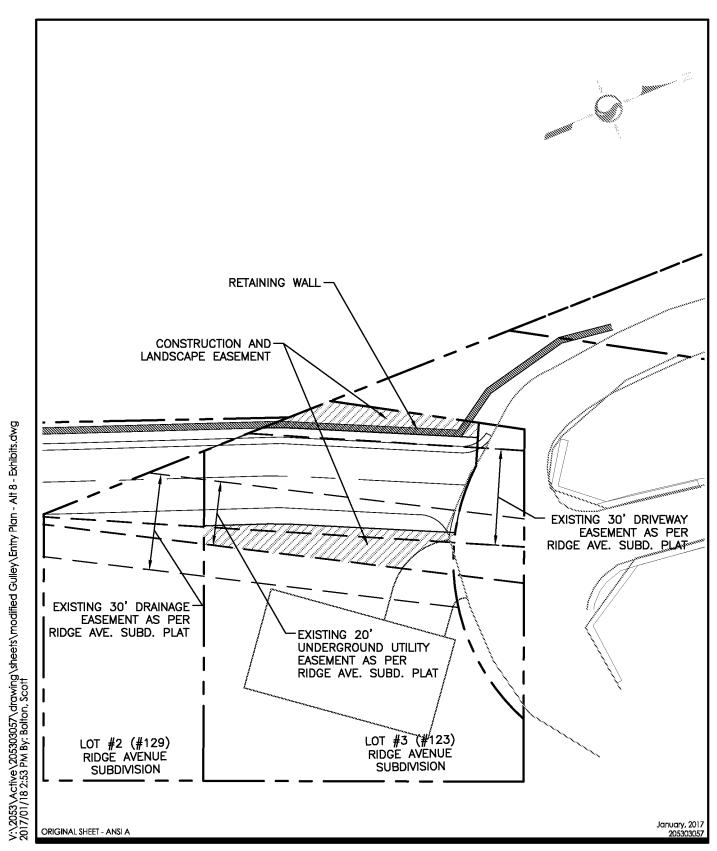
Contains: 2,411 sq.ft. or 0.055 acres

Design with community in mind

01062990 Page 22 of 26 Summit County

EXHIBIT 4 to Easement Agreement

[Construction and Landscape Easement maps and legal descriptions to be added]





3995 South 700 East, Suite 300 Salt Lake City UT Tel. 801.261.0090 Title

EXHIBIT 4
Construction and
Landscape Easement

01062990 Page 24 of 26 Summit County



Stantec Consulting Services Inc. 3995 South 700 East Suite 300, Salt Lake City UT 84107-2540

January 11, 2017

Landscape Easement (East) Across Lot 3, Ridge Avenue Subdivision

A Landscape and Construction easement being a part of Lot 3 Ridge Avenue Subdivision, as recorded in the Summit County Recorder's Office as Plat Entry No. 444460, further described as follows:

Beginning on the south line of said Lot 3 which is 1312.81 feet North 89°06′26″ West along the section line and 698.09 feet South 0°26′00″ West and 23.41 feet South 67°52′42″ East 23.41 feet from the Northeast corner of Section 21, Township 2 South, Range 4 East, Salt Lake Base and Meridian; running thence North 20°20′43″ East 20.29 feet to a point of curvature; thence northeasterly along the arc of a 85.00 foot radius curve to the right a distance of 6.78 feet (central angle equals 4°34′12″ and long chord bears North 22°37′49″ East 6.78 feet); thence North 24°54′55″ East 51.48 feet to the south line of a public street right of way and a non-tangent point on a curve; thence southeasterly along the arc of a 66.34 foot radius curve to the left a distance of 2.05 feet (central angle equals 1°46′03″ and long chord bears South 61°10′13″ East 2.05 feet) to a point of non tangency; thence South 15°29′30″ West 1.46 feet to a point on the south side of a concrete driveway and a non-tangent point on a curve; thence southerly along the arc of a 20.83 foot radius curve to the left a distance of 17.92 feet (central angle equals 49°16′57″ and long chord bears South 9°08′59″ East 17.37 feet) along said driveway t a point of non tangency; thence South 28°57′50″ West 62.37 feet to said south line of Lot 3; thence North 67°52′42″ West 5.73 feet along said line to the point of beginning.

Contains: 673 sq.ft. or 0.015 acres.

Design with community in mind

01062990 Page 25 of 26 Summit County



Stantec Consulting Services Inc. 3995 South 700 East Suite 300, Salt Lake City UT 84107-2540

January 11, 2017

Landscape Easement (West) Across Lot 3, Ridge Avenue Subdivision

A Landscape and Construction easement being a part of Lot 3 Ridge Avenue Subdivision, as recorded in the Summit County Recorder's Office as Plat Entry No. 444460, further described as follows:

Beginning at a southwest corner of said Lot 3 which is 1312.81 feet North 89°06′26″ West along the section line and 655.73 feet South 0°26′00″ West from the Northeast corner of Section 21, Township 2 South, Range 4 East, Salt Lake Base and Meridian; running thence North 30°18′18″ East 46.81 feet along the west line of said Lot 3 to the south line of a public street right of way; thence South 64°42′37″ East 4.65 feet along said right of way; thence South 24°54′55″ West 57.00 feet to a point of curvature; thence southwesterly along the arc or 115.00 foot radius curve to the left a distance of 9.17 feet (central angle equals 4°34′12″ and Long Chord bears South 22°37′49″ West 9.17 feet); thence South 20°20′43″ West 1.33 feet to the southwest line of said Lot 3; thence North 0°26′00″ East 22.97 feet along said line to the point of beginning.

Contains: 411 sq.ft. or 0.009 acres