


Treasure Hill is in Historic Old Town Park City

• Treasure Hill is in the historic district and must be compatible with the scale already established. From the <u>original</u> PC Planning Department report from 12/18/1985 on page 10.

Scale - The overall scale and massiveness of the project has been of primary concern. Located within the Historic District, it is important for project designed to be compatible with the scale already established. The cluster concept for development of the hillside area, while minimizing the impacts in other areas, does result in additional scale considerations. The focus or thrust of the review process has been to examine different ways of accommodating the development of the property while being mindful of and sensitive to the surrounding neighborhood.

- At the time of submittal for Conditional Use Approval the project must comply with the adopted codes and ordinances in effect at the time.
- This includes: <u>Historic District Design Guidelines</u>, <u>LMC</u>, and <u>PC General Plan</u>.
- That is the intent of the MPD approval & importantly the most restrictive governs.
- Treasure Hill is in the historic district and must be compatible with the scale already established.






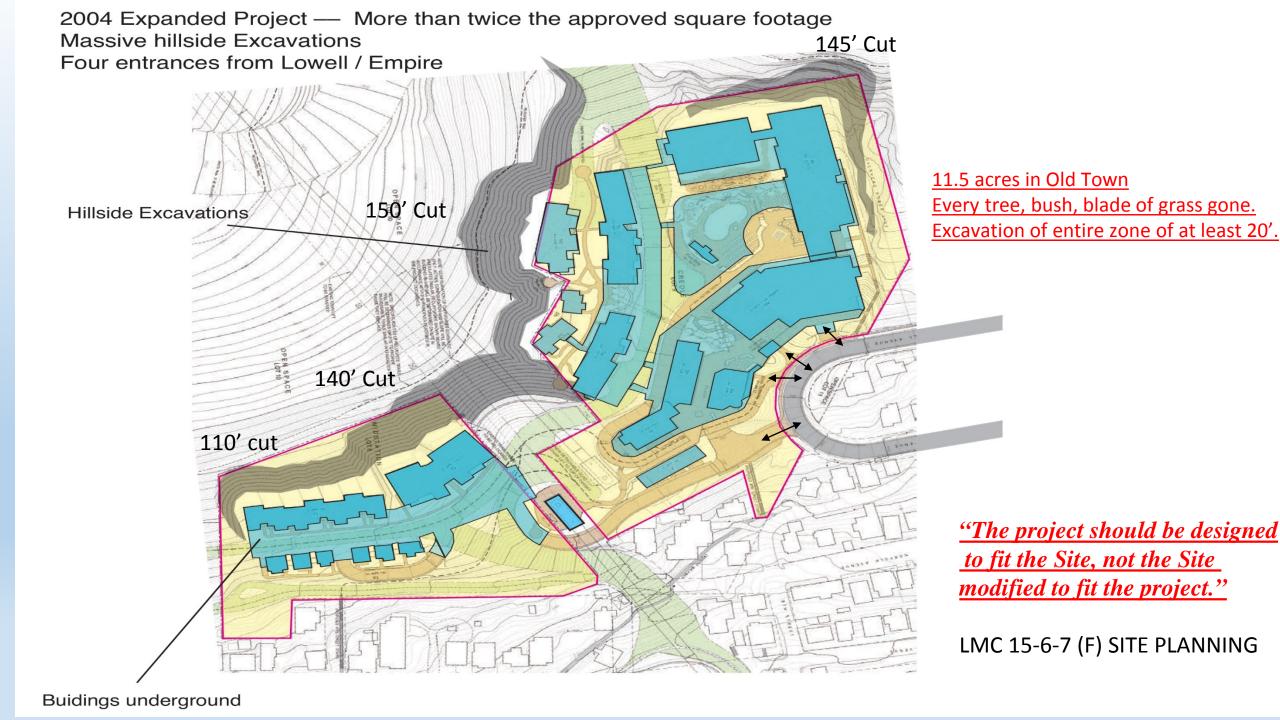


Treasure Hill Excavation



Treasure Hill Excavation

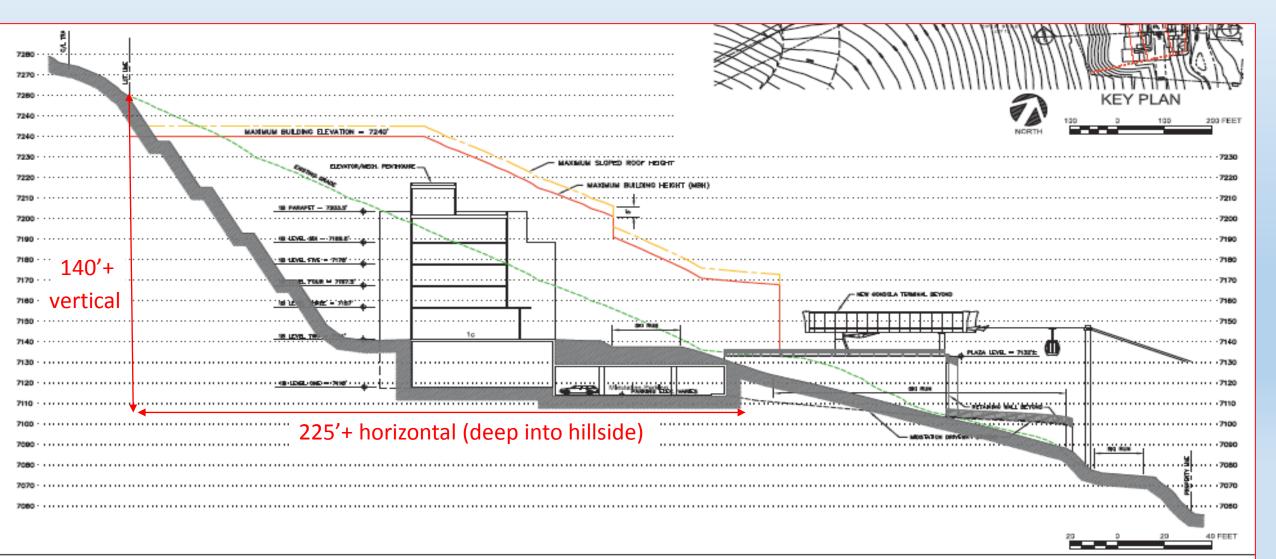




Mid-Station site: Most Visible from Main St.

MPE Section drawing S.2 through Bldg 1C Excavations of 80'- 140' MAX

NOTE: what was envisioned in 1985 approval is between the green & red lines



Story Poles





Treasure Model



Smaller Design

No MidStation
Buildings

No excavation! As originally envisioned

NOTE: the Extreme excavation ←





CURRENT TREASURE HILL PROJECT

- 1,100,000 sq. ft. of total development (more than 10 Park City Walmarts).
- 250,000 sq. ft. of underground parking.
- 100'- 150'+ high permanent excavation scars visible from all over town.
- Extensive blasting and dynamite that will be needed if approved.
- The largest convention center space in all of Park City and Summit County.
- 13 buildings including many high rise towers some over 10 stories high.
- Removal of all greenery on site. Then excavated down 20- 150'.
- Drastic changes to drainage throughout Old Town.
- Environmental damages like toxic waste disturbance and drinking water contamination.
- Irreversible Impacts vs. Conditional Use

1985- 1986 PC Planning Commission and City Council

It was clear in the last Planning Commission meeting that what the applicants requested in the 80's and what the Planning Commission and City Council approved were residential units—not a hotel.

Ann MacQuoid emphasized that what the Commission and Council approved were "residential condo units." She said, "We did not approve a hotel of one, two, three, four, or five stars."

1983 LMC 7.14.1 Land Uses

7.14. SCHEDULE OF REQUIREMENTS - LAND USE TABLES

LAND USE TABLES (Continued)		1										
USE DESCRIPTION	Е	RD	RDM	R-1	HR-1	RM	GC	нсв	RC	LI	ROS	HRL
Hotel, motel, inn, boarding house with 16 or more rooms	c^1	c^1	c^1	*	*	*	A	Α	A	*	*	*
Hotel, motel, inn, boarding house with fewer than 16 rooms	c ¹	c^1	c ¹	*	*	c^1	Α	A	Α	*	*	*
Master planned development including service and limited retail commercial support services	С	С	С	*	*	*	С	С	С	*	*	*
Master planned development with residential and transient lodging uses only	С	С	С	С	С	С	С	С	С	*	*	*
Master planned developments with moderate income housing density bonus	С	C	С	*	(*	С	C	*	C	*	*	(*)

REFERENCE NOTES:

Permitted uses are designated by the letter "A". Conditional uses are designated by the letter "C". Prohibited uses are designated by an asterick "*".

These uses are allowed within the zone only as a part of a master planned development, and not as an isolated land use.

"THIS PROPOSAL NOT ANYWHERE CLOSE TO BEING IN COMPLIANCE."

- 1) The Sweeney's have an MPD approved and finalized in 1986. We all agree on this.
- 2) If they have an approval, then why hasn't anything been built for over 30 years?
 - a) The Sweeney's MPD approval requires a Conditional Use Permit to build anything.
- 3) There are 2 wheels on this bicycle and Sweeney's only have 1 wheel.
- 4) Why do they need a CUP?
 - a) Because their project is not an approved use in the historic zones within which they want to build.
- 5) The Sweeney's have come to PCMC & the planning commission many times over the last 30 years.
 - a) No CUP has ever been approved. Why?
 - i. Their proposals are never anywhere close to being in compliance for a CUP.
 - ii. The project's size, mass, scale, & densities are always too large and impactful.
 - iii. Yet every time they come back with larger, more impactful, designs, this one has been ongoing for over 12 years.
- 6) The same project has come back again to us after 12 years. Why?
 - a) Sweeney's are hoping that new planning commissioners, planning dept. staff, and city council will give them what no one else has in 30 years. A CUP approval.
- 7) This new project is not a conditional use whatsoever.
 - a) PC can revoke a conditional use permit when the applicant fails to meet the required mitigations.
 - b) Can you revoke 150' high vertical excavations into the hillside?
- 8) What is truly required for this project is a new MPD application due to the extreme modifications over the years. LMC 15-6-4.

What is truly required for this project is a new MPD application due to the extreme modifications over the years.

ARK CITY MUNICIPAL CODE - TITLE 15 LMC, Chapter 6 - Master Planned

15-6-4

(I) MPD MODIFICATIONS.

Developments

Changes in a Master Planned Development which constitute a change in concept, Density, unit type or configuration of any portion or phase of the MPD will justify review of the entire master plan and Development Agreement by the Planning Commission, unless otherwise specified in the Development Agreement. If the modifications are determined to be substantive, the project will be required to go through the pre-Application public hearing and determination of compliance as outlined in Section 15-6-4(B).

• MPD MODIFICATIONS for this project vs. 1986 MPD Approval:

- Extreme increases in density.
- o Extreme increases in size, mass, scale.
- Extreme excavation (LMC 15-6-7: project designed to fit site)
- Every tree, bush, blade of grass removed and excavated down 20' min.
- Changing Uses/ Concept:
 - o Hotel vs. Residential use.
 - o Increased Commercial uses.
 - o TimeShare ownership.
 - Convention Center.
 - Mine Tour.
 - o Film Screening Venue, etc...
- No respect for Historic District Design Guidelines (required).
- No respect for the Historic Old Town neighborhood & neighbors.
 - Rebuild streets: Lowell, Empire, & Crescent Tramway.
 - Change parking regulations.
 - o Rebuild all utilities: sewer, water, power all through Old Town.
 - o Bring thousands of tractor trailer trucks through Old Town.

THIS PROPOSAL NOT ANYWHERE CLOSE TO BEING IN COMPLIANCE AND SHOULD BE DENIED.

