

### HISTORIC PRESERVATION BOARD OCTOBER 15, 2007 MARSAC MUNICIPAL BUILDING 12:00 PM – NOON

REGULAR MEETING - NOON ROLL CALL PUBLIC COMMUNICATIONS STAFF/BOARD MEMBER'S COMMUNICATIONS AND DISCLOSURES Historic district design assessment forum discussion Historic incentive grants budget update APPROVAL OF MINUTES OF SEPTEMBER 10, 2007

APPROVAL OF MINUTES OF SEPTEMBER 10, 200 APPROVAL OF MINUTES OF OCTOBER 1, 2007

CONSENT AGENDA

PUBLIC HEARINGS/DISCUSSION/ACTION ITEMS

## Page #

- 23 166 Daly Avenue Grant (Public hearing and possible action)
- 43 1102 Norfolk Avenue Determination of Historical Significance (Public hearing and possible action)

## ADJOURN

Pursuant to the Americans with Disabilities Act, individuals needing special accommodations during the meeting should notify the Park City Planning Department, 615-5060, prior to the meeting.

Published: October 6, 2007 Posted: October 5, 2007 **STAFF/BOARD COMMUNICATION** 

## Historic Preservation Board Staff Report



Author: Subject: Date: Type of Item: Patrick Putt HPB Training October 11, 2007 Informational

Sustainability Department

Dina Blaes and I will be at Monday's meeting to present the first pass of data analysis from the recently completed community Historic District Design Assessment Forums. In addition to a discussion of the initial findings, we will be looking to gather further questions the HPB may have in order to go back and extract additional information from the data.

# Historic Preservation Board Memorandum



**Planning Department** 

Author:Patricia AbdullahSubject:Historic Incentive Grants Budget UpdateDate:October 15, 2007Type of Item:Informational

Per the request of the Historic Preservation Board on September 10, 2007 I have enclosed a current accounting of the Historic Incentive Grant budgets for the City that includes the capital project budget minus allocated monies from awarded grants that have not been finalized.

MAIN STREET RDA		
Current Budget Funds	\$	58,658.00
Allocated monies to date	\$	45,556.40
Total Budget Funds Available	\$	13,101.60
LOWER PARK RDA FY 2007 Budget Funds	\$	244,026.00
FY 2008 Budget Funds	\$	25,000.00
Current Budget Funds	\$	269,026.00
Allocated monies to date	\$	40,472.37
Total Budget Funds Available	\$	228,553.63
	-	

CIP FUND - GENERAL FUND TRANSFER **	

Total Budget Funds Available	\$ 101,069.00
Allocated monies to date	\$ -
Current Budget Funds	\$ 101,069.00

\*\* The CIP - General Fund is a fund that is allocated from the General Fund and distributed throughout Capital Projects for the discretionary use and distribution within that Capital Project in conjunction with any internal policies of the managing department. It is to be used after the budgeted funds within that project are depleted.

**MINUTES OF SEPTEMBER 10, 2007** 

PARK CITY MUNICPAL CORPORATION HISTORIC PRESERVATION BOARD MINUTES OF SEPTEMBER 10, 2007

BOARD MEMBERS IN ATTENDANCE: Ken Martz, Mark Huber, Gary Kimball, Puggy Holmgren

EX OFFICIO: Patrick Putt, Brooks Robinson, Katie Cattan, Ray Milliner, Patricia Abdullah, Mark Harrington

REGULAR MEETING ROLL CALL

Chair Martz called the meeting to order at 12:10 p.m. and noted that all Board Members were present except for David White and Todd Ford, who were excused.

PUBLIC COMMUNICATIONS

There was no comment.

#### STAFF/BOARD MEMBERS COMMUNICATION

Board member Holmgren raised the concern of the current meeting time at noon and asked about the possibility of doing either a morning or evening meeting. Planner Robinson felt that Staff would have no objections to moving the meeting time and remembered that noon was more convenient for previous members of the Board. Board member Huber remembered that Staff had issues with numerous night meetings but he would also be open to changing the current time as he felt rushed but that he would like to include members Ford and White before making any decisions.

Chair Martz was open to the possibility of shifting the meeting times and Board member Kimball stated any time would be appropriate for him.

APPROVAL OF MINUTES OF AUGUST 6, 2007

MOTION: Board Member Holmgren moved to approve the minutes of August 6, 2007 as written. Board Member Kimball seconded the motion.

VOTE: The motion passed unanimously.

PUBLIC HEARING/DISCUSSION ITEMS

368 Main Street - Grant

Planner Milliner reminded the Board that 368 Main Street was awarded a grant on May 7, 2007 for \$10,275 to restore brickwork on the front and north facades of the building. The applicant is now requesting additional grant funds to restore failing brick work on the rear façade, re-roof the building, and to pay labor and a project fee.

The total cost of the proposed renovations identified is \$38,405.40. As the program is a matching grant, only half of the total cost (\$19,202.70) is eligible to be granted.

Staff found that the proposed restoration of the brickwork on the building is eligible for grant money, however, the Board does not traditionally grant money to replace roofs, or for project fees. Therefore, Staff recommended that the Board grant the applicant money for the requested masonry work and the labor cost in the amount of \$8,125.00.

Board member Huber requested to see how much monies were available before awarding anything and also asked that such a balance be presented every time a grant is requested.

Chair Martz stated he was in favor of awarding the grant and Board member Huber clarified that he was in favor of the grant but he wanted to know the remaining balance of monies available before awarding anything. Chair Martz postponed the discussion until budget figures could be provided.

#### 221 Main Street – Eco-shake discussion

Planner Cattan stated that pursuant to Land Management Code, section 15-11-6 (F) the Historic Preservation Board may provide advice and guidance on request of the property owner or occupant on the construction, restoration, alteration, decoration, landscaping, or maintenance of any cultural resource, and property within the Historic District, or neighboring property within a two block radius of the Historic District. Planner Cattan requested that the Historic Preservation Board review the recycled composite shingles and make a determination of whether the material is in compliance with the Historic District.

After examining the example products Chair Martz expressed concerns about the fire rating of the product. Craig Elliott said that the fire rating was of the same standards of structures within close proximity of where the product would be used. Planner Robinson responded to Chair Martz question regarding sheen by stating that Staff felt the example products sheen should not be an issue and that other Staff had discarded other products like Eco-Star.

Board member Huber cautioned that there might be problems resulting from the Board allowing some brands but not others of the same product type. Planner Cattan stated that the Staff currently does that with metal roofs by requesting samples and presenting them to the Board if Staff cannot make a clear determination based on the Historic Guidelines.

MOTION: Board member Huber motioned to find the Eco-shake product to be appropriate for new and renovated structures and that similar products may be deemed appropriate in a case by case basis. Board member Kimball seconded the motion.

VOTE: Motion carried unanimously.

#### 368 Main Street – Grant (continued discussion)

Staff member Abdullah reported that there was \$58,657 budgeted for the Main Street RDA but that amount did not account for any funds allocated from previously awarded

grants.

Chair Martz felt that the buildings significance should allow for the additional grant and Board member Huber agreed but felt that only \$3,000 should be awarded at this time due to lack of accurate accounting of funds. He requested a budget discussion be added to the next agenda. Board member Holmgren agreed with awarding them only \$3,000.

Discussion ensued between the applicant and Board members in regards to the current safety issues and possibility that the owner would not approve any renovations unless the grant was approved. The applicant was advised that Board could revisit the remaining amount after the work is done but that there would be no guarantee of any additional award.

MOTION: Board member Huber motioned that a \$3,000 grant be awarded for brick and masonry work to the rear façade of 368 Main Street. Board member Holmgren seconded.

VOTE: Motion carried unanimously.

The meeting adjourned at 1:05 p.m.

Approved by

Ken Martz, Chair Historic Preservation Board **MINUTES OF OCTOBER 1, 2007** 

PARK CITY MUNICPAL CORPORATION HISTORIC PRESERVATION BOARD MINUTES OF OCTOBER 1, 2007

BOARD MEMBERS IN ATTENDANCE: Ken Martz, Todd Ford, Mark Huber, Gary Kimball, David White

EX OFFICIO: Patrick Putt, Brooks Robinson, Patricia Abdullah, Mark Harrington, Dina Blaes

REGULAR MEETING ROLL CALL Chair Martz called the meeting to order at 5:08 p.m. and noted that all Board Members were present except for Puggy Holmgren, who was excused.

PUBLIC COMMUNICATIONS There was no comment.

STAFF/BOARD MEMBERS COMMUNICATION There was no comment

PUBLIC HEARING/DISCUSSION ITEMS

Historic Building Inventory - Adoption

Chair Martz advised the public on the process of the hearing and disclosed that he knew some of the people that would be offering public input before opening the floor to Staff. Planning Director Putt stated that pursuant with the Land Management Code, section 15-11-12: Historic Preservation-Determination of Historical Significance the Planning Department maintains a list of Historically Significant buildings located within Park City. On May 16, 1994 the Historic District Commission adopted the first edition of the list of historically significant buildings.

Using the criteria set forth in Land Management Code, section 15-11-12 (A): Determination of Historical Significance-Standards of Review the City's Historic Preservation Consultant Dina Blaes and Beatrice Luftkin conducted a citywide Historic Build Inventory. 571 properties were identified by Mrs. Blaes and Mrs. Luftkin as either undeniably or possibly historic sites utilizing previously completed surveys including; the 1979 Park City Main Street Historic District survey, the 1982 citywide survey, and the 1984 and 2000 (update) Residences of Mining Boom Ear Park City survey. They then conducted an inventory fieldwork survey and finalized the Historic Building Inventory to include 416 historically significant properties.

Planning Director Putt wished to clarify that the Land Management Code has not changed in criteria or standard and that the property owner still has the right to request a formal hearing with the Historic Preservation Board for a Determination of Historical Significance (provided that the property has not previously had a formal Determination of Significance hearing before the Board).

Any Final Action regarding the adoption of the Historic Building Inventory in its entirety may be appealed to the Board of Adjustment within ten (10) calendar days of the Historic Preservation Board.

Staff recommended that the Board adopt the Historic Building Inventory with minor corrections as follows;

- Page 2 "East of 55 King Road" should read as 15 Anchor Avenue, Parcel PC 678
- Page 3 "347 Main Street" should read as 347, 355, and 357 Main Street
- Page 5 "341 Ontario Ave" should be removed from the list as it is a vacant lot

Chair Martz questioned why 811 Park Avenue and 817 Park Avenue were not on the list and Mrs. Blaes responded that they were on the initial iteration of the list but with changes that were approved they would no longer meet the criteria set forth in the Land Management Code.

Chair Martz then opened the floor to public hearing and asked that all concerned parties state their name and the property they wish to address.

Ron Whaley wished to challenge 319 Park Avenue on the Historic Building Inventory as he felt the property did not meet the 6 criteria necessary to be on the list. Eleanor Griffin also challenged her property at 1109 Park Avenue as the building has an aluminum roof and vinyl siding.

Diane Newland who objected to her property of 1455 Woodside Avenue being on the Historic Building Inventory also feared that people who live outside Park City would be not able to meet the 10 day appeal time limit. Mrs. Newland was also raised concerns that the inventory might include inconsistencies as she felt there was a property on Sampson Avenue that was older than her own but was not present on the list.

Planning Director Putt stressed that individual hearings for Determinations of Historical Significance have no time limit and that the 10 day appeal period pertained to the adoption to the Historic Building Inventory list as a whole.

Mrs. Newland added that she was confused as to why her house, which had previously never been deemed historic, would now be added to this list when it has aluminum siding, roof, and windows. Planning Director Putt said that he could provide the worksheets and information used to make the determination and that information was also available from the City's website.

Mike Hernhand from 560 Deer Valley Drive expressed concern that the City's consultant was not from Park City and did not wish his property to be on the list.

Gary Knudson raised the question of why the people of Park City aren't allowed to be involved in the historic process, particularly in regards to the first adopted list in 1997 where the lower Park Avenue area raised concerns regarding historic property but the historic Board disregarded their concerns.

Planning Director Putt responded that the City Council has directed the City to historical preservation and that the Historic Preservation Board has an obligation to uphold that directive. He also noted that there were pending Land Management Code Amendments that would include several meetings that would involve the community.

Chair Martz opened the floor to Board comments. Board member Kimball questioned why 9 properties on the list that did not have parcel numbers included and he was answered that Staff was working to locate those parcel numbers and they would be included in the final document.

Board member Huber stressed that there would be no change in the zoning ordinance and that anyone outside the historic district would have the same rules apply. Planning Director Putt responded that there would be no changes to the process for historical significance.

Board member Kimball was concerned that not all properties were listed in the Historic Building Inventory and sited that his coal shed on 664 Woodside was on the list but other high profile sheds were not listed. Dina Blaes answered that accessory structures were only included if there was a primary structure to connect it with.

Board member White and Board member Ford stated they were comfortable with the list. Chair Martz added that he felt the Historic Building Inventory was the key to protecting the historic district and that it was a very important tool to help protect the historic properties of Park City and he was in favor of having this list to use a baseline.

MOTION: Board member Huber motioned to approve the Historic Building List as recommended by Staff with the changes discussed. Board member White seconded the motion. Motion carried.

The meeting adjourned at 5:50 p.m.

Approved by

Ken Martz, Chair Historic Preservation Board

## **ACTION ITEMS**

DATE:	October 15, 2007
DEPARTMENT:	Planning Department
AUTHOR:	Katie Cattan
TYPE OF ITEM:	Grant Application
APPLICANT:	Michael D. Bronn
LOCATION:	166 Daly Avenue
Zoning:	Historic Residential (HR-1)
ADJACENT LAND USES:	Residential
DATE OF APPLICATION:	September 4, 2007
RDA:	Main Street RDA



**Planning Department** 

#### SUMMARY RECOMMENDATION

Staff recommends the Board review the request for a historic district grant and award the applicant a portion of the costs associated with the remodel of the historic home located at 166 Daly Avenue.

#### BACKGROUND

The applicant is the owner of the historic house located at 166 Daly Avenue. The home was constructed in approximately 1928 and owned by Jack and Maude Ruckavina. The structure is a 1 ½ story brick residence. It is rectangular shape with a gable roof. The home is constructed of brick, which is not common in the Park City historic district. The applicant is seeking a grant from the Historic Preservation Board to restore the house closer to its original state.

The home at 166 Daly Avenue has been modified extensively over the years. The exterior brick has been painted red, the original dimensions of windows and doors have been changed, the front and side property walls have been altered, and the foundation is in need of repair. The applicant plans to sandblast the brick exterior of the home to restore the original façade. All windows and doors will be replaced to the original dimensions and locations found historically. The front planter wall will be restored to the original brick found in the 1930's photograph. (Exhibit A) A new railing and gate that reflects the historic period will also be installed. The wood siding will be replaced in the dormer and the two gable ends. The applicant is not adding to the footprint of the existing structure, but does plan to raise the rear portion of the roof approximately 4 feet in an effort to make the home more comfortable. The front façade will not be altered.

#### ANALYSIS

Eligible improvements for grants include, but are not limited to siding, windows, foundation work, masonry repair, structural stabilization, retaining walls of historic significance/steps/stairs, exterior trim, exterior doors, cornice repair, and porch repair. The applicant is requesting that the Preservation Board grant money for the following preservation work:

- Replace front exterior door to match original size and style
- Replace side exterior door to match original size and style

- Restore and replace siding to original wood siding in dormer and 2 gable ends.
- Installation of new front and side doors.
- Replace windows to match original size and style
- Restore front planter wall to original brick
- Replace foundation and footings in southwest corner of exterior wall

The total cost of the proposed renovations identified is \$36,259.94. As the program is a matching grant, only half of the total cost (\$18,129.97) is eligible to be granted.

Staff finds that the proposed work on the building is eligible for grant money, and that by awarding the grant, the Preservation Board would be contributing to the ongoing preservation of a historically significant building in Park City. However, the Board is only allowed to contribute grants up to one half of the total cost of the preservation. Therefore, staff recommends that the Board grant the applicant one half of the proposed cost of the preservation work in the amount of \$18,129.97.

#### RECOMMENDATION

Staff recommends the Board review the proposed grant application, and consider awarding the applicant a grant of \$18,129.97, as itemized in Exhibit B.

## Exhibit



TitleHouse at 166 DalyDate1930s

#### Description


House at 166 Daly. PC-666. Built in 1928. One story asymmetrical pair house with three windows and two doors. Fence is out front with gate.

Credit Park City Historical Society & Museum 07/24/2007 10:07:25 Park

Park City Historical Society & Museum

k:\pp4\images\002\19873235.JPG







# PLANER WALL



# WINDOWS AND DAINTED BRICK FACE







SCOPE OF WORK	ESTIMATED TOTAL COST
1 Replace three front exterior doors to match original size and style (with transom)	\$8,943.30
2. Brick work and framing for installation of doors and windows.	\$3,200.00
<ol><li>Restore and replace siding to original wood siding in dormer and two gable ends.</li></ol>	\$2,880.00
<ol> <li>Replace and install windows to match original size and style. (Materials \$5,923.64 and installation \$1,000.00)</li> </ol>	\$6,923.64
5. Restore front planter wall to original brick	\$6,005.00
6. Replace foundation and footings in south-west corner of exterior wall.	\$8,308.00
Total	\$36,259.94
Amount Eligible for Grant	\$18,129.97

#1

P.2

Proposal

Proposal #

926

Date

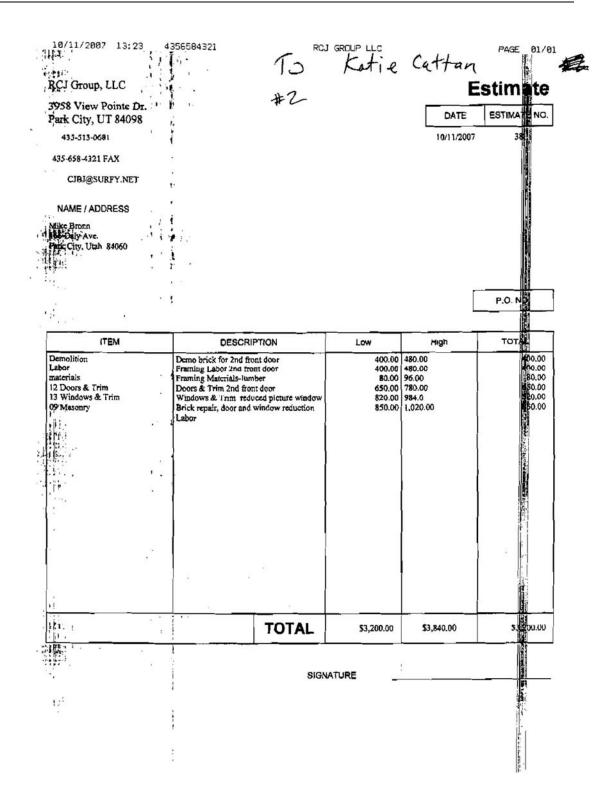
10/11/2007

# 3707 Sunridge Drive Park City, UT 84098

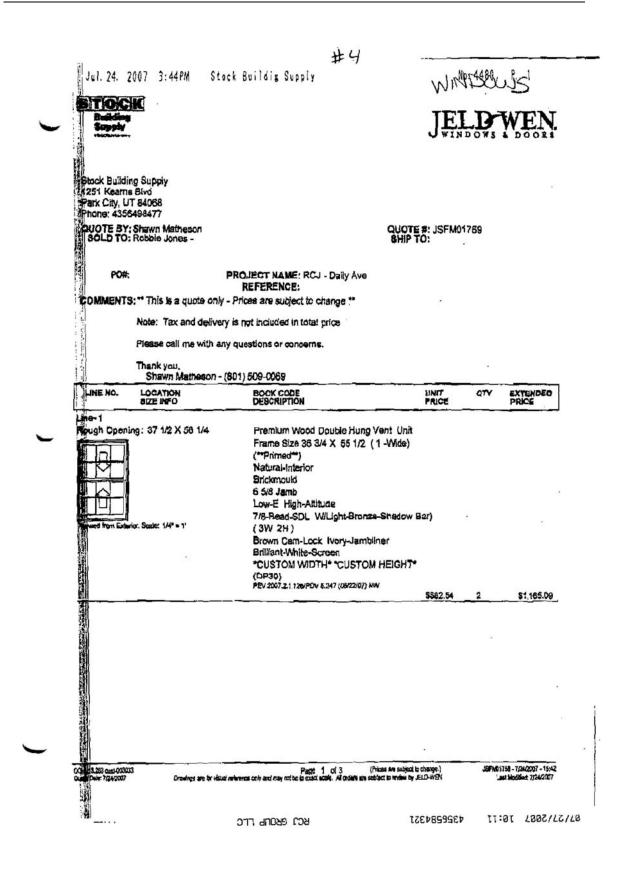
Fax:435-615-7389

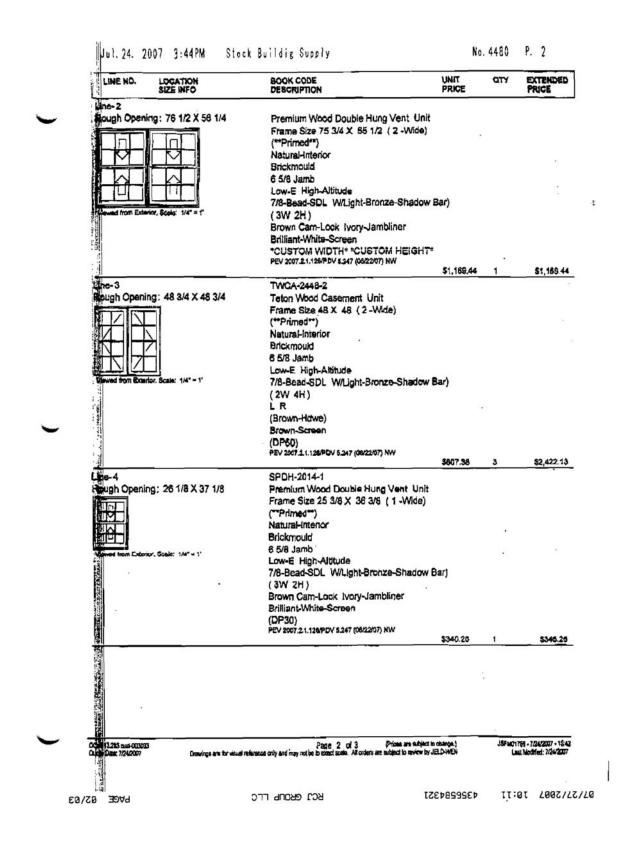
Name / Address	
Tierney Vaughan/Mike Bronn 166 Daly Ave Park City, UT 84060	
na senando en la entre conserva en entre de la sena de s	

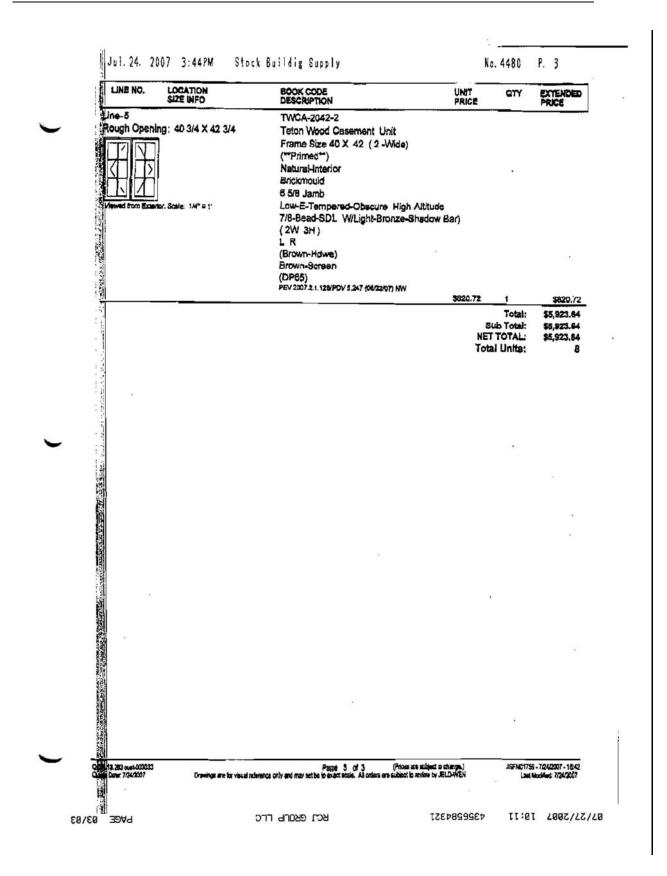
	Term	s	P	roject
	50% Deposit-Balar	nce at Delivery		8995Na - 87
Description	Qty Rate Total			
2-1/4 x 3/0 x 6/8 Popular 6 True Divided Lights w/ Single Lower Raised Panel Shelf & Corbel & Rosettes in Corners Exterior Door - LVL Stiles - Prehung	2		00.00	3,400.001
2-1/4 x 3/0 x 6/8 Popular 6 TDL w/ Single Lower Raised Panel Shelf & Corbel & Roseettes in Corner Exterior Door w/ Transom - LVL Stiles - Prehung	1	1,90	00.00	1,900.007
1/2 Insulated Tempered Low E Glacier	19	6	38.00	1,672.001
Paint & Glaze Door	2		50.00	900.00T
Paint & Glaze Door & Transom Delivery	1		95.00 45.00	495.00T 45.00
To Place Order please sign and send back with a 50% de	posit. Thank You.	Subtotal		\$8,412.00
		Sales Tax (	6.35%)	\$531.30
TO MAINTAIN WARRANTY FINISH MUST BE APP		a-18 - 18 - 18 -		



CARP P.O. B OAKL	TIST TUTLET DAORE	SIDING PNUMBER posal only
CUSTOMER Robbies ADDRESS Robbies CITY ZIP PHONE 573-068 FAX 658-432	JOB LOCATION 16 C ADDRESS 16 C CITY Par LOT NUMBER Par	6 DalyAre. E City, UT
DESCRIPTION AND PRICING DE		TOTAL
1 Full day Dama Roinstall	litten	600.00
	520'@ 3,00	1560.00
11	201 @ 3.00	360.00
1	20' (23.00	360-00
Text out & comstate	2 Dores	270,04
Ar inter an		
	is needed framing wall	
	be billed of 35 fits para	
· · · · · · · · · · · · · · · · · · ·		
WORK ORDERSD BY Bid G	Bu TUT	ALP211100
WORK ORDERED BY Bid a		-280.00
DATE COMPLETED		







08/20/2007 10:54 4355457116 ALBERTSONS PAGE 01 #4 HIGH COUNTRY CARPENTRY L.L.C. P.O. BOX 604 NOICH NOMER OAKLEY, UTAH 84055 BID ONLY Phone (435)-783-5968 FAX (435)783-5447 ADDRESS RJC Group DATE AUG. 1.5, 2007 MONTH/DAY/YEAR CITY Robotie Jones ZIP JOB LOCATION 166 Daly Ave ADDRESS 513-0681 PHONE CITY 47 LOT NUMBER FAX 615-2021 TOTAL DESCRIPTION AND PRICING DETAIL Bid for installation of new 4 b Windows 60.00 40.00/Hang Rate Thomas les men. sull Alberine Fast eners to install 40.00 TUTAL 1000.00 WO DORDERED BY DATE ORDERED DATE COMPLETED

08/19/2007 15:38 RCJ Group, LLC 3958 View Pointe Dr. Park City, UT 84098 435-513-0681 435-658-4321 FAX CJBJ@SURFY.NET NAME / ADDRESS Mike Bronn 166 Daly Ave. Park City. Utab 84060	4356584321		J GROUP LLC JES: TH SI	20NTE DEWALL DATE 8/15/2007	ESTIMA
				[	P.O. N
					TOTAL
ITEM Demolition	DESCRI Demolition cinder bloc	6 - 1270-1891 - F	Low	High + not included	
(Xemolition 11 Equipment Rental 09 Masonry	Demolition low rock w Jack hammer Install original hrick lo w/cact concrete cap		375.00 95.00 5.200.00		5.00 5.00 5.00 5.00
		TOTAL	\$6,155.00		56. 55.00
	ĩ	SIG	VATURE	# 6,055	

08/07/2007 07:27 RCJ Group, LLC 3958 View Pointe Dr. Park City, UT 84098 435-513-0681 435-658-4321 FAX CJBJ@SURFY.NET NAME / ADDRESS Mike Bronn 166 Daly Ave. Park City. Utah 84060	4356584321	V F	0042170 -007 -16	DATE 7/9/2007	Esting at
				I	P.O. 10
ІТЕМ	DESCRIP		Low		тот
11 Equipment Rental 03 Excertion 04 Foundation 04 Foundation 05 Contractor Fees Estimate of cost for foundation	Jack Hammer, concrete Excavation 3 ou yd dirt Forming footers Rebar nator footers Rebar materials 220' #4 Concrete yds footers Grout 3 yds footers Concrete grout labor fo Concrete pumper foote Form Concrete slab & 1 Rebar 140' #4 rebar 140' #4 rebar 140' #4 rebar 13 ou yds Concrete pumper place and finish labor Contractor Fees	foolers rs backfill	875.00 610.00 256.00 159.00 446.00 1.024.00 1.024.00 1.024.00 50.00 1.30.00 675.00 230.00 512.00 1.385.00		
		SIGN	\$8.308.00		

# Historic Preservation Board Staff Report



PLANNING DEPARTMENT

AUTHOR:Katie CattanDATE:October 15, 2007TITLE:1102 Norfolk AvenueTYPE OF ITEM:Determination of Historical Significance:<br/>for addition

**Recommendation** 

Conduct a public hearing, review the application and find the addition on the north elevation historically insignificant according to the findings of fact and conclusions of law in this staff report.

#### **Project Information**

Applicant:	Casey and Corey Crawford, Owner
Location:	1102 Norfolk Avenue
Proposal:	Determination of Historical Significance: Addition
Zoning:	Historic Residential (HR-1)

#### **Background**

On September 17, 2007, the applicant submitted a Determination of Historical Significance for the additions to the single family home located at 1102 Norfolk Avenue. The intent is to determine whether or not the additions to the single family home are historically significant, which would then guide any future development or possible redevelopment on the site. The property is located within the Historic Residential (HR-1) District. The Historic Preservation Board is authorized to make determinations of significance pursuant to LMC Section 15-11-12. Structures found to be historically significant can be removed only if a certificate of appropriateness for demolition (CAD) is approved by a CAD hearing board per LMC Section 15-11-15.

#### <u>Analysis</u>

The applicant acknowledges that the structure at 1102 Norfolk is historically significant. The original building was built between 1889 and 1900. The Sanborn Insurance Maps of 1900 represent the existing structure at 1102 Norfolk Avenue. The home is a rectangular home with a gable roof and a ridge that is parallel to the street. The rear roofline of the home had a shed roof profile. The change of footprint between the 1941 Sanborn Insurance Maps and the State Tax appraisal card of 1968 indicate that footprint of the home was altered sometime in between the two dates. No record could be located of the exact date in which the roof addition was built on the Norfolk Avenue side of the home. Between 1941 and 1968 the home was extended on the North side to accommodate and enclosed living space to the side of the porch. Evidence of this expansion can be seen in the historical assessment (Exhibit A) and within the change from the Sanborn Insurance Maps (Exhibit B) to the State Tax appraisal card of 1968 (Exhibit C). Since 1968, the west elevation has been further modified, with an addition and modification to the roofline. The 1968 tax card displays a previously existing cement slab and enclosed porch in the current additions location. The applicant is

requesting a determination of significance to remove the side and rear additions to the home at 64 Chambers Street. The applicant is also requesting permission to remove the addition to the roof.

According to the criteria set forth in LMC Chapter 15-11-12(A), the Historic Preservation Board must determine the historical significance of a building, structure, or site. The HPB shall evaluate whether the building, structure or site demonstrates a quality of significance in local, regional, state or national history, architecture, archaeology, engineering or culture and integrity of location, design, setting, materials, and workmanship according to the following criteria:

- (1) The building, structure or site is associated with events or lives of persons significant to our past, and/or;
- (2) The building, structure or site embodies the distinctive characteristics of a type, period or method of construction or that represent the work of a master, and/or;
- (3) The architectural or historical value or significance of the building, structure or site contributes to the historic value of the property and surrounding area, and/or;
- (4) The building, structure or site is at least fifty years old and has achieved significance within the past fifty years if the property is of exceptional importance to the community, and/or;
- (5) The relation of historic or architectural features found on the building, structure or site to other such features within the surrounding area, and/or;
- (6) Any other factors, including aesthetic, which may be relevant to the historical or architectural aspects of the building, structure or site, and/or;

Outlined below is Staff's analysis of the 1102 Norfolk Avenue **additions** according to the Standards of Review for the determination of historical significance in Section 15-11-12(A) of the LMC:

#### Additions

<u>Criteria 1:</u> The building, structure or site is associated with events or lives of persons significant to our past. **DOES NOT COMPLY** 

No person significant to Park City's past is known to have lived in the additions. No event significant to Park City's past is known to have occurred in the additions.

<u>Criteria 2</u>: The building, structure or site embodies the distinctive characteristics of a type; period or method of construction or that represent the work of a master. **DOES NOT COMPLY** 

The original structure exemplified the distinctive characteristics of a type of home that was common in the mining boom town era. The home was a rectangular home with a gable roof. The rear of the home (west façade facing Norfolk) had a small enclosed shed roof and open porch. The roof on the west façade of the home was altered during various renovations after 1968. According to the tax card of 1968 the original enclosed shed roof on the west elevation no longer existed and a cement slab and enclosed porch had been built in its place. Currently the majority of the west elevation is

enclosed with no sign of the original shed roof and porch. (Exhibit D) The original front façade of the home (which faces east toward Park Avenue) has not been altered from the ridgeline to the front of the home. An addition was placed on the north side of the home some time between 1941 and 1968. Both additions do not embody the distinctive characteristic of a type, period or method of construction or represent the work of a master. Evidence of the addition on the north side of the home can be seen in the historical assessment provided by the applicant. (Exhibit A).

<u>Criteria 3</u>: The architectural or historical value or significance of the building, structure or site contributes to the historic value of the property and surrounding area. **DOES NOT COMPLY** 

The original rectangular home with the small shed roof is significant in terms of common architecture found throughout Park City during the mining boom town era. The modifications to the west side of the home and side addition on the north side of the home are not architecturally significant and do not contribute to the historic value of the property and the surrounding area. By removing the change to the roofline on the west side of the building and reintroducing the original shed roof, the home would become a more accurate representation of the original form.

<u>Criteria 4</u>: The building, structure or site is at least fifty years old, or has achieved significance within the past fifty years if the property is of exceptional importance to the community. **DOES NOT COMPLY** 

The north side addition was built between 1941 and 1968. The exact date is unknown and therefore it is unknown if the addition is fifty years old. The current conditions on the west side of the home are dramatically different from the 1968 tax card conditions. The west side addition is less than fifty years old. The additions have not played a role of exceptional importance to the community in the past fifty years.

<u>Criteria 5:</u> The relation of historic or architectural features found on the building, structure or site to other such features within the surrounding area. **DOES NOT COMPLY** 

The north side addition and the modifications to the west side of the original home do not have a relationship to the historic or architectural features found on the home and surrounding area.

<u>Criteria 6:</u> Any other factors, including aesthetic, which may be relevant to the historical or architectural aspects of the building, structure or site. **NOT APPLICABLE** 

## **Recommendation**

Conduct a public hearing, review the application and find the north side addition and the modification to the roof on the west side of the home located at 1102 Norfolk Avenue historically insignificant according to the findings of fact and conclusions of law below:

#### Findings of Fact

- 1. The home at 1102 Norfolk Avenue is located in the Historic Residential (HR-1) zone.
- 2. The historic home was built between 1889 and 1900.
- 3. The north side addition to the home occurred between 1941 and 1968.
- 4. The addition on the west side of the home occurred after 1968.
- 5. The north side addition consists of the thirteen foot extension to the north from the original rectangular home. No additional portion of the home is considered part of the north side addition.
- 6. The north side addition to the home is not representative of a structure that embodies the distinctive characteristics of a type, period, or method of construction; or that represent the work of a master.
- 7. The west side modifications to the home and roofline is not representative of a structure that embodies the distinctive characteristics of a type, period, or method of construction; or that represent the work of a master.
- 8. The original rectangular home was 18' wide and approximately 22' in depth, with a small shed roof enclosure on the west side facing Norfolk Ave.
- 9. According to the tax card of 1968, the historic shed roof enclosure on the west side of the home no longer existed in 1968.
- 10. Rectangular homes are a common house style within Park City and representative of the mining boom town era.
- 11. All findings from the Analysis section are incorporated herein.

#### Conclusions of Law

- 1. The north side, west side, and roof additions to the home located at 1102 Norfolk Avenue do not demonstrate a quality of significance in local, regional, state or national history, architecture, archeology, engineering or culture.
- 2. The north side, west side, and roof additions to the home located at 1102 Norfolk Avenue do not demonstrate a quality of integrity of location, design, setting, materials, and workmanship.
- 3. The north side, west side, and roof additions to the home located at 1102 Norfolk Avenue do not substantially comply with the standards of review found in LMC Section 15-11-12(A) and therefore is not historically significant pursuant to LMC Section 15-11-12.

#### **Conditions of Approval**

- 1. Applicant must provide a historic preservation plan and signed agreement with Park City Municipal Corporation prior to removal of any portion of the existing structure.
- 2. Prior to any request to panelize, applicant must demonstrate structural deficiencies that make panelization the only option.

# EXHIBITS

- A Historical Assessment
- B Sanborn Insurance Map footprint of 1102 Norfolk
- C Tax Insurance Card from 1968
- D Current photographs of property and additions

C:\Cdd\Katie\Historic Dist. Design Reviews\2007\DOS\1102 Norfolk Avenue



historical assessment of 1102 Norfolk Avenue lots 31 & 32



looking from Norfolk Avenue, the addition on the left of the home is believed to be relatively new and non-historic. this new addition encroaches on the left lot. as seen in image B and image C the siding clearly does not match up. also in image C you can see the vertical strip of siding delineating the new vs. the old. the original chimney seen in image A and image B runs the height of the home and was constructed on the exterior of the original structure.



historical assessment of 1102 Norfolk Avenue lots 31 & 32



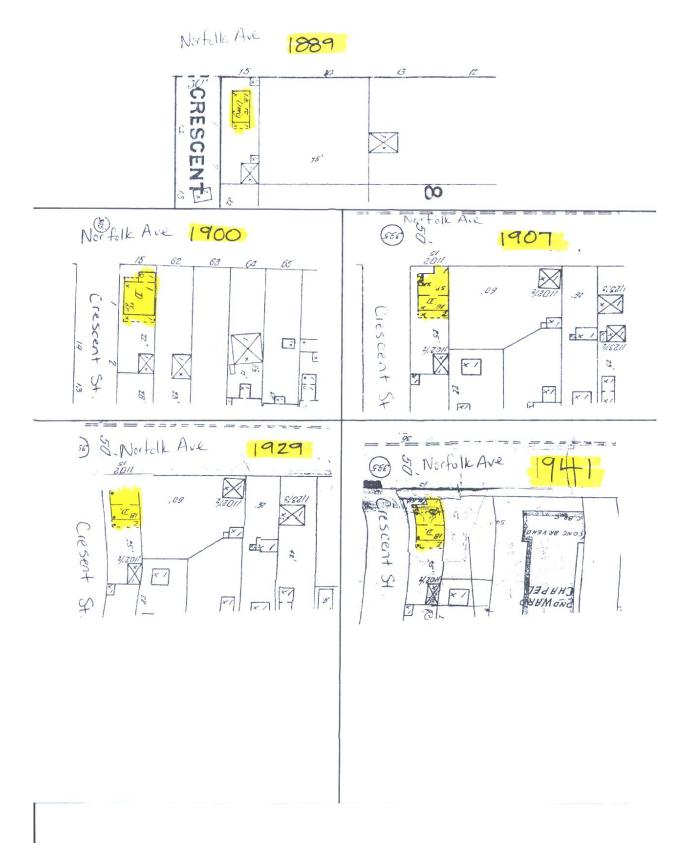
D

image D above, is from inside the original roof. it shows the inside of the original structure's outer wall. you can see insulation.



E

image E shows the difference in the original roof [on right] vs. the roof of the new addition [on left]. image F shows new wood in the addition.



## Exhibit C

						CH83									
						1-1-	SH 83 Serial Number Gard Number Card Number Card Number Card Number Card Number Card Number Card Number Card Number Card Number Card Number Location Rark (Cily, Ciloh								
									Kind of	Bldg.	No. 11 62	10			
	-	1				-		-	Class.	. ~3		_ Type 1 2 0		334R	_x/00' 9
		1.1		fel		-	1-1-1	di.	Stories	Dimensi		Sq. Ft.	Factor _	Totals	Totals
Territ in second from								11	1	x	x	747	\$	2397 8	\$
				in the second						x	x				
and the second s		1.5								x	x				and the second state of th
and the second s			+ 1						Att. Gar			f Buildings	Cl	A 1111	A.14141-00-0
a a tree in a second	1.1.121		1. 1. 1		P.a.					Construction Lands	the state of the s			Additions	Additions
										ion-Stone		Conc. Klone	Sills		
		1	IT.	2	EHC.	Des	ah	14.5	Ext. Wa	Ils Sich	Mg	G	1		-
the second second second		2. 1.	8000	AX I	Cem.	FI	eer.	1		e Cab		_ Mtl. (07.	ip		
		1	SHOT	KIA	21011	27	-	1 dent		-Small		Lar	ge		
	4	12	1100	CH -				1	Bays-S		Med	Large			-
	5	2	1.12							-Front 5	x 18	114 1	@ 150	135	
Cem. Slab 5x22. No	11			T	1.	1			Rear	EX19		114	@ 150	171	
5x 22. NE	111								Porch 4		XIV	96	sta 200	197	10
forms used		7/17	U					Elanters	Come. S	1762	Steps 5x5	@50	12		
	1.1	17-	141	1		2	1		Ext. Baş	e. Entry	•		_ @		V)
	11		× .						Cellar B	smt. — 1/4 1/4	1 1/2 3/3 3/	Full_V_1	FloorDirt	80	N
	11		0	1		1		113	Bamt. Ga						1
Conc. Slab and Staps	tai	1111	18	71					Basemen	t-Apt	Rms.	Fin. R	ms		1 1 2
and steps	5 7	111	HIL	15	. 7				Attic Ro	oms Fin. 🚞	_	Unfin			~
and the second sec	34	111	11111	1	13	-					1	Tub/			11
			in the			-			Plumbin			ink T	oilet _/	550	K
				1					Tumbin	Wtr. SI		Shr. St	O.T		P.
												Garbage			0
			1.									HW Stk		328	1. 11
								-				Pipeless	Radiant	048	11
			11	at president and a		1						Zone _			
and a summer special data			10 100							Fir. V					15
SCALE:								-				Oth	ier		1
					1.11.1.5.1.1	123		1	Cabinets		Mante				the
SIDENTIAL OUT BU	ILDINCS	A	Size	A	Fac-		Conv.	Adj.	Tile W: Depr.	alls	Wainso	ot et a 1	Floors		200
Lanning OUT BU	THE THE	uRe		Area	tor	Cos	<sup>t</sup> Fac.	Cost				; Metal D		30	1
		•	x		1.200		.47		Awnings	- Metal		Fiberglass	a ar	6.	1
			x	-			.47	1	CO17.	180-5	XZZ	11	0 .20	22	1 1
			x				.47								
			x	-			.47						-	1.0-	1
			x		-		.47		Total Ad	arcious	1		NAME AND ADDRESS	1520	1 -
			x	1	1		.47	L	Year Bu	int/904	Avg.	764 Replace	ement Cost	4867	1 . C.
	Depr. 2%	/	. /		4			0 3			Age 2	Obsoles	scence		1
s Floor	A Val	18	100	f	D	OOFS	-		Inf. by	{Owner - Te		Adj. Bl	d, Value		14
X	Arg -	1 .	Cast/			x 47	%		- by	(Neighbor .	- tecore	Est/ Conv. F	actor	x.47	1 1
1940 Base Cost x % Depr							Replacement Cost—1940 Base Depreciation Column 1 2 3 4 5 6						14		
Total														K.	
IARKS											1940 Bas	e Cost, Less D	epreciation		
							a second as		Total Va	lue from rev	erse side				- C
				-	1.53			12				Total Bui	lding Value	\$	
		3.4						10.0	Approies	0.6	11/14	t. its	B. G	in	
C-74 REV. 61 STATE OF UTAH - STATE TAX COMMISSION							10 10 10 10 10						1274		
STATE OF UTAH - STATE	TAX COM	1155101							Annealin-	12		19	By		

## Exhibit D



