


Remodeled by Charle Must of Salt Lake for July 1974 Zickard glace Page 119 Historic Preservation Board November 2, 2016





































Title Star Hotel - Treasure Mountain

Date 1960s

Description

Star Hotel - Treasure Mountain Inn. This photo shows the main covered entrance with an arched portico. It is a four-story structure with stone on the lower level on the front. There is a sign on the front reading "Star Hotel", and four vehicles are parked beside the hotel.





EXHIBIT C: Current Historic Site Form for 227 Main Street

HISTORIC SITE FORM

UTAH STATE HISTORIC PRESERVATION OFFICE

1 IDENTIFICATION

Name of Prope	rty: Huy	Residence-Star	Hotel
---------------	-----------------	----------------	-------

Address: 227 Main Street Twnshp Range Section:

City, County: Park City, Summit, Utah UTM:

Current Owner Name: Westlake Land LLC USGS Map Name & Date: Park City East

Current Owner Address: 515 Sheffield Drive Quad/2011

Provo, UT 84604 *Tax Number:* **PC-194**

Legal Description (include acreage): PC 194 LOTS 7 & 8 BLK 12 PARK CITYSURVEY M68-291 2091-397-401; 0.09

 \mathbf{AC}

2 STATUS/USI

object

Property Category	<u>Evaluation</u>	<u>Use</u>
$\underline{\mathbf{x}}$ building(s)	<u>x</u> eligible/contributing	Original Use: single dwelling
structure	ineligible/non-contributing	
site	out-of-period	Current Use: specialty store

3 DOCUMENTATION

Photos: Dates	Research Sources (check all sources	s consulted, whether useful or not)
<u>x</u> digital: Oct. 2013 (2)	<u>x</u> abstract of title	<u>x</u> city/county histories
<u>x prints:</u> 1970s, 1995, 2006, 1948	tax card & photo	personal interviews
<u>x</u> historic: c. 1930, early 1900s	building permit	USHS History Research Center
	sewer permit	<u>x</u> USHS Preservation Files
Drawings and Plans	x Sanborn Maps	USHS Architects File
measured floor plans	obituary index	LDS Family History Library
site sketch map	city directories/gazetteers	<u>x local library:</u> Park City Museum
Historic American Bldg. Survey	x census records	university library(ies):
original plans available at:	biographical encyclopedias	
other:	x newspapers	

Bibliographical References (books, articles, interviews, etc.)

Attach copies of all research notes, title searches, obituaries, and so forth.

Boutwell, John Mason and Lester Hood Woolsey. *Geology and Ore Deposits of the Park City District, Utah.* White Paper, Department of the Interior, United States Geological Survey. Washington: Government Printing Office, 1912.

Carter, Thomas and Peter Goss. *Utah's Historic Architecture*, 1847-1940. Salt Lake City: Center for Architectural Studies, Graduate School of Architecture, University of Utah and Utah State Historical Society, 1988.

Hampshire, David, Martha Sonntag Bradley and Allen Roberts. *A History of Summit County*. Coalville, UT: Summit County Commission,1998.

National Register of Historic Places. Park City Main Street Historic District. Park City, Utah, National Register #79002511. Peterson, Marie Ross and Mary M. Pearson. *Echoes of Yesterday: Summit County Centennial History*. Salt Lake City: Daughters of Utah Pioneers, 1947.

Pieros, Rick. Park City: Past & Present. Park City: self-published, 2011.

Randall, Deborah Lyn. *Park City, Utah: An Architectural History of Mining Town Housing, 1869 to 1907.* Master of Arts thesis, University of Utah, 1985.

Ringholz, Raye Carleson. *Diggings and Doings in Park City: Revised and Enlarged*. Salt Lake City: Western Epics, 1972. Ringholz, Raye Carleson and Bea Kummer. *Walking Through Historic Park City*. Self-published, 1984.

Thompson, George A., and Fraser Buck. *Treasure Mountain Home: Park City Revisited*. Salt Lake City: Dream Garden Press, 1993.

Researcher/Organization: John Ewanowski, CRSA Architecture Historic Preservation Board November 2, 2016

A ADCHITECTUDAL DEC	CDIDTION		
4 ARCHITECTURAL DES	CRIPTION		
Building Style/Type: other ty	pe / Spanish Mission style		No. Stories: 3
Foundation Material: not ve	rified	Wall Material(s): stucco	
Additions:noneminor <u>x</u>	_major (describe below)	Alterations:nonemin	nor <u>x</u> major (describe below)
Number of associated outbuildi	ings <u> </u>	s <u>0</u> .	
Briefly describe the principal b Use continuation sheets as nece		ons and their dates, and assoc	iated outbuildings and structures.
feature of the building is a fron very wide fixed windows over	t patio (closed in with glazing three large fixed semi-round)	g after initial construction), what windows. The basement busing	on style façade. The most unique nich contains three evenly-spaced, sesses are accessed by two glazed ssed through stairs to the side the
Victorian style single-family dy the front two-level porch. This	welling set back from the stre represented a stylistic change gs were originally accented by	et, the front (east) volume was in a more elaborate version of y smaller pairs of arches abov	ty's historic period. Originally a s added, including guest rooms and of the Spanish Mission style we see e and supported by exposed wood n-air, with four simple posts
	ut and the remaining opening	s were closed in with glazing.	ppearance that remains today. The The accents and craftsmanship of ag.
5 HISTORY			
Architect/Builder: unknown		Date of Construction: c. 188	5; 1920s addition; 1976 alteration
Historic Themes: Mark themes		"S" or "C" $(S = significant, C)$	C = contributing).
(see instructions for doAgriculture	etails) Economics	<u>C</u> Industry	Politics/
Architecture	Education	Invention	Government
Archeology	Eagineering	Landscape	Religion
Art	Entertainment/	Architecture	Science
C Commerce		Law	Social History
Communications	C Ethnic Heritage	 Literature	Transportation
Community Planning	Exploration/	Maritime History	C Other: Mining
& Development	Settlement	Military	
Conservation	Health/Medicine	Performing Arts	
Write a chronological history of Explain and justify any significant			pal owners & significant events. essary.

John and Sarah Elizabeth Huy (sometimes spelled "Huey") were the first owners of this property. The Townsite Company, represented by Edward P. Ferry, David C. McLaughlin and Fred Nims on land records, secured title to the four quarter-quarter sections ("forties") that would become Park City through a land scrip program in 1871, although the initial litigation on their patent was not settled until 1888. Many people who had been living on the land became worried about the possibility of eviction without clear title. The Huys were part of the group that predated the Townsite Company claim to the land, as evidenced by the attached "title search form." The title was not legally transferred to the Huys until 1916, when W.I. Snyder—then the trustee for the Townsite Company—deeded lots 7 and 8 in Park City block 12 to Sarah Huy. Snyder took it upon himself to clear the "muddle" created by the opposing Townsite Company and squatters who had ignored the company's title. This transaction is visible in the records through a warranty deed from Snyder to Sarah Huy on April 10, 1916, which essentially legitimized the Huys' claim to the property after living there for over thirty years.


¹ "The Sheriff Sale of Park City Property Explained in Full by W.I. Snyder," *Park Record*, April 7, 1916.

The Huy Residence is shown on the 1889 Sanborn Map, making it one of the earliest in a wave of houses in Park City. It was an "L cottage" type house in the Victorian style, which was a common house appearance in the town at that time. The house was set back from the street, with a front lawn sloping towards Main Street retained by a stone wall. Stone steps bisected the lawn and led to wooden steps up to the front porch. The porch roof was supported by lathe-turned posts, with Victorian brackets. A pediment was added over the porch steps to divert rain water from the entrance. The house was clad in drop wood siding and painted white, typical of Park City residences.

The Huys moved to Utah from Virginia City, Nevada, a mining boom town similar to Park City and the location of the prolific Comstock Lode of silver. John was an engineer, and he moved to Park City to work in that capacity for the Ontario Mining Company after Virginia City went bust around 1880. The couple built their house on Main Street soon after arrival in Park City. John was born on September 28, 1844 in Pennsylvania of a French father and American mother. Sarah (nee Moyn) was born in western Pennsylvania on May 24, 1849, also to a French father and American mother. Her older sister Clarissa married Nathan Addison Baker, who became a pioneering homesteader of Denver. Sarah and John Huy married around 1869 in Nevada City. Around 1900, John's mine engineering career took him to Granite, Montana, and Sarah spent much of her time there with him, although they kept their house in Park City. John died suddenly on May 20, 1902 of a heart ailment and was buried in Granite. Sarah came back to live permanently in Park City but moved to Denver in 1920 to be with her sister, who died in 1926. Sarah Huy died in Colorado on July 1, 1930 and is buried in Glenwood Cemetery in Park City.

After moving to Colorado, Sarah had sold the family house to D.L.H.D. "Joe" Grover, a Chinese man who owned vast amounts of Park City real estate, including around sixty houses at the time of his death. There is little evidence to suggest that Joe Grover lived in this house, and it was expanded and occupied by Frank Allende and family by the 1930 census. Allende had built the eastern addition by that time and converted the house into the Star Hotel, which housed eleven boarders in 1930. Allende, his wife, and most of these tenants were born in Spain, which potentially explains the Spanish style of architecture in the addition. The Allende family operated the Star Hotel out of the building for many years, with Frank dying in Ogden on August 23, 1975.

The Allendes had sold 227 Main to William and Joyce Gardner in 1972, and they sold it to long-time owners William and Georgie Carol Rixie in 1975. The Rixies owned the Star Hotel until Carol's death in 2013. The building is currently owned by Westlake Land LLC, with Uptown Fare in the lower level and a vacant space in the former residential levels.



227 Main Street. Southeast oblique. October 2013.



227 Main Street. Northeast oblique. October 2013.

TITLE SEARCH FORM

Obtain information from title abstract books at County Recorder's Office Tax Number: PC-194

Legal Description (include acreage):

PC lot 7 and 8, block 12 (see historic site form for

complete legal description)

Address: 227 Main Street

Current Owner: Westlake Land LLC

Address:

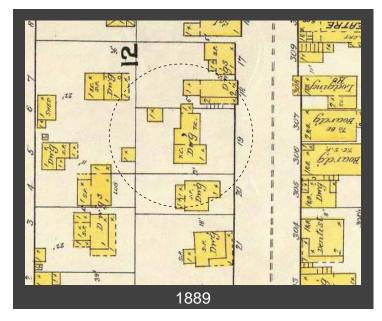
Park City, UT

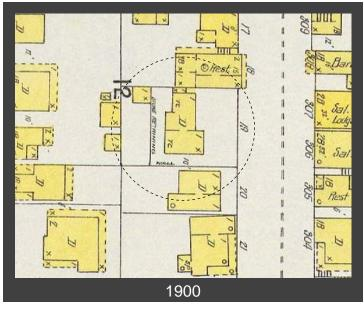
(see historic site form for address)

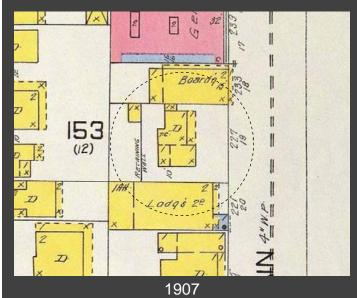
		<u> </u>	<u> </u>	I	<u> </u>	<u> </u>	<u> </u>	I					
COMMENTS	1,2,6,7,8,9,17,18,21,22,23,24,25,26,27												
DOLLAR AMOUNT													
TYPE OF DOLLAR TRANSACTION AMOUNT	W	Q.C.	W.D.	W.D.	decree	W.D.	W.D.	W.D.	W.D.	W.D.			
GRANTEE (BUYER)	David C. McLaughlin	Sarah Elizabeth Huy	Sarah E. Huy	G.L.H.D. Grover	Joe Grover	Frank Allende	William L Jr. & Joyce L. Gardner	William W. & Georgie Carol Rixie	Star Hotel LLC	Westlake Land LLC			
GRANTOR (SELLER)	Edwd. P. Ferry	John Huy	W.I. Snyder	Sarah E. Huy	3rd Jud. Dis. Court	Joe Grover	Frank Allende et al	William L Jr. & Joyce L. Gardner	William R. Rixey	Star Hotel LLC			
TRANSACTION DATES	12/22/1882	2/21/1896	4/10/1916	6/25/1921	2/26/1932	10/13/1937	10/16/1972	7/8/1975	7/16/2013	12/31/2013			

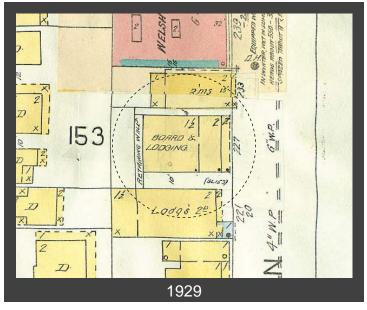
Researcher: John Ewanowski, CRSA Architecture

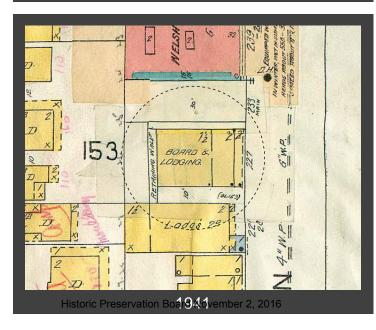
Date: 2/20/2014











John Huy Dead,

Wednesday word was received in the Park that John Huy had dropped dead in Granite Montana from heart disease. The news was a shock to the many friends of the deceased for he was one of the old timers of Park city and for ye ra was engineer at the Ontario mine About two years ago he and his wife went to Granite at which place they have since readed Mr Huy was a quite, industrous man, and was highly respected by all who knew him and his sudden and untimely death will be mourned Lere as well as elsewhere where he was known The deepest sympathy will go out to the bereaved widow in her dark hour of trouble

It was thought the body would be brought here for interment but work was received yesterday that the funeral would occur at Granite under the auspices of the A.O. U. W. of that city Mr. Huy was a member in good standing of Ontario Lodge. No. 1. A.O. U. W. of this city.

Park Record, 5/24/1902



Huy headstone

Mrs. Sarah Huy

The Record has been asked by relatives to republish the following from the Denver News of July 3rd, of the death and burish of the late Mrs. Sarah E. Huy, a former well known and beloved resident of this community:

Funeral services for Mrs. Sarah Elizabeth Huy, Colorado and Utah pioneer and sister of the late Mrs. N. A. Baker, who died Wednesday at her home, 4105 South Grant street, were held at the Hatfield mortuary Thursday under the direction of the Englewood Christian Science church.

Interment will be made in Park City, Utah, where Mrs. Huy lived for fifty years and where her husband is buried.

Mrs. Huy was born May 24, 1849, near Franklin, Pa. Her elder sister, Mrs. Baker, with her husband, was one of the first Denver residents, arriving here in 1860.

Mrs. Huy was married to John Huy, whose death occurred twenty-seven years ago, in Virginia City, Nevada, about 1869, and shortly afterward moved to Utah. She came to Denver to live with Mrs.

She came to Denver to live with Mrs. Baker at the South Grant street address in 1920. Mrs. Baker died in 1926. Mrs. Huy was ill only three weeks before her death.

Surviving her are a nephew, A. E. Baker, Littleton, and two nieces, Mrs. W. S. Arnold, Englewood, and Mrs. E. W. Sebben, Denver. Mrs. Sebben, daughter of Mrs. Baker, will accompany her aunt's Lody to Park City.

Park Record, 8/19/1930

Frank Allende

Frank Allende, 77, Ogden, died in an Ogden hospital Aug. 23, 1975, after a long illness.

He was born Dec. 3, 1887. Spain. He married Teodora Idoeta Nov. 18, 1922, Salt Lake City. He came to the United States in 1904.

Mr. Allende was a former resident of Park City, owner and operator of the Star Hotel, member St. Joseph's Catholic Church, BPOE.

Survivors: wife, daughters, Louisa Blanch, Pilar A. Young, both Ogden; three grandchildren; 4 greatgrandchildren; brothers in Spain.

Funeral Mass was held at St. Joseph's Catholic Church, Ogden.

Burial, Washington Heights Memorial Park.

Park Record, 8/28/1975

Beautification Awards

Through the efforts of many older buildings will probably act hard working, Main Street business people, the town's busy commercial district for the most part sparkles under fresh paint with many bright new facades adding life to the City center.

A visitor to the Record office this week who hadn't been in town for over a year said she hardly recognized the place remarking "It looks like everyone's finally gotten it together".

Although, Main Street retains somewhat of a toothless grin appearance due to the vacant lots, the recent rennovation of many as a catalyst in stimulating new building.

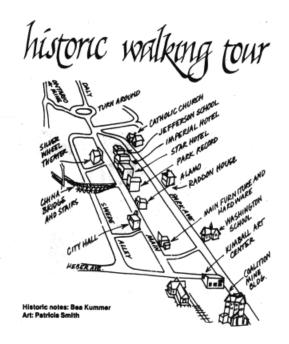
Most of the beautifyers will recieve their rewards in terms of increased business stimulated by an attractive shop; but just in case, the Chamber will give special awards to all merchants who substantially rennovated their Main Street buildings during the last year. Those awards will be presented at the Annual Winter Kick Off Banquet November 13.

Those receiving a token of public appreciation for their beautification efforts will be; Pete Toly, for the Red Banjo, Bill & Carol Rixey for the Star Hotel, John & Jennifer Sharp, for the Sharp Gallery, Pete Alvarez, for The Gypsy's Arm, Mat and Helen Alavarez, for the Timberhaus, Otto Mileti, for Cafe Ritz, Mayor Leon Uriarte for his Balcony, Bill & Carolyn Bloom for their Balcony, and Alan Crooks Et. Al for the Kimball Art Center. An award will be also given to the Pink Haus.

All of these people are to be congratulated for their efforts towards making Park City a better and more prosperous community.



Park Record, 11/11/1976


































tioned as a hotel.






1890s (Park City Historical Society & Museum)



early 1900s (Park City Historical Society & Museum)



Sarah Huy and son, 1914 (ancestry.com)



c. 1930s (Park City Historical Society & Museum, Pop Jenks Collection)



1970s

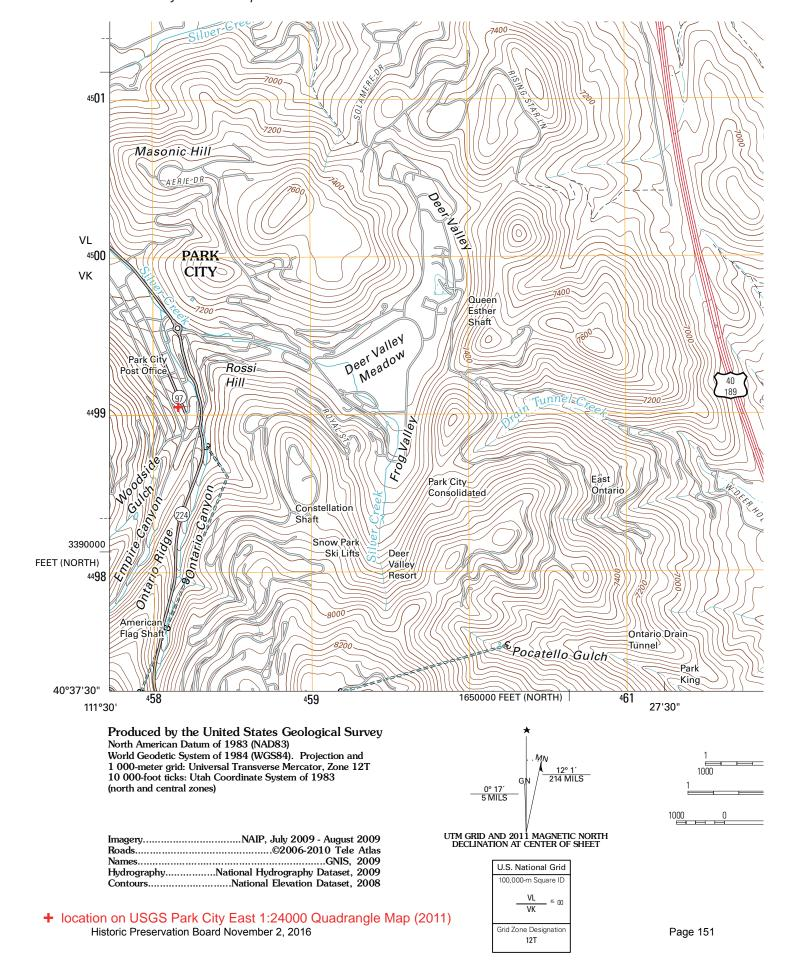


EXHIBIT D – 1982 Park City Survey Worksheet for Post-1930s Structures	

Name of site Star Hotel Subdivision Address 227 Main Block Lot(s) Owner Present Zoning HCB

Owner Address_____Use_ Hotel

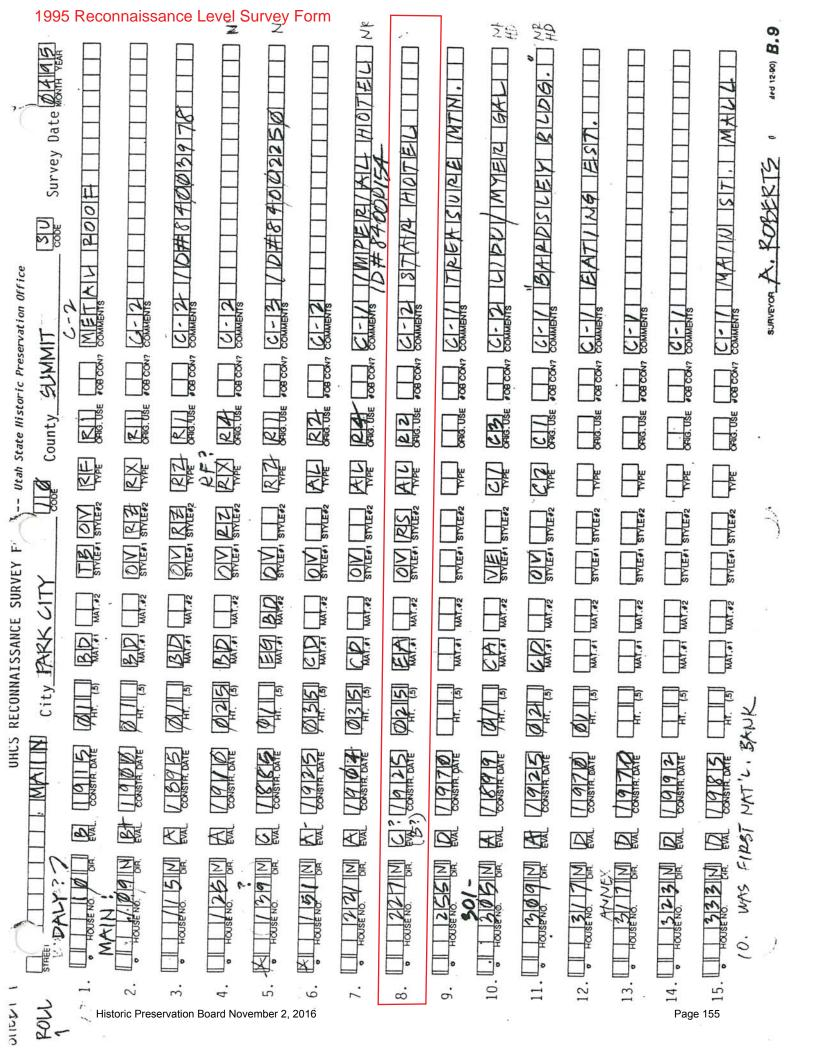
PRIMARY STRUCTURE



View_	northwest	oblique

SIGNIFICANCE OF SITE TO DISTRICT: Non-ContributoryxContributoryNOTE: Most post-1930 buildings are categorized as non-contributory. Comment: Star Hotel covers home of Joe Grover, Chinese entrepreneur; new facade pon in Depression; has been changed again. Treated as new. Form completed by: Ellen Beasley Date: April 1982				D	ate of photo_	2/82
NOTE: Most post-1930 buildings are categorized as non-contributory. Comment: Star Hotel covers home of Joe Grover, Chinese entrepreneur; new facade pon in Depression; has been changed again. Treated as new.				N	egative File_	10/33
orm completed by: Ellen Beasley Date:	NOTE: Most post-1 Comment: Star H	930 buildings are total covers home	of Joe Grover, Chi	n-contrib	utory.	
Official Completed by. Kilen Reacies	Form completed by:					
Beasley/February 1982	orm compreted by.	Ellen Beasley				

EXHIBIT E - 1995 Reconnaissance Level Survey Excerpts



4. RECREATION ECONOMY EXPANSION, 1966-1995 (Out of historic period)

Like other ski resort towns in the Mountain West, Park City's character has changed rapidly, dramatically and irretrievably in the last thirty years. For 100 years a small community of a few streets and one and two story buildings, the town's new-found wealth brought larger, taller buildings often replacing historic structures in "Old Town" and its surrounding environs. During the first decade of reinvestment and growth, development was not well controlled or guided with respect to preserving or being compatible with the historic environment. Tall, monolithic boxes like the Treasure Mountain Inn at the top of Main Street were built without regard to the scale, design or materials of their historic neighbors.

By the mid-1970s, however, longtime and recent residents alike voiced concern over the destruction of the city's historic sites and charming character. An historic district commission was founded by the City and design guidelines were prepared and put into effect by ordinance. In the late 1980s, a matching grant program for all building types was created to encourage restoration, especially of historic exteriors. Similarly, a demolition ordination was passed to encourage preservation. As a result, as many as 200 of Park City's historic buildings have been restored or rehabilitated to some extent. As important, the new construction in "Old Town" has become more compatible with the historic architecture.

D. FINDINGS

1. EVALUATION RATINGS

Approximately 850 buildings were recorded. The number is an estimate because some of the large buildings which run the entire length of a block and have more than one primary facade, were recorded twice, once for each street they faced. A few corner buildings were also recorded twice where it was not clear initially which way they faced.

Of these, the buildings were rated as follows (revised, Dec. 1995 list):

Rating	#	%
"A" sites (potentially eligible/architecturally significant and intact):	171	19.5
"B" sites (potentially eligible/slightly less significant and/or intact):	131	15.0
"C" sites (over 50 years old but altered and not presently eligible):	103	11.7
"D" sites (less than 50 years old and therefore register ineligible):	472	53.8


EXHIBIT F – 2007 Park	c City Historic Prop	erty Inventory Sup	plemental 1 Proper	ty Worksheet

ADDRESS: 227 Main Street

PARCEL#: PC-194

15-11-12. DETERMINATION OF HISTORICAL SIGNIFICANCE

... It is hereby declared that all Buildings, Structures and Sites within Park City which substantially comply with the standards of review found in Section 15-11-[12](A), are determined to be Significant for the purposes of this Chapter.



(A) STANDARDS OF REVIEW. In determining the Historic Significance of the Property at the hearing, the HPB shall evaluate whether the Building, Structure or Site demonstrates a quality of Significance in local, regional, state or national history architecture, archaeology, engineering or culture, and integrity of location, design, setting, materials,

and workmanship according to the following criteria:

Criteria	Evaluation
(1) The Building, Structure or Site is associated with events or lives of Persons Significant to our past; and/or	Yes, mining era.
(2) The Building, Structure or Site embodies the distinctive characteristics of a type, period or method of construction or that represent the work of a master; and/or	Yes, the structure embodies the distinctive characteristics: Spanish colonial revival elements, stucco/plaster, arched windows, austere exterior.
(3) The architectural or historical value or Significance of the Building, Structure or Site contributes to the Historic value of the Property and surrounding Area; and/or	Yes, the architectural and historical value of the structure contributes to the significance of the property and area.
(4) The Building, Structure, or Site is at least fifty (50) years old, or has achieved Significance within the past fifty (50) years if the Property is exceptional importance to the community; and/or	Yes, c. 1925, but may be built around earlier structure.
(5) The relation of Historic or architectural features found on the Building, Structure or Site to other such features within the surrounding Area; and/or	No, the architectural and historic features are not comparable with other significant structures in the area—only because of the lack of Spanish colonial revival style structures.
(6) Any other factors, including aesthetic, which may be relevant to the historical or architectural aspects of the Building, Structure or Site.	The structure is typical in scale and size to commercial buildings constructed during the mining era.

In addition to on-site visual analysis, the following were consulted in determining substantial compliance with the standards of review found in Title 15, Chapter 11, Section 12 Determination of Historical Significance.

Tax Photo	
1982 Survey	Non-contributory.
Evaluation	(100 ± 20 00 ± 20 00 ± 20 00 ± 20 00 ± 20 00 ± 20 00 00 ± 20 00 00 ± 20 00 00 00 00 00 00 00 00 00 00 00 00
Permit Files	
SHPO ¹	Utah Historic Sites Database ID # 57678. Property file—copy of form completed for the 1995 RLS—no more information than is listed in the database entry.
Tax Assessor	
PCHS&M ²	S. Morrison states that in-house research indicates b. 1929.
Other	Notes from previous surveys and visual cues suggest current façade was added in 1930's, but that an earlier structure may exist in some form beneath.

¹ State Historic Preservation Office

² Park City Historical Society and Museum

EXHIBIT G – Feb	oruary 4, 2009 His	storic Preservati	ion Board Staff F	Report and Minutes

Historic Preservation Board Staff Report

Author: Thomas E. Eddington, Jr., AICP

Dina Blaes, Preservation Consultant

Subject: Historic Sites Inventory

Date: February 4, 2009
Type of Item: Administrative



Planning Department

Summary Recommendation:

Staff recommends the Historic Preservation Board conduct a public hearing and approve the attached resolution (Exhibit A) adopting the Park City Historic Sites Inventory.

Topic:

Project Name: Park City Historic Sites Inventory

Applicant: Planning Department

Proposal: Adopt the Park City Historic Sites Inventory (HSI)

Background:

On August 4, the City Council adopted Ordinance 08-33 imposing a temporary moratorium on the demolition of any structure located within the municipal boundaries built before 1962. When the moratorium was imposed, City Council asked staff to develop a strategy for modifying the current way in which buildings are designated as historic so that more of the buildings that give Park City its unique character would be subject to the protections found in the LMC for Historically Significant Buildings.

At an October 2, 2008 work session, the City Council provided direction for staff to move forward in two areas:

- 1) Prepare amendments to Title 15-11-12 Determination of Historical Significance to accommodate "Landmark" and "Significant" designations to broaden the definition of historic properties.
- 2) Prepare an updated Historic Sites Inventory based on the new criteria to be presented to the HPB for adoption once the proposed changes to the LMC are adopted.

On January 7, 2009, the Planning Commission, at a public hearing, discussed the proposed LMC amendments to Title 15-11-12 and forwarded a positive recommendation for adoption by the City Council.

On January 22, 2009, the City Council, at a public hearing, discussed the proposed amendments and approved a resolution adopting LMC amendments to Land Management Code, Section 15-11-12 to establish the Park City Historic Sites Inventory.

The Land Management Code, Section 15-11-12: Park City Historic Sites Inventory specifies that the Planning Department shall maintain an inventory of Historic Sites located with Park City. The inventory is an important community development resource because Historic Sites:

- are eligible for specific Land Management Code exceptions;
- are eligible for Historic Preservation Board matching grants for preservation, rehabilitation, restoration, and reconstruction; and
- may not be demolished without City approval of a Certificate of Appropriateness for Demolition (CAD) Permit.

The Historic Sites Inventory was conducted by the City's Historic Preservation Consultant, and her staff Solutions using criteria set forth in Land Management Code, Section 15-11-12(A): Criteria for Designating Sites to the Park City Historic Sites Inventory.

Four hundred five (405) sites--with a total of five hundred twenty five (525) buildings, accessory buildings, and/or structures--are identified as meeting the criteria for designation to the Historic Sites Inventory. Of these sites, one hundred ninety-two (192) sites meet the criteria for designation as "Landmark" Sites and two hundred thirteen (213) sites meet the criteria for designation as "Significant" Sites. The official inventory of Historic Sites is attached to this report as Exhibit B and is also included on the City's website at http://www.parkcity.org/citydepartments/planning/hsi/HSI.pdf. Individual Historic Site Forms, along with digitized support documents, are on file with the Planning Department.

The current Historic Building Inventory includes three hundred fifty-nine (359) sites with a total of four hundred sixteen (416) buildings and/or structures.

Analysis and Discussion:

Sites were evaluated for compliance with the criteria set forth in Land Management Code, Section 15-11-12: Park City Historic Sites Inventory--(A) Criteria for Designating Sites to the Park City Historic Sites Inventory.

If the Historic Preservation Board agree that the Building(s), Accessory Building(s), and/or Structures that are the subject of the proposed HSI comply with the criteria outlined below, they will become the Historic Sites Inventory. In the future, if there are other sites which are the subject of an Application which comply with the criteria below, they will be added to the HSI.

15-11-12. PARK CITY HISTORIC SITES INVENTORY.

The Historic Preservation Board may designate Sites to the Historic Sites Inventory as a means of providing recognition to and encouraging the preservation of historic Sites in the community.

(A) CRITERIA FOR DESIGNATING SITES TO THE PARK CITY HISTORIC SITES INVENTORY.

- (1) LANDMARK SITE. Any Buildings (Main, Attached, Detached or Public), Accessory Buildings, and/or Structures may be designated to the Historic Sites Inventory as a Landmark Site if the Planning Department finds it meets all the criteria listed below:
 - (a) It is at least fifty (50) years old or has achieved Significance in the past fifty (50) years if the Site is of exceptional importance to the community; and
 - (b) It retains its historic integrity in terms of location, design, setting, materials, workmanship, feeling and association as defined by the National Park Service for the National Register of Historic Places; and
 - (c) It is significant in local, regional or national history, architecture, engineering or culture associated with at least one of the following:
 - (i) an era that has made a significant contribution to the broad patterns of our history,
 - (ii) The lives of persons significant in the history of the community, state, region, or nation, or
 - (iii) The distinctive characteristics of type, period, or method of construction or the work of a notable architect or master craftsman.
- (2) SIGNIFICANT SITE. Any Buildings (Main, Attached, Detached or Public), Accessory Buildings, and/or Structures may be designated to the Historic Sites Inventory as a Significant Site if the Planning Department finds it meets all the criteria listed below:
 - (a) It is at least fifty (50) years old or has achieved Significance in the past fifty (50) years if the Site is of exceptional importance to the community; and
 - (b) It retains its essential historical form; meaning there are no major alterations that have destroyed the essential historical form. Major alterations that destroy the essential historical form include:
 - (i) Changes in pitch of the main roof of the primary façade if:
 - (a) the change was made after the period of historic significance, or
 - (b) the change is NOT due to any structural failure, or (c) the change is NOT due to collapse as a result of inadequate maintenance on the part of the Applicant or a previous owner.

- (ii) Addition of upper stories or the removal of original upper stories occurred after the period of historic significance, or
- (iii) Moving it from its original location to one that is dissimilar to the original, or
- (iv) Addition(s) that significantly obscures the essential historical form when viewed from the primary public right-of-way.

(c) It is important in local or regional history, architecture, engineering or culture associated with at least one of the following:

- (i) An era of historic importance to the community, or
- (ii) Lives of persons who were of historic importance to the community, or
- (iii) Noteworthy methods of construction, materials, or craftsmanship used during the historic period.

Process:

An Owner/Applicant, as provided in the Land Management Code, may file an Application for the removal or addition of a Site from the Historic Sites Inventory at any time for review by the Historic Preservation Board.

Any Final Action regarding the adoption of the Historic Sites Inventory in its entirety may be appealed to the Board of Adjustment within ten (10) calendar days of the Historic Preservation Board's action pursuant to the Land Management Code, Section 15-1-18: Appeals and Reconsideration Process.

Notice:

Legal Notice of this public hearing was published in the Park Record and posted in the required public spaces. In addition, courtesy notice to property owners of the proposed sites on the HSI (not required by the Land Management Code) regarding this meeting was mailed on January 30, 2009.

The proposed Historic Sites Inventory was also posted on the City website (www.parkcity.org) on January 28, 2009.

Public Input:

A public hearing, conducted by the Historic Preservation Board, is required prior to designating sites to the Historic Sites Inventory. As of writing of this report, there has been no public input.

Alternatives:

- Conduct a public hearing on the Historic Sites Inventory described herein and approve the adoption of the attached resolution adopting the inventory as presented.
- Conduct a public hearing and reject the attached resolution adopting the inventory, providing specific findings for this action.
- Continue action on the resolution to a date certain.

Significant Impacts:

There are no significant fiscal impacts on the City as a result of approving the attached resolution adopting the Park City Historic Sites Inventory.

By approving the attached resolution adopting the Park City Historic Sites Inventory, the HPB will increase the number of properties subject to the protections found in the LMC for Historic Sites. In addition, the HPB will be following a specific policy directive expressed by the City Council on August 4, 2008.

Consequences of *not* taking the Recommended Action:

Not taking the recommended action may result in the demolition of historic structures. If the Historic Sites Inventory is not adopted before the expiration of the TZO on February 7, 2009, structures that would meet the criteria for designation as Landmark or Significant Sites under the LMC amendments may be demolished.

Recommendation:

Staff recommends the Historic Preservation Board conduct a public hearing and approve the attached resolution (Exhibit A) adopting the Park City Historic Sites Inventory.

Exhibits:

Exhibit A - HPB Resolution No. 09-01 Exhibit B - Park City Historic Sites Inventory

Exhibit A - HPB Resolution No. 09-01

A RESOLUTION ADOPTING THE PARK CITY HISTORIC SITES INVENTORY PURSUANT TO LAND MANAGEMENT CODE SECTION 15-11-12

WHEREAS, the Historic Preservation Board is charged with designating Sites to the Park City Historic Sites Inventory; and

WHEREAS, the Planning Department is charged with the responsibility of maintaining an inventory of Historic Sites in Park City

WHEREAS, the Historic Preservation Board has determined that the buildings, accessory buildings, and/or structures designated as either Landmark Sites or as Significant Sites on the Historic Sites Inventory meet the criteria set forth in section 15-11-12 of the Land Management Code; and

WHEREAS, the Historic Preservation Board duly noticed and conducted a public hearing at a regularly scheduled meeting on February 4, 2009;

NOW THEREFORE, be it resolved by the Historic Preservation Board of Park City:

<u>SECTION 1. INVENTORY ADOPTED</u>. Sites in their entirety including buildings, accessory buildings, and/or structures designated as Landmark Sites or Significant Sites in the Park City Historic Sites Inventory are hereby adopted as the official inventory of historic sites pursuant to Land Management Code, Section 15-11-12, or any successor provision.

SECTION 2. INVENTORY TO BE FILED WITH THE CITY RECORDER. The Historic Sites Inventory shall be kept on file and available to the public at the City Recorder's Office. The support documentation may be kept in the Planning Department so long as it is referenced by the inventory on file with the City Recorder and made available for public inspection upon request during regular business hours.

<u>SECTION 3. EFFECTIVE DATE.</u> This resolution shall take effect immediately.

PASSED AND ADOPTED this 4th day of February, 2009.

Approved as to form:	Todd Ford, Chairperson
Mark Harrington, City Attorney	

HISTORIC PRESERVATION BOARD

ANCHOR AVENUE



55 Anchor Avenue Landmark Site

CHAMBERS STREET



64 Chambers Street Landmark Site

CRESCENT TRAM



732 CRESCENT TRAM Landmark Site

DALY AVENUE



5 DALY AVENUE Significant Site



10 DALY AVENUE Significant Site



24 DALY AVENUE Landmark Site



61 DALY AVENUE Landmark Site



61 DALY AVENUE



71 DALY AVENUE Significant Site



81 DALY AVENUE (tax photo - panelized) Significant Site



97 DALY AVENUE Landmark Site



118 DALY AVENUE (pre-partial Reconstruction) Significant Site



124 DALY AVENUE Significant Site



131 DALY AVENUE Landmark Site



142 DALY AVENUE Landmark Site

DALY AVENUE



145 DALY AVENUE Landmark Site



161 DALY AVENUE Significant Site



162 DALY AVENUE Landmark Site



166 DALY AVENUE Landmark Site




167 DALY AVENUE Significant Site



172 DALY AVENUE Significant Site



173 DALY AVENUE Significant Site



173 DALY AVENUE



180 DALY AVENUE Significant Site



187 DALY AVENUE Significant Site



199 DALY AVENUE Significant Site



239 DALY AVENUE Significant Site

DALY AVENUE



239 DALY AVENUE



243 DALY AVENUE Landmark Site



255 DALY AVENUE Significant Site



257 DALY AVENUE Significant Site



257 DALY AVENUE



269 DALY AVENUE Landmark Site



269 DALY AVENUE



279 DALY AVENUE Landmark Site



291 DALY AVENUE Significant Site



297 DALY AVENUE Significant Site



309 DALY AVENUE Significant Site



309 DALY AVENUE (right building only)

DALY AVENUE



314 DALY AVENUE Landmark Site



360 DALY AVENUE Significant Site



360 DALY AVENUE

DEER VALLEY DRIVE



555 Deer Valley Drive Significant Site



560 DEER VALLEY DRIVE Significant Site



577 Deer Valley Drive Significant Site

DEER VALEY LOOP ROAD



595 DEER VALLEY LOOP Significant Site



632 DEER VALLEY LOOP Significant Site

DOC HOLLIDAY DRIVE



2465 DOC HOLLIDAY DR Significant Site

EMPIRE AVENUE



830 EMPIRE AVENUE Landmark Site



835 EMPIRE AVENUE Landmark Site



841 EMPIRE AVENUE Significant Site



844 EMPIRE AVENUE Significant Site



901 EMPIRE AVENUE Significant Site



911 EMPIRE AVENUE Landmark Site



920 EMPIRE AVENUE Significant Site



923 EMPIRE AVENUE Significant Site



939 EMPIRE AVENUE Landmark Site



963 EMPIRE AVENUE Significant Site



964 EMPIRE AVENUE Significant Site



1004 EMPIRE AVENUE Significant Site



1011 EMPIRE AVENUE Significant Site



1013-1015 EMPIRE AVE Significant Site



1063 EMPIRE AVENUE Significant Site

FOURTH STREET



120 FOURTH STREET Significant Site

GRANT AVENUE



130 GRANT AVENUE (now Main Street frontage) Significant Site



210 GRANT AVENUE Significant Site



222 GRANT AVENUE Significant Site



250 GRANT AVENUE Significant Site



250 GRANT AVENUE Accessory Structure



262 GRANT AVENUE Significant Site



270 GRANT AVENUE Landmark Site



304 GRANT AVENUE Significant Site

HEBER AVENUE



199 HEBER AVENUE Significant Site



201 HEBER AVENUE Significant Site

HIGHWAY 224



3000 Highway 224 (Total of six structures) Landmark Site



3000 Highway 224



3000 Highway 224

HILLSIDE AVENUE



9 HILLSIDE AVENUE (pre-reconstruction) Significant Site



9 HILLSIDE AVENUE (pre-reconstruction)



27 HILLSIDE AVENUE Landmark Site



37 HILLSIDE AVENUE Significant Site



114 HILLSIDE AVENUE Significant Site



114 HILLSDIE AVENUE Accessory Building

KEARNS BOULEVARD



2780 KEARNS BOULEVARD Landmark Site



2780 KEARNS BOULEVARD

KING ROAD



33 KING ROAD Landmark Site



33 KING ROAD



69 KING ROAD Landmark Site



69 KING ROAD



74 KING ROAD Significant Site



80 KING ROAD Significant Site



81 KING ROAD Significant Site

LUCKY JOHN DRIVE



1400 LUCKY JOHN DRIVE Significant Site

PARK CITY HISTORIC SITES INVENTORY -- January 2009

Sites listed alphabetically by street name then numerically by building number.



109 Main Street Significant Site



115 MAIN STREET Significant Site



122 MAIN STREET Significant Site



125 MAIN STREET Landmark Site



133 MAIN STREET Significant Site




140 MAIN STREET Landmark Site



148 MAIN STREET (aka 130 Grant Avenue) Significant Site



150 MAIN STREET Landmark Site



151 MAIN STREET Landmark Site



158 MAIN STREET Significant Site



170 MAIN STREET Landmark Site



176 MAIN STREET Landmark Site



186 MAIN STREET Significant Site



221 MAIN STREET Landmark Site



227 MAIN STREET Significant Site



268 MAIN STREET Significant Site



305 MAIN STREET Landmark Site



306 MAIN STREET Landmark Site



309 MAIN STREET Landmark Site



312 MAIN STREET Landmark Site



322 MAIN STREET Landmark Site



328 MAIN STREET Landmark Site



347 MAIN STREET Significant Site



350 MAIN STREET Landmark Site



354 MAIN STREET Significant Site



355-357 MAIN STREET Significant Site



359 MAIN STREET Significant Site



361 MAIN STREET Landmark Site



368 MAIN STREET Landmark Site



402 MAIN STREET Landmark Site



405 MAIN STREET Landmark Site



408 MAIN STREET Significant Site



412 MAIN STREET Significant Site



419 MAIN STREET Landmark Site



427 MAIN STREET Landmark Site



430 MAIN STREET Landmark Site



434 MAIN STREET Landmark Site



436 MAIN STREET Landmark Site




438 MAIN STREET Landmark Site



440 MAIN STREET Landmark Site



442 MAIN STREET Significant Site



447 MAIN STREET Landmark Site



453 MAIN STREET Significant Site



461-463 MAIN STREET Significant Site



508 MAIN STREET Landmark Site



509 MAIN STREET Landmark Site




510 MAIN STREET Significant Site



511 MAIN STREET Landmark Site



515 MAIN STREET Significant Site



523 MAIN STREET Landmark Site



524 MAIN STREET Landmark Site



526 MAIN STREET Landmark Site



528 MAIN STREET Landmark Site



540 MAIN STREET Landmark Site



541 MAIN STREET Landmark Site



550 MAIN STREET Landmark Site



556 MAIN STREET Significant Site



558 MAIN STREET Significant Site



562 MAIN STREET Landmark Site



573 MAIN STREET Landmark Site



586 MAIN STREET Significant Site



591 MAIN STREETSignificant Site



660 MAIN STREET Landmark Site

MARSAC AVENUE



220 MARSAC AVENUE Significant Site



252 MARSAC AVENUE Landmark Site



334 MARSAC AVENUE Landmark Site



338 MARSAC AVENUE Significant Site



342 MARSAC AVENUE Landmark Site



402 MARSAC AVENUE Significant Site



412 MARSAC AVENUE Landmark Site



416 MARSAC AVENUE Landmark Site



445 MARSAC AVENUE Landmark Site



508 MARSAC AVENUE Significant Site

MCHENRY STREET



253 MCHENRY STREET Landmark Site



253 MCHENRY STREET



257 MCHENRY STREET Significant Site

MONITOR DRIVE



2245 MONITOR DRIVE Significant Site



2414 MONITOR DRIVE Significant Site



2414 MONITOR DRIVE Accessory Building



2414 MONITOR DRIVE Structure

NORFOLK AVENUE



143 NORFOLK AVENUE Significant Site



164 NORFOLK AVENUE Significant Site



668 NORFOLK AVENUE Landmark Site



668 NORFOLK AVENUE Accessory Buildings



713 NORFOLK AVENUE Landmark Site



802 NORFOLK AVENUE Landmark Site



803 NORFOLK AVENUE Significant Site



803 NORFOLK AVENUE Accessory Building



811 NORFOLK AVENUE Landmark Site



811 NORFOLK AVENUE Accessory structure



823 NORFOLK AVENUE Landmark Site



823 NORFOLK AVENUE Accessory Building

NORFOLK AVENUE



824 NORFOLK AVENUE Landmark Site



827 NORFOLK AVENUE Significant Site



835 NORFOLK AVENUE Significant Site



843 NORFOLK AVENUE Landmark Site



901 NORFOLK AVENUE Significant Site



902 NORFOLK AVENUE Landmark Site



915 NORFOLK AVENUE Significant Site



920 NORFOLK AVENUE Landmark Site



921 NORFOLK AVENUE Significant Site



933 NORFOLK AVENUE Landmark Site



945 NORFOLK AVENUE Landmark Site



946 NORFOLK AVENUE Landmark Site

NORFOLK AVENUE



955 NORFOLK AVENUE Landmark Site



962 NORFOLK AVENUE Landmark Site



1002 NORFOLK AVENUE Significant Site



1002.5 NORFOLK AVENUE Landmark Site



1003 NORFOLK AVENUE Landmark Site



1003 NORFOLK AVENUE Accessory Building



1009 NORFOLK AVENUE Significant Site



1021 NORFOLK AVENUE Significant Site



1055 NORFOLK AVENUE Significant Site



1063 NORFOLK AVENUE Significant Site



1101 NORFOLK AVENUE Landmark Site



1102 NORFOLK AVENUE Landmark Site

NORFOLK AVENUE



1135 NORFOLK AVENUE Significant Site

ONTARIO AVENUE



264 ONTARIO AVENUE Landmark Site



308 ONTARIO AVENUE Significant Site



316 ONTARIO AVENUE Landmark Site



317 ONTARIO AVENUE Significant Site



323 ONTARIO AVENUE N Landmark Site



335 ONTARIO AVENUE Landmark Site



355 ONTARIO AVENUE Landmark Site



405 ONTARIO AVENUE Significant Site



413 ONTARIO AVENUE Landmark Site



417 ONTARIO AVENUE Landmark Site



422 ONTARIO AVENUE Significant Site

ONTARIO CANYON STREET



44 ONTARIO CANYON ST Landmark Site



104 PARK AVENUE Significant Site



121 PARK AVENUE Landmark Site



139 PARK AVENUE Landmark Site



145 PARK AVENUE Significant Site



157 PARK AVENUE Landmark Site



161 PARK AVENUE Landmark Site



259 PARK AVENUE Landmark Site



263 PARK AVENUE Significant Site



305 PARK AVENUE Significant Site



323 PARK AVENUE Landmark Site



325 PARK AVENUE Landmark Site



339 PARK AVENUE Significant Site



343 PARK AVENUE Landmark Site



351 PARK AVENUE Landmark Site



363 PARK AVENUE Landmark Site



364 PARK AVENUE Significant Site



401 PARK AVENUE Landmark Site



402 PARK AVENUE Landmark Site



411 PARK AVENUE Significant Site



416 PARK AVENUE Landmark Site



421 PARK AVENUE Landmark Site



424 PARK AVENUE Landmark Site



430 PARK AVENUE Significant



437 PARK AVENUE Significant Site



445 PARK AVENUE Landmark Site



455 PARK AVENUE Landmark Site



463 PARK AVENUE Landmark Site



502 PARK AVENUE Landmark Site



517 PARK AVENUE Landmark Site



525 PARK AVENUE Landmark Site



526 PARK AVENUE Significant Site



527 PARK AVENUE Significant Site



528 PARK AVENUE Landmark Site



539 PARK AVENUE Landmark Site




543 PARK AVENUE Landmark Site



553 PARK AVENUE Landmark Site



557 PARK AVENUE Significant Site



561 PARK AVENUE Significant Site



569 PARK AVENUE Significant Site



575 PARK AVENUE Landmark Site



602 PARK AVENUE Significant Site



606 PARK AVENUE Landmark Site



610 PARK AVENUE Landmark Site



614 PARK AVENUE Landmark Site



630 PARK AVENUE Significant Site



638 PARK AVENUE Landmark Site



651 PARK AVENUE Landmark Site



657 PARK AVENUE Significant Site



690 PARK AVENUE Landmark Site



698 PARK AVENUE Landmark Site



703 PARK AVENUE Landmark Site



703 PARK AVENUE GARAGE (Pre-rehab) Landmark Site



801 PARK AVENUE Significant Site



811 PARK AVENUE Significant Site



817 PARK AVENUE Significant Site



819 PARK AVENUE Significant Site



820 PARK AVENUE Significant Site



909 PARK AVENUE Significant Site



915 PARK AVENUE Significant Site



923 PARK AVENUE Significant Site



929 PARK AVENUE Landmark Site



937 PARK AVENUE Significant Site



943 PARK AVENUE Landmark Site



949 PARK AVENUE Significant Site



959 PARK AVENUE Landmark Site



1015 PARK AVENUE Significant Site



1021 PARK AVENUE Landmark Site



1043 PARK AVENUE Significant Site



1043 PARK AVENUE Accessory Building



1049 PARK AVENUE Landmark Site



1059 PARK AVENUE Significant Site



1060 PARK AVENUE Landmark Site



1062 PARK AVENUE Landmark Site



1063 PARK AVENUE Landmark Site



1101 PARK AVENUE Significant Site



1102 PARK AVENUE Significant Site



1108 PARK AVENUE Significant Site



1109 PARK AVENUE Significant Site



1114 PARK AVENUE Significant Site



1119 PARK AVENUE Landmark Site



1124 PARK AVENUE Landmark Site



1125 PARK AVENUE Landmark Site



1128 PARK AVENUE Landmark Site



1129 PARK AVENUE Significant Site



1135 PARK AVENUE Significant Site



1141 PARK AVENUE Landmark Site



1141 PARK AVENUE Accessory Building



1149 PARK AVENUE Significant Site



1150 PARK AVENUE Landmark Site



1160 PARK AVENUE Significant Site



1209 PARK AVENUE Landmark Site



1215 PARK AVENUE Landmark Site



1255 PARK AVENUE Landmark Site



1266 PARK AVENUE Significant Site



1274 PARK AVENUE Significant Site



1280 PARK AVENUE Landmark Site



1301 PARK AVENUE Landmark Site



1304 PARK AVENUE Landmark Site



1323 PARK AVENUE Significant Site



1326 PARK AVENUE (during construction)
Significant Site



1326 PARK AVENUE (rear-during construction)



1328 PARK AVENUE Landmark Site



1333 PARK AVENUE Landmark Site



1354 PARK AVENUE Landmark Site



1359 PARK AVENUE Significant Site



1406 PARK AVENUE Significant Site



1420 PARK AVENUE Significant Site



1450 PARK AVENUE Significant Site

PARK AVENUE



1460 PARK AVENUE Significant Site



1488 PARK AVENUE Significant Site



1503 PARK AVENUE Landmark Site



1503 PARK AVENUE Accessory Building

PROSPECT STREET



9 PROSPECT STREET Significant Site



14 PROSPECT STREET Significant Site



22 PROSPECT STREET Landmark Site



36 PROSPECT STREET Landmark Site



51 PROSPECT STREET Landmark Site



52 PROSPECT STREET Significant Site



57 PROSPECT STREET Landmark Site



59 PROSPECT STREET Landmark Site



60 PROSPECT STREET Significant Site



68 PROSPECT STREET Landmark Site



101 PROSPECT STREET Landmark Site

RIDGE AVENUE



147 RIDGE AVENUE Landmark Site

ROSSIE HILL DRIVE



622 ROSSIE HILL DRVIE Landmark Site



652 ROSSIE HILL DRIVE Landmark Site



660 ROSSIE HLL DRIVE Landmark Site

SAMPSON AVENUE



16 SAMPSON AVENUE Significant Site



40 SAMPSON AVENUE Significant Site



41 SAMPSON AVENUE Landmark Site



60 SAMPSON AVENUE Significant Site



115 SAMPSON AVENUE Significant Site

SANDRIDGE ROAD



130 SANDRIDGE AVENUE Landmark Site



130 SANDRIDGE AVENUE Accessory Building



152 SANDRIDGE AVENUE Significant Site



152 SANDRIDGE AVENUE Accessory Building



156 SANDRIDGE AVENUE Accessory Building



164 SANDRIDGE AVENUE Significant Site



218 SANDRIDGE AVENUE Significant Site



222 SANDRIDGE AVENUE Landmark Site



222 SANDRIDGE AVENUE Accessory Building



228 SANDRIDGE AVENUE Significant Site



228 SANDRIDGE AVENUE Accessory Building



244 SANDRIDGE AVENUE Significant Site

SEVENTH STREET



39 SEVENTH STREET Landmark Site



41 SEVENTH STREET Significant Site

SILVER KING DRIVE



END OF SILVER KING DR Landmark Site

SUNNYSIDE DRIVE



601 SUNNYSIDE DRIVE (pre-Reconstruction)
Landmark Site

SWEDE ALLEY



147 SWEDE ALLEY Landmark Site

THREE KINGS DRIVE



1895 THREE KINGS DRIVE Significant Site



109 WOODSIDE AVENUE Landmark Site



109 WOODSIDE AVENUE Accessory building



133 WOODSIDE AVENUE Significant Site



139 WOODSIDE AVENUE Significant Site



149 WOODSIDE AVENUE Significant Site



232 WOODSIDE AVENUE Landmark Site



311 WOODSIDE AVENUE Significant Site



335 WOODSIDE AVENUE Landmark Site



347 WOODSIDE AVENUE Significant Site



359 WOODSIDE AVENUE Significant Site



401 WOODSIDE AVENUE Significant Site



405 WOODSIDE AVENUE Significant Site



424 WOODSIDE AVENUE Significant Site



429 WOODSIDE AVENUE (pre-construction)
Significant Site



481 WOODSIDE AVENUE Significant Site



501 WOODSIDE AVENUE Significant Site



505 WOODSIDE AVENUE Significant Site



543 WOODSIDE AVENUE Significant Site



563 WOODSIDE AVENUE Significant Site



564 WOODSIDE AVENUE Landmark Site



586 WOODSIDE AVENUE Significant Site



605 WOODSIDE AVENUE Significant Site



615 WOODSIDE AVENUE Significant Site



627 WOODSIDE AVENUE Significant Site



633 WOODSIDE AVENUE Significant Site



655 WOODSIDE AVENUE Landmark Site



664 WOODSIDE AVENUE Significant Site



733 WOODSIDE AVENUE Significant Site



805 WOODSIDE AVENUE Significant Site



817 WOODSIDE AVENUE Landmark Site



823 WOODSIDE AVENUE Significant Site



827 WOODSIDE AVENUE Significant Site



835 WOODSIDE AVENUE Significant Site



839 WOODSIDE AVENUE Landmark Site



901 WOODSIDE AVENUE Landmark Site



905 WOODSIDE AVENUE Significant Site



909 WOODSIDE AVENUE Significant Site



919 WOODSIDE AVENUE Significant Site



951 WOODSIDE AVENUE Landmark Site



1002 WOODSIDE AVENUE Significant Site



1007 WOODSIDE AVENUE Significant Site



1010 WOODSIDE AVENUE Landmark Site



1013 WOODSIDE AVENUE Significant Site



1020 WOODSIDE AVENUE Significant Site



1026 WOODSIDE AVENUE Landmark Site



1045 WOODSIDE AVENUE Significant Site



1053 WOODSIDE AVENUE Significant Site



1057 WOODSIDE AVENUE Landmark Site



1057 WOODSIDE AVENUE Accessory building



1060 WOODSIDE AVENUE Significant Site



1062 WOODSIDE AVENUE Significant Site



1100 WOODSIDE AVENUE Landmark Site



1103 WOODSIDE AVENUE Significant Site



1107 WOODSIDE AVENUE Significant Site



1110 WOODSIDE AVENUE Landmark Site



1120 WOODSIDE AVENUE Significant



1120 WOODSIDE AVENUE Accessory building



1127 WOODSIDE AVENUE Landmark Site



1147 WOODSIDE AVENUE Significant Site



1158 WOODSIDE AVENUE Significant Site



1162 WOODSIDE AVENUE Landmark Site



1167 WOOSIDE AVENUE Landmark Site



1323 WOODSIDE AVENUE Significant Site



1439 WOODSIDE AVENUE Significant Site



1439 WOODSIDE AVENUE Accessory structure



1445 WOODSIDE AVENUE Significant Site



1455 WOODSIDE AVENUE Significant Site

Ms. Blaes asked the Board Members to especially consider attending the training on March 3rd with the State Historic Preservation Office. She noted that the HPB previously supported having a requirement within the Land Management Code that any proposed projects related to Landmark sites result in the building retaining its designation as a Landmark site. This means that any project would have to meet the Department of Interior Standards. On March 3rd the State Historic Preservation staff will walk through these sites with the Staff and approach the methodology for making sure an application complies with the Department of Interior Guidelines.

REGULAR AGENDA/ACTION ITEMS/PUBLIC HEARINGS

<u>Historic Sites Inventory – The adoption of landmark and significant sites revised inventory</u>

The Staff recommended that the HPB conduct a public hearing and approve the attached resolution as Exhibit A in the Staff report, adopting the Park City Historic Sites Inventory. The Staff report contained background on how they have reached this point.

Ms. Blaes clarified some points in the Analysis and Discussion section of the Staff report. On January 22nd the City Council adopted amendments to the Land Management Code that changed the way historic sites are designated in Park City. She noted that the Staff report contained the LMC language under the analysis and discussion section. Ms. Blaes pointed out the criteria for designating sites to the inventory for both landmark sites and significant sites. She noted that one of the requirements for designation of a significant site is to retain essential historical form. This is defined in the LMC as the "physical characteristics of a structure that make it identifiable as existing in or relating to an important era in the past".

Ms. Blaes referred to the Process section and noted that the in the previous LMC it was not clear who could apply for a building to be designated. That has now been clarified and it can be either the owner/applicant or the Planning Department. Following this action, an owner or the Planning Department can bring additional applications to the HPB for consideration and designation as significant or landmark sites. Ms. Blaes remarked that another point that was clarified in the LMC changes was to clearly state criteria for removal of a site. She felt it was important to understand that adoption of the Historic Sites Inventory would not preclude any applicant or owner in the future to come before the HPB with additional information as to why their building should not be on the inventory list. The owner has the right to be heard and to have a public hearing to determine whether or not it should be removed from the inventory.

Board Member Durst clarified that the request could come from the owner or the Planning Department. Ms. Blaes answered yes.

Ms. Blaes noted that the City does not have intensive level surveys on all these buildings and they have done their best to increase the amount of information to help justify designation. However, it is possible that an owner could come forward with a fully researched intensive level survey that would show that the site does not meet the criteria for designation. The intent is to have a clear process in the LMC for allowing that to occur. Ms. Blaes believed this would be discussed further as they look at the LMC changes being proposed for the design review process, as they affect landmark sites versus significant sites.

Ms. Blaes stated that the Staff report contained information regarding significant impacts and the consequences of not taking action this evening.

Ms. Blaes distributed copies of corrections to Exhibit B. She also passed out documents for individual properties with information that was representative of the type of information that is electronically available to the Staff. Each document contained a three or four page written description providing a legal description, architectural description, cites sources used, tax records, photos, and sandborn maps.

Ms. Blaes stated that the corrections made for the inventory being approved this evening were for: 74 King Road, 143 Norfolk Avenue, 668 Norfolk Avenue, 713 Norfolk Avenue, 929 Park Avenue, 14 Prospect, and 130 Sandridge. She had prepared a power point presentation showing past and current photographs of these properties to show the modifications made to each structure. After reviewing each property, corrections were made and the above stated structures were re-designated.

Ms. Blaes reviewed each site and explained why, after further assessment, 74 King Road was re-designated as a landmark site; 143 was re-designated from significant to landmark; 668 Norfolk was re-designated from landmark to significant site because the roof top rear addition renders it ineligible for National Register listing.

Board Member Kimball noted that 668 is actually 662 Norfolk, however Norfolk not longer exists in that location and suggested that they use Crescent Tram as the street address. Ms. Blaes clarified that the legal description is listed under 668 Norfolk and she preferred to keep that address. She stated that for many properties, the City's address does not match the County's address.

Ms. Blaes continued with the designation corrections. She noted that 713 Norfolk was re-designated from landmark to significant site because of significant alternations to the side and rear. 929 Park Avenue was re-designated from landmark to significant because of alterations. She noted that some of the alterations are reversible and the structure could return to its landmark status. Until then it should be designated as a significant site. Ms. Blaes remarked that 14 Prospect was originally listed as a significant site, but based on photographic information they discovered that it should be listed as a landmark site. She noted that the alterations to the front entry portico are easily reversible.

Chair Ford wanted to know if alterations are reversible on both 929 Park Avenue and 14 Prospect, why one can be a landmark structure and the other is not. Ms. Blaes replied that 929 could not be landmark primarily because of changes to the window openings. The difference is what was added but can be taken away versus something that must be completely reconstructed.

Ms. Blaes noted that 120 Sandridge was originally listed as a landmark site; however the tax card indicates that changes were made outside the historic period and the property was re-designated to a significant site.

Mr. Blaes reviewed the list of mining related sites and structures as outlined in the packet. She noted that these structures were originally assessed in 1991 by Sandra Morrison in the reconnaissance level survey. They all meet the criteria for designation of

significant sites as shown in the photographs, however, further verification needs to be done to make sure each structure still exists. Due to the snow, they were not able to do any verification. Ms. Blaes requested that the Board approve the mining related structures listed in the packet this evening as significant sites on the inventory, with the stipulation that additional research and verification for any designation of landmark sites would be done and that any of these designations could come back to the HPB at a later date.

Chair Ford asked if the mining structures are all inclusive and asked about a structure at the end of Daly. Ms. Blaes stated that if there are additional structures, she recommended that the HPB make a motion to instruct the Planning Staff to do a full reconnaissance level survey of all mining related structures to be part of a comprehensive package. She was not comfortable submitting any other structures for designation without further information.

Board Member Holmgren referred to page 37 of the Staff report, the current Boulevard Buildings, and recalled that the HPB had previously determined that those buildings were in bad shape. Ms. Blaes replied that they are in bad shape, but she was directed by former Planning Director, Patrick Putt, to conduct an intensive level survey, and those came in as being eligible for National Register listing.

Board Member Martz commented on 1062 Woodside Avenue and understood that prior to his time on the Board, the HPB had found that building to be insignificant. Ms. Blaes replied that the determination was made under old criteria. She pointed out that new criteria was established by City Council action on January 22nd. Board Member Martz noted that in the 1990's, 632 Deer Valley Loop was found to be insignificant. Ms. Blaes reiterated that those previous determinations are irrelevant due to the new criteria.

Assistant City Attorney, Polly Samuels McLean, asked if there was a list of sites that the HPB previously deemed as significant that were not on the list. Ms. Blaes stated that she did not know every determination of significance that was made in the last five years. However, she could say that the structures on the list meet the criteria in the current Land Management Code, which was adopted on January 22nd. She believed there were more buildings on the list than the HPB had deemed significant in previous decisions, since the City Council had broadened the criteria to include more buildings.

Board Member Kimball asked Ms. Blaes to comment on the house on Doc Holiday Drive that was moved in from Coalville. He noted that Doc Holiday Drive did not exist during the mining era and the house from Coalville appears out of place. Ms. Blaes explained that the criteria in the Land Management Code talks about moving structures into a location that is dissimilar from its original location. From what they know about the original location in Coalville, they did not feel it met the definition of dissimilar location as approved by the City Council. Ms. Blaes pointed out that the structure would not meet landmark status because of the distance it was moved, but it does meet the criteria for significant sites.

Ms. Blaes stated that as the Board Members go through the PDF file, the address may be different from the address of the structure seen in the photograph. She wanted it clear that it is the structure in the photograph and not the address that is important. As an example, she indicated photographs of structures that no longer exist or exist in some other form or place, or plans were approved for partial reconstruction. She specifically

mentioned 118 and 124 Daly Avenue as examples. For those types of structures, the Historic Site form indicates which of those should be re-evaluated if the owners follow the plan that was approved by the Planning Department. Ms. Blaes strongly recommended that when those projects are completed or nearing completion, that they make sure these structures are considered to be significant sites on the inventory and that they comply with the plans approved by Staff.

Chair Ford thought this detail might need to be addressed in a resolution to indicate that when the address and the photo do not correspond, the photo rules. Ms. Blaes believed the HPB could state this as part of their motion.

Chair Ford asked if the properties that might have different addresses should be included as aka addresses. Ms. Blaes pointed out that in cases where there are several known addresses for one structure, those are identified on the forms that were passed out this evening as an aka.

Chair Ford opened the public hearing.

Ron Whaley, a resident at 819 Park Avenue, noted that earlier the Board addressed mine sites that were quite a ways out of the City limits. He wanted to know how wide a net the Board was casting in their evaluations.

Chair Ford did not believe any of the mine sites were outside of the City limits. Mr. Whaley argued that 90% of the sites are outside the City limits. Chair Ford clarified that those sites were brought into the City as part of the annexation of Park City Mountain Resort.

Mr. Whaley objected to the incorrect listing of his property at 819 Park Avenue to the inventory list. He was aware of the stated procedure that the City followed, however, he sees no other governmental activity where a citizen needs to defend himself against an allegation with such abusive conduct by the City. He stated that the HPB through the auspice of the City, compiled an inventory list based on the compilation of second and third hand information. That information is being deemed by the Board as being accurate without checking it themselves or asking the property owners to verify that information. Mr. Whaley pointed out that when this inventory is passed, this information would become law and have the effect of law. The only way a property owner can defend himself is by paying \$200 for the privilege of appearing before the HPB to correct something that violates the sensibility of transparent government. Mr. Whaley assumed that none of the Board members had gone through the inventory to check viability and correctness, which he believes violates the matter of fair government.

Susan Coring, a resident at 1141 Park Avenue, believed there was an error in the Inventory and she was unsure if this was the forum to present that correction.

Chair Ford encouraged Ms. Coring to continue.

Ms. Coring noted that the Inventory shows her property correctly at 1141 Park Avenue and the next segment picture shows an accessory building identified as being the back of their property. She noted that this was incorrect and the accessory building should be listed at 1129 Park Avenue.

John Stafsholt, a resident at 633 Woodside, stated that his house was recently included as a significant site and he applauded that action as the right thing to do. He indicated that others in attendance this evening had the same situation where their structures were not protected and not on the original inventory list. Those properties have since been included and the property owners believe the City is doing the right thing by trying to protect these historic houses. Mr. Stafsholt reminded the Board that the temporary zoning ordinance would expire in three days. If the HPB does not take positive action on this Inventory, they will start seeing demolition permits on Monday. He urged the HPB to follow through with the process.

Chair Ford closed the public hearing.

Chair Ford asked for an update on the demolition moratorium. He asked if there was pending action from the City Council if this inventory list is not approved within the next three days. Director Eddington was unaware of pending action and noted that the TZO would expire on February 7th.

Assistant Attorney McLean clarified that State law requires that the moratorium only last for six months. If no action is taken after six months, the moratorium would expire. Ms. McLean pointed out that the existing moratorium would expire in three days, however, if this inventory is adopted, the protections as part of the resolution would apply.

The next City Council meeting was scheduled for the following evening. Ms. Blaes pointed out that nothing related to the Historic Sites Inventory was noticed for that agenda. The inventory could be discussed but no action could be taken.

Chair Ford asked if it was necessary for the City Council to vote the inventory into law. Director Eddington answered no. The HPB has that full authorization. Ms. Blaes remarked that this item could be heard again at the next HPB meeting on February 18th.

Board Member Holmgren pointed out that some of the pictures in the packet had nothing written underneath them. Ms. Blaes stated that those were probably accessory buildings.

Ms. Blaes stated that two pieces of information had been prepared. The designation came as a result of the historic site forms that were prepared on each of the properties photographed in the packet. The forms contain substantially more information than what was included in the photograph. She used a structure at 543 Woodside as an example. Accessory structures behind the building were identified on the form but they were not shown on the photograph. Ms. Blaes felt it was important to understand that there is a group of documentation on file with the Planning Department that supports the designation. The resolution states that anyone can request copies of that documentation during regular business hours and it would be provided.

Board member Durst asked if it had to be an all or nothing resolution or if the HPB could hold certain properties in abeyance. Ms. Blaes replied that the language in the resolution talks about the list in its entirety. Assistant Attorney McLean believed the HPB could consider removing questionable structures from the inventory; however, she suggested that it be done in a manner where all the criteria is reviewed. If structures are taken off the inventory they would be exposed to demolition without a CAD or any other restrictions.

Board Member Werbelow clarified that the existing inventory list has 359 sites and the proposed list has 400 sites; therefore, 46 new sites were added. She asked if there was any type of designation to identify the newly added sites. Ms. Blaes stated that the information was available but she had not broken it out on the inventory. Board Member Werbelow felt it was difficult to approve this resolution without knowing the new sites and what had changed to make them eligible for this new list. Board Member Werbelow was sensitive to the fact that there was a TZO deadline, but she felt it was important to discuss this fact.

Director Eddington stated that if the Board members had concerns about a property being on the inventory, the HPB could adopt the inventory this evening and direct the Staff to re-review specific sites. Those sites would be protected from demolition if the list was adopted in its entirety, but the sites should be identified at the time of adoption. Director Eddington point out that if the HPB adopted the list this evening and found other sites that they wanted to consider, that could be discussed at the next HPB and the Staff could be directed to do further analysis. Chair Ford clarified that the HPB has the authority to add or remove structures at any time. There is no timeline for the Staff or property owner to bring forth new information or to request that the Staff conduct a more thorough examination of a property. Director Eddington agreed and noted that that language was added to the LMC. Chair Ford remarked that their authority also extends to adding potential mining structures following more intense analysis.

Board Member Werbelow asked if there needed to be language in the resolution that addresses additional review between now and the next meeting. Assistant Attorney McLean stated that the resolution would not change if the HPB wanted to adopt the inventory in its entirety and protect all the listed sites, based on Dina Blaes' review and supporting documentation. If they would like to have more analysis on specific structures, they would still be adopting the resolution in its entirety; however, they would be directing Staff to look into certain sites more intensively. Ms. McLean remarked that the Land Management Code was recently amended in order to enable the HPB to adopt the inventory based on the listed criteria. Part of those amendments added the appeal process that a property owner or the City could request at any time. Therefore, the City can review a site at any time to re-designate its status.

Board Member Martz commended the excellent job that was done on this entire project and he was ready to make a motion to adopt the resolution. There is an additional appeal process built into the system and if there is an appeal, either by an individual or by the City, he suggested that the fee could be waived and a more in-depth assessment of the particular property could be done. Board Member Martz felt that any appealable properties could be handled on an individual basis once the listed is adopted.

Board Member Holmgren agreed with Board Member Martz. This was a job well done and everyone involved should be commended. She was ready to vote on a motion.

Board Member Durst asked if the fee could be waived. Ms. McLean believed it would be left to the determination of the City Manager. She was unprepared to give a definite answer this evening and offered to look into it. Ms. McLean asked if the HPB was suggesting that the fee be waived indefinitely or within a specific time period. Board Member Martz commented on a number of situations where the City has waived fees.

Chair Ford felt the fee should be waived if the property owner proposes to add a property to the list or upgrade a property from significant to landmark. In his opinion, the fee should not be waived for removing a property, de-listing a property, or moving it from landmark to significant status.

Ms. Blaes pointed out that 15-11-7 in the LMC provides limitations to the power of the HPB and currently states that the HPB has no authority to waive or increase any requirement of any ordinance of the City. Chair Ford noted that Section 2 of the resolution states, "Historic Sites Inventory shall be kept on file and available to the public in the City Recorder's Office. The support documentation may be kept in the Planning Department so long as it is referenced by the inventory on file." Chair Ford requested that "may" be changed to "shall".

Board Member Durst stated that he had recently joined the Board again. He remembered early on when Ms. Blaes first conducted her survey and went through the analysis and the process on some of these properties. Board Member Durst stated that he received his packet at the 11th hour and had very little time to review the list in its final form. Board Member Durst stated that he could support this resolution only if the HPB took it upon themselves to review this inventory of properties collectively and come back with some comments. He understood the imperative of getting this done based on the TZO, but he was not entirely comfortable adopting this resolution.

Chair Ford was under the opinion that even if the HPB voted to adopt the resolution this evening, they were by no means done with the list and that the HPB, the Staff, Ms. Blaes and property owners would be examining some of the shadow properties that are on the cusp. He suggested organizing field trips in March after they have an opportunity to look through the lists and redline the properties in question. This would give the HPB the opportunity to determine whether or not those properties should be further examined more officially to see if they need to be upgraded, downgraded or removed.

Board Member Werbelow was inclined to adopt the list this evening based on the amount of work that went into the analysis, and her concern with the expiration of the TZO. She agreed with Chair Ford in terms of further analysis. Board Member Werbelow noted that the resolution states that the Preservation Board has determined that these buildings or sites meet the criteria. If the list is adopted this evening, more analysis would be required in they are faced with an appeal. Her main concern is their ability to have a more fluid analysis.

Assistant Attorney McLean explained that the appeal process requires the HPB to review all the criteria listed in the Code to determine whether or not a site should be on the list. The HPB cannot determine that a site should remain on the inventory based only on the fact that it is already on the list.

Board Member Werbelow understood that the HPB would be required to review the criteria. However, she worried about the inclination to err on the side of the original analysis and felt it would lessen the opportunity to review a site from an objective standpoint.

Ms. McLean stated that the process does not give deference to the list when reviewing an appeal against the criteria.

Board Member Durst clarified that the properties at 2780 Kearns Blvd. are owned by the City. He recalled previously negotiating engineering support for the accessory buildings off of Marsac or Sandridge, which are privately owned. Board Member Durst stated that if these buildings are designated as landmarks, the City has the responsibility to sustain the buildings to avoid hazards. He wanted to know what would be responsible for maintaining the integrity of the privately owned structures. Ms. Blaes replied that the owner would be responsible and that would be enforced by the City through the Building Department. Ms. Blaes pointed out that this would occur regardless of whether or not the building is listed on the historic sites inventory. The enforcement is the same for any structure in Park City. The only separate protection these historic buildings receive is the CAD process.

Chair Ford noted that the new guidelines that were adopted attempt to add a level of enforcement by prohibiting demolition by neglect. Ms. Blaes stated that the language is reinforced in the design guidelines, but the legal authority is addressed in the proposed LMC changes.

Board Member Martz recalled that the City had assisted in funding a project to reinforce and refurbish four our five of those structures on Sandridge.

Chair Ford noted that cemetery gates and mining structures were included in the definition of a structure. He wanted to know where the line was drawn in terms of walls or other structures. Ms. Blaes stated that structure is a defined term in the LMC and they followed that definition. She noted that building is included under the umbrella of a structure; but building is more clearly defined in the LMC and includes main buildings, attached, detached and public and accessory as separate definitions of building. Chair Ford questioned the legality of adding cemetery gates but not landscape elements.

Board Member Kimball stated that the gates on the cemetery were relatively new. Ms. Blaes replied that the gates and the fencing at the Glenwood Cemetery are new but they are considered reconstruction. They are part of the National Register nomination and they are listed on the National Register. Therefore, they qualify as being a locally designated landmark.

Chair Ford noted that the criteria for designated sites on the Park City Historic Sites Inventory does not mention landscapes. It only mentions buildings, accessory building and/or structures. He wanted to know why the cemetery would be on the list. Ms. Blaes replied that the cemetery is made up of structures and buildings and it is considered a site under the defined term in the LMC. Chair Ford was concerned about opening up the issue to appeals on some of these sites that are not defined in the LMC as a structure. Ms. Blaes read the definition of a Site in the LMC that was adopted by the City Council, "An area, lot or piece of land where a building, main, attached, detached, public, accessory buildings and/or structures were, are, or will be located." Chair Ford asked if the definition Ms. Blaes had read was included in the criteria for designated sites. Ms. Blaes replied that it was.

Board Member Werbelow asked if any of the 46 new sites came on as landmark sites. Ms. Blaes answered no.

Chair Ford reminded the Board about the two amendments that were discussed this evening and should be included in the motion. The first was in Section 2, changing

"may" to "shall" and the other was to add language indicating that the photo or image in the inventory would rule if there is a discrepancy between the address given and the picture. Director Eddington suggested that the motion include the annexed area of Park City that includes the new mining sites.

MOTION: Board Member Martz made a motion to accept the resolution to adopt the Park City Historic Sites Inventory pursuant to the Land Management Code Section 15-11-12 with the amendments 1) to change the wording in Section 2 related to support documentation from "may" to "shall", 2) that the annexed portion of the mining era sites be added to the Site Inventory, and 3) that in the case of discrepancies between addresses and pictures of the site, that the picture would be the site designation and not the address. Board Member Holmgren seconded the motion.

VOTE: The motion passed 6-1. Board Member Durst voted against the motion.

MOTION: Board Member Holmgren made a motion to direct the Staff to do a full survey and inventory of all Park City mining sites/structures as soon as the weather permits. Board Member Martz seconded the motion.

VOTE: The motion passed unanimously.

Ms. Blaes asked if there were specific sites the HPB wanted to identify this evening for discussion at the next meeting. It would be helpful to have specific addresses. This would allow the Staff time to compile additional information before the next meeting.

Board Member Durst asked if those sites could be conveyed to Ms. Blaes outside of this meeting. Board Member Martz was interested in discussing the property at the top of Daly, the change shop and the mine entrance to the Daly Mine. He was also interested in the entrance to the Ontario Mine at the top of Marsac. He also suggested the tram towers that go up to the Ontario Mine and come down to the Marsac Mill.


Based on the comment from Susan Coring, Chair Ford suggested that the Staff look into 1141 Park Avenue to see if the rear accessory structure is on a different property. Chair Ford asked Ms. Blaes to set a timeline for the Board members to submit their red flag sites to her for the next meeting. Ms. Blaes stated that these could come back for discussion as a work session item on February 18th. If necessary, specific sites could be scheduled on the regular agenda in March. Ms. Blaes requested that the Board Members submit their concerns to her by Wednesday, February 11th. They could either email her or communicate with Director Eddington.

The meeting a	adjourned at 7:50 p.m.	
Approved by		
	Todd Ford, Chair Historic Preservation Board	


EXHIBIT H – Supplemental Photographs and Information












Star Hotel on upper Main Street in the winter of 1948, the worst ever.



Park City overview.

Beautification Award

Through the efforts of many older buildings will probably act Main Street business people, the town's busy with many bright new facades part sparkles under fresh paint commercial district for the most adding life to the City center. hard working,

A visitor to the Record office hardly recognized the place town for over a year said she this week who hadn't been in remarking "It looks like everyone's finally gotten it together"

somewhat of a toothless grin appearance due to the vacant lots, Although, Main Street retains


as a catalyst in stimulating new building.


case, the Chamber will give their Main Street buildings during the last year. Those awards will be presented at the Most of the beautifyers will special awards to all merchants who substantially rennovated recieve their rewards in terms of increased business stimulated by an attractive shop; but just in Annual Winter Kick Off Banquet

of Those receiving a token November 13.

beautification efforts will be; Pete Toly, for the Red Banjo, Bill & John & Jennifer Sharp, for the Sharp Gallery, Pete Alvarez, for The Gypsy's Arm, Mat and Helen Otto Mileti, for Cafe Ritz, Mayor Leon Uriarte for his Balcony, Bill & Carolyn Bloom for their award will be also given to the Carol Rixey for the Star Hotel, Alavarez, for the Timberhaus, Balcony, and Alan Crooks Et. Al for the Kimball Art Center. An

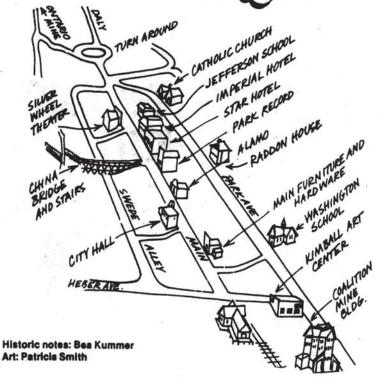
All of these people are to be congratulated for their efforts towards making Park City a better Pink Haus.





The Mayor's

historic walking tour





CATHOLIC CHURCH

CATHOLIC CHURCH
Though several perishes
are older than St. Mary's,
this is the oldest Catholic
Church in Utah, but in
1883. The Perrish was
established by Pope Leo
XIII on January 27, 1878,
offer Mass in Simmons
Hall, where the Claimjumper now stands.



JEFFERSON SCHOOL.
The first school to stand on this site was built in 1887 and served until it was torn down in 1992 to make way for a three story Jefferson school which served until schools consolidated in 1936. The Jefferson House stands on the original foundation which is a part of the Treasure Mountain Inn Condo.

IMPERIAL HOTEL

IMPERIAL MUTEL
The Bogans, owners of the Bogan Mine, built the Imperial as a boarding house for miners around 1904. It served as an emergency hospital during the flu application of 1918. In 1904 the roof burned and when it was rebuilt they left off the 6 domers. It was condemned in 1974 but has since been restored and again functions as a hote!

The facade of the Star covers the historical home of Joe Grover, Chinese intre-preneur and owner of 500 buildings in Park City. During the depres-sion a new facade was build by labor in trade for meets. It has always func-tioned as a host.



SILVER WHEEL THEATRE

The Egyptian Theatre was built in 1926 by John Rugar, and was the first talking movie house in Park City. It was built on the site of the old Dewey Theatre which collapsed



CHINA BRIDGE

CHINA BRIDGE Park City had two wooden bridges by that name when it was a bust-ling community of 10,000 people. The Chinese community of 300 was situated around poison creek in the fully the bridge went over. (Look pas the Mt. Air Variety to-ward Swede Alley.) The first bridge was a bright red one large enough for two teams of horses to crost. It was baddly burned in the time of 1898 and a second bridge took sit place in 1906. This bridge was storn down when it be came unsafe and was replaced by 44 strong steps to the school in 1954. These are the China Stars.



THE PARK RECORD

THE PARK RECORD

The Record started as the Park Mining Record in February, 1880. The name was changed to the Park Record November 8, 1884. James Shupbach was the first editor. Several followed and on December 6, 1884, the masthead read Buser-Raddon, adultors and publishers, and this was the real beginning of Sam Raddon's sixty years of Continuous service. In 1956 it was sold to H. C. McConoughy



THE ALAMO

the site of the old Dewey
Theatre which collapsed
Com the Night of the
EQG Ison RAVORDINGE 2,
after the theater
after the theater
the closed for the night.

This Spanish victorian build
This Spanish victorian build
The Spanish



CITY HALL



MAIN FURNITURE AND HARDWARE

wes once the I.O.O.F. where dences were held y Seturday night. Is

WASHINGTON SCHOOL

500 students. The Ontaris Cerboick Washington, Lincols and Jefférson were early den schools and Hoferson were early den schools and those still in us were consolidated when the Marsac school was bueft in 1938. Many plans have been discussed for this old landmark but so far nothing habers done.



UNION PACIFIC DEPOT

The Utah Eastern Railway first reached Park City in 1881 and this station was built in 1885 and originally painted bright yellow. It was one of several depots including the Rio Grande Western and the Danver and Rio Grande depots



KIMBAL ART CENTER



COALITION BUILDING

COALITION BUILDING
Built in the early 1900's
the Coalition housed bins
and chutes for ore brought
down from the Silver King
Mine where it was dumped
into railroad cars for shipping. The trainway is
7,300 ft. long strung over
thirty nine steel- towers
which are still standing, although the cable was removed when the train no
longer came to the station.



MINET 3 APPROVIDED.

Stope - Area of ground where work is being done.
Raise - Vertical hole from one level to the other.
Portal - Surface opening to underground levels.
Level - The location of work geographically. The 1200 level meer
feet from the surface and so on.
Prilt - A horizontal tunnel run to locate the fissure and ore in
Winze - A tunnel that is run at an angle to the ore.
Single Jack - An axe like hammer used to drive steel into the in
blatting or for building supports.
Double Jack - Same as above, accept weighing twice as much (if
pounds or more) the weight was on both sides of the handle.
Jack Hammer - Hydraulic delli for etaping gear - pushed end geided i
stomach.

Jeak Hammer — Hydrautic drill for stepring geer - pushed and guissed at storach.

Buzzy Orilling Machine — Improved version of the "Widow Maker water to reduce dust.

Widow Maker — Dry drilling machine.

Muck — Residue from the workings taken from Dipy drylls (1996), etc.

Mucking Machine — Replaces hand mucking, named strakk, scoope muck and dumps into the mine care.

Idiot Stack — Shovel, soon spoon.

10th Stager — Westberroem.

W. R. Jefford Arrested By Federal Officers

The apparent exultant exclamation of relian they were paying regular monthly nearly every one you met the first part of this week was: "Well, they have got the reliance of their billot piece of business, reliance of the paying regular monthly reliance

realess and entoert in my minorations. THE STORY OF THE ARREST For the past month two capable and dependable federal men, John C. Oox, of Fortland, Oregod, and East A. Fatterson, of Sectile, Washington, have been working in Fark City, under the direction of George A. Gosles, the new prohibition company of the company of

return for their money lefford promised on their amunity from arrest for the boolingers.

RAIDS ON WHISERY JOINTS, After Jefford was in custody and safely cotts, with the assistance of Drepty Size of Cits, with the assistance of Drepty Size of City, come 1500 galons of bad booze together with two good-cited stills.

CLAIMS JEFFORD SOLD STILLS.
The first one to Isli fato the clutched of the officers was Frank Allende. At his place a full was selected opether with A fellow narced Al Jackson was the next to be Tomolescue. At his place the officers found a still, and confacetal till galone of whilekey racky for the maintain the conficers was the Central Hotel, and the Central

bas immunity in any manner been promised these men who signed affidavits.

Who first St.000.00 HONDS

Monday Jefford appeared before United States Commissioner Ji, V. Feft. when a bird of the state of