HISTORIC SITE FORM -- HISTORIC SITE INVENTORY

PARK CITY MUNICIPAL CORPORATION (06-09)

1 IDENTIFICATION									
Name of Property:									
Address: 575 Park Ave				AKA:					
City, County: Park City, Summit County, Utah				Tax Numbe	r: 575-PA-1				
Current Owner Name: FAIRY IS	SLES LI	MITED COMPA	NY	Parent Pard	cel(s): PC-83				
Current Owner Address: POB 479, DEVONSHIRE DV06 BERMUDA									
Legal Description (include acreage) SUBD: PARK CITY BLOCK 5 LOT: 19S 16 T 2S R 4E LOT 19 & S1/2 LO 20 BLK 5 PARK CITY SURVEY M41-468 HQC-510 532-377 577-04-07 888-70 1245-48 1289-33 1290-6751407-43-62 1489-1711; Acres 0.07									
2 STATUS/USE									
Property Category ☑ building(s), main □ building(s), attached □ building(s), detached □ building(s), public □ building(s), accessory □ structure(s)	☑ Sigr □ Not *Nation	ation* dmark Site nificant Site Historic nal Register of F ed (date:)	Reconstrue Date: Permit #: □ Full □	Partial	<u>Use</u> Original Use: Residential Current Use: Residential le □ eligible				
3 DOCUMENTATION									
Photos: Dates ☐ tax photo: ☐ prints: c. 1960, 1995, 2006 8 ☐ historic: c. Drawings and Plans ☐ measured floor plans ☐ site sketch map ☐ Historic American Bldg. Surv ☐ original plans: ☐ other:		Research Sou □ abstract of t □ tax card □ original built □ sewer perm □ Sanborn Ma □ obituary ind □ city director □ census reco □ biographica □ newspapers	ding permit aps ex ies/gazettee ords I encycloped	rs	onsulted, whether useful or not) ☐ city/county histories ☐ personal interviews ☐ Utah Hist. Research Center ☐ USHS Preservation Files ☐ USHS Architects File ☐ LDS Family History Library ☐ Park City Hist. Soc/Museum ☐ university library(ies): ☐ other:				
Bibliographical References (books, articles, interviews, etc.) Blaes, Dina & Beatrice Lufkin. "Final Report." Park City Historic Building Inventory. Salt Lake City: 2007. Carter, Thomas and Goss, Peter. Utah's Historic Architecture, 1847-1940: a Guide. Salt Lake City, Utah:									
4 ARCHITECTURAL DESCRI	PTION 8	& INTEGRITY							

Researcher/Organization: Preservation Solutions/Park City Municipal Corporation Date: June 2011

No. Stories: 1 1/2

Building Type and/or Style: Early 21st c. type / Neo Victorian style

Additions: ☐ none ☐ minor ☑ major (describe below) Alterations: ☐ none ☑ minor ☐ major (describe below)
Number of associated outbuildings and/or structures: ☐ accessory building(s), #; ☐ structure(s), #
General Condition of Exterior Materials:
☑ Good (Well maintained with no serious problems apparent.)
☐ Fair (Some problems are apparent. Describe the problems.):
☐ Poor (Major problems are apparent and constitute an imminent threat. Describe the problems.):
□ Uninhabitable/Ruin
Materials (The physical elements that were combined or deposited during a particular period of time in a particular pattern or configuration. Describe the materials.): Site: The house is set on a lot that follows the slope of the street to the side. A coursed cut-stone retaining wall parallels the street at the sidewalk.
Foundation: The visible foundation on the façade is concrete.
Walls: The exterior walls are clad in drop/novelty wooden siding.
Roof: The shed and cross-gabled roofs are shingled. The porch and bay roofs are clad in standing seam metal.
Windows/Doors: Visible windows are two-over-two double-hung sash in vertical openings. A three-sided shed-roofed bay extends from the gable-end façade.
Essential Historical Form: ☑ Retains ☐ Does Not Retain, due to:
Location: ☑ Original Location ☐ Moved (date) Original Location:
Design (The combination of physical elements that create the form, plan, space, structure, and style. Describe additions and/or alterations from the original design, including datesknown or estimatedwhen alterations were made): The initial single-story frame crosswing house has an open porch in the L with arched openings and wooden supports. The front bay appears on the 1900 Sanborn Insurance Company map but is gone by 1907. The 1949 tax card does not note that there is a bay but the sketch footprint depicts it. The bay was gone in 1957, 1968 and 1995 but appears again in 2006.

Window openings in the c.1960 photo are more horizontal but restored, by 1995, to vertical openings with double-hung sash. A c. 1960 full-width single story rear addition is noted on the 1968 tax card.

Between 2006 and 2011 a substantial rear addition with a front-gabled roof and shed dormer on the south slope of the gabled roof was built. The addition is significant and diminishes the site's original character. The extent of the addition means that the form is no longer a cross-wing house but is now an Early 21st c. type.

Setting (The physical environment--natural or manmade--of a historic site. Describe the setting and how it has changed over time.): A large evergreen tree dominates the landscaping on one side of the yard. The other half of the front yard is paved to provide parking. Like most of the historic neighborhoods in Park City, the overall setting is a compact streetscape with narrow side yards and other houses of similar or larger scale within close proximity.

Workmanship (The physical evidence of the crafts of a particular culture or people during a given period in history. Describe the distinctive elements.): The distinctive elements that define this as a typical Park City mining era house are the simple methods of construction, the use of non-beveled (drop-novelty) wood siding, the plan type (cross-wing) and simple roof form of the initial structure, the informal landscaping, the restrained ornamentation, and the plain finishes.

Feeling (Describe the property's historic character.): The physical elements of the site, in combination, convey a sense of life in a western mining town of the late nineteenth and early twentieth centuries.

Association (Describe the link between the important historic era or person and the property.): The "T" or "L" cottage (also known as a "cross-wing") is one of the earliest and one of the three most common house types built in Park City during the mining era; however, the extent of the alterations to the main building --primarily the scale of the addition and how it engulfs the rear portion of the main roof form—substantially diminishes its association with the past.

Because of extensive modifications to the main building and the land, the site does not retain its historic integrity as defined by the National Park Service for listing on the National Register of Historic Places and, therefore, does not meet the criteria set forth in LMC Chapter 15-11 for designation as a Landmark Site. However, the site retains its essential historical form and meets the criteria set forth in LMC Title 15 Chapter 11 for designation as a Significant Site.

5 SIGNIFICANCE	
Architect: ☑ Not Known ☐ Known: (source:)	onstruction: c. 1894
Builder: ☑ Not Known ☐ Known: (source:)	
The site must represent an important part of the history or architecture of the community. A significant under one of the three areas listed below:	site need only be
 1. Historic Era: □ Settlement & Mining Boom Era (1868-1893) ☑ Mature Mining Era (1894-1930) □ Mining Decline & Emergence of Recreation Industry (1931-1962) 	
Park City was the center of one of the top three metal mining districts in the state du	ırina Utah's minina

Park City was the center of one of the top three metal mining districts in the state during Utah's mining boom period of the late nineteenth and early twentieth centuries, and it is one of only two major metal mining communities that have survived to the present. Park City's houses are the largest and best-preserved group of residential buildings in a metal mining town in Utah. As such, they provide the most complete documentation of the residential character of mining towns of that period, including their settlement patterns, building materials, construction techniques, and socio-economic make-up. The residences also represent the state's largest collection of nineteenth and early twentieth century frame houses. They contribute to our understanding of a significant aspect of Park City's economic growth and architectural development as a mining community.²

- 2. Persons (Describe how the site is associated with the lives of persons who were of historic importance to the community or those who were significant in the history of the state, region, or nation):
- 3. Architecture (Describe how the site exemplifies noteworthy methods of construction, materials or craftsmanship used during the historic period or is the work of a master craftsman or notable architect):

6 PHOTOS

Digital color photographs are on file with the Planning Department, Park City Municipal Corp.

Photo No. 1: Southeast oblique. Camera facing northwest, c. 2011.

Photo No. 2: Northeast oblique. Camera facing southwest, c. 2011.

Photo No. 3: East elevation (primary facade). Camera facing west, 2011.

Photo No. 4: East elevation (primary façade). Camera facing west, 2006.

Photo No. 5: East elevation (primary façade). Camera facing west, 2006.

Photo No. 6: Southeast oblique. Camera facing northwest, 1995.

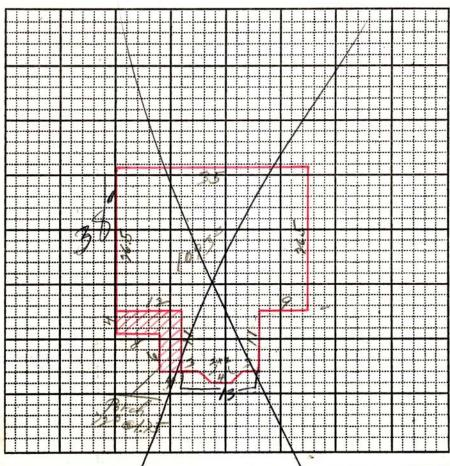
Photo No. 7: Southeast oblique. Camera facing northwest, c. 1960.

Summit County Recorder.

² From "Residences of Mining Boom Era, Park City - Thematic Nomination" written by Roger Roper, 1984.

SERIAL NO. RE-APPRAISAL CARD (1940 APPR. BASE)

Owner's Na	me		6		
Owner's Ad					
Location					
Kind of Bui	Iding Pes		treet No.	95 Park	ave
Schedule	Class 4	Туре 1-2-3	0.20		_ x
Stories	Dimensions	Cu. Ft.	Sq. Ft.	Actual	Totals
		_	109	Factor S	· 9.05
/	x x		101/	\$	\$ 200
	x x		-	\$	\$
	X X			•	1\$
No. of Room		ndition			
	Description of Buildin	g	Add	Deduct	
Foundation-	_StoneConc	None			
Ext. Walls_	Siding				
Insula	ated—FloorsWalls.	Clgs			
Roof—Type	Gob, Ma	t. Tationg			
Dormers—S	smallMed	Lg.			
Bays—Smal	Med	Lg.			
Porches—F	ront 72	@ 1.25	126		
1	Rear	@			
Cellar—Bas	m't—¼ ½ ½ ¾ ¾ fı	ıll-floor No		45	
Basement A	apts.—Rooms Fin.				
Attic Room	sFinUnf	4			
Plumbing-	ClassTub BasinSink_	Trays			
r tumbing	UrlsFtns DishwasherGarbage	Shr			
Heat—Stove	H. A. Steam				
1970	ConditionedInci				
	es la reces free	nerators			
	diant—Pipeless Id. Wd	(Hd. Wd.			
Finish— ≺	Fir. Floors-	Fir			
Cabinets	Mantels_	_		125	
	allsWainso	ot			
Tile— {	oors				
Lighting—L	/	Fix.			-
117	73 / 11/1 /	2500		100	
45					
Total A	dditions and Deduction	q	126	270	2835
SCHOOL IS	ns or Deductions	×		-126 .	- 144
Net Additio	/			•	27/1
. 55.	Owner	RODUCTION	68/32		
AgeYrs.	Neighbors	r. ①-2-3-4-5-6	7	% \$	268
		roduction Val.			000
	Est. Cost	Remod		% \$	
	8CDepr. 2% 8		scence	\$	
Cars	Walls	Out B	ldgs		
D	Sizex_Age				
		Depreciated	Value Gara	ge\$_	
	Cost			11	
RoofRemarks(4)	Y+ Ave Used-1941)	Total B	uilding Val	ue\$_	
Floor	1	Total B	uilding Val	ue\$_	

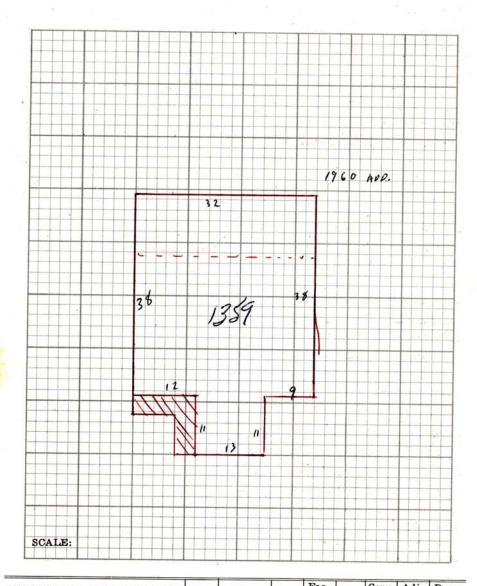


OUT BUILDINGS	Age	Size	Area	Fac- tor	Cost	Depr. Value
		x				
		x				
		x				
		x				
		x				
		x				
		x				
		x				
		x				
		x				
4.		x				
		x				
		x				
		x				
		x				
		x				
		x				



Card Number

and the same	Bldg. Res		-		
Class_	74.70	use St.	No5	75 Pa	+K Ave
		_ Type 1.23 4	. Cost \$_		use
Stories	Dimensions	Sq. Ft.	Factor	Totals	
	x x	1359	4,61	s 6265	100
	x x		"	06262	\$
1	x x				
Att. Gar.	—C.Px F	lr Walls_	Cl	1	
	Description of	of Buildings		Additions	
Foundatio	n—Stone	Cone X	a	raditions	Addition
Ext. Wall	S H S SHA	KF Dag (4.7	+	
Roof Type	Gab	Well E	201		
Dormers-	Small Med.	_ Mtl	W		
Bays-Sm:	all Med	Large			
Porches_1	Front	Large _	1 50		
Rear		764	@ / 3	114	
Porch		1.1	.@		
Planta-			@		
F-4 D			@		
Ext. Base.	Entry		6		
Cellar-Bsmt	4 1/3 1/2 1/3 3/4	Full Flo	or	2011	
Bsmt. Gar.		4.1-2.5			
Basement-A	pt Rms	Fin. Rms.			
Attic Rooms	Fin	Unfin			
1.00	/ Class _/ T	th / m			
Plumbing	Basin Sin	k / man	. /	F. F.	0 1
2 Julianing	Wtr. Sftr S	hr. St	m	550	MING
	Dishwasher	Garbago Dia			The of i
Heat—Stove_	H.A FA X	HW Stlen	TO	11. ()	10/01/2
Oil G	as 🚣 Coal Pi	peless Radi	ont	463	du'll'
Air Cond. —	Full	Zone			-
Finish—Fir	Hd. Wd.	Panal		-	
T1001 - F1F	Tra Tre				
Cabinets	/ Mantels	Other _			
Tile-Walls	Wainscot _				
Storm Sash-	Wood D g	Floors	3——		
Awnings 1	Wood D S	; Metal D	s		
mings —	Metal	Fiberglass			
otal Additions				1/27	
ear Built 🗘	894 Avg. 1.1910	Replacement	Coat	77 0-	
em 1960	Age 2.	Obsolescence	Cost	1592	
Own	er Tenant.	The same of the sa			
f. by Neigh	hbor - Record Est.	Adj. Bld. Val	ue	***	
	Replacement	Conv. Factor	-	110	
	Depresiation	Cost—1940 Base	e	5	
	1940 P G	Column 12 3 4	5 6	ALC C	
tal Value fron	n reverse sid	, Less Depreciat	ion	_	13
	reverse side				
		otal Building V			



RESIDENTIAL OUT BUILDINGS	Age	Size	Area	tor	Cost	Fac.	Cost	Value
		x				.47		
		х				.47		
		x				.47		
		x				.47		1 1
		х				.47		
(3)		x				.47		
Size x Age 1940 Base Cost :								
			To					
REMARKS AND TEAT OF						FOX	-//	
tear 19(0 \$ 13.15 -	1.4	X 6	4	car =	=?	100	7	•
Average Year of Constr	notion.	191	10	ear =	1	00.	2	•
TC-74 REV. 61 STATE OF UTAH — STATE TAX COMM			514					G.

Serial No. PC 83

Kind of Bldg. RES	St. No.	575 F	arle	Av	2	
Class H	Type 1 2 3 4.) (х	_%
Stories Dimensions	Cu. Ft.	Sq. Ft.	Factor		Totals	
1 x x		1093		\$	246	1
x x	1	1013				-
x x						
	FlrWalls _	Cl				
	of Buildings/	- T	dditions		7411-1 -7 -X	NETT C
	Conc.	None				
Ext. Walls Sid	ha					
Insulation—FloorsW	als Clgs					
Roof Type gat						
Dormers-Small Me						
Bays — Small Med.	1					
Porches - Front	72 6	160	115			
Rear		0				
Porch	\	9			/	
Metal Awnings					/	
Basement Entr.	1				/	
Planters	1				/	
Cellar-Bsmt. — 1/4 1/3 1/2 3/3 3	4 Full Floor _				/	
Bsmt. AptRooms I	State of the same				/	
	Unfin.				/	
/ /	TubTra	ys		/		
Basin	SinkToi	5.5				
	Shr. St		350	V		
Dishwasher	Garbage Dis	p\	200	1		
Built-in-Appliances		1		1		4
Heat—Stove H.A.						
Oil Gas _ Coal _	PipelessI	Radiant	-/-	1		
Air Cond.			/	1		
Finish— FirHd.	Wd					
Floor— Fir Hd. W	dOther	·——X		1		
CabinetsMantel	s			-		
Tile - WallsWain	seot Floo	rs		1		
Storm Sash— Wood D	S; Metal D.	_ s		1		
				1		
			1,-	1		
Total Additions		\	165			_
Year Built Avg	Current	Value		\$ "	292	6
Age	Commiss	sion Adj.	1 %	1_		
Inf. by Owner Tenant -	Fet	dg. Value	30%	-		-
	\$	0-	C			
Remodel Year Est. Cos Garage — Class De		Value Minus D		1	0	0
CarsFloor				1		
Size x Age	Cost _		x %	-		_
Other				1.		
	4 T	otal Building V	alue	\$		



Researcher:

Philip F. Notarianni

Date:

August, 1978

Site No. ____SU-10-145

Utah State Historical Society Historic Preservation Research Office

Structure/Site Information Form

	The second secon				The state of the s		WHEN A CHAPMON	COLUMN AND AND AND AND AND AND AND AND AND AN	eni-underenden	To the second second second	during the construction	DESCRIPTION OF THE PROPERTY AND PARTY.
IDENTIFICATION		575 D1- A					,		DI - ID	o Dir		10.00
Õ	Street Address:	575 Park Ave.	,		,					BI5	Lot	19-20
CAT	Name of Structure:								Τ	R.	S.	
1111	Present Owner:	Claire Munro	`					l	MTU	:		
IDEN	Owner Address:	P.O. Box, Parl	City	. Utah	84060			-	Tax #	: P	C-83	
0	Original Owner:			Construc	ction Da	ate:	@1899	De	moli	tion [ate:	
	Original Use:	residential								,		
N/N	Present Use:							(Occu	pants	3:	
AGE/CONDITION/USE	✓ Single-Family□ Multi-Family□ Public□ Commercial	□ Park □ Industrial □ Agricultural		□ Vaca □ Relig □ Othe	ious				,			,
	Building Condition: Excellent Good Deteriorated	□ Site □ Ruins		Integrity Unaltered Minor Alt Major Alt	d erations							
STAT	Preliminary Evaluation Significant Contributory Not Contributory Intrusion	on:			□ Na □ Na	_			ict i-Resou	irce		
4	Photography: Date of Slides: 11/77 Views: Front Side Re	ear 🗆 Other 🗆			te of Photog ws: Front C		Rear 🗆	Other				
AT:0	Research Sources:											
DOCUMENTAT:ON	□ Abstract of Title □ City Directories □ Biographical Encyclop □ Obituary Index □ County & City Historie □ Building Permit □ Personal Interviews □ Sewer Permit □ Newspapers □ Van State Historical S			S			rary rary		, , , , , , , , , , , , , , , , , , ,			

Bibliographical References (books, articles, records, interviews, old photographs and maps, etc.):

Summit County Recorder and Assessor Records, Summit County Courthouse, Coalville, Utah.

Sanborn Maps, Park City, Utah, 1889,1900,1907.

Deseret News, December 9,1919,p.7; January 5,1950,p.B-5.

Architect/Builder: unknown

Building Materials: wood

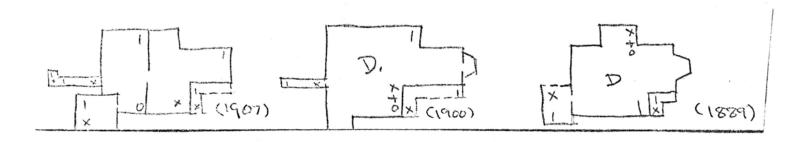
Building Type/Style: residential

Description of physical appearance & significant architectural features:

(Include additions, alterations, ancillary structures, and landscaping if applicable)

One-story frame home with a gable roof; asbestos shake siding. Tax records indicate that a bay window existed, but his been removed.

Sanborn Maps showed the bay window in 1889 and 1900, but not in 1907. The s speculation is that the building could have been remodeled after 1907 to include the bay window, then altered again; thus, its removal. Or possibly, the present structure was built between 1900 and 1907.





Statement of Historical Significance:

- Aboriginal Americans
- □ Agriculture
- □ Architecture
- □ The Arts
- Commerce

- □ Communication
- □ Conservation
- □ Education
- ☐ Exploration/Settlement
- □ Industry

- □ Military
- □ Mining
- □ Minority Groups
- □ Political
- □ Recreation

- □ Religion
- □ Science
- □ Socio-Humanitarian
- □ Transportation

The building represents a period-type dwelling and also illustrates the type of remodeling done on early Park City homes.

This property passed into the hands of Edward P. Ferry, prominent mining entrepreneur, in 1885, then to David C. McLaughlin (Henrietta M. McLaughlin , 1897). After a series of tax sales property went to Henry Shields (See SU-10-109), pioneer attorney and mining man of Park City. Other transactions followed to R.C. Verran, 1920; James Cunningham, 1929; and W. H. Howland, 1936.

One owner, James Cunningham, was born in 1887 at Lurganeagh, County Down, Ireland. He arrived in Park City in about 1906 and worked as a carpenter for the Silver King Coalintion Mining Co. He died in 1950.





