PARK CITY MUNICIPAL CORPORATION HISTORIC PRESERVATION BOARD

COUNCIL CHAMBERS, CITY HALL AUGUST 21, 2013



AGENDA

MEETING CALLED TO ORDER AT 5:00 PM pg **WORK SESSION –** Discussion, no action taken. Overview of the intensive level survey of the historic buildings within Main Street 5 and Mining Boom Era Residences Thematic National Register District **ROLL CALL PUBLIC COMMUNICATIONS** – *Items not on regular meeting schedule.* STAFF/BOARD COMMUNICATION & DISCLOSURES Overview of Historic Preservation Approvals list 9 **ACTION ITEMS –** Discussion, public hearing, and action as outlined below. 1049 Park Avenue - Grant PL-13-02016 27 Public hearing and possible action

ADJOURN

Times shown are approximate. Items listed on the Regular Meeting may have been continued from a previous meeting and may not have been published on the Legal Notice for this meeting. For further information, please call the Planning Department at (435) 615-5060.

A majority of Historic Preservation Board members may meet socially after the meeting. If so, the location will be announced by the Chair person. City business will not be conducted.

Pursuant to the Americans with Disabilities Act, individuals needing special accommodations during the meeting should notify the Park City Planning Department at (435) 615-5060 24 hours prior to the meeting.

WORK SESSION



Historic Preservation Board Staff Report

Subject: Intensive Level Surveys

Author: Anya Grahn, Historic Preservation Planner

Department: Planning Department

Date: August 21, 2013 Type of Item: Work Session

Topic/Description:

In April 2013, the City Council awarded a contract to Cooper Robertson Simonsen Associates (CRSA) to conduct an Intensive Level Survey (ILS) of the historic buildings within our Main Street and Mining Boom Era Residences Thematic National Register Districts, an evaluation of new potential listings, and nominate two (2) buildings to the National Register of Historic Places.

Background:

Reconnaissance level surveys, also known as "windshield surveys," identify the general distribution, location, and nature of cultural resources within a given area. These surveys identify resources that meet a broad context. A reconnaissance survey identifies the following:

- Boundaries of the surveyed area
- Methods of survey, including the extent of survey coverage
- Categorized types of historic properties that were identified
- Places examined that did not feature historic properties

In 2008-2009, Preservation Solutions conducted a reconnaissance level survey that led to the creation of our Historic Sites Inventory (HSI). The survey identifies the address and legal description of historic properties as well as its use. The Architectural Description and Integrity section documented the condition, materials, and form of the structure and site by describing its design, setting, workmanship, feeling, and association. The next section explains its significance. This is followed by historic photos, tax card records, and contemporary photos. The HSI form also identifies the historic structure or site as Landmark or Significant, indicating whether or not it is eligible and/or listed on the National Register of Historic Places.

Unlike a reconnaissance level survey, an intensive level survey (ILS) is much more detailed in its description of the site and its history. Park City's HSI forms contain a substantial amount of information (more so than the typical windshield survey), and the intensive level survey will continue to build upon the previously completed research. In addition to historic photographs, construction date, and National Register eligibility, the ILS will include also include historic uses of the property, history of ownership, and an in-depth statement of significance based on the history of the resource, its context, and National Register eligibility.

ILSs typically include the following information:

- Boundaries of the area surveyed
- Method of survey, including an estimate of the extent of survey coverage
- Categorized types of properties identified
- Record of the precise location of all properties identified (typically determined by USGS coordinates)
- Description of the structure and/or site based on appearance, significant, integrity, and boundaries of each property sufficient to permit an evaluation of its National Register eligibility

The City Council has expressed a substantial and significant interest in protecting its historic resources. Park City's historic resources provide a heightened sense of relevance to our community's past. Methods to sustain, enhance, and protect historic buildings, structures, sites, and aesthetic qualities of the Park City Historic District are valued by the City Council. In an effort to meet this goal, Council wishes to accurately identifying the physical attributes and features that make Park City as a place to visit and live is essential to maintaining a healthy and strong local economy as a resort town.

Park City Municipal Corporation has contracted CRSA to complete an Intensive Level Survey (ILS) of the historic buildings within our Main Street and Mining Boom Era Residences Thematic National Register Districts. The survey will include approximately four-hundred (400) historic sites and structures.

To complete the ILSs, the firm will conduct historical research on surveyed properties in order provide necessary information to determining which properties are eligible for historic designations both locally and nationally. The findings of the ILS will be utilized to establish priorities for preservation projects; identify historic properties that may be eligible for the National Register of Historic Places and/or local designation; create a body of background information for project and land-use planning; increase public awareness and appreciation for properties that reflect local, state, and national history; and gather information for educational and promotional purposes.

Information collected from the ILSs will be used to nominate two (2) buildings to the National Register of Historic Places. The project is expected to be completed in eighteen (18) months.

The purpose of this work session is to inform the Historic Preservation Board of these activities as well as educate the Board on intensive level surveys.

Department Review:

This report has been reviewed by the Planning and Legal Departments.

STAFF COMMUNICATION

Park City Historic District Design Review applications since June 2006

ADDRESS	PLANNING APPLICATION #	DESCRIPTION	HDDR STATUS	BUILDING PERMIT#	BUILDING STATUS	DESIGNATIO N	IMPACT
81 DALY AVE		Major panelization; panels located on property; No HDDR formally submitted. Demo'd due to safety issues.	Approved	BD-04-10066	Final - CO	Significant	Major
1135 PARK AVE	PL-06-00100	Addition/Remodel of existing historic structure	Approved	BD-06-11916	Final - CO	Significant	Major
71 DALY AVE	PL-06-00102	Demolition of non-historic additions and movement of house 25'	Expired	BD-07-12889	Expired	Significant	Major
562 MAIN ST	PL-06-00132	Rear addition to a Historic Commercial Building	Expired	BD-07-12870	Expired	Landmark	Major
119 WOODSIDE AVE	PL-06-00171	New single family dwelling	Expired	BD-09-14976	Expired	New Construction	Major
123 WOODSIDE AVE	PL-06-00172	New single family dwelling	Expired	BD-09-14977	Expired	New Construction	Major
260 MAIN ST	PL-06-00180	Construction of new commercial building	Approved	BD-06-12149	Final - CO	New Construction	Major
118 DALY AVE	PL-06-00213	Addition to existing historic structure	Approved	BD-07-12506	Issued	Significant	Major
41 SAMPSON AVE	PL-06-00222	Addition/Remodel of an existing historic structure	Approved	BD-07-12751	Issued	Landmark	Major
275 ONTARIO AVE	PL-07-00011	New single family dwelling	Approved	BD-07-12851	Final - CO	New Construction	Major
1110 EMPIRE AVE	PL-07-00015	Demo of non-historic home and construction of a duplex	Approved	BD-08-13456	Final - CO	New Construction	Major
573 MAIN ST	PL-07-00019	Renovation and addition to existing Historic Commercial Building	Expired			Landmark	Major
1013 WOODSIDE AVE	PL-07-00028	Restoration and Addition to an existing historic structure	Approved	BD-07-12944	Final - CO	Significant	Major
553 PARK AVE	PL-07-00033	Remodel and addition of an existing historic structure	Approved	BD-10-15905	Final - CO	Landmark	Major
951 WOODSIDE AVE	PL-07-00040	Addition to an existing historic structure	Approved	BD-10-15174	Issued	Landmark	Major
205 MAIN ST	PL-07-00049	Construction of a 7 unit condominium project	Withdrawn			New Construction	Major
333 MAIN ST	PL-07-00051	Renovation of Main Street Mall. See PL-10-01130	Withdrawn			Non-Historic	Major
430 ONTARIO AVE	PL-07-00056	New single family dwelling	Approved	BD-10-15541	Final - CO	New Construction	Minor
432 ONTARIO AVE	PL-07-00057	New single family dwelling	Approved	BD-07-12849	Final - CO	New Construction	Major
239/241 WOODSIDE AVE	PL-07-00061	New single family dwelling	Approved	BD-07-12750	Final - CO	New Construction	Major
1030 NORFOLK AVE	PL-07-00092	New single family dwelling	Approved	BD-07-13238	Final - CO	New Construction	Major
429 WOODSIDE AVE	PL-07-00117	Reconstruction of an existing historic structure	Approved	BD-11-16869	Final - CO	Significant	Major
576 WOODSIDE AVE	PL-07-00133	Remodel of existing non-historic structure	Approved			Non-Historic	Major
572 WOODSIDE AVE	PL-07-00134	Remodel of existing non-historic structure	Approved			Non-Historic	Major
60 SAMPSON AVE	PL-07-00135	Addition/Remodel of an existing historic structure	Approved	BD-08-13659	Final - CO	Significant	Major
421 ONTARIO AVE	PL-07-00143	Addition of mudroom at front door of non-historic structure	Approved	BD-07-13012	Issued	Non-Historic	Major

ADDRESS	PLANNING APPLICATION #	DESCRIPTION	HDDR STATUS	BUILDING PERMIT#	BUILDING STATUS	DESIGNATIO N	IMPACT
166 DALY AVE	PL-07-00192	Restoration of existing historic structure	Approved	BD-07-13137	Final - CO	Landmark	Minor
313 DALY AVE	PL-07-00234	Reconstruction of historic home w/ addition	Approved	BD-09-15118	Issued		Major
601 SUNNYSIDE DR	PL-08-00293	Reconstruction of historic shed/cabin. Applicant chose to panelize and retain some historic materials on front façade	Approved	BD-10-15824	Issued	Landmark	Major
130 SANDRIDGE AVE	PL-08-00297	Addition/Remodel of an existing historic structure - panelization	Approved	BD-09-14554	Final - CO	Significant	Major
166 RIDGE AVE	PL-08-00315	New single family dwelling	Approved	BD-09-14909	Pending	New Construction	Major
158 RIDGE AVE	PL-08-00316	New single family dwelling	Approved	BD-09-14905	Pending	New Construction	Major
162 RIDGE AVE	PL-08-00317	New single family dwelling	Approved	BD-09-14907	Pending	New Construction	Major
657 PARK AVE	PL-08-00329	Reconstruction and relocation of historic building	Approved	BD-10-15451	Final - CO	Significant	Major
308 ONTARIO AVE	PL-08-00346	Addition to an existing historic structure	Approved	BD-09-14746	Final - CO	Significant	Major
1102 NORFOLK AVE	PL-08-00353	Rear addition to an existing historic structure	Approved			Landmark	Major
426 WOODSIDE AVE	PL-08-00362	New single family dwelling	Approved	BD-09-14437	Final - CO	New Construction	Major
129 MAIN ST	PL-08-00387	New Single Family Dwelling	Expired			New Construction	Major
108 PARK AVE	PL-08-00389	New single family dwelling	Approved	BD-10-15242	Final - CO	New Construction	Major
1110 WOODSIDE AVE	PL-08-00418	New Single Family Dwelling	Approved	BD-12-17849	Pending	New Construction	Major
1110 WOODSIDE AVE	PL-08-00418	Addition to existing historic structure	Approved	BD-10-15865	Final - CO	Landmark	Major
515 MAIN ST	PL-08-00434	Renovation of a Historic Commercial Building	Approved	BD-09-14937	Final - CO	Significant	Minor
154 MARSAC AVE	PL-08-00435	Two new single family dwellings	Approved	BD-11-16456	Issued	New Construction	Major
265 WOODSIDE AVE	PL-08-00441	New single family dwelling	Approved			New Construction	Major
100 MARSAC AVE	PL-08-00504 to PL- 08-00495	- 10 units for Affordable Housing projects	Withdrawn		Withdrawn	New Construction	Major
68 PROSPECT ST	PL-08-00507	Reconstruction of historic structure with basement and main level addition	Approved	BD-11-16017	Final - CO	Landmark	Major
412 DEER VALLEY LOOP	PL-08-00520	New Single Family Dwelling	Approved	BD-09-14757	Final - CO	New Construction	Major
1195 EMPIRE AVE	PL-08-00538	New Single Family Dwelling	Approved	BD-10-15191	Issued	New Construction	Major
16 SAMPSON AVE	PL-08-00571	Addition to an existing historic structure	Approved	BD-12-17433	Issued	Significant	Major
654 WOODSIDE AVE	PL-08-00574	New single family dwelling	Approved	BD-09-14541	Final - CO	New Construction	Major
201 NORFOLK AVE	PL-08-00582	Addition to an existing structure	Approved	BD-12-17152	Pending	Non-Historic	Major

ADDRESS	PLANNING APPLICATION #	DESCRIPTION	HDDR STATUS	BUILDING PERMIT#	BUILDING STATUS	DESIGNATIO N	IMPACT
333 MAIN ST	PL-09-00637	Revision of approval of PL-07-00051	Withdrawn			N/A	Major
1177 EMPIRE AVE	PL-09-00643	New Single Family Dwelling	Approved	BD-09-14801	Final - CO	New	Major
584 PARK AVE	PL-09-00646	New single family dwelling	Approved			Construction New	Major
505 WOODSIDE AVE	PL-09-00655	Renovation and addition to an existing historic structure	Expired			Construction Significant	Major
575 PARK AVE	PL-09-00685	Rear addition to an existing historic structure	Approved	BD-10-15189	Final - CO	Landmark	Major
235 MCHENRY AVE	PL-09-00693	New garage addition to non-historic structure	Approved	BD-10-15548	Issued	Non-Historic	Major
919 WOODSIDE AVE	PL-09-00734	Reconstruction of structure noted for demolition by Building Official; review by City Council; Preservation Plan completed. See PL-11-01202.	Expired	N/A		Significant	
528/526 PARK AVE	PL-09-00745	Modification of front patio of a historic building	Approved	N/A	N/A	Landmark	Minor
136 HEBER AVE	PL-09-00757	Awning addition to a non historic building	Approved	N/A	N/A	Non-Historic	Minor
3000 N HWY 224	PL-09-00793	ADA access at McPolin Farm Driveway	Approved	N/A	N/A	Landmark	Minor
901 WOODSIDE AVE	PL-09-00795	Reconstruct rear deck and construct new carport under deck	Expired			Landmark	Minor
311 WOODSIDE AVE	PL-09-00822	Repair to stairs of an existing historic structure	Approved	BD-09-15081	Final - CO	Significant	Minor
929 PARK AVE	PL-09-00842	Preservation Plan for moth balling	Approved	BD-10-15770	Final - CO	Significant	Major
245 WOODSIDE AVE	PL-09-00849	Repair of stairs	Approved	BD-10-15565	Issued	Non-Historic	Minor
147 RIDGE AVE	PL-09-00853	Reconstruction of the wall on the upper part of Ridge Avenue.	Approved			Landmark	Major
176 MAIN ST	PL-10-00893	Discussion of development potential	Pending full HDDR			Landmark	
1420 PARK AVE	PL-10-00904	Remove non-historic garage and build new garage and addition to rear and north elevations of existing historic structure	Approved			Significant	Major
317 ONTARIO AVE	PL-10-00905	Addition to an existing historic structure	Expired			Significant	Major
692 MAIN ST	PL-10-00916	Addition to a non-historic commercial building. Replaced by PL-11-	Withdrawn			Non-Historic	Major
577 MAIN ST	PL-10-00921	01306 Addition of second story balcony to a non-historic structure	Approved	BD-10-15489	Issued	Non-Historic	Major
508 MAIN ST	PL-10-00934	Proposed rear addition to existig Historic Commercial building	Withdrawn			Landmark	Major
505 PARK AVE	PL-10-00935	Addition to non-historic structure	Approved	BD-11-16952	Pending	Non-Historic	Major
335 WOODSIDE AVE	PL-10-00936	Renovation of an existing historic structure - proposed rear addition	Approved	BD-12-17169	Issued	Landmark	Major
320 MARSAC AVE	PL-10-00939	and new foundation / Historic structure fell during foundation - possible Railing repair and siding maintenance	Approved	BD-10-15729	Final - CO	Non-Historic	Minor
112 MAIN ST	PL-10-00944	Review of awning	Pending Review			Significant	Minor
352 MAIN ST	PL-10-00948	Retail Shell infill space	Approved	BD-12-17490	Final - CO		Major
950 NORFOLK AVE	PL-10-00949	Maintenance of trim on non-historic structure	Approved			Non-Historic	Minor

ADDRESS	PLANNING APPLICATION #	DESCRIPTION	HDDR STATUS	BUILDING PERMIT#	BUILDING STATUS	DESIGNATIO N	IMPACT
115 MAIN ST	PL-10-00963	Replacement of Siding & Windows on a historic structure	Approved	BD-11-16390	Final - CO	Significant	Minor
1003 EMPIRE AVE	PL-10-00966	Replacement of 2nd story decks at 1003 & 1007 Empire Avenue.	Approved	BD-10-15506	Issued	Non-Historic	Minor
455 PARK AVE	PL-10-00971	Repair to fence	Approved	N/A	N/A	Landmark	Minor
812 NORFOLK AVE	PL-10-00992	Fence repair at a non-historic site	Approved	N/A	N/A	Non-Historic	Minor
543 PARK AVE	PL-10-00993	Addition of pool on a historic site	Approved	BD-11-16066	Final - CO	Landmark	Major
269 DALY AVE	PL-10-01003	Clean, repair, or replace fences, concrete flatwork and landscaping	Pending Review			Landmark	Major
1144 WOODSIDE AVE	PL-10-01004	New single family dwelling	Approved	BD-11-16552	Final - CO	New Construction	Major
1149 PARK AVE	PL-10-01005	Create a parking pad and fence	Approved	N/A	N/A	Significant	Minor
1328 PARK AVE	PL-10-01006	Fence along front yard	Approved	N/A	N/A	Landmark	Minor
209/207 DALY AVE	PL-10-01007	Replacement of window in non-historic structure	Approved	BD-10-15510	Issued	Non-Historic	Minor
321 MCHENRY	PL-10-01008	New garage addition to non-historic structure	Approved	BD-10-15864	Issued	Non-Historic	Major
1310 LOWELL AVE	PL-10-01011	Silver King Coalition Mine Site - Boarding House PCA-S-98-PCMR	Approved	BD-10-15777	Issued	Significant	Major
40 SAMPSON AVE	PL-10-01015	Proposed parking pad	Expired	N/A		Significant	Minor
416 PARK AVE	PL-10-01016	Soffit repair and venting work on historic structure	Approved			Landmark	Minor
259 NORFOLK AVE	PL-10-01027	New Single Family Dwelling	Pending Review			New Construction	Major
351 MCHENRY AVE	PL-10-01036	Deck expansion off rear and deck addition over garage of existing	Approved			Non-Historic	Minor
327 ONTARIO AVE	PL-10-01037	Addition of solar panels to roof a structure	Approved			Non-Historic	Minor
209/207 DALY AVE	PL-10-01044	Shed Maintenance	Approved			Non-Historic	Major
817 NORFOLK AVE	PL-10-01045	Fence at 817 Norfolk along the north side property line	Approved	N/A	N/A	Landmark	Minor
637 WOODSIDE AVE	PL-10-01046	New single family dwelling	Approved	BD-11-16195	Issued	New	Major
515 WOODSIDE AVE	PL-10-01047	Proposed new fence	Approved	N/A	N/A	Construction Non-Historic	Minor
44 PROSPECT ST	PL-10-01048	Replacement of shingles and siding on a non-historic structure	Approved	BD-10-15782	Final - CO	Non-Historic	Minor
525 ROSSIE HILL DR	PL-10-01051	Addition of solar collectors on roof	Approved	PB-10-00348	Issued	Non-Historic	Minor
402 WOODSIDE AVE	PL-10-01052	Replacement of two exterior doors and material change of front door	Approved	BD-10-15665	Issued	Non-Historic	Minor
1159 EMPIRE AVE	PL-10-01055	Proposed addition of a railing on an existing deck.	Approved			Non-Historic	Minor
1059 PARK AVE	PL-10-01059	Addition to existing historic structure. Structure moved whole - penalty to owners for removing siding.	Approved	BD-10-15608	Final - CO	Significant	Major
508 MAIN ST	PL-10-01065	3 modifications proposed to the exterior of the building to convert to a restaurant	Approved	BD-10-15957	Issued	Landmark	Major
115 SAMPSON AVE	PL-10-01069	Preservation Plan	Approved	N/A	N/A	Significant	

ADDRESS	PLANNING APPLICATION #	DESCRIPTION	HDDR STATUS	BUILDING PERMIT#	BUILDING STATUS	DESIGNATIO N	IMPACT
	AFFLICATION #			FERWIT #		l'	
210 ONTARIO AVE	PL-10-01073	propose to build a 500 sq ft deck on rear of property with covered roof.	Expired			Non-Historic	Minor
811 NORFOLK AVE	PL-10-01080	Possible movement of Landmark Structure. Within appeal period of Denial by Staff.	Approved	BD-12-17681	Issued	Landmark	Major
817 NORFOLK AVE	PL-10-01081	SFD	Approved	BD-13-18029	Final - CO	New Construction	Major
220 DALY AVE	PL-10-01087	Rebuild existing exterior staircase and landing to entrances of 220 & 222 Daly Ave	Approved			Non-Historic	Minor
927 NORFOLK AVE	PL-10-01088	partial conversion of an existing 2-car garage into a mudroom,	Approved	BD-11-16373	Issued	Non-Historic	Major
142-444 MAIN ST	PL-10-01091	Proposed a small storage unit behind the building. The unit will be separate from the building.	Approved			Significant	Minor
109 WOODSIDE AVE	PL-10-01092	Applicant is proposing improvements on a free standing garage -	Approved	BD-12-17009	Final - CO	Landmark	Minor
633 WOODSIDE AVE	PL-10-01097	Restoration of existing garage	Approved	BD-11-16490	Final - CO	Significant	Major
550 MAIN ST	PL-10-01101	Stucco repair of existing Historic Building	Withdrawn			Landmark	Minor
601 SUNNYSIDE DR	PL-10-01119	Addition of skylights to historic structure	Denied			Landmark	Minor
333 MAIN ST	PL-10-01130	Renovation of Main Street Mall	Approved			Non-Historic	Major
340 WOODSIDE AVE	PL-11-01187	Deck extension on a non-historic structure	Approved	BD-11-16389	Final - CO	Non-Historic	Minor
562 MAIN ST	PL-11-01193	Proposed 876 square foot addition on the rear of existing structure of Landmark Structure	Withdrawn			Landmark	Major
905 WOODSIDE AVE	PL-11-01194	Addition of a single car garage to a Significant Site	Approved			Significant	Major
573 MAIN ST	PL-11-01199	Improvements to exterior windows and repair of masonry. Replaces the earlier approval of PL-07-00019	Approved	BD-11-16240	Issued	Landmark	Minor
338 MARSAC AVE	PL-11-01200	Replacement of all exterior windows/doors and addition of pre-existing deck	Approved	BD-11-16064	Final - CO	Significant	Minor
919 WOODSIDE AVE	PL-11-01202	Reconstruction of original historic house w/ two story addition at the rear and full basement with one single car garage	Approved			Significant	Major
424 WOODSIDE AVE	PL-11-01215	Addition to an existing Significant structure	Approved			Significant	Major
929 PARK AVE	PL-11-01219	Renovation and addition to an existing Significant structure	Approved	BD-12-17274	Issued	Significant	Major
920 NORFOLK AVE	PL-11-01223	New Single Family Dwelling on a vacant lot	Pending full HDDR			New Construction	Major
263 PARK AVE	PL-11-01243	Proposed underground single car garage	Approved	BD-11-16795	Issued	Significant	Major
855 ONTARIO AVE	PL-11-01246	Shoring of existing Landmark structure to address drainage issues.	Approved	BD-12-17116	Issued	Landmark	Minor
361 1/2 MAIN ST	PL-11-01247	Rebuild the front entry deck and interior remodeling	Approved	BD-11-16331	Issued	Non-Historic	Major
1103 LOWELL AVE	PL-11-01248	Subdivide and create a SFD at the rear portion of the lot.	Pending Review			Non-Historic	Major
402 MAIN ST	PL-11-01250	Rearrangement of furniture on store front/porch area	Approved	N/A	N/A	Landmark	Minor
402 MAIN ST	PL-11-01251	Review of graffiti on side of building.	Approved	BD-11-16429	Issued	Landmark	Minor
541 MAIN ST	PL-11-01255	Siding repair	Approved	BD-11-16336	Issued	Landmark	Minor

ADDRESS	PLANNING APPLICATION #	DESCRIPTION	HDDR STATUS	BUILDING PERMIT#	BUILDING STATUS	DESIGNATIO N	IMPACT
434 MAIN ST	PL-11-01258	Proposed storage area under existing rear deck off of Swede Alley	Pending Review			Landmark	Minor
64 CHAMBERS AVE	PL-11-01262	Removal of stairs and landscaping, work on rock retaining wall	Approved	BD-11-16777	Issued	Landmark	Minor
57 KING RD	PL-11-01263	New SFD on a vacant lot.	Approved	BD-12-17093	Issued	Non-Historic	Major
440 MAIN ST	PL-11-01267	Repair of rotted wood on front façade.	Approved			Landmark	Minor
520-522 PARK AVE	PL-11-01268	Combination of two vacant lots to build one SFD.	Withdrawn			Non-Historic	Major
946 NORFOLK AVE	PL-11-01275	Remodeling porch roof form on a Landmark Site.	Withdrawn			Landmark	Minor
40 DALY AVE	PL-11-01276	Proposed changes to secondary roof form.	Pending Review			Non-Historic	Major
841 EMPIRE AVE	PL-11-01283	Fencing	Pending Review			Significant	Minor
543 WOODSIDE AVE	PL-11-01284	Proposed renovation to a Significant site.	Pending Review			Significant	Major
632 MAIN ST	PL-11-01296	Remodel of exterior	Approved	BD-12-17143	Pending	Non-Historic	Major
221 MAIN ST	PL-11-01301	Renovation of Imperial Hotel.	Approved	BD-11-16833	Final - CO	Landmark	Major
208 WOODSIDE AVE	PL-11-01303	Railing replacement on second story.	Approved	BD-11-16425		Non-Historic	Minor
692 MAIN ST	PL-11-01306	Addition to a non-historic commercial building	Approved	BD-11-16454	Pending	Non-Historic	Major
1025 EMPIRE AVE	PL-11-01307	Removal of spiral staircase and rebuild with alternative access	Approved	BD-11-016743	Final - CO	Non-Historic	Minor
1107 WOODSIDE AVE	PL-11-01308	Building fence to enclose back yard and create walkway and area for hot tub.	Approved	N/A	N/A	Non-Historic	Minor
944 WOODSIDE AVE	PL-11-01309	Remodel of existing non-historic structure	Withdrawn			Non-Historic	Major
237B WOODSIDE AVE	PL-11-01310	Renovation of existing structure.	Approved	BD-12-17270	Final - CO	Non-Historic	Major
628 PARK AVE	PL-11-01312	Outdoor dining	Approved			Non-Historic	Minor
61 DALY AVE	PL-11-01314	Repair of windows in Landmark Structure	Expired			Landmark	Minor
614 PARK AVE	PL-11-01316	Repair existing and partial material change of roof	Pending Review			Landmark	Minor
261 NORFOLK AVE	PL-11-01319	Explore development possibilities on a vacant lot	Withdrawn			Non-Historic	Major
540 & 544 MAIN ST	PL-11-01320	Mechanical upgrades on roof and modification/replacement of rear	Approved	BD-11-16620	Final - CO	Landmark	Minor
202 ONTARIO AVE	PL-11-01322	Conversion of garage area into living area	Pending full HDDR			Non-Historic	Major
30 SAMPSON AVE	PL-11-01323	Building on a vacant lot	Pending Review		1	Non-Historic	Major
539 PARK AVE	PL-11-01324	Addition of a garage under an existing Landmark structure.	Pending full HDDR			Landmark	Major
592 MAIN ST	PL-11-01325	Removal of stairs off rear and new deck with access stairs.	Pending Review			Non-Historic	Minor
481 WOODSIDE AVE	PL-11-01334	Convert basement into habitable space	Pending full HDDR		+	Significant	Major
568 WOODSIDE AVE	PL-11-01335	Residing of a non-historic home	Approved	BD-11-16719	Issued	Non-Historic	Minor
201 PARK AVE	PL-11-01336	Add stone to concrete foundation	Approved			Non-Historic	Minor

ADDRESS	PLANNING APPLICATION #	DESCRIPTION	HDDR STATUS	BUILDING PERMIT #	BUILDING STATUS	DESIGNATIO N	IMPACT
222 GRANT AVE	PL-11-01337	Exterior changes to existing historic structure (building to be removed	Approved	BD-11-16734	Issued	Significant	Minor
751 MAIN ST	PL-11-01340	from HSI) Replacement of seasonal lighting	Approved	N/A	N/A	Non-Historic	Minor
210 GRANT AVE	PL-11-01342	Exterior changes to existing historic structure (building to be removed	Withdrawn			Non-Historic	Minor
601 SUNNYSIDE DR	PL-11-01343	from HSI) Addition of a hot tub	Approved	BD-10-15824	Issued	Landmark	Minor
131 DALY AVE	PL-11-01351	Replacement of six windows in disrepair	Approved	BD-12-17024	Final - CO	Landmark	Minor
1450 PARK AVE	PL-11-01352	Exploration of possibilities to reuse properties Withdrawn by	Pending full HDDR			Significant	Major
427 MAIN ST	PL-11-01353	applicant Screening of mechanical equipment on roof	Approved			Landmark	Minor
1460 PARK AVE	PL-11-01354	Exploration of possibilities to reuse properties - Withdrawn by applicant	Pending full HDDR			Significant	Major
260 WOODSIDE AVE	PL-11-01358	Enclose rear deck to create more livable area	Approved	BD-11-16755	Issued	Non-Historic	Minor
317 ONTARIO AVE	PL-11-01360	Enclosure of rear deck to create more livable area	Pending full HDDR			Significant	Major
537 WOODSIDE AVE	PL-11-01361	Hunter Villa condos - remodel and upgrade current building	Approved	BD-12-17873	Pending	Non-Historic	Major
121 PARK AVE	PL-11-01362	Add a parking garage	Pending full HDDR			Landmark	Minor
1035 NORFOLK AVE	PL-11-01363	Mechanical on roof	Withdrawn			Non-Historic	Minor
615 WOODSIDE AVE	PL-11-01365	Create an off street parking area in the front of an existing Significant structure.	Approved	BD-12-17123	Pending	Significant	Major
823 WOODSIDE AVE	PL-11-01366	Remodel of a significant site	Pending full HDDR			Significant	Major
508 MAIN ST	PL-11-01371	Small addition on rear for a storage unit	Withdrawn			Landmark	Minor
44 CHAMBERS AVE	PL-11-01372	Reconstruct porch area.	Approved	BD-11-16895	Final - CO	Landmark	Minor
927 NORFOLK AVE	PL-11-01384	Repair of a retaining wall	Approved	BD-11-16838	Issued	Non-Historic	Minor
210 GRANT AVE	PL-11-01385	Remodel of an existing structure on a non-historic site.	Approved	BD-11-16913	Final - CO	Non-Historic	Major
1033 EMPIRE AVE	PL-11-01386	Replace rim joice	Approved	BD-11-16832	Issued	Non-Historic	Minor
447 MAIN ST	PL-11-01393	Proposed tube style heaters on entrance of Harry O's	Approved			Landmark	Minor
1450 PARK AVE	PL-11-01394	Mothballing/preservation plan for deteriorating buildings	Approved	BD-12-17006	Final - CO	Significant	Major
1460 PARK AVE	PL-11-01395	Mothballing/preservation plan for deteriorating buildings	Approved	BD-12-17005	Final - CO	Significant	Major
52 PROSPECT ST	PL-11-01398	Repair and replacement of windows, siding, and door.	Approved			Significant	Minor
324 NORFOLK AVE	PL-11-01399	Repair siding, trim, chimney and replace front porch	Pending full HDDR			Landmark	Minor
130 WOODSIDE AVE	PL-11-01403	Extension of rear deck on a non-historic structure	Withdrawn			Non-Historic	Minor
557 PARK AVE	PL-11-01404	Siding repair and replacement on a historic site	Approved	1		Significant	Minor
455 PARK AVE	PL-11-01405	Addition/Remodel	Approved	BD-12-17432	Issued	Landmark	Major
80 DALY AVE	PL-11-01408	New Single Family Dwelling on a vacant lot	Pending full HDDR			New Construction	Major

ADDRESS	PLANNING APPLICATION #	DESCRIPTION	HDDR STATUS	BUILDING PERMIT #	BUILDING STATUS	DESIGNATIO N	IMPACT
505 WOODSIDE AVE	PL-11-01409	Restoration and Addition to a Significant Site	Pending full HDDR			Significant	Major
283 NORFOLK AVE	PL-11-01410	Retaining wall in right of way.	Approved			Non-Historic	Minor
835 NORFOLK AVE	PL-11-01412	Install a fence on a historic site.	Withdrawn			Significant	Minor
226 MARSAC AVE	PL-11-01414	Replacement of deck	Approved	BD-11-16954	Final - CO	Non-Historic	Minor
841 PARK AVE	PL-11-01426	Repair failing concrete footings and add a retaining wall	Approved			Non-Historic	Minor
1035 PARK AVE	PL-11-01427	Replace windows	Approved			Non-Historic	Minor
580 MAIN ST	PL-12-01454	Adding a patio space on the roof top	Approved			Non-Historic	Minor
940 WOODSIDE AVE	PL-12-01455	Convert an existing Duplex to a single family dwelling	Approved	BD-12-17061	Issued	Non-Historic	Major
1509 PARK AVE	PL-12-01460	Replace windows and sliding glass doors	Approved	BD-12-17075	Issued	Non-Historic	Minor
562 MAIN ST	PL-12-01465	Renovation and Addition on a Landmark Site	Pending Review			Landmark	Major
317 ONTARIO AVE	PL-12-01480	Possible addition to a Significant Site	Pending full HDDR			Significant	Major
339 PARK AVE	PL-12-01481	Enclosure of an existing stairwell	Pending full HDDR			Significant	Minor
LOT 17, 18, 19 ECHO SPUR	PL-12-01483	Development possibilities of single family dwellings on vacant lots in Echo Spur on Rossi Hill	Pending full HDDR			New Construction	Major
LOT 20, ECHO SPUR	PL-12-01483	New single family dwelling on a vacant lot	Pending full HDDR			New Construction	Major
315 PARK AVE	PL-12-01489	New single family dwelling on a vacant lot	Pending full HDDR			New Construction	Major
1134 LOWELL AVE	PL-12-01490	New Single Family Dwelling on a vacant lot	Pending full HDDR			New Construction	Major
LOT 21-32, ECHO SPUR	PL-12-01495	Development possibilities of single family dwellings on vacant lots in Echo Spur on Rossi Hill	Pending full HDDR			New Construction	Major
61 DALY AVE	PL-12-01496	Build a detached garage on a Landmark Site	Pending full HDDR			Landmark	Major
573 MAIN ST	PL-12-01497	Expansion of a Landmark Site - Claimjumper	Approved	BD-13-18173	Issued	Landmark	Major
109 WOODSIDE AVE	PL-12-01502	Rebuild an existing retaining wall on a historic site	Approved	BD-12-17082	Issued	Landmark	Minor
520 PARK AVE	PL-12-01508	New Single Family Dwelling on a vacant lot	Pending full HDDR			New Construction	Major
522 PARK AVE	PL-12-01509	New Single Family Dwelling on a vacant lot	Pending full HDDR			New Construction	Major
963 EMPIRE AVE	PL-12-01510	Addition to the rear of an existing building on a Significant Site.	Approved	BD-12-17394	Final - CO	Significant	Major
32 DALY AVE	PL-12-01515	Replacement of windows with vinyl windows	Pending Review			Non-Historic	Minor
429 WOODSIDE AVE	PL-12-01516	Addition to the rear of an existing building on a Significant Site.	Pending full HDDR			Significant	Major
331 PARK AVE	PL-12-01517	Modify existing retaining wall and create a side yard walkway and side entry into existing structure	Pending Review			Non-Historic	Minor
57 DALY AVE	PL-12-01520	Replacement of existing windows	Approved	BD-12-17199	Final - CO	Non-Historic	Minor
421 MAIN ST	PL-12-01521	Renovation of existing structure.	Pending full HDDR			Non-Historic	Major
614 MAIN ST	PL-12-01523	Renovation and conversion of existing office space to residential unit	Pending Review	BD-12-17079	Withdrawn	Non-Historic	Minor

ADDRESS	PLANNING	DESCRIPTION	HDDR STATUS	BUILDING	BUILDING STATUS	DESIGNATIO	IMPACT
	APPLICATION #			PERMIT#	STATUS	N	
243 ONTARIO AVE	PL-12-01524	Remodel and small addition	Pending Review			Non-Historic	Minor
60 PARK AVE	PL-12-01525	Stain and stamp concrete landscaping	Denied			Non-Historic	Minor
188 MARSAC AVE	PL-12-01526	New Single Family Dwelling on a vacant lot	Pending full HDDR			New Construction	Major
283 NORFOLK AVE	PL-12-01528	Renovation and addition to a non-historic structure	Pending full HDDR			Non-Historic	Major
31 DALY AVE	PL-12-01530	Replacement of windows and refinishing	Pending Review			Landmark	Minor
024 EMPIRE AVE	PL-12-01531	Adding a post-service mailbox to an existing structure	Denied			Non-Historic	Minor
01 PROSPECT ST	PL-12-01532	Stabilization and foundation to a historic garage	Approved	BD-12-17800	Pending	Landmark	Major
222 SANDRIDGE AVE	PL-12-01534	Addition to an existing historic structure	Pending full HDDR			Landmark	Major
146 DALY AVE	PL-12-01536	Addition to a non-historic structure	Pending full HDDR			Non-Historic	Major
146 DALY AVE	PL-12-01536	Remodel of non-historic structure	Approved	BD-12-17456	Issued	Non-Historic	Major
334 NORFOLK AVE	PL-12-01537	Replacement of windows	Pending Review			Non-Historic	Minor
334 NORFOLK AVE	PL-12-01537	Replacement of windows on a non-historic structure	Approved	BD-12-17636	Final - CO	Non-Historic	Minor
940 WOODSIDE AVE	PL-12-01538	Replacement of retaining wall	Pending Review			Non-Historic	Minor
944 WOODSIDE AVE	PL-12-01538	Replacement of retaining wall on non-historic site	Approved			Non-Historic	Minor
249 WOODSIDE AVE	PL-12-01539	Replacement of railing on rear deck	Approved			Non-Historic	Minor
249 WOODSIDE AVE	PL-12-01539	Repair of railing on non-historic structure	Approved	BD-12-17232	Final - CO	Non-Historic	Minor
916 EMPIRE AVE	PL-12-01540	New Single Family Dwelling on a vacant lot	Pending full HDDR			New Construction	Major
71 DALY AVE	PL-12-01542	Addition to a Significant site	Pending Review			Significant	Major
206 GRANT AVE	PL-12-01544	Development possibilities on a vacant lot	Pending Review			New	Major
I31 DALY AVE	PL-12-01546	Fence on front yard of Landmark Site	Approved	N/A	N/A	Construction Landmark	Minor
942 NORFOLK AVE	PL-12-01547	Roof Extension on non-historic structure	Pending Review			Non-Historic	Minor
310 PARK AVE	PL-12-01548	Siding repair on historic home	Approved	BD-12-17307	Issued	Significant	Minor
808 NORFOLK AVE	PL-12-01552	Replace exterior doors/railings on a non-historic site	Approved	BD-12-17312	Final - CO	Non-Historic	Minor
483 PARK AVE	PL-12-01553	Replace rear patio with Trex decking	Approved	BD-12-17243	Issued	Non-Historic	Minor
	PL-12-01554	HPCA/Main Street Improvement Project - Croswalks & Walkways	Approved	N/A	N/A	Non-Historic	Minor
334 MARSAC AVE	PL-12-01555	Re-roof of Landmark building	Approved	BD-12-17496	Final - CO	Landmark	Minor
1003 WOODSIDE AVE	PL-12-01560	Replace exterior steps in rear of non-historic site	Approved	BD-12-17315	Final - CO	Non-Historic	Minor

ADDRESS	PLANNING APPLICATION #	DESCRIPTION	HDDR STATUS	BUILDING PERMIT#	BUILDING STATUS	DESIGNATIO N	IMPACT
	AFFLICATION #			PERIVIT#		IN .	
24 NORFOLK AVE	PL-12-01561	Add exterior gable/windows to non-historic structure	Pending Review			Non-Historic	Minor
201 HEBER AVE	PL-12-01564	Remodel of Significant site	Approved	BD-12-17733	Final - CO	Significant	Major
99 ONTARIO AVE	PL-12-01566	Landscaping/fencing in front yard of non-historic site	Approved			Non-Historic	Minor
7 DALY AVE	PL-12-01573	Stone finish accent to non-historic site	Pending Review			Non-Historic	Minor
127 MAIN ST	PL-12-01574	Change to awnings on Landmark Site	Approved	N/A	N/A	Landmark	Minor
5 ANCHOR AVE	PL-12-01575	Creation of parking pad on a Significant Site	Approved			Significant	Minor
63 PARK AVE	PL-12-01577	Reconstruct existing stack wall on a Significant site	Approved			Significant	Minor
203 PARK AVE	PL-12-01578	Exterior repairs on a non-historic site	Approved	BD-12-17368	Final - CO	Non-Historic	Minor
37 WOODSIDE AVE	PL-12-01579	Replace failing retaining wall	Approved			Non-Historic	Minor
20 NORFOLK AVE	PL-12-01582	New SFD on a vacant lot, Lot 30	Pending Review			New	Major
920 NORFOLK AVE	PL-12-01583	New SFD on a vacant lot, Lot 31	Pending Review			Construction New	Major
12 EMPIRE AVE	PL-12-01584	Addition of window to a non-historic site	Approved	BD-12-17497	Final - CO	Construction Non-Historic	Minor
943 PARK AVE	PL-12-01586	Add parking spot on a Landmark Site	Pending Review			Landmark	Minor
112 DEER VALLEY LP	PL-12-01589	New deck in side yard of a non-historic structure	Approved			Non-Historic	Minor
063 NORFOLK AVE	PL-12-01590	Renovation and addition a Significant site	Approved	BD-13-18552	Pending	Significant	Major
17 DALY AVE	PL-12-01591	Create walkway on a non-historic site	Pending Review			Non-Historic	Minor
344 EMPIRE AVE	PL-12-01595	Create two off street parking pads on a Significant site	Pending Review			Significant	Minor
096 LOWELL AVE	PL-12-01597	Addition on a non-historic site	Pending Review			Non-Historic	Major
336 WOODSIDE AVE	PL-12-01598	Roof modification on a non-historic site	Approved	BD-12-17584	Final - CO	Non-Historic	Minor
09 WOODSIDE AVE	PL-12-01599	Exterior chimney for fireplace on a Landmark site	Approved	BD-12-17583	Final - CO	Landmark	Minor
205 MAIN ST	PL-12-01603	6 unit Condominum on a vacant lot	Approved			New	Major
008 EMPIRE AVE	PL-12-01608	Add deck on rear of non-historic site	Approved	BD-13-18311	Pending	Construction Non-Historic	Minor
50 MCHENRY AVE	PL-12-01609	Replacement of siding/windows on non-historic site	Approved	BD-12-17400	Issued	Non-Historic	Minor
119 PARK AVE	PL-12-01611	Removal or rear additions on Landmark site	Pending Review			Landmark	Major
21 MAIN ST	PL-12-01612	Remodel of front façade on non-historic site	Approved	BD-12-17790	Issued	Non-Historic	Minor
129 WOODSIDE AVE	PL-12-01614	Installation of new window in lower level of a non-historic site	Approved	BD-12-17389	Final - CO	Non-Historic	Minor

ADDRESS	PLANNING	DESCRIPTION	HDDR STATUS	BUILDING	BUILDING	DESIGNATIO	IMPACT
	APPLICATION #			PERMIT#	STATUS	N	
ECHO SPUR	PL-12-01617	Development of SFD on Lot 17-19 of Echo Spur	Pending Review			New Construction	Major
214 DALY AVE	PL-12-01619	Re-roof on a non-historic site	Approved	BD-12-17525	Final - CO	Non-Historic	Minor
226 NORFOLK AVE	PL-12-01621	Remodel of non-historic site	Approved	BD-12-17554	Issued	Non-Historic	Minor
119 PARK AVE	PL-12-01622	Abatement of a Landmark site	Pending Review	BD-12-17471	Pending	Landmark	Major
661 WOODSIDE AVE	PL-12-01623	Landscaping on non-historic site	Approved	BD-12-17207	Issued	Non-Historic	Minor
50 MAIN ST	PL-12-01624	Replace damaged siding on a non-historic site	Approved	BD-12-17529	Final - CO	Non-Historic	Minor
150 PARk AVE	PL-12-01625	Exterior remodel of a Landmare site	Approved	BD-13-18108	Issued	Landmark	Major
121 ONTARIO AVE	PL-12-01626	Deck repair on a non-historic site	Approved	BD-12-17464	Final - CO	Non-Historic	Minor
323 NORFOLK AVE	PL-12-01633	Re-roof of a Landmark site	Pending Review			Landmark	Major
320 PARK AVE	PL-12-01640	Relocation and renovation of Significant Site	Pending Review			Significant	Major
42 MAIN ST	PL-12-01643	Enclosure in rear for recycling area on a Significant site	Approved			Significant	Minor
02 MARSAC AVE	PL-12-01646	Siding/deck repair on a Significant site	Approved	BD-12-17577	Issued	Significant	Minor
88 MARSAC AVE	PL-12-01647	New SFD on a vacant lot	Pending Review			New	Major
802 MCHENRY AVE	PL-12-01648	Replace garage door on non-historic site	Approved	BD-12-17519	Issued	Construction Non-Historic	Minor
001 LOWELL AVE	PL-12-01649	Radiant heat in driveway on non-historic site	Pending Review			Non-Historic	Major
328 PARK AVE	PL-12-01650	Re-roof of a Landmark site	Approved	BD-12-17558	Issued	Landmark	Minor
916 WOODSIDE AVE	PL-12-01654	Landscaping on non-historic site	Pending Review			Non-Historic	Minor
331 MCHENRY AVE	PL-12-01655	Addition on a non-historic site	Pending Review			Non-Historic	Major
315 WOODSIDE AVE	PL-12-01659	Remodel of a non-historic site	Pending Review			Non-Historic	Major
780 KEARNS BLVD	PL-12-01661	Maintenance to stabilize a Landmark site	Approved			Landmark	Minor
528 MAIN ST	PL-12-01663	Replacement of entry way floor on Landmark site	Approved	BD-12-17604	Final - CO	Landmark	Minor
02 NORFOLK AVE	PL-12-01664	Repair/replace facia on non-historic site	Approved			Non-Historic	Minor
12 EMPIRE AVE	PL-12-01665	Replacement of windows on a non-historic structure	Approved	BD-13-17996	Final - CO	Non-Historic	Minor
46 NORFOLK AVE	PL-12-01668	Replace stairway of a Landmark site	Approved	BD-12-17685	Issued	Landmark	Minor
19 WOODSIDE AVE	PL-12-01669	Add radeon system to non-historic site	Approved	BD-12-17715	Issued	Non-Historic	Minor
63 EMPIRE AVE	PL-12-01670	Add radon system to Significant site	Approved	BD-12-17716	Final - CO	Significant	Minor

ADDRESS	PLANNING APPLICATION #	DESCRIPTION	HDDR STATUS	BUILDING PERMIT#	BUILDING STATUS	DESIGNATIO N	IMPACT
130 DALY AVE	PL-12-01676	Remodel of a non-historic site	Approved	BD-12-17644	Issued	Non-Historic	Major
250 MAIN ST	PL-12-01677	Remodel of a non-historic site	Approved	BD-12-17691	Final - CO	Non-Historic	Minor
52 PROSPECT ST	PL-12-01678	Repair stone wall on a Significant site	Approved	BD-12-17726	Issued	Significant	Minor
1162 WOODSIDE AVE	PL-12-01679	Addition to a Landmark site	Pending Review			Landmark	Major
430 WOODSIDE AVE	PL-12-01680	Add rear deck on a non-historic site	Pending Review			Non-Historic	Minor
615 PARK AVE	PL-12-01681	Convert commercial to residential in a Landmark site	Pending Review			Landmark	Major
214 NORFOLK AVE	PL-12-01684	Replace driveway and add stairwell in rear of non-historic site	Approved	BD-13-18246	Issued	Non-Historic	Minor
1492 PARK AVE	PL-12-01685	Renovation of a non-historic site	Approved	BD-13-17928	Issued	Non-Historic	Major
441 PARK AVE	PL-12-01686	Repair and maintenance of second story deck on non-historic townhomes	Approved	BD-13-18440	Issued	Non-Historic	Minor
121 SAMPSON AVE	PL-12-01687	Deck replacement on a non-historic home	Approved	BD-12-17743	Final - CO	Non-Historic	Minor
9 HILLSIDE AVE	PL-12-01688	Landscaping on a Significant site	Approved	BD-12-17836	Issued	Significant	Minor
427 MAIN ST	PL-12-01690	Signage change to front façade of a Landmark site	Approved	N/A	N/A	Landmark	Minor
81 KING RD	PL-12-01697	Rehabilitation of front door on a Significant site	Approved	BD-12-17809	Final - CO	Significant	Minor
231 PARK AVE	PL-12-01698	Replacement of windows on a non-historic structure	Approved	BD-12-17804	Pending	Non-Historic	Minor
1015 PARK AVE	PL-12-01703	Renovation and Addition on a Significant site	Pending Review			Significant	Major
421 PARK AVE	PL-12-01704	Addition to a Landmark site	Pending Review			Landmark	Major
480 SWEDE ALY	PL-12-01705	Main Street Improvement Project - Renovation of historic retaining wall below City Hall	Pending Review			Significant	Major
264 ONTARIO AVE	PL-12-01711	Rehabilitation and addition to a Landmark Site	Pending Review			Landmark	Major
918 WOODSIDE AVE	PL-12-01712	Addition to rear of a non-historic structure	Pending Review			Non-Historic	Major
201 HEBER AVE	PL-12-01713	Minor alternations to a Significant site	Approved	BD-12-17789	Final - CO	Significant	Minor
210 ONTARIO AVE	PL-12-01714	Addition to a non-historic structure	Pending Review			Non-Historic	Major
109 WOODSIDE AVE	PL-12-01718	Minor alterations to rear of a Landmark site	Approved	BD-12-17806	Final	Landmark	Minor
733 WOODSIDE AVE	PL-12-01719	Landscaping on a Significant site	Pending Review			Significant	Minor
627 PARK AVE	PL-12-01724	Change of a door to a condominium unit in a non-historic site	Approved	BD-13-18225	Issued	Non-Historic	Minor
1134 LOWELL AVE	PL-12-01725	New Single Family Dwelling on a vacant lot	Pending Review			New Construction	Major
268 MAIN ST	PL-12-01726	Egress door in side of a Significant site	Approved			Significant	Minor
1135 WOODSIDE AVE	PL-12-01746	Enclosure of a garage on an existing non-historic site	Pending Review			Non-Historic	Major
337 DALY AVE	PL-12-01753	New Single Family Dwelling on a vacant lot	Pending Review			New Construction	Major

ADDRESS	PLANNING APPLICATION #	DESCRIPTION	HDDR STATUS	BUILDING PERMIT#	BUILDING STATUS	DESIGNATIO N	IMPACT
427 MAIN ST	PL-12-01756	Replacement of rear exterior door on a Landmark site	Approved	BD-12-17892	Pending	Landmark	Minor
343 PARK AVE	PL-13-01796	Possible garage addition on a Landmark site	Pending full HDD	R		Landmark	Major
342 MARSAC AVE	PL-13-01804	Renovation of a Landmark site	Approved	BD-13-18264	Issued	Landmark	Major
543 PARK AVE	PL-13-01814	Applicant is requesting to add air conditioning units to a Landmark site				Landmark	Minor
			Approved	BD-13-18061	Issued		
1049 PARK AVE	PL-13-01816	Renovation of a Landmark site	Approved	BD-13-18565	Pending	Significant	Major
1001 LOWELL AVE	PL-13-01820	Deck and addition to non-historic structure	Pending full HDDR			Non-Historic	Minor
1127 WOODSIDE AVE	PL-13-01821	Adjoin a detached garage to a Landmark structure	Pending full HDD	R		Landmark	Major
101 PROSPECT AVE	PL-13-01822	Basement remodel of a Landmark site	Approved			Landmark	Major
32 PROSPECT AVE	PL-13-01823	Repair/remodel of retaining wall	Approved	BD-13-18111	Issued	Non-Historic	Minor
124 NORFOLK AVE	PL-13-01824	Remodel and 50 sq foot addition	Approved	BD-13-18630	Pending	Non-Historic	Minor
1450 PARK AVE	PL-13-01832	Re-development of historic site	Pending Review			Significant	Major
1460 PARK AVE	PL-13-01833	Re-development of historic site	Pending Review			Significant	Major
940 EMPIRE AVE	PL-13-01838	Possibile demolition of an A-frame non-historic site and development of a new SFD				Non-Historic	Major
64 CHAMBERS AVE	PL-13-01840	Renovation and addition to a Landmark Site				Landmark	Major
351 MCHENRY AVE	PL-13-01843	Re-roof of a non-historic structure	Approved	BD-13-17971	Issued	Non-Historic	Minor
129 MAIN ST	PL-13-01848	New single family residence	Pending Review	BD-13-17962	Pending	New Constru	Major
244 SANDRIDGE RD	PL-13-01849	Development possibilities	Pending full HDD	R		Significant	Major
596 MAIN ST	PL-13-01850	Enlarge front entry door	Approved	BD-13-18048	Final - CO	Non-Historic	Minor
1825 THREE KINGS DR	PL-13-01851	Renovation & addition to historic building requires full HDDR	Pending full HDD	R		Significant	Major
1027 EMPIRE AVE	PL-13-01852	Front Deck Addition	Pending full HDDR			Non-Historic	Minor
1155 NORFOLK AVE	PL-13-01856	Window replacement	Approved			Non-Historic	Minor
96 DALY AVENUE #4	PL-13-01862	Siding & windows	Approved	BD-13-18067	Issued	Non-Historic	Minor
305 PARK AVE	PL-13-01863	Garage Addition	Pending full HDD	R		Significant	Major
86 PROSPECT AVE	PL-13-01865	Possible renovation/addition - discussion of possibilities				Non-Historic	Major
70 CHAMBERS AVE	PL-13-01868	New SFD on vacant lot				New Constru	Major
145 PARK AVE	PL-13-01872	Renovation and Addition	Pending full HDD	R		Significant	Major
1277 PARK AVE	PL-13-01873	Wall in rear yard	Approved			Non-Historic	Minor
1475 PARK AVE #1	PL-13-01874	Railing repairs	Approved			Non-Historic	
164 SANDRIDGE RD	PL-13-01875	Development possiblities on a Significant Site	Pending full HDD	R		Significant	Major
1149 PARK AVE	PL-13-01876	Windows & Siding	Approved			Non-Historic	Minor
317 ONTARIO AVE	PL-13-01878	Addition of a Significant Site	Pending full HDD	R		Significant	Major
530 MAIN ST	PL-13-01882	Riverhorse Upper Deck Options	3 3 3 3 2 2			Landmark	Minor
320 MCHENRY AVE	PL-13-01884	Residing house - same siding and color	Approved	BD-13-18105	Issued	Non-Historic	Minor
615 WOODSIDE AVE	PL-13-01886	Replacement of deck on a significant building	Approved	BD-13-18055	Issued	Significant	Minor
509 MAIN ST	PL-13-01890	Applicant wants to do barber pole on a Landmark Site.	1.1			Landmark	Minor
115 SAMPSON AVE	PL-13-01891	Request to raise a historic structure and build a new single family dwelling	Pending Review			Significant	Major

ADDRESS	PLANNING APPLICATION #	DESCRIPTION	HDDR STATUS	BUILDING PERMIT #	BUILDING STATUS	DESIGNATIO N	IMPACT
	AFFLICATION #			FERWIII #		1	
1204 EMPIRE AVE	PL-13-01892	Demo a non-historic building and build 4 single family dwellings	Pending full HDDR			Non-Historic	Major
545 MAIN ST	PL-13-01894	Change to front facade window in a non-historic site.				Non-Historic	Minor
018 LOWELL AVE	PL-13-01895	Re-Roof	Approved	BD-13-18157	Final - CO	Non-Historic	Minor
62 DALY AVE	PL-13-01898	Development possibilities of a Landmark Site.	Pending full HDD	R		Landmark	Major
218 SANDRIDGE RD	PL-13-01899	Remove existing window and replace with a doorway in a Significant Site	Approved			Significant	Minor
09 WOODSIDE AVE	PL-13-01900	Remove and replace second story deck on a historic site	Approved			Landmark	Minor
11 ONTARIO AVE	PL-13-01901	Exterior remodel of windows and doors on a non-historic site	Approved	BD-13-18541	Issued	Non-Historic	Minor
034 NORFOLK AVE	PL-13-01902	Fence in rear yard of a non-historic structure. Fence is proposed to be built of trex	Approved			Non-Historic	Minor
80 MAIN ST	PL-13-01905	Repair and replacement of shingle roof over boiler rooms on top of building				Non-Historic	Minor
1 DALY AVE	PL-13-01906	Renovation of a Landmark Site including the possible construction of a detached shed				Landmark	Major
63 PARK AVE	PL-13-01907	Replacement of windows and conversion of a window into a doorway on a Landmark Site	Approved	BD-13-18509	Issued	Landmark	Minor
150 EMPIRE AVENUE 42	PL-13-01911	Replace cement stairs to prevent leaking	Approved			Non-Historic	Minor
119 WOODSIDE AVE	PL-13-01915	Retaining wall	Approved			Non-Historic	Minor
58 RIDGE AVE	PL-13-01916	SFD	Pending full HDD	R		New Constru	Major
75 ONTARIO AVE	PL-13-01917	SFD				New Constru	Major
378 PARK AVE	PL-13-01919	Replace siding on south east side. Replace windows with aluminum clad or vinyl. Non-historic site.	Approved			Non-Historic	Minor
046 NORFOLK AVE	PL-13-01920	Replace existing deck on non-historic	Approved	BD-13-18265	Issued	Non-Historic	Minor
31 DALY AVE	PL-13-01921	Replace front porch supports on Landmark site.	Approved			Landmark	Minor
101 PARK AVE	PL-13-01927	Replacement of doors and windows and re-roof of non-historic site.	Approved	BD-13-18319	Issued	Non-Historic	Minor
51 MAIN ST	PL-13-01928	repair and replacement of outdoor dining deck area on a Landmark site.	Approved	BD-13-18300	Final - CO	Landmark	Minor
76 MAIN ST	PL-13-01929	Development possibilities discussion on a Landmark Site, Centennial Hotel	Pending full HDD	R		Landmark	Major
13 MAIN STREET #1	PL-13-01933	Change Front Door				Non-Historic	Minor
1 KING RD	PL-13-01935	Renovate a Significant structure by adding a foundation				- J	Major
DALY AVE	PL-13-01936	Retaining wall on non-historic	Pending Review			Non-Historic	Minor
1 DALY AVE	PL-13-01937	Renovation and addition of a Significant Site				Significant	Major
5 ANCHOR AVE	PL-13-01938	Development possiblities on a Significant site.	Pending full HDD			Significant	Major
04 WOODSIDE AVE	PL-13-01940	Driveway and porch repair	Approved	BD-13-18219	Issued	Non-Historic	Minor
09 WOODSIDE AVE	PL-13-01941	Fence in the front yard of a Landmark site.	Approved			Landmark	Minor
30 NORFOLK AVE	PL-13-01942	Enclosure of a patio area below a second story deck on a non-historic deck				Non-Historic	Minor
32 MAIN ST	PL-13-01946	Applicant is suggesting a minor change to the second story deck				Non-Historic	Minor
39 WOODSIDE AVE	PL-13-01951	Proposed driveway melt system	Approved	BD-13-18593	Issued	Non-Historic	Minor

ADDRESS	PLANNING APPLICATION #	DESCRIPTION	HDDR STATUS	BUILDING PERMIT#	BUILDING STATUS	DESIGNATIO N	IMPACT
156 DALY AVE	PL-13-01952	Replace wooden deck and stairs in a non-historic structure	Pending Review			Non-Historic	Minor
231 PARK AVE	PL-13-01954	Installation of a snowmelt driveway system in a non-historic structure	Approved	BD-13-18447	Issued	Non-Historic	Minor
302 NORFOLK AVE	PL-13-01955	Replace roof and soffit in a non-historic structure	Approved			Non-Historic	Minor
958 EMPIRE AVE	PL-13-01961	Replacement of driveway on a non-historic site	Approved	BD-13-18446	Issued	Non-Historic	Minor
429 WOODSIDE AVE	PL-13-01962	New Accessory Structure in the rear yard of an existing home on a Significant Site				Significant	Minor
330 WOODSIDE AVE	PL-13-01965	Re-roof	Approved	BD-13-18465	Issued	Non-Historic	Minor
1024 EMPIRE AVE	PL-13-01970	Driveway and step replacement in the front yard of a non-historic site.	Approved			Non-Historic	Minor
218 SANDRIDGE RD	PL-13-01971	Replacement of siding on a significant site	Approved			Significant	Minor
920 LOWELL AVENUE #6	PL-13-01972	Replacement of windows in a non-historic structure	Approved	BD-13-18568	Issued	Non-Historic	Minor
321 MCHENRY AVE	PL-13-01973	Second story deck addition on a non-historic structure	Pending Review			Non-Historic	Minor
901 NORFOLK AVE	PL-13-01974	Renovation and addition to a Significant site				Significant	Major
487 ONTARIO AVE	PL-13-01975	Roof overhang on the front facade of a non-historic structure				Non-Historic	Minor
310 PARK AVE	PL-13-01976	Solar panels on rooftop of non-historic site	Approved	BD-13-18624	Pending	Non-Historic	Minor
1109 LOWELL AVE	PL-13-01977	Reroof of a non-historic site.	Approved	BD-13-18558	Issued	Non-Historic	Minor
817 WOODSIDE AVE	PL-13-01981	HDDR for retaining wall				Landmark	Minor
143 NORFOLK AVE	PL-13-01982	Replacement of all windows in a Landmark site.	Approved			Landmark	Minor
638 PARK AVE	PL-13-01984	Addition of Landmark site				Landmark	Major
1034 NORFOLK AVE	PL-13-01985	Landscaping	Approved			Non-Historic	Minor
218 SANDRIDGE RD	PL-13-01986	Add covered roof over rear entrance	Approved			Non-Historic	Minor
1058 EMPIRE AVE	PL-13-01987	Replace deck and railing	Approved			Non-Historic	Minor
407 ONTARIO AVE	PL-13-01990	Replace driveway	Approved			Non-Historic	Minor
133 SAMPSON	PL-13-01997	Replace roof, handrails, decking & driveway	Approved	BD-13-18606	Issued	Non-Historic	Minor
949 EMPIRE AVE	PL-13-01998	Demo 1967 A-frame				Non-Historic	Major
442-444 MAIN ST	PL-13-01999	rear addition	Pending Review			Non-Historic	Major
314 DALY AVE	PL-13-02000	add garage and house addition	Pending full HDD	R		Landmark	Major
955 NORFOLK AVE	PL-13-02001	Radon system	Approved	BD-13-18608	Issued	Non-Historic	Minor

Approved through 1983 Historic District Guidelines

REGULAR AGENDA

Historic Preservation Board Staff Report

Subject: 1049 Park Avenue Author: Anya Grahn, Planner Date: August 21, 2013

Type of Item: Historic District Grant

Project Number: PL-13-02016



Summary Recommendations

Staff recommends that the Historic Preservation Board (HPB) review the request for a historic district grant and consider awarding the applicant a portion of the costs associated with the restoration of 1049 Park Avenue.

Description

Applicant: Jeff Pierce, represented by Dave Baglino Location: 1049 Park Avenue – Landmark Site

Proposal: Historic Grant

Zoning: Historic Residential (HR-1) District

Adjacent Land Uses: Single-family dwellings, multi-family dwellings

Redevelopment Area: Lower Park Avenue RDA

Background

The Nathaniel L. Houston house at 1049 Park Avenue is a landmark structure built in 1895. According to the 2009 Park City Historic Sites Inventory (HSI), the two (2) story frame house was originally constructed as a one (1) story hall and parlor. When the second floor was added, the rear roof section was extended over a shed addition to create a saltbox roof type. The fenestration pattern on the façade is symmetrical. The hip roof porch on the façade features a projecting center gabled pediment, which is a later addition. A shed roof addition was introduced on the north (side) elevation prior to 1929, within the period of significance and is historic. Along the west (rear) elevation, a gabled addition was constructed out-of-period, prior to 1949. As described by the HSI, the structure remains relatively unchanged despite these minor alterations.

<u>Design.</u> The two (2)-story frame hall-parlor house remains unchanged from the description in the National Register nomination. The alterations—addition of a pediment on the porch roof—is minor and does not affect the site's original design character.

<u>Setting.</u> The setting remains unchanged from early descriptions and/or photographs.

Workmanship. The physical evidence from the period that defines this as a typical Park City mining era house are the simple methods of construction, the

use of non-beveled (drop-novelty) wood siding, the plan type, a simple roof form, informal landscaping, restrained ornamentation, and plain finishes.

<u>Feeling.</u> The physical elements of the site, in combination, convey a sense of life in a western mining town of the late nineteenth and early twentieth centuries.

<u>Association.</u> The Hall-Parlor house form is the earliest type to be built in Park City and one of the three (3) most common house types built in Park City during the mining era.

The house is eligible for the National Register of Historic Places. The site was nominated for the National Register in 1984 as part of the Park City Mining Boom Era Residences Thematic District; however, the then-owner objected to its listing. The site retains its historic integrity. Planning Staff has encouraged the current property owner to seek state preservation tax credits as part of this rehabilitation—tax credit projects require listing on the National Register. The applicant would not be eligible for federal preservation tax credits unless the property was income producing.

Analysis

General eligible improvements for historic district grants include, but are not limited to:

- Masonry Repair
- Siding
- Exterior Doors
- Retaining walls of historic significance/steps/stairs
- Porch repair

- Exterior trim
- Foundation work
- Structural stabilization
- Windows
- Cornice repairs

The purpose of the grant program is to incentivize property owners to maintain and preserve historic commercial and residential structures in Park City. In 1987, the Park City Historic District Commission and City Council identified the preservation of Park City's historic resources as one of their highest priorities. The grant program has operated continuously since that time with the full support of subsequent City Councils and Preservation Boards. The purpose of the grant program is to assist in offsetting the costs of rehabilitation work. Funds are awarded to projects that provide a community benefit of preserving and enhancing the City's historic architecture.

According to the HSI, the building is in "good" condition. The applicant submitted a Historic District Design Review (HDDR) application on May 29, 2013. The application was deemed complete the same day. The applicant proposes to restore the 1895 two (2) story house, adding a new two (2) story rear addition. The proposed work was approved as part of a Historic District Design Review (HDDR) on July 18, 2013. A financial guarantee of \$295,000 is required at the time of the building permit.

The applicant has requested grant funds for the following improvements to the historic structure:

<u>Foundation.</u> The applicant's Physical Condition Report notes that there is a partial exposed concrete foundation in some locations and a partial concrete cellar area. The applicant will pour a new basement foundation beneath the historic house, gaining additional living space. In accordance with the Design Guidelines for Historic Sites, the new foundation will not raise the historic structure more than two feet (2') from its original floor elevation. The historic structure will have be structurally braced and raised in tact in order to facilitate the proposed construction of the basement. Upon completion, the structure will be set back down atop the new foundation. Though a new two (2) story addition is proposed behind the existing historic structure, the costs associated with the foundation beneath the addition are not included in this application.

<u>Structural Stabilization.</u> According to the Physical Condition Report, the historic structure is wood frame construction on a limited foundation. The porch roof is sagging on the south side, as is the floor in the center of the house. The applicant proposes to address these defects during the project.

<u>Porch.</u> The original porch has been altered since 1938. As depicted in the tax photo, the original porch featured simple posts; whereas, the existing porch features articulated columns. A central gabled pediment was constructed out-of-period as well. The existing porch will be removed in order to raise the house for the new foundation. A new porch will be reconstructed to match the porch depicted in the 1938 tax photograph.

<u>Windows</u>. The Physical Condition Report notes that the double-hung wood windows with single vertical muntin in each sash appear to be original, although the sashes have been re-glazed with a single pane of glass. The existing historic wood windows will be refurbished to accommodate insulated glass. The new insulated glass will provide greater energy efficiency, but not alter the profile of the window from the exterior.

<u>Exterior Trim.</u> Existing exterior trim will be refinished as much as possible. In accordance with Design Guideline #5, deteriorated or damaged wood will be repaired rather than replaced. Where the severity of deterioration or material defects requires replacement, trim will be replaced in-kind, matching the original in design, dimension, texture, material, and finish.

<u>Roofing.</u> The applicant is proposing to replace the existing roof with new asphalt roofing. The roof will not require a new structure, only new sheathing materials.

The following table shows a breakdown of the rehabilitation expenses.

Scope of Work	Owner's	City's Portion	Estimated
	Portion		Total Cost
New Basement Foundation			
Foundation Work	\$9,214.92	\$9,214.92	\$18,429.84
Excavation	\$37,989.00		\$37,989.00
House Lifting	\$15,000.00		\$15,000.00
Bracing the House	\$3,500.00		\$3,500.00
Structural Work	\$4,250.00	\$4,250.00	\$8,500.00
Porch Restoration			
Reconstructing Porch	\$4,750.00	\$4,750.00	\$9,500.00
Slab on Grade	\$3,250.00	\$3,250.00	\$6,500.00
Rebuilding Exterior Stairs	\$900.00	\$900.00	\$1,800.00
Window Restoration	\$9,250.00	\$9,250.00	\$18,500.00
Siding Restoration & Repair	\$8,250.00	\$8,250.00	\$16,500.00
Exterior Trim		·	
Cornice Repair	\$2,250.00	\$2,250.00	\$4,500.00
Roofing	\$8,820.00		\$8,820.00
Total	\$107,423.92	\$42,114.92	\$149,538.84

The applicant's total work is estimated at \$107,423.92. Total estimated cost of the proposed eligible work is \$84,229.84. As the program is a matching grant program, half (1/2) of the total cost is eligible to be granted. Therefore, the Board can consider granting the applicant one half (1/2) of the proposed cost of the eligible preservation work in the amount of \$42,114.92.

The Historic District Grant Program states that "funds shall be awarded to projects that provide a community benefit of preserving and enhancing the historic architecture of Park City." Restoring the original porch will enhance the historic integrity of the site and the new insulated glass panes in the window will ensure greater energy efficiency. Repairing and, where necessary, replacing wood siding, trim, and cornice are equally significant to the restoration of the house.

Since the applicant is proposing a full basement, Staff does not support funding the costs of excavation, raising the structure to facilitate excavation, or bracing the house to the extent necessary to construct a new basement. The grant application for 335 Woodside requested similar funding for these expenses; however, the Historic Preservation Board did not award funds for these items because the applicant proposed a full basement. That grant was approved on July 18, 2012, without granting funds for the full basement.

The applicant is also requesting that roofing be considered as part of this grant application. As noted in the Historic District Grant program application, roofing is the responsibility of the homeowner, but may be considered under specific circumstances.

In the past, roofing has been funded by the grant program in situations where the roof structure requires reconstruction, such as the projects at 335 Woodside (2012) and 101 Prospect (November 2012). The applicant is not proposing to rebuild the roof due to structural damage, but to replace the existing asphalt roof. For this reason, staff finds the proposed work is maintenance-related and should not be financed by the grant program.

This project is located in the Lower Park Avenue Redevelopment Area (RDA). The current balance of the Lower Park Avenue Redevelopment Area (RDA) is \$185,585.50. While funding is limited in the Main Street RDA and Capital Improvement Project (CIP) Fund, the Lower Park Avenue RDA receives the least amount of grant requests. Staff recommends that the funds be allocated from the Lower Park RDA fund for historic incentive grants.

Staff is supportive of the restoration of this site. Staff finds that the rehabilitation of this site will greatly contribute to the historic character of the neighborhood. Though the HPB had reviewed three (3) grant requests for this neighborhood in recent months, very few grant requests have come from this region in the history of the grant program. Awarding a grant in this neighborhood continues to increase awareness of the Historic District Grant program and promotes greater historic preservation efforts.

The largest grant awarded by the Historic District Grant Program was in the amount of \$50,000 to 1280 Park Avenue in 2003. Totaling \$42,114.92, this grant request would be one of the largest grant request received by this matching grant program. Since 2004, the largest grants awarded by the HPB were to 335 Woodside Avenue in the amount of \$21,000 (2012) and 1149 Park Avenue in the amount of \$16,392 (2013). The HPB has awarded eleven (11) historic preservation grants in the Lower Park Avenue RDA—most recently projects at 1149 Park Avenue (June 6, 2013) and 1101 Park Avenue (August 7, 2013) since 2004. The overall average of grants awarded in the Lower Park Avenue neighborhood is \$9,736.00.

Staff recommends that the HPB award the amount on the estimated breakdown for the proposed work to restore the historic structure, totaling \$84,229.84, Therefore, Staff recommends that the Board consider granting the applicant one half ($\frac{1}{2}$) of the proposed cost of the eligible preservation work in the amount of \$42,114.92.

Recommendation

Staff recommends the Historic Preservation Board (HPB) review the request for a historic district grant and consider awarding the applicant a portion of the costs up to a maximum of \$42,114.92 association with the restoration work and new foundation for the existing historic structure located at 1049 Park Avenue.

Alternatively, the HPB may:

- 1. Award the applicant the full amount of \$42,114.92 in accordance with staff's recommendation.
- 2. Award the applicant a portion of the amount.

Exhibits

Exhibit A – Current Grant Fund Amounts

Exhibit B – Historic Sites Inventory

Exhibit C – Approved HDDR Exhibit D – Quotes for proposed work

Historic Incentive Grants - Capital Project Budget Update

MAIN	STREET	RDA
------	--------	-----

Total Budget Funds Available	\$ -
Allocated monies to date	\$ 9.367.00
Current Budget Funds	\$ 9,367.00

LOWER PARK RDA

Total Budget Funds Available	\$ 185,585.50
Allocated monies to date	\$ 24,140.50
Current Budget Funds	\$ 209,726.00

CIP FUND - GENERAL FUND TRANSFER **

Current Budget Funds \$ 63,020.00
Allocated monies to date \$ 56,700.50

Total Budget Funds Available \$ 6,319.50

Last Updated: June 28, 2013

^{**} The CIP - General Fund is a fund that is allocated from the General Fund and distributed throughout Capital Projects for the discretionary use and distribution within that Capital Project in conjunction with any internal policies of the managing department. It is to be used after the budgeted funds within that project are depleted.

HISTORIC SITE FORM - HISTORIC SITES INVENTORY

PARK CITY MUNICIPAL CORPORATION (10-08)

1 IDENTIFICATION			9,
Name of Property: Nathanie	L. Houston House		
Address: 1049 PARK AVE		AKA:	
City, County: Park City, Sum	mit County, Utah	Tax Num	nber: SA-35
Current Owner Name: GARR Current Owner Address: 104 Legal Description (include ad	ETT WESLEY B H/W (J 9 PARK AVE, PARK CIT	ΓY, UT 84060	<i>Parcel(s):</i> SA-35 OCK: 4 LOT: 13; 0.05 AC
2 STATUS/USE			
Property Category ☑ building(s), main ☐ building(s), attached ☐ building(s), detached ☐ building(s), public ☐ building(s), accessory ☐ structure(s)	Evaluation* ☑ Landmark Site ☐ Significant Site ☐ Not Historic *National Register of ☐ listed (date:)	Reconstruction Date: Permit #: □ Full □ Partial f Historic Places: □ inelig	Use Original Use: Residential Current Use: Residential gible ☑ eligible
	□ listed (date.)		
3 DOCUMENTATION			
Photos: Dates ☑ tax photo: ☑ prints: ☐ historic: c. Drawings and Plans ☐ measured floor plans ☐ site sketch map ☐ Historic American Bldg. Su ☐ original plans: ☐ other:	□ abstract o □ tax card □ original bu □ sewer per □ Sanborn t □ obituary ir □ city directory □ census re □ biographic	Research Sources (check all sources consulted, whether us □ abstract of title □ tax card □ original building permit □ sewer permit □ Sanborn Maps □ obituary index □ city directories/gazetteers □ census records □ newspapers □ other: □ dity/county historic □ personal interview □ Utah Hist. Resear □ USHS Preservatic □ USHS Architects □ LDS Family Histor □ Park City Hist. So □ university library(i	
Blaes, Dina & Beatrice Lufkin. "F Carter, Thomas and Goss, Peter University of Utah Graduate McAlester, Virginia and Lee. A I Roberts, Allen. "Final Report." Pe	Final Report." Park City Hist r. Utah's Historic Architector School of Architecture and Field Guide to American Ho ark City Reconnaissance L II. "Residences of Mining E	toric Building Inventory. Sa ure, 1847-1940: a Guide. S I Utah State Historical Soci ouses. New York: Alfred A. evel Survey. Salt Lake City	Salt Lake Čity, Utah: iety, 1991. Knopf, 1998.
4 ARCHITECTURAL DESC	RIPTION & INTEGRITY		
Building Type and/or Style: H	all-parlor type		No. Stories: 1
		Alterations: □ none ☑	minor ☐ major (describe below)
), #; □ structure(s), #
General Condition of Exterior		0(-7	
Researcher/Organization: Pr	eservation Solutions/Pa	rk City Municipal Corpor	ation Date: 12-2008

☑ Good (Well maintained with no serious problems apparent.)
☐ Fair (Some problems are apparent. Describe the problems.):
☐ Poor (Major problems are apparent and constitute an imminent threat. Describe the problems.):
☐ Uninhabitable/Ruin
Materials (The physical elements that were combined or deposited during a particular period of time in a particular pattern or configuration. Describe the materials.): Foundation: Tax cards indicate no foundation; not verified.
Walls: Drop siding.
Roof: Gable roof form sheathed with asphalt shingles.
Windows/Doors: Paired double-hung sash type, large rectangular casement with fixed transoms.
Essential Historical Form: ☑ Retains □ Does Not Retain, due to:
Location: ☑ Original Location ☐ Moved (date) Original Location:
Design (The combination of physical elements that create the form, plan, space, structure, and style. Describe additions and/or alterations from the original design, including datesknown or estimatedwhen alterations were made): The two-story frame hall-parlor house remains unchanged from the description in the National Register nomination (see Structure/Site Form, 1983). The alterationsaddition of a pediment on the porch roofis minor and does not affect the site's original design character.
Setting (The physical environmentnatural or manmadeof a historic site. Describe the setting and how it has changed over time.): The setting remains unchanged from early descriptions and/or photographs.
Workmanship (The physical evidence of the crafts of a particular culture or people during a given period in history. Describe the distinctive elements.): The physical evidence from the period that defines this as a typical Park City mining era house are the simple methods of construction, the use of non-beveled (drop-novelty) wood siding, the plan type, the simple roof form, the informal landscaping, the restrained ornamentation, and the plain finishes.
Feeling (Describe the property's historic character.): The physical elements of the site, in combination, convey a sense of life in a western mining town of the late nineteenth and early twentieth centuries.
Association (Describe the link between the important historic era or person and the property.): The Hall-Parlor house form is the earliest type to be built in Park City and one of the three most common house types built in Park City during the mining era.
This site was nominated to the National Register of Historic Places in 1984 as part of the <i>Park City Mining Boom Era Residences Thematic District</i> , but was not listed because of the owner's objection. It was built within the historic period, defined as 1872 to 1929 in the district nomination. The site retains its historic integrity and would be considered eligible for the National Register as part of an updated or amended nomination. As a result, it meets the criteria set forth in LMC Chapter 15-11 for designation as a Landmark Site.
5 SIGNIFICANCE
Architect: ☑ Not Known ☐ Known: (source:) Date of Construction: c. 1895 ¹
Builder: ☑ Not Known ☐ Known: (source:)
The site must represent an important part of the history or architecture of the community. A site need only be significant under one of the three areas listed below:
¹ National Register nomination.

					_		
1	н	isi	n	ric	F	ra	٠

☑ Mature Mining Era (1894-1930)

☐ Mining Decline & Emergence of Recreation Industry (1931-1962)

Park City was the center of one of the top three metal mining districts in the state during Utah's mining boom period of the late nineteenth and early twentieth centuries, and it is one of only two major metal mining communities that have survived to the present. Park City's houses are the largest and best-preserved group of residential buildings in a metal mining town in Utah. As such, they provide the most complete documentation of the residential character of mining towns of that period, including their settlement patterns, building materials, construction techniques, and socio-economic make-up. The residences also represent the state's largest collection of nineteenth and early twentieth century frame houses. They contribute to our understanding of a significant aspect of Park City's economic growth and architectural development as a mining community.²

- 2. Persons (Describe how the site is associated with the lives of persons who were of historic importance to the community or those who were significant in the history of the state, region, or nation):
- 3. Architecture (Describe how the site exemplifies noteworthy methods of construction, materials or craftsmanship used during the historic period or is the work of a master craftsman or notable architect):

6 PHOTOS

Digital color photographs are on file with the Planning Department, Park City Municipal Corp.

Photo No. 1: Southeast oblique. Camera facing northwest, 2008.

Photo No. 2: East elevation. Camera facing west, 2008.

Photo No. 3: Northeast oblique. Camera facing southwest, 2008.

Photo No. 4: East elevation. Camera facing west, 2006.

Photo No. 5: East elevation. Camera facing west, 1995.

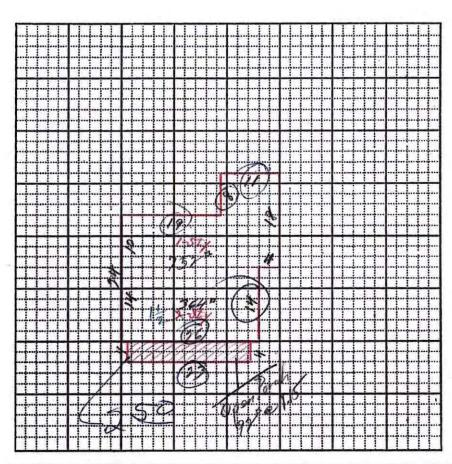
Photo No. 6: Northeast oblique. Camera facing southwest, 1983.

Photo No. 7: East elevation. Camera facing west, tax photo.

² From "Residences of Mining Boom Era, Park City - Thematic Nomination" written by Roger Roper, 1984.

RIAL NO. RE-APPRAISAL CARD (1940 APPR. BASE)

Owner's Nam			李		
Owner's Addr	ess				
Location		7	-		
Kind of Build	ing Res	1		-	
Schedule	Class		Street No		
Stories	Dimensions	Type 1-2-8			x_
7	Dimensions	Cu. Ft.	Sq. Ft.	Actu Facto	al Tot
/	x x		752	8 -	- 8/
2	x x		364		
	x x		1	\$	\$ /
lo. of Rooms	477.00 co			3	
		ndition			
24' 2 1.15	escription of Buildin	g	Add	Deduct	
oundation—S	toneConc	None /	* 7	143	14
xt. Walls	Olding				
Insulated	FloorsWalls	Clgs	AND DESCRIPTION OF THE PERSON	200	
oof—Type		(3/			
ormers Smal	mat	0		-	
ays—Small	AL THE		1		
orches—Front		Lg.	1111		
		@ 1.15	106		
Rear	The state of the s	_@			
llar Basm't-	-14 1/3 1/2 1/3 1/4 ful	Il-floor	35		
	-Rooms Fin.	A	1		
tic Rooms		n.		1	
umbing- Cla	SS Tub	Trays		-	
Url	S. Trans	ToiletShr	250		
at-Stove	hwasherGarbage H. ASteamS.	DispBlr			
Oil	Cos			1	
Air Cond	ditionedIncin	erators			
Radiant	-Pipeless				
ish— JHd. W		Hd. Wd.			
Fir		Conc.		- 1	
inets	/ T Mantels	_	40		
(Walls_	Wainscot				
- { Floors_				-	1
ting_Lamp_	Drops Fi				1
br. hind A	141 1			-	
	Mr. 6 0 70)		50	
-		1			
	The same				
	ns and Deductions_		73113	93	1981
Additions or	Deductions	/->	193		- 23P
- 0	Est. REPR	DUCTION VA			222
BYrs. by			Marin /		1-1-0
	Merkupona	A CONTRACTOR OF THE PARTY OF TH	28711	-% \$_	02:
deled	Records Reprodu	uction Val. Minu			432
	Est. Cost	- Remodeling	Inc	% \$_	
re—S 8O	Depr. 2% 8%_	Obsolescen	ce		Section 1
——Wa	lls	Out Bldgs.			
	Size x Age			•	
	_Cost	Depreciated Valu	o Cons	-	
rk Dy Av.	User (-1941)			\$	
		Total Buildi	ng Value	- \$_	
				The state of the s	
					10 11 11
		- Pani sea			
	10/00	-			



OUT BUILDINGS	Age	Size	Area	Fac- tor	Cost	Depr. Value
Sell	35	7x15	-	50	/	
del	35	6 ×17		50%		
		x		- 1		
		x				
74		x				
713		x				
		x			1	
		x				
- h		x				
(1)		x				
V		x			W.	
		. х				
All Commissions		x				
		x				
		x				
		x	i			
		x				

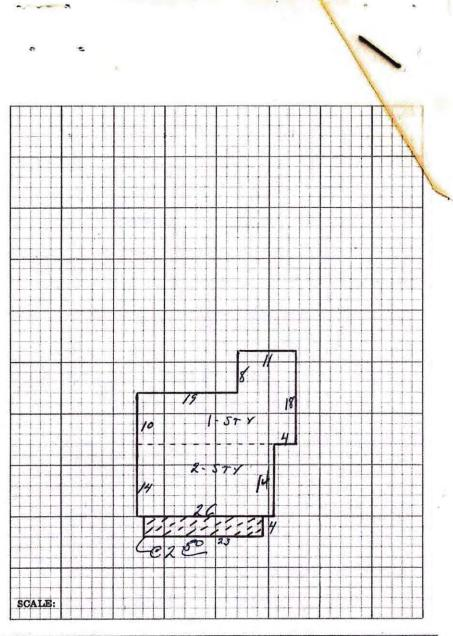
Form T. C. 74 State of Utah___State Tax Commission

Kind of Bldg.	1/	1049 1	arkave	1
Class 3	Type 1 2 3(4) Cost \$		x 100%
Stories Dinensi	ons Cu. Ft.	Sq. Ft.	Factor	Totals
×	x	752	\$	1571
7/2/ ×	x /	364		457
x	x /			
Gar.—Carport :	KFirWalls	Cl		
Desc	eription of Buildings	T A	iditions	
Foundation Stone	1 1 2	None V		
Ext. Walls	ding 1			
Insulation—Floors	Walls Clgs.	N. Contraction		
Roof Type	A (4	Committee of the commit		
and the same of th	Med Larg	na 4		
Bays - Small	Med,Large	-		
Porches - Front	GAF	- 7	92	
Rear	-/ 1/	9	1-	
Porch	1 11	0		
		@ / 		
Metal Awnings Basement Entr.	Mtl. Rail			
		@		
Planters	W 2 2	@	50	
	½ % ¼ Full Floor		30	
	looms Fin Unfi	n		
Attic Rooms Fin.	Unfin.			
Class		ays		
Plumbing Basin Wtr. Sftr		ilet _/		
Dishwash	W 10 1 3	The state of the s	330	
Built-in-Appliances				
Heat Stove H.A.	Steam Stkr	Blr.		
//	Coal Pipeless	9		
Air Cond -		Acadiant	1	
Finish—Fir	Hd Wa			
Floor— Fir	di			1
Cabinets/N	35 F 19 1	1		1
Tile - Walls	G 87			O.
	Wainseot Floo S; Metal D.	Take Acres and in the case of an experience		
Douth Bash— Wood D.	; Metain.	S		
The same state of the same sta				
-1				1100
Total Additions			1	492
Year Built	Avg. 5 4 Current		-S.	2520
Inf. by Owner - Ten		sion Adj.	%	
Inf. by Neighbor - F	Percent - Est	dg. Value	22	
Remodel Year			33%	1237
Garage - Class 2		Value Minus Dep	r. \$	837
111	Walls Sed Ro	rt - Factor	,	
Cars Floor	walls of Ro	Doors	7/	125
	Age /950 Cost _	200 x	Lb%	175
Other	//			




OF

Owners 1	Value	P		. /	70			w	
Locati		011	R	K_	C17		0		,
Kind of	Bldg.	Kes	1				Vark	A	ue,
Class	7-		Ty	pe 1 2 3	Cost \$ _		6/10		x 74 9
Stories	Dimens	sions	S	q. Ft.	Factor		Totals	1_	Totals
_/	x	x	7	52		8	5800	\$	
2	x	x	3	64					
	x	x		/					
Att. Gar	-С.Р	_x F	lr	Walls.	Cl				
	Des	scription o					Additions		Additions
Foundatio	on—Stone .		Conc		Sills	_			
Ext. Wall	s	F-RO	ew	و	~1				
	-90				I has				
	Small				ge J				
	all				A A CONTRACTOR				
	Front			9.	2° 2 2	50	230		
						- 1			
	Wall and Company		400		m sale control				
							-		
	Entry								
	nt. — 1/4 1/4					0	60		-10-12-3/10-2
Bsmt. Gar		3 72 73 7	1		1001	-			
	Apt	Rms		Fin R	ne				
	ns Fin			Unfin			-		
11000 1000		/_							
Plumbing	Basin _ Wtr. Sf	S	ink Shr.	St	oilet		550		
	re H.A.	FA_	/HV	Stkr	Elec	4	329		1-574
	Gas					-		H	-
	- Full _					-			The same parties as
	r1					-	-	\vdash	
	-			Oth	er				
	_					-	-		+
	s					+	-	H	
	h-Wood I					-			
Awnings -	- Metal _		F	liberglass		+	Series Control of the		
		- The second				-		\vdash	
						-			
			_		***************************************	-		-	
Total Addit	tions						1169		
Year Built	1704	Avg. 1.		Replacer	ment Cost		6964		
		Age 2.		Obsolesc	ence				
inf. by	Owner Te Neighbor -	nant		Adj. Bld	l. Value				***************************************
T. C.	Neighbor -	Record -	Est.	Conv. Fa	ictor		x.47		
				Cost—194	The second second second second				
		Deprecia	tion (Column	2 3 4 5 6	3			
		1940 Base	e Cost	, Less De	preciation				
Total Value	e from reve				7 + Shed	Col	275		
		0		/	ding Value				
Annraised	0_/0	0-21			8 By 15	- 3	' JAN	11	1969
	®				_ By	U	2/111	7	325



RESIDENTIAL OUT BUILDINGS	Age	Size	Area	Fac- tor	Cost	Conv. Fac.	Adj. Cost	Depr. Value
Shed	35	7 ×15	105	501	53°	3/47	25%	13
\mathcal{A}		x				.47	- 454	
Thed	35	6 x17	102	509	51	3/47	25%	13
		×				.47		
		x				.47		
		x				.47		
Size x Age				otal	x 47 %			266
REMARKS							-1-	
		U W						
-	Marian Pon	Complement of					in in	
TC-74 REV. 61 STATE OF UTAH - STATE TAX COM	uleelo.							



/	
Property Type:	

Itah State Historical Society

Historic Preservation Research Office

Site	No	
OHU	DOM:	16 May Market 1997 1997 1997 1997 1997 1997 1997 199

Structure/Site Information Form

DENTIFICATION 1

Street Address:

1049 Park

UTM:

12 457700 4499780

В.

Name of Structure:

Park City, Summit County, Utah Nathaniel L. Houston House

Т.

S.

Present Owner:

Gary and Sue Boyle

Owner Address:

2011 Blacksmith Road, Pinebrook, Park City, Utah

Year Built (Tax Record):

Effective Age:

Tax#: SA 35

Legal Description

Kind of Building:

North 5 feet of Lot 12, all of Lots 13 and 21 Block 4,

Snyder's Addition to Park City Survey.

Less than one acre.

TATUSTUSE TO

Original Owner: Nathaniel L. Houston

Construction Date: c.1895

Demolition Date:

Original Use:

Residence

Present Use:

Building Condition:

Integrity:

Preliminary Evaluation:

Final Register Status:

☐ Excellent € Good

I Site

Unaltered

⊆ Significant

Not of the

National Landmark __ District

Multi-Resource

Deteriorated

Ruins Minc. Alterations □ Contributory Historic Period National Register C State Register

_ Thematic

Major Attendions

1983

Not Contributory

Photography:

Date of Slides:

Slide No.:

Date of Photographs: 1983 Views: ☐ Front ☐ Side ☐ Rear ☐ Other Photo No.:

SOCUMENTATION S

Research Sources:

C-Sanborn Maps

~ Newspapers

☐ U of U Library

Utah State Historical Society

BYU Library

Plat Records/Map E Tax Card & Photo

52' Abstract of Title

City Directories Biographical Encyclopedias

Personal Interviews

Building Permit

P Obiturary Index

I LDS Church Archives

□ U\$U Library

□ Sewer Permit

P County & City Histories

Views: I Front I Side I Rear I Other

I LDS Genealogical Society

SLC Library Vother Census Records

Bibliographical References (cooks, articles, records, interviews, old photographs and maps, etc.):

Boyle, Marjorie Brierly. Telephone interview, March 23, 1984, Park City, Utah.

1900 Census Records. Summit County, Park City Precinct.

Salt Lake Tribune. November 17, 1957, p. C-11. John Brierly obituary.

Street Address: Adam adam

Architect/Builder:

unknown

Building Materials:

wood

Building Type/Style:

Two Story Hall and Parlor House

Description of physical appearance & significant architectural features: (Include additions, alterations, ancillary structures, and landscaping if applicable)

This house is a two story frame hall and parlor house with a gable roof formed by having a second story added to a one story hall and parlor house. When the second story was added, the rear roof section was extended over a shed extension, so that the roof resembles a saltbox roof type. It is impossible to detect the line of juncture between the two stories, and the drop siding and openings of the second story are well matched with those elements of the original section. The arrangement of openings on the facade is symmetrical. A door is centered between two broad single pane windows with leaded glass transoms on the first floor, and pairs of double hung second story windows are centered over the first floor windows. There is a hip roof porch over the door and windows. The pediment that projects from the center of the porch roof is a recent addition, but that type of decorative feature was commonly used on late nineteenth and early twentieth century porches, and therefore is an unobtrusive alteration. There are two small shed extensions on the north side of the building, both of which are either original or are in-period additions. They complement the building both in materials and scale. In-period rear extensions are part of Park City's architectural vocabulary. Although in many cases an extension represents a major alteration of the original house, it usually contributes to the significance of a house because (See continuation sheet)

Statement of Historical Significance:

Construction Date: c. 1895

Built c. 1895, the Nathaniel L. Houston at 1049 Park is architecturally significant as one of three well preserved extant buildings which document the method of expanding a small mining town cottage by adding a full second story to an existing hall and parlor house. The addition of a shed extension to the rear of a house or a cross-wing to one end of a hall and parlor house were the preferred methods of expanding Park City's tiny houses. Because there are only three examples of houses that were expanded by the addition of a second story, it is likely that this type of expansion may have been more difficult to do, and was therefore less popular. All three houses were originally one story residences. This house is one of two that were changed to two story residences with gable roofs typical of hall and parlor houses. A flat roof second story was added to the top of the third house, giving it the appearance of a commercial building.

Nathaniel L. Houston, who bought this property in 1890, mortgaged it for \$500 in 1895, probably to finance the construction of the original one-story section of this house. Houston, a bachelor, owned other property in town and may have rented out this house. Sanborn Insurance Maps indicate that this house was built sometime between 1889 and 1900. Houston sold this house in 1896 to Albert Holindrake, who lived here for a number of years with his family. Holindrake was a native of Utah (b. 1865) and a miner.

John Brierly, who bought this house in the early 1900s, lived here for many years and the house has remained in the Brierly family to the present. John Brierly was born in England in 1884, and came to Park City at an unknown date. The property records are unclear, but John may have purchased this house soon after his 1906 marriage to Josie Crittenden. The second story of (See continuation sheet)


S moton


1049 Park Description continued:


it documents the most common and acceptable method of expansion of the small Park City house. This house no longer maintains its integrity as a one story hall and parlor house. It does, however, maintain its integrity as a hall and parlor house that was expanded to a two story version of the type, thereby documenting one of several solutions for expanding a small Park City house. There are only three extant examples in Park City of this method of expansion. The other two houses that were similarly altered are 125 and 150 Main.

History continued:


the house was added on sometime between 1900 and 1907, according to the Sanborn Insurance Maps, so it is possible that Brierly was responsible for that. Brierly worked for the Park City Consolidated Mines for 34 years, and served on the city's volunteer fire department.
















July 18, 2013

Kevin Horn PO Box 386 Bountiful, UT 84011

NOTICE OF PLANNING STAFF ADMINISTRATIVE ACTION

Project Address:

1049 Park Avenue

Project Description:

Restoration of landmark structure and new addition

Date of Action:

July 18, 2013

Project Number:

PL-13-01816

Summary of Staff Action

Staff reviewed this project for compliance with the Historic District Design Guidelines, specifically with 1) Universal Guidelines for Historic Sites (#1 through 10) and 2) Specific Guidelines: A. Site Design; B. Primary Structures; C. Park Areas, Detached Garages, and Driveways; and D. Additions to Historic Structures. Staff found that as conditioned the proposed restoration and new addition will comply with applicable Guidelines. This letter serves as the final action letter and approval for the proposed design for 1049 Park Avenue, as redlined subject to the following Findings of Fact, Conclusions of Law, and Conditions of Approval:

Findings of Fact

- 1. The property is located at 1049 Park Avenue.
- 2. The property is located in the Historic Residential (HR-1) District, and is subject to all requirements of the Park City Land Management Code (LMC) and the 2009 updates to the Park City Design Guidelines for Historic Districts and Historic Sites.
- 3. The lot contains an existing historic "landmark" house.
- 4. The area of the lot is 2,250 square feet. The minimum lot size in the HR-1 zoning district is 1,875 square feet.
- 5. Maximum footprint within the HR-1 District is 1,201 square feet. The landmark house and its new addition will have a footprint of 1,066 square feet.
- 6. The neighborhood is characterized by a mix of single family historic homes, single family non-historic homes, and multi-family homes.
- 7. The lot has street frontage on Park Avenue, a public right-of-way.
- 8. Per LMC 15-2.2-4, Historic Structures that do not comply with Building Setbacks, Off-Street parking, and driveway location standards are valid Complying Structures. The

- existing historic structure encroaches over the south property line and a non-historic one-story addition does not meet the current side yard setbacks along the north property line. No on-site parking is currently available.
- 9. A conditional easement was recorded with the county on May 3, 2004 for the maintenance of the encroaching historic structure over the neighboring property along the south property line. This easement runs with the land.
- 10. The historic structure will be elevated twenty-four inches (24") in order to pour a new basement foundation to follow the footprint of the existing structure and new addition. Per Design Guideline B.3.2, the basement foundation will not significantly diminish the original placement, orientation, and grade of the historic building. No more than two feet (2') of the new foundation will be visible above the finished grade on the primary and secondary facades.
- 11. The proposed addition complies with the setbacks outlined in LMC 15-2.2-3 Lot and Site Requirements: three foot (3') side yard setbacks on the north and south, a ten foot (10') front (east) yard setback, and a ten foot (10') rear (west) yard setback.
- 12. Besides complying with the Historic District Design Guidelines, the proposed architectural design also meets the requirements of 15-5-5 of the LMC.
- 13. The proposed design complies with Universal Design Guideline #1, as the site will be used as it was historically. The structure will continue to be a single-family home.
- 14. The proposed design complies with Universal Design Guideline #2 as changes to a site or building that have acquired historic significance in their own right will be retained and preserved. It was determined that although the one-story non-historic structure was constructed prior to 1940 and is over (50) years old, it does not meet the criteria of significance outlined in in LMC 15-11-10(A)(1)(C) in that it was not constructed in an era that has made a significant contribution to the broad patterns of our history; the lives of persons of significant in the history of the community, state, region, or nation; or the distinctive characteristics of type, period, or method of construction or the work of a notable architect or master craftsman.
- 15. The proposed design complies with Universal Design Guideline #3 in that the historic exterior features of the building will be retained and preserved.
- 16. The proposed design complies with Universal Design Guideline #4 as distinctive materials, components, finishes, and examples of craftsmanship should be retained and preserved. The owners will reproduce missing historic elements, such as the original porch, that are original to the building, but have been removed. The existing porch appears to have been rebuilt sometime after the period of significance. In order to elevate the historic structure to pour the basement foundation, the existing porch will be demolished. A new porch will be rebuilt to match the porch seen in the 1930s tax photograph.
- 17. The proposed design complies with Universal Design Guideline #5 as deteriorated or damaged historic features and elements will be repaired rather than replaced.
- 18. The proposed design complies with Universal Design Guideline #9 as new additions, exterior alterations, or related new construction will not destroy historic materials, features, and spatial relationships that characterize the site or building.
- 19. The proposed design complies with Universal Design Guideline #10 as the new addition and related new construction will be taken in such a manner that, if removed in the future, the essential form and integrity of the historic property and its environment can be restored.

- 20. Per Design Guideline A.5.3, the new parking pad will not significantly alter the historic character of the site by substantially changing the proportion of built of paved area to open space. The applicant proposes to construct a ten foot (10') by sixteen foot (16') concrete parking pad on the northern half of the front yard.
- 21. Per Design Guideline, A.3.2, historic fences may be reconstructed based on photographic evidence. The reconstruction shall match the original in design, color, texture, and material. The applicant will be reconstructing a new wire fence that is consistent with the fence seen in the 1930s tax photograph.
- 22. Per Design Guideline B.2.5, if historic materials cannot be repaired, they should be replaced with materials that match the original in all respects: scale, dimension, texture, profile, material, and finish. According to the applicant's preservation plan, the existing exterior trim will be restored as much as possible. In areas where the trim had deteriorated beyond repair, it will be replaced in-kind. The original wood siding on the historic structure will be retained and restored, as well.
- 23. Per Design Guideline B.4.1, historic door openings, doors, and door surrounds will be maintained. According to the applicant's preservation plan, the historic doors will be painted and stained.
- 24. Per Design Guideline B.5.1, the historic window openings, windows, and window surrounds will be maintained. According to the applicant's preservation plan, the historic windows will be refurbished to accommodate insulated glass. The new insulated glass will provide greater energy efficiency, but not alter the profile of the window from the exterior.
- 25. Per Design Guideline D.1.2, the addition will be visually subordinate to historic buildings when viewed from the primary public right-of-way. The roof of the rear second story addition measures twenty-seven feet (27') in height. Though this roofline is one foot six inches (1'6") higher than the historic roofline, it will not be visible from the Park Avenue right-of-way.
- 26. Per Design Guideline D.1.3, the new addition will not obscure or contribute significantly to the loss of historic materials. The proposed addition is at the rear of the property. A non-historic one-story addition will be retained; however, the new addition will be constructed on top of this. In accordance with Design Guideline D.1.4, a transitional element was added on the second floor in order to provide a clear transition between the old and the new.
- 27. Per Design Guideline D.2.1, the addition complements the visual and physical qualities of the historic building. The mass and scale of the new addition are similar to the historic structure, incorporating simple building forms, unadorned materials, and restrained ornamentation.
- 28. Per Design Guideline D.2.2, building components and materials used on additions should be similar in scale and size to those found on the original building. The new addition will feature board and batten vertical siding. Asphalt roofing will cover the historic structure and the new addition.
- 29. Per Design Guideline D.2.3, window shapes, patterns and proportions found on the historic building should be reflected in the new addition. New windows will mimic the size and glazing pattern of those found on the historic structure. Similarly, sliding French doors on the south elevation mimic the historic character of the historic structure.

- 30. Exterior lighting is not approved as part of this review and will be required at the time of building permit review.
- 31. On June 12, 2013, the first mailing (fourteen day notice) was sent to all property owners within 100 feet based on the list of property owners provided by the applicant.
- 32. On July 18, 2013, a ten-day notice was sent to all property owners within 100 feet based on the list of property owners provided by the applicant.
- 33. The final ten-day appeal period of this approval will expire on July 28, 2013.

Conclusion of Law

- 1. The proposal complies with the 2009 Park City Design Guidelines for Historic Districts and Historic Sites as conditioned.
- 2. The proposed building meets the applicable Historic District Design Guidelines for Historic Sites as well as applicable Universal Design Guidelines.
- 3. The proposal complies with the Land Management Code requirements pursuant to the HR-1 District.

Conditions of Approval

- Receipt and approval of a Construction Mitigation Plan (CMP) by the Building
 Department is a condition precedent to the issuance of any building permit. The CMP
 shall consider and mitigate impacts to the existing historic structure, adjacent
 structures, and existing infrastructure/streets from the construction. All anticipated
 road closures shall be described and permitted in advance by the Building
 Department.
- 2. Final building plans and construction details shall reflect substantial compliance with the drawings stamped in on July 17, 2013, redlined and approved by the Planning Department on July 18, 2013. Any changes, modifications, or deviations from the approved design shall be reviewed and approved by the Planning Director prior to construction. Any changes, modifications, or deviations from the approved design that have not been approved by the Planning and Building Departments may result in a stop work order.
- 3. The designer and/or applicant shall be responsible for coordinating the approved architectural drawings/documents with the approved construction drawings/documents. The overall aesthetics of the approved architectural drawings/documents shall take precedence. Any discrepancies found among these documents that would cause a change in appearance to the approved architectural drawings/documents shall be reviewed and approved prior to construction. Any changes, modifications, or deviations from the approved design that have not been approved by the Planning and Building Departments may result in a stop work order.
- 4. All standard conditions of approval shall apply (see attached).
- 5. If a building permit has not been obtained by July 18, 2014, this HDDR approval will expire, unless an extension is requested prior to the expiration date and granted by the Planning Department.
- 6. Any area disturbed during construction surround the proposed work shall be brought back to its original state prior to issuance of a Certificate of Occupancy.
- 7. Exterior lighting is not approved at this time. Lighting shall be approved with the Building Permit, and cut sheets and locations shall be submitted to the Planning

- Department for review and approval prior to installation. All exterior lighting shall meet Park City's lighting ordinance and be downward directed and shielded.
- 8. All exterior wood siding shall either be painted or stained with a solid color, and when possible, a low-VOC (volatile organic compound) paint and finish should be used.
- 9. A final landscape and irrigation plan must be submitted with the Building Permit application. This landscape plan shall incorporate landscaping so that the off-street parking area and associated vehicles should be visually buffered from adjacent properties and the primary public right-of-way.
- 10. The Historic Preservation Plan must be approved by the Planning Director and the Chief Building Official, or their designees.
- 11. The applicant must provide the City with a financial Guarantee to ensure compliance with the conditions and terms of the Historic Preservation Plan.
- 12. The City Engineer shall review and approval all appropriate grading, utility installation, public improvements, drainage plans, and flood plain issues, for compliance with City and Federal standards, is a condition precedent to building permit issuance.
- 13. All electrical service equipment and sub-panels and all mechanical equipment, except those owned and maintained by public utility companies, shall be painted to match the surrounding wall color or painted and screened to blend with the surrounding natural terrain.

All approvals are subject to all of the notes as indicated on the drawings. If you have any questions about this approval, please do not hesitate to contact me. I can be reached at (435) 615-5067, or via e-mail at anya.grahn@parkcity.org.

Sincerely,

Anya E. Grahn

Historic Preservation Planner

anya E. Frahm

PARK CITY MUNICIPAL CORPORATION STANDARD PROJECT CONDITIONS

- 1. The applicant is responsible for compliance with all conditions of approval.
- 2. The proposed project is approved as indicated on the final approved plans, except as modified by additional conditions imposed by the Planning Commission at the time of the hearing. The proposed project shall be in accordance with all adopted codes and ordinances; including, but not necessarily limited to: the Land Management Code (including Chapter 5, Architectural Review); International Building, Fire and related Codes (including ADA compliance); the Park City Design Standards. Construction Specifications, and Standard Drawings (including any required snow storage easements); and any other standards and regulations adopted by the City Engineer and all boards, commissions, agencies, and officials of the City of Park City.
- 3. A building permit shall be secured for any new construction or modifications to structures, including interior modifications, authorized by this permit.
- 4. All construction shall be completed according to the approved plans on which building permits are issued. Approved plans include all site improvements shown on the approved site plan. Site improvements shall include all roads, sidewalks, curbs, gutters, drains, drainage works, grading, walls, landscaping, lighting, planting, paving, paths, trails, public necessity signs (such as required stop signs), and similar improvements, as shown on the set of plans on which final approval and building permits are based.
- 5. All modifications to plans as specified by conditions of approval and all final design details, such as materials, colors, windows, doors, trim dimensions, and exterior lighting shall be submitted to and approved by the Planning Department, Planning Commission, or Historic Preservation Board prior to issuance of any building permits. Any modifications to approved plans after the issuance of a building permit must be specifically requested and approved by the Planning Department, Planning Commission and/or Historic Preservation Board in writing prior to execution.
- 6. Final grading, drainage, utility, erosion control and re-vegetation plans shall be reviewed and approved by the City Engineer prior to commencing construction. Limits of disturbance boundaries and fencing shall be reviewed and approved by the Planning, Building, and Engineering Departments. Limits of disturbance fencing shall be installed, inspected, and approved prior to building permit issuance.
- 7. An existing conditions survey identifying existing grade shall be conducted by the applicant and submitted to the Planning and Building Departments prior to issuance of a footing and foundation permit. This survey shall be used to assist the Planning Department in determining existing grade for measurement of building heights, as defined by the Land Management Code.
- 8. A Construction Mitigation Plan (CMP), submitted to and approved by the Planning, Building, and Engineering Departments, is required prior to any construction. A CMP shall address the following, including but not necessarily limited to: construction staging, phasing, storage of materials, circulation, parking, lights, signs, dust, noise, hours of operation, re-vegetation of disturbed areas, service and delivery, trash pick-up, re-use of construction materials, and disposal of excavated materials. Construction staging areas shall be clearly defined and placed so as to minimize site disturbance. The CMP shall include a landscape plan for re-vegetation of all areas disturbed during construction, including but not limited to: identification of existing vegetation and replacement of significant vegetation or trees removed during construction.
- 9. Any removal of existing building materials or features on historic buildings shall be approved and coordinated by the Planning Department according to the LMC, prior to removal.
- 10. The applicant and/or contractor shall field verify all existing conditions on historic buildings and match

- replacement elements and materials according to the approved plans. Any discrepancies found between approved plans, replacement features and existing elements must be reported to the Planning Department for further direction, prior to construction.
- 11. Final landscape plans, when required, shall be reviewed and approved by the Planning Department prior to issuance of building permits. Landscaping shall be completely installed prior to occupancy, or an acceptable guarantee, in accordance with the <u>Land Management Code</u>, shall be posted in lieu thereof. A landscaping agreement or covenant may be required to ensure landscaping is maintained as per the approved plans.
- 12. All proposed public improvements, such as streets, curb and gutter, sidewalks, utilities, lighting, trails, etc. are subject to review and approval by the City Engineer in accordance with current Park City Design Standards, Construction Specifications and Standard Drawings. All improvements shall be installed or sufficient guarantees, as determined by the City Engineer, posted prior to occupancy.
- 13. The Snyderville Basin Water Reclamation District shall review and approve the sewer plans, prior to issuance of any building plans. A Line Extension Agreement with the Snyderville Basin Water Reclamation District shall be signed and executed prior to building permit issuance. Evidence of compliance with the District's fee requirements shall be presented at the time of building permit issuance.
- 14. The planning and infrastructure review and approval are transferable with the title to the underlying property so that an approved project may be conveyed or assigned by the applicant to others without losing the approval. The permit cannot be transferred off the site on which the approval was granted.
- 15. When applicable, access on state highways shall be reviewed and approved by the State Highway Permits Officer. This does not imply that project access locations can be changed without Planning Commission approval.
- 16. Vesting of all permits and approvals terminates upon the expiration of the approval as defined in the Land Management Code, or upon termination of the permit.
- 17. No signs, permanent or temporary, may be constructed on a site or building without a sign permit, approved by the Planning and Building Departments. All multi-tenant buildings require an approved Master Sign Plan prior to submitting individual sign permits.
- 18. All exterior lights must be in conformance with the applicable Lighting section of the Land Management Code. Prior to purchase and installation, it is recommended that exterior lights be reviewed by the Planning Department.

April 2007



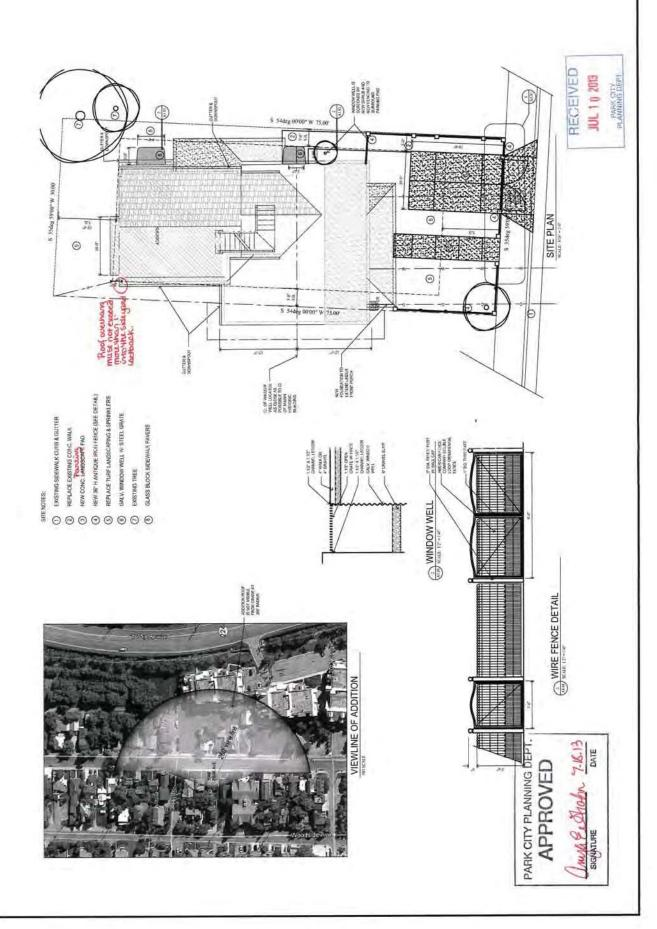
TO SERVICE THE STATE OF SERVICE THE SERVICE THE SERVICE THREE SERVICE THE SERVICE THREE SERVICE THRE

ADDRESS OITY, STATE

HORAPARTNERS

| RESTORATION & ADDITION
| PARK CITY, UTAH 840660
| ONE SEATOR OFFE | CAPPER CITY (ATA 840660)
| ONE SEATOR OFFE | CAPPER CITY (ATA 840660)
| ONE SEATOR OFFE | CAPPER CITY (ATA 840660)
| ONE SEATOR OFFE | CAPPER CITY (ATA 840660)
| ONE SEATOR OFFE | CAPPER CITY (ATA 840660)
| ONE SEATOR OFFE | CAPPER CITY (ATA 840660)
| ONE SEATOR OFFE | CAPPER CITY (ATA 840660)
| ONE SEATOR OFFE | CAPPER CITY (ATA 840660)
| ONE SEATOR OFFE | CAPPER CITY (ATA 840660)
| ONE SEATOR OFFE | CAPPER CITY (ATA 840660)
| ONE SEATOR OFFE | CAPPER CITY (ATA 840660)
| ONE SEATOR OFFE | CAPPER CITY (ATA 840660)
| ONE SEATOR OFFE | CAPPER CITY (ATA 840660)
| ONE SEATOR OFFE | CAPPER CITY (ATA 840660)
| ONE SEATOR OFFE | CAPPER CITY (ATA 840660)
| ONE SEATOR OFFE | CAPPER CITY (ATA 840660)
| ONE SEATOR OFFE | CAPPER CITY (ATA 840660)
| ONE SEATOR OFFE | CAPPER CITY (ATA 840660)
| ONE SEATOR OFFE | CAPPER CITY (ATA 840660)
| ONE SEATOR OFFE | CAPPER CITY (ATA 840660)
| ONE SEATOR OFFE | CAPPER CITY (ATA 840660)
| ONE SEATOR OFFE | CAPPER CITY (ATA 840660)
| ONE SEATOR OFFE | CAPPER CITY (ATA 840660)
| ONE SEATOR OFFE | CAPPER CITY (ATA 840660)
| ONE SEATOR OFFE | CAPPER CITY (ATA 840660)
| ONE SEATOR OFFE | CAPPER CITY (ATA 840660)
| ONE SEATOR OFFE | CAPPER CITY (ATA 840660)
| ONE SEATOR OFFE | CAPPER CITY (ATA 840660)
| ONE SEATOR OFFE | CAPPER CITY (ATA 840660)
| ONE SEATOR OFFE | CAPPER CITY (ATA 840660)
| ONE SEATOR OFFE | CAPPER CITY (ATA 840660)
| ONE SEATOR OFFE | CAPPER CITY (ATA 840660)
| ONE SEATOR OFFE | CAPPER CITY (ATA 840660)
| ONE SEATOR OFFE | CAPPER CITY (ATA 840660)
| ONE SEATOR OFFE | CAPPER CITY (ATA 840660)
| ONE SEATOR OFFE | CAPPER CITY (ATA 840660)
| ONE SEATOR OFFE | CAPPER CITY (ATA 840660)
| ONE SEATOR OFFE | CAPPER CITY (ATA 840660)
| ONE SEATOR OFFE | CAPPER CITY (ATA 840660)
| ONE SEATOR OFFE | CAPPER CITY (ATA 840660)
| ONE SEATOR OFFE | CAPPER CITY (ATA 840660)
| ONE SEATOR OFFE | CAPPER CITY (ATA 840660)
| ONE SEATOR OFFE | CAPPER CITY (ATA 840660)
| ONE SEATOR OFFE | CAPPER CITY (ATA 840660)
| ONE SEATOR OFF


SITE PLAN A1.01



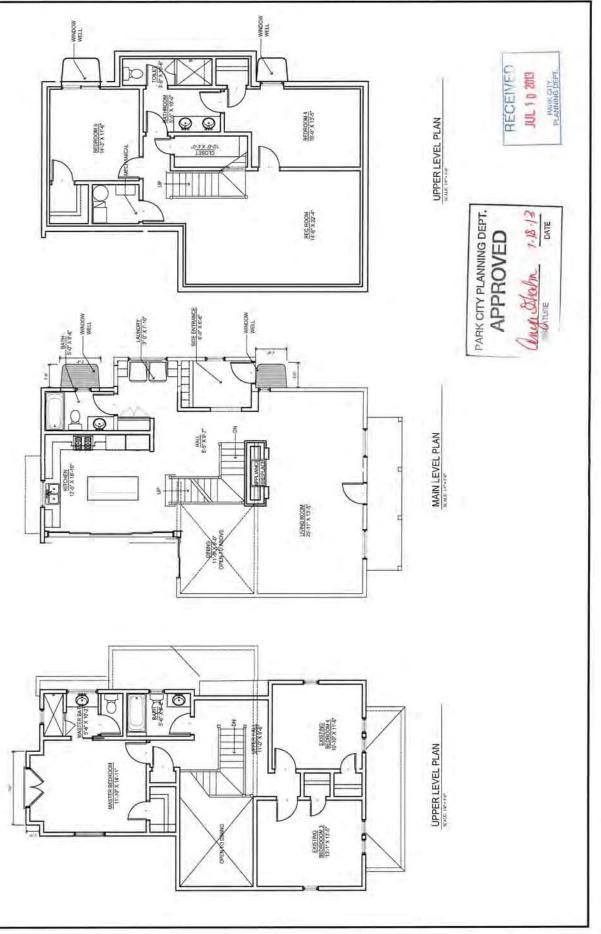




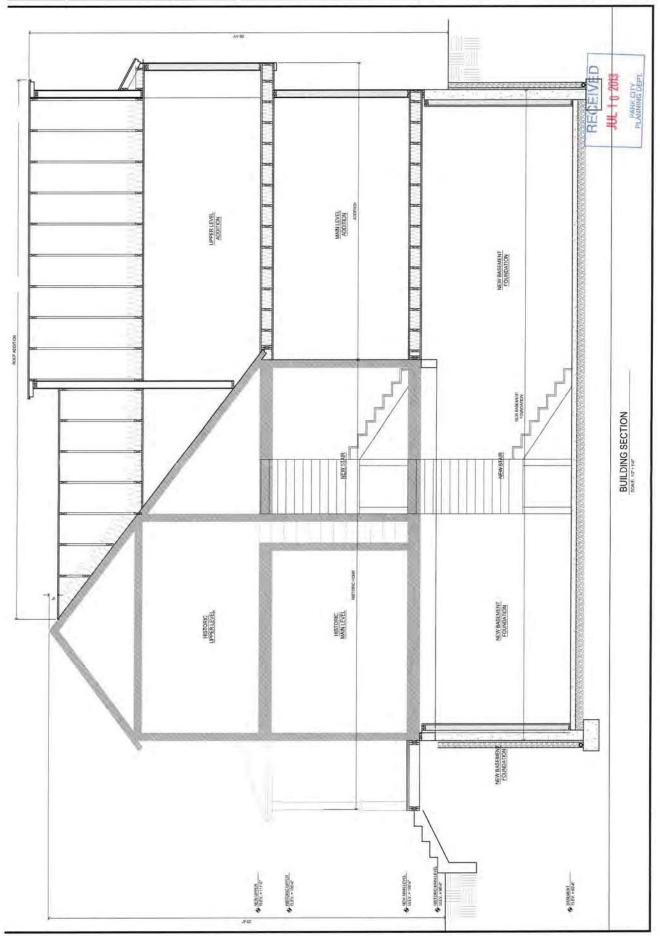















PARK CITY MUNICIPAL CORPORATION PLANNING DEPARTMENT 445 MARSAC AVE ° PO BOX 1480 PARK CITY, UT 84060 (435) 615-5060



(08-09)

PHYSICAL CONDITION REPORT

For use with the Historic District/Site Design Review Application

PROJECT PLAN	V	APF	E RECE	The state of the s	-01814
PROJECT INFO	ORMATION ONO BYES: BLANDMARK LO49 PARK WE JUAN PARK WE	SIGNIFICA		DISTRICT:	5000 S 5000 S 500
TAX ID #: SUBDIVISION: SURVEY:	SA-35 SHYDERS ADDITION	LOT#: _	13	BLOCK #:_	or or 4
CONTACT INF NAME: PHONE #; EMAIL:	ORMATION KEVIN HORN BUI-232-9373 KEVINGHORNANDPARTN	FAX#:	_&-	299-1111	

Instructions for Completing the PHYSICAL CONDITION REPORT

The purpose of the PHYSICAL CONDITION REPORT is to document the existing conditions of the site, its buildings and structures. All sites, historic or otherwise, that are the subject of a Historic District/Site Design Review application are required to complete a PHYSICAL CONDITION REPORT. This form should be completed and submitted to the Planning Department prior to your Pre-Application Conference.

WRITTEN DESCRIPTION

The features listed below, If extant on your site, must be described in full. If the scope of your project is limited (window replacement, porch rehabilitation, etc.) describe only those elements directly impacted by your proposal and write "not applicable" In other sections. Descriptions should be concise and detailed and should include materials, dimensions, present condition, and approximate date (if known). If your descriptions require additional space, please attach a continuation sheet OR you may create a separate document by restating each numbered Item followed by your full response. Documentation from a licensed professional must be submitted to support claims regarding severely deteriorated or defective conditions.

PHOTOGRAPHS

Digital photographs must be included with this report. Specifications and a template for organizing and labeling photographs are provided on the last page of this report.

If you have questions regarding the requirements for completing the PHYSICAL CONDITION REPORT, please contact a member of the Park City Planning Staff at (435) 615-5060. MAY 2 9 2013

1

PARK CITY PLANNING DEP

Shierefatures

A.1. TOPOGRAPHY - Describe the topography of the site, including any unusual conditions. Describe the existing feature(s) and condition:

FLAT, CAIGINOUS CONTRUCTED OVER ADJACENT PROPERTY LINE, SEE ENSIMENT ATTACHED

A.2. LANDSCAPING - Describe the natural and/or planted materials, paths, decks, patlos or other elements that are part of the existing landscaping scheme, including approximate dates.

Describe existing feature(s) and condition:

LAWN, CONTRETTS FONTRY WOLK W/CRACKS AND WEER,
'GRAVEL SIDE YERD ON NORTH, LO TREES OR SHRUBS ON PROPERTY.
PATCH OF PAVERS IN REDRY YARD

(PHOTO PAGE 122)

A.3. RETAINING WALL(S) - Describe any functional or decorative walls on the site, including approximate dates of construction.

Describe the existing feature(s) and condition:

LIONE

A.4. EXTERIOR STEPS - Describe any exterior steps on the property including location, dimensions, materials, and approximate dates of construction.

Describe the existing feature(s) and condition:

LONE

A.5. FENCE(S) - Describe any fences on the property including location, dimensions, materials, and approximate dates of construction.

Describe the existing feature(s) and condition:

PARTIAL REAR FENCES MADE OF WHITE VINYL WY LATTICES BAND ON TOP.

(PHOE BGE 3)

A.6. OTHER SITE FEATURES (SPECIFY):

Describe the existing feature(s) and condition:

MAINDBUILDING

B.1. ROOF - Describe the existing roof materials, roof framing, pitch and elements such as skylights, vents or chimneys along with the approximate dates of the features.

Describe the existing feature(s) and condition:

ASPHOLT ROOF SHINGLES ON ±9:12 PITCH, ROOFIS IN DISCHTING CONDITION, TIN FURNACE FLUE.

MOICHTHE OF WITER PENETRATION.

(PHOTO PAGE 4)

B.2. EXTERIOR WALL - PRIMARY FAÇADE - Describe the exterior facade including materials, dimensions, finishes and approximate dates of construction.

Describe the existing feature(s) and condition:

2'-STORY PROME "HALE PARLOR" HOUSE, DUTCH LAP DEOP SIDING WITH POINTED FINISH. IX4 TRIM, IX4 CORNER BOORDS, ZX SILL W/IX4 APRON, WOOD DOUBLE HUNG WINDOWS & POTUPE WINDOWS W/ LEAD GLASS TRANSOM, STILLE + RAIL WOOD FOTON DOOR MITH '1/2 LITTE AND TRANSOME, PORCH W '6X6 COLUMNS W/ BASE AND CAPITAL TRIM. NON-PISTORIC GINGSPARSON CORNER GORBLES ADDED IN 1980'S OR 1990'S, FRONT PORCH WAS RECONSTRUCTED AFTER: 1950, THIS NEW POINCH WAS APPOINT OF THE POINCE OF THE POIN

36" WARROWER AND A CENTER GABLE WAS ADDED.

(PHOTO PAGE 5)

B.3. EXTERIOR WALL - SECONDARY FAÇADE 1 - Describe the exterior facade including materials, dimensions, finishes and approximate dates of construction.

Describe the existing feature(s) and condition:

MORTH FOCKOR IN CLUDED REAR SERVER PORCH THAT WAS BNCLOSE AND INCLUSES A BOUBLY HUNG MINDOW INSTRUMED SIDEWAYS, SIDE ENTRY WITH NEWER DOOR WITH UNCHARACTERISTIC 9-LATE WINDOW,

(PHOTO PAGES 6)

B.4. EXTERIOR WALL - SECONDARY FAÇADE 2 - Describe the exterior facade including materials, dimensions, finishes and approximate dates of construction.

Describe the existing feature(s) and condition:

SOUTH FINCADE HAS ONLY I UPPER WILLDOW - EXISTING WOOD DOUBLE HUNCH SOME MIS-ALIGNED SIDING PATCHES, BLEVATION SHOWS A SLIGHT ROOF PITCH BREAK TO APPROX 81/2:12 (PHOTO PACE 6)

B.5. EXTERIOR WALL - REAR FAÇADE - Describe the exterior facade including materials, dimensions, finishes and approximate dates of construction.

Describe the existing feature(s) and condition:

FORF FREADS IS SIMILAR IN CONSTRUETION FINISHES TXCEPT FOR MODERN REPORTED TIN PANELS, A REAR DOOMS REPLACED WITH A MINDOW AND PANTED TIM INFILL BELOW AND 'A SECOND CONTEMPORARY ALLMINUM SLIDER WINDOW WITH MILL FINISH DOPENES TO REPLACE AN EXISTING, OPENING.

A CONCRATE BUKHBAD CELLER ACCESS EX1875.

B.6. FOUNDATION - Describe the existing foundation noting the current materials, evidence of previous upgrades as well as evidence and probable cause of failure or deterioration and approximate dates of construction.

Describe the existing feature(s) and condition:

PARK ONY HISTORIC IMMENTORY AND POX CARDS INDICATE AD FOUNDERIND BUT PARTIAL TEXPOSED CONDRETTS BYISTS IN SOME LOCATIONS AND A CONCRETTE BULK HEND PARTIAL CIPLLER ACCESS TO A PARTIAL CELLER AREA.

(PHOTOPAGE 8)

B.7. PORCH(ES) - Describe the current porch(es) including materials, finishes, dimensions, evidence of changes and the approximate date of construction.

Describe the existing feature(s) and condition:

TRONG PORCH MAS RECONSTRUCTED AFTER 1950 (SEE B.2) IN, SIDE SEPANCE PORCH HOS BEEN ENCLOSE FACING REOR.

(PHOTO PAGE 9)

B.8. DORMER(S) / BAY(S) - Describe any projecting dormers or bays noting the location, materials, finishes, dimensions and approximate date of construction.

Describe the existing feature(s) and condition:

NORTH SIDE HOS EXISTING BUMPED OUT ENTRUNCE WITH BOOK PACING FRONT AND REVER AND A DOUBLE HUNG WINDOW. THE REAR OF THE BUMP OUT HAD A SERVICE PORCH THAT WAS LATER ENCLOSED WITH "MAKE SHIFT" MATERIALS.

B.9. ADDITION(S) - Describe any additions to the original building in a chronological order of development (if known) and include information on the construction methods, materials, finishes, dimensions, condition and approximate dates of each addition. For Historic Sites, this description should correspond to the measured as-built drawings of the buildings/structures.

Describe the existing feature(s) and condition:

THE HISTORIC SITE INVENTION STATES THAT THE ORIGINAL INSTANCE WAS EXPANDED WITH & STECOND STOPPY AND A 1-STORY REPORT ADDITION BETWEEN 1900 MW 1907.

B.10. MECHANICAL SYSTEM

Describe the existing mechanical system and condition:

MGBO FORCED AIR FURNACE IS LOCATED IN CELLER.
SOME ADDITIONAL PORTABLE ELECTRIC HEATERS ARE USED

B.11. ELECTRICAL SYSTEM

Describe the existing electrical system and condition:

ELECTRICAL SERVICE EMER THROUGH MOST IN REAR. A BLECKER-PANSU SERVES AGED IN WALL WEING WITH OUT A GROWING SYSTEM.

B.12. STRUCTURAL SYSTEM

Describe the existing structural system, including the foundation, floors, walls, and roof structure. Park City will allow very <u>limited</u> and <u>non-structural</u> disassembly of a structure to investigate these conditions.

Describe the existing structural system and condition:

WOCD FROME CONSTRUCTION ON PARTIAL TO NO FOUNDATIONS.
PROTIONS OF FOUNDATION REPORTS ARE CRUMBLING. FOR PETOT IS
SACGING ON SOUTH SIDE. REAR INFILL AND DODITORS HAVE
PAINTED TIN PANELS THAT PROVIDE MARGINAL WENTHER BARRIER.
SOME FLOOR SACCING IN THE CENTER OF HOME INDICATE
[FALTERING FOUNDATION] SUPPORT

(PHOTO PAGE 10)

B.13. HAZARDOUS MATERIALS

Provide a statement regarding the presence of hazardous materials including, but not limited to, lead-based paint, asbestos and mold. Describe the materials' location on the site, the test methods used to verify the hazardous material, and the extent of the problem:

FLORING MATERIAL ARE ENCAPSULATED IN NEW FINISHES, MOST PLOSOL PINISHES THROUGHOUT THE MAIN PLOOL, HOVE BEEN PENNOUND DOWN TO SUBFLOOR.

SINCE THE HOME HAS A FORCED AIR SYSTEM, HO ASBESTOSE PIPES

CEILAND FINIS HIS NRB WOOD PANSLE AND SMOOTH PLASTER, SO NO MEDISTRE CEILING, TEXTURAS IS PRESENT If you have questions regarding the requirements for completing the PHYSICAL CONDITION REPORT, please contact a member of the Park City Planning Staff at (435) 816-5060.

B.14	OTHER	(SPECIFY):	Be-parameter spire to the same and the same
------	-------	------------	---

Describe the existing feature(s) and condition:

MAINEBUILDING - DETAILS

C.1. WINDOWS - Describe the number of windows, dimensions, configuration of panes, types, whether the windows are original to the building (if known) and approximate dates.

Describe the existing feature(s) and condition:

DOUBLIC HUNCO WOOD WINDOWS WITH SINGLE VERTICAL MUNTIN IN BACH.

SAGH APPEAR TO BE CRAGNOL, ALTHOUGH SOME SASHES HAVE BEEN REGLAZED WITH A SINGLE PANE OF GLASS, SASHES ARE Z" ON SIDE AND TOP AND 3" AT SILL. PICTURE WINDOWS ARE SAME SASH CONFIGURATION) WITH LEADED GLASS TRANSONS ABOVE.

MAKESHIRT WWDONS NERE ADDED OR REPLACED ON PREAR AND THEIR ARE NOT CONSISTENT WITH OTHER GLOSING FENESTROTONS

(PHOTO PAGE 11)

C.2. DOORS - Describe the doors including materials, dimensions, types, whether the doors are original to the building (If known) and approximate dates.

Describe the existing feature(s) and condition:

BUTRY DOOR APPEARS ORIGINAL WITH 4 PANELS AND A LLIGHT WITH SILL & HEAD DETRIL.

SIDE DOORS ARE MISS MITCHED AND HOVE SEEN REPLACED WITH A HON-OHARACTORISTIC 9-LIGHT AND A MORE PERIOD 3-LIGHT DOORS.

(PHOTO PAGE 12)

C.3. TRIM - Describe the trim (window and door, eaves and soffits, corner boards, pilasters, etc.) including location, dimensions, and approximate dates.

Describe the existing feature(s) and condition:

WINDOWS LOCORS ARIS TRIMED WITH 1X4 JAMPS, 1X4 FIED W SQUARE CUT JOINTS, AND ZX SILL W/1"OVERHANGE ON A 1X4 APROH. CORNER BOORDS ARE IX4, PAKETRIM IS 1 × 6, SOFFITS ARE SLOPED, NON-VENTED WOOD WITH 1+4 ANGLED FASCIA AND 1'2" DRIP EDGE.

NO SILL EDARDS WARE USED (PHOTO PAGE 14)

C.4. ARCHITECTURAL ORNAMENTATION - Describe the architectural ornamentation that is applied or integrated into the exterior facades including the location, dimensions, materials and approximate dates.

Describe the existing feature(s) and condition:

PORCH COLUMNS ARIS 6x6 WITH ADDITIONAL 15" OF WISTH AT THIS BUTTOM 36" AND 1x4 BASE W/ 1/4 ROWNO TRANS AND 1 × 10 CAPITAL TRIM, GINGER BREAD CORBLES ARIT POST 1980.

ENTRY GABLE IS NOT , QUILINAL TO THE HOME

(PHOTO PAGE 15)

C.5. OTHER (SPECIFY): ____

Describe the existing feature(s) and condition:

SLOWE & TELIM HOVE BEEN PERINTED OUTER CHIPPED & PEALING BASE COSTS, SOME SIDING POT 15+15TS OL HAST BEEN POWTED WERE

SOME WINDOW GLAZING IS BROKEN AND MUNTHUS DAMAGED AZ MISSING,

(AHOTO BAGE 14)

ACCESSORY BUILDING(S)

D.1. ACCESSORY BUD Describe each accessor site plan), materials, and	y building including io	cation on the s	low that apply to your property. Ite (should correspond to the existing
Type(s): ☐Garage		Shed	Other (specify):
Describe existing access	sory building(s) and o	ondition:	
LONE			

STRUCTURE(S)

structure including location o approximate dates.	n the site (should correspo	apply to your property. Describe each nd to the existing site plan), materials and
Type(s): Tram Tower	☐Animal Enclosure	Other (specify):
Describe existing structure(s) and condition;	
LONE		

ACKNOWLEDGEMENT OF RESPONSIBILITY

I have read and understand the Instructions supplied by Park City for processing this form as part of the Historic District/Site Design Review application. The documents and/or information I have submitted are true and correct to the best of my knowledge.

Signature of Applicant:

Name of Applicant: KIVIN

Date of

PHYSICAL CONDITION REPORT - PHOTOS

FRONT YARD



REAR YARD



PHYSICAL CONDITION REPORT - PHOTOS

NORTH YARD



SOUTH YARD



PHYSICAL CONDITION REPORT - PHOTOS

FENCE



PHYSICAL CONDITION REPORT - PHOTOS

ADDN FASCIA



ROOF



PHYSICAL CONDITION REPORT - PHOTOS

PRE 1950'S ELEVATION




CURRENT FRONT ELEVATION




PHYSICAL CONDITION REPORT - PHOTOS

S. ELEVATION



N. ELEVATION



PHYSICAL CONDITION REPORT - PHOTOS

REAR ELEVATION



PHYSICAL CONDITION REPORT - PHOTOS

FOUNDATION CORNER



PARTIAL FOUNDATION



PHYSICAL CONDITION REPORT - PHOTOS

SERVICE PORCH ENCLOSURE



INTERIOR OF ENCLOSURE



PHYSICAL CONDITION REPORT - PHOTOS

SAGGING PORCH



TIN PANELS




If you hav Park City

of the

PHYSICAL CONDITION REPORT - PHOTOS

DOUBLE HUNG WINDOW



PICTURE WINDOW



PHYSICAL CONDITION REPORT - PHOTOS

ENTRY DOOR






SIDE DOOR




REAR DOOR



PHYSICAL CONDITION REPORT - PHOTOS

WINDOW CASING



SOFFIT & RAKE



PHYSICAL CONDITION REPORT - PHOTOS

PAINT & SIDING CONDITION



WINDOW DAMAGE



PHYSICAL CONDITION REPORT - PHOTOS

PORCH COLUMN



PORCH GABLE



PHYSICAL CONDITION REPORT - PHOTOS



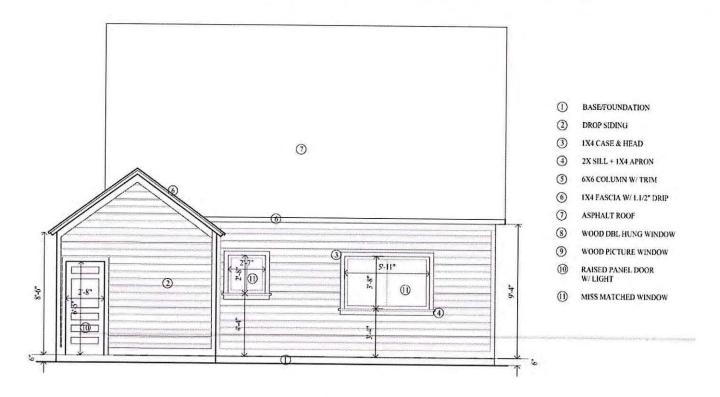
EAST ELEVATION

5,000,000

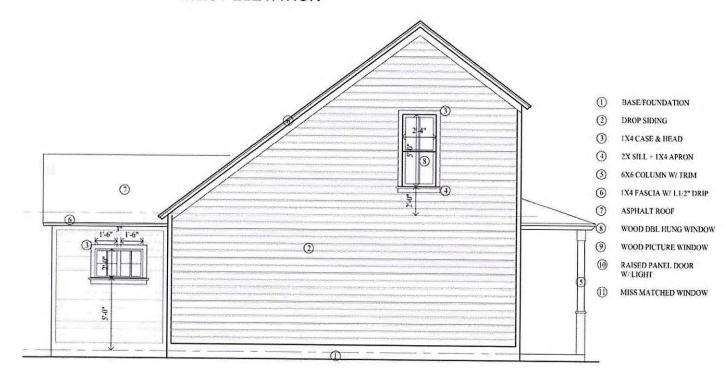


NORTH ELEVATION

PHYSICAL CONDITION REPORT - PHOTOS



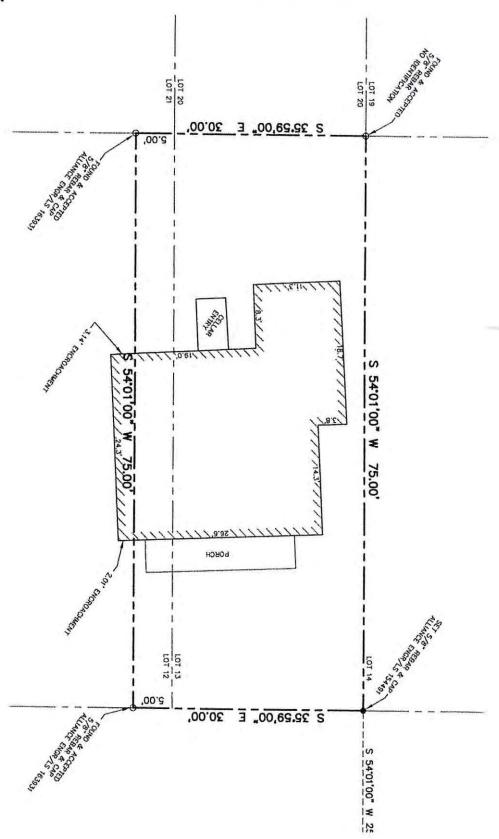
WEST ELEVATION



SOUTH ELEVATION

PHYSICAL CONDITION REPORT - PHOTOS

SURVEY



PARK CITY MUNICIPAL CORPORATION PLANNING DEPARTMENT 4454 MARSAC AVE. PO BOX 1480 PARK CITY, UT 84060 (435) 615-5060

HISTORIC PRESERVATION PLAN

For use with the Historic District/Site Design Review Application

PROJECT INFORMATION

LANDMARK SITE

NAME: 1049 PARK AVE. RESTORATION & ADDITION

ADDRESS: 1049 PARK AVE.

TAX ID: SA-35

SURVEY: SNYDERS ADDITION LOT# 13 & 12 BLOCK# 4

APPLICANT INFORMATION

NAME: KEVIN HORN, HORN AND PARTNERS ARCHITECTURE PHONE#: 801-232-9333 FAX#: 801-299-1111

EMAIL: kevin@hornandpartners.com

1. PROJECT DESCRIPTION

Summarize the intent of the proposed project and describe the anticipated scope of work.

This project proposes to restore the existing residence including: repair and repaint siding and trim, replace asphalt roofing, refurbish and reglaze windows with insulated glass, remove and reconstruct the front porch that was replaced between the original porch shown in the historic photo and the current porch constructed some time after. The porch restoration is in an effort to go back to the original porch size, proportion and roof line (see historic and new elevations).

This project further proposes to replace the non-existant or patched foundation under the house. This will be done by supporting the house by its existing floor structure, elevating it 24" and then excavate sufficient for a new basement foundation to follow the perimeter of the existing home and addition. The raising of the structure will be not change its location and is typical for similar homes in the area due to flood plains. The living area in the basement is allowed under FEMA recommendations as long as flood insurance is acquired.

The project also proposes a 265 SF main floor addition with a 2nd level for a total building footprint of 1051 SF which is under the maximum for the lot as calculated in the LMC. This addition is held back from the sidewalls so it is less visible from the front and discernibly separated from the historic structure. Materials are described below and are intended to be sympathetic to the historic finishes without trying to copy them.



DESIGN ISSUES 2.

Summarize the impacts the proposed project will have on the site's character-defining features.

The site is level with less than 2' of total grade change. Existing sidewalk curbs and gutters have been replaced by Park City. Besides lawn, the only landscape that exists are two trees at the northwest corner. All of these site features will be unchanged as part of this project.

There will be an addition of a concrete landscape pad and installation of a 36" high ornamental

wire fence similar to that shown in the oldest tax photo from the Park City Historic Sites Survey.

There will be an addition which is confined to the west face of the structure and is held back from roof ridge and side elevations. This addition is placed in the existing open rear yard and will not affect any landscape or other site features.

Summarized the design of proposed elements (additions, materials, etc.).

The project proposes to replace the original porch as stated in item 1. above. This porch is wider than the existing porch and does not have the out-of-place pediment in the center. This will restore the broader, more horizontal, and simpler porch that was originally built on the home. The porch is simple but will include trimmed columns per the original details. We will not replace the "gingerbread" appliques that were added some time after the 1980's.

The porch will have sidewalk glass blocks to allow light into the basement. These sidewalk lights are of the period of the original house and have been used in cities such as Chicago, New York and even on Regent Street and 1st South in Salt Lake City.

Windows will match the double hung wood 2-lite per sash windows with wood muntin.

Existing doors will remain and be repainted and restained. New French doors on the rear are similar in scale and grid pattern to the historic windows so they fit in even though they have more glass.

Existing case and trim will be refinished and new case and trim will match the simple 1x4 shape. New siding will be board and batten which is of the same period as the existing dutch lap siding, but provided a different enough look to set the addition off from the historic building.

The addition is located to step back from the north and south façade so it is not visible from the front of the building and is differentiated from existing on the other elevations.

Roofing will all be replaced to match the existing deteriorating asphalt shingles. The roof line is far enough back from the main ridge so as not to be seen within a 260' radius around the structure (see appendix).

Summarize the location and placement of proposed elements (additions, materials, etc.).

Original porch will be replaced at the original location but on a new concrete basement foundation. The basement extends under the front porch. Glass sidewalk blocks will be installed in the porch horizontal surface (see appendix).

The addition is located to step back from the north and south façade so it is not visible from the front of the building and is differentiated from existing on the other elevations.

Roofing will all be replaced to match the existing deteriorating asphalt shingles. The roof line is far enough back from the main ridge so as not to be seen within a 260' radius around the structure (see appendix).

For projects involving ADA compliance...

Private single family home does not fall under the requirements of the ADA.

3. CONSTRUCTION ISSUES

Following the format of the Physical Conditions Report, summarize the work being proposed for each feature. Provide reference to or excerpts from the Physical Conditions Report if needed to supplement the work summaries.

SITE FEATURES: Describe the proposed scope of work to be performed.

A.1 Topography

The Site is flat and will remain.

A.2 Landscaping

The landscaping is minimal but the site area is also minimal. The existing trees and sod will remain. We will add a landscape pad in the front yard. While not qualifying in size for a parking space, it will be accessible to vehicles as needed to relieve the parking load on the street. An ornamental wire fence will be added similar to the original fence that has since been removed.

A.3 Retaining Walls

There is no grade to require retaining walls and none will be added.

A.4 Exterior Steps

As part of raising the foundation 2' due to flood plain, we will be adding concrete steps leading to the front and side doors. These steps are at the location of existing concrete walks with a single step.

A.5 Fences

The oldest photo shows a wire fence. We will be replacing that ornamental wire fence where it has been removed. The rear yard has a partial fence separating the lot behind.

A.6 Other

The rear yard currently is open with no landscape features. We will be adding a minimal patio surface for outdoor use.

MAIN BUILDING: Describe the proposed scope of work to be performed.

B.1 Roof

The existing roof form remains over the historic home and the addition will follow the same slope and materials. We will be replacing the asphalt roof.

B-2 - B.5 Walls

The

B.6 Foundations

There is little or no existing foundation. We will be adding a full basement foundation around the existing house, porch and addition

B.7 Porch

The original porch will be restored with the original width and the elimination of the pediment and "gingerbread" that was added later.

B.8 Dormers/Bays

There are no dormers or bays in the original structure. However the addition has 2nd floor bays on the south and east elevations. These are held to under 10' in length and 2' overhang, at this dimension these bays fall under the side and rear yard exception.

B.9 Additions

A matching 2-story addition will be constructed. A basement foundation will be constructed under the existing and additions.

B.10 Mechanical Systems

The existing forced air system will be replaced with a more efficient system. The system will be within the home, except for the A/C condensers which will be located at the rear of the home, not visible from street.

B.11 Electrical Systems

The electrical system will be upgraded to current codes.

B.12 Structural Systems

The existing foundation system is in need of replacement. We will support the entire home and elevate it in place while a basement foundation is constructed in place. The home will then be lowered on to the foundation 24" higher than original. The addition will support itself without adding loads to the existing walls and beams.

B.13 Hazardous Materials

No hazardous materials have been found on the house.

B. 14 Other

MAIN BUILDING - DETAILS: Describe the proposed scope of work to be performed.

C.1 Windows

The existing windows will be refurbished to accommodate insulated glass. Operation and finishes will be restored.

C.2 Doors

The doors will be reused. They will be refinished.

C.3 Trim

Existing exterior trim will be refinished as much as possible. There are a couple of locations near eaves and at ground level where trim will be replaced because it is too rotten to be repaired.

C.4 Architectural Ornamentation

There is little additional architectural ornamentation. The simplicity of the details such as corner boards, top boards, window casing, sills and aprons will all remain. The addition will be trimmed similarly except we will use a board an batten siding to contrast with the historic dutch lap siding.

C.5 Other

ACCESSORY BUILDINGS: Describe the proposed scope of work to be performed.

D.1

There are not accessory buildings. None will be added.

STRUCTURES: Describe the proposed scope of work to be performed.

E.1

The existing foundation system is in need of replacement. We will support the entire home and elevate it in place while a basement foundation is constructed in place. The home will then be lowered on to the foundation 24" higher than original. The addition will support itself without adding loads to the existing walls and beams.

4. PROJECT TEAM

List the individuals and firms involved in designing and executing the proposed work.

Architect & Preservation: Horn and Partners Architecture Contractor: Wasatch Engineering & Construction

Provide statement of competency for each individual and/or firm listed above.

Horn and Partners has successfully completed 4 other historic projects including: Talisker on Main in Park City, 1892 H.T. Reynolds Building in Springville, Historic VA Hospital in Salt Lake City, and 1890's LDS Church at 1100 S. 900 E Salt Lake City. (see photos in appendix)

Wasatch Engineering & Construction has successfully completed other historic projects including: 263 Park Ave in Park City, 64 Main St. in Park City, and 1890's LDS Church at 1100 S. 900 E Salt Lake City.

Will a licensed architect or qualified preservation professional be involved in the analysis and design alternatives chosen for the project?

Yes. Horn and Partners Architecture

Will a licensed architect or qualified professional be available during construction to ensure the project is executed according to the approved plans?

Yes. Horn and Partners Architecture

5. SITE HISTORY

Provide a brief history of the site to augment information from the Historic Site Form.

Attached to this form is the HISTORIC SITE FORM – HISTORIC SITES INVENTORY (Park City Minicipal Corp. 10-08) which describes the history of the site and sources of information.

6. FINANCIAL GUARANTEE

The Planning Department is authorized to require that the Applicant provide the City with a financial Guarantee to ensure compliance with the conditions and terms of the Historic Preservation Plan. Describe how you will satisfy the financial guarantee requirements.


The owner will provide a bank letter indicating sufficient funds to cover the restoration work for the site and building.

7. ACKNOWLEDGEMENT OF RESPONSIBILITY


I have read and understand the instructions supplied by Park City for processing this form as part of the Historic District/Site Design Review application. The information I have provided is true and correct to the best of my knowledge.

Signature of Applicant:	Date:
Name of Applicant:	


APPENDIX




H.T. REYNOLS BUILDING




VA HOSPITAL

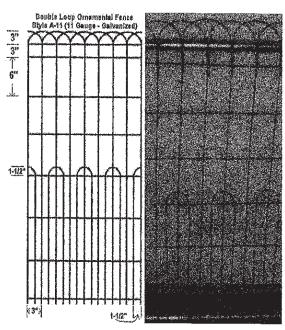


LDS CURCH



TALISKER ON MAIN





260' VIEW LINE ZONE

ORNAMENTAL WIRE FENCE

Custom Craft Corp.

707 S Center Midway Utah 84049 Fed ID# 87-0579034 Fax 435-657-2810 Cell 801-420-0284 Email slcustomcraft@gmail.com

Estimate

DATE	ESTIMATE NO.
1/8/2013	1464

NAME / ADDRESS	
2120 1049 Park Ave	- 443-100

PROJECT

ITEM	DESCRIPTION	QTY	COST	TOTAL
3100S	Footing and Foundation Labor If wall is single formed Add \$1600.00	-	5,492.50	5,492,50
3100M	Footing and Foundation Materials If wall is single formed more concrete will need to be added above and beyond a 4' x 8" wall. w/ light load charges		7,289.34	7,289.34
1600S 1600S	Concrete Pumping footing 6 pumps Concrete Pumping foundation 4 pumps Prices are based of a 12" x 24" footing and a 4' x 8" Wall		2,700.00 1,800.00	2,700.00 1,800.00
3134 03350M	Front porch Cap Flatwork Materials		720.00 428.00	720.00 428.00

Materials and Concrete Pump are estimate only and will be charged out at unit prices for amounts used see cost breakdown for details. Labor is as per estimate and will be changed only by written change order. No verbal agreements are accepted. Please sign for acceptance & return to Custom Craft Corp. before work can begin. Thanks for letting us estimate and do your work.

TOTAL

\$18,429.84

SIGNATURE

Custom Craft Corp.

707 S Center Midway Utah 84049 Fed ID# 87-0579034 Fax 435-657-2810 Cell 801-420-0284 Email slcustomcraft@gmail.com

Estimate

DATE	ESTIMATE NO.
1/8/2013	1464

NAME / ADDRESS	Control of
2120 1049 Park Ave	

PROJECT

ITEM	DESCRIPTION	QTY	COST	TOTAL
3100S	Footing and Foundation Labor If wall is single formed Add \$1600.00	(MRA)	5,492.50	5,492.50
3100M	Footing and Foundation Materials If wall is single formed more concrete will need to be added above and beyond a 4' x 8" wall. w/ light load charges		7,289.34	7,289.34
1600S 1600S	Concrete Pumping footing 6 pumps Concrete Pumping foundation 4 pumps Prices are based of a 12" x 24" footing and a 4' x 8" Wall		2,700.00 1,800.00	2,700.00 1,800.00
3134 03350M	Front porch Cap Flatwork Materials		720.00 428.00	720.00 428.00

Materials and Concrete Pump are estimate only and will be charged out at unit prices for amounts used see cost breakdown for details. Labor is as per estimate and will be changed only by written change order. No verbal agreements are accepted. Please sign for acceptance & return to Custom Craft Corp. before work can begin. Thanks for letting us estimate and do your work.

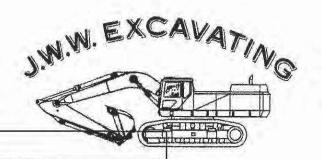
TOTAL

\$18,429.84

SIGNATURE

J.W.W. Excavating, Inc.

PO Box 1265 Park City, Utah 84060



Estimate

Date	Estimate #
8/1/2013	367

Name / Address

David Baglino 1049 Park Ave

Item	Description	Qty	Rate	Total
	1049 Park Ave			
Excavate	JWW will provide floor jacks to support house until Bob can lift it. Includes: equipment, labor, truck time and dumping	1	14,047.00	14,047.00
Frenchdrain	IF NEEDED: I' gravel below footing, I' gravel above footing, soil separator and 4" perf pipe	1	1,875.00	1,875.00
Backfill	Includes: equipment, 1' gravel interior slab, 6" exterior slab gravel, labor and compaction	1	7,317.00	7,317.00
Water	1 1/2" waterline with new meter vault and yolk, street cut with hot tap and 1 1/2" line to house. Includes: turn off of existing 3/4" lateral form main. If City engineer approves exhisting meter box and lid the amount saved will be \$2,000.00 \$12,000-14,000.00	1	14,000	14,000
Sewer	use existing lateral to edge of easement	1	750.00	750.00
Power	N/C power is overhead	1	0.00	0.00

Phone #

435-640-2477, AP 640-4577

Historic Preservation Board - August 21, 2013

Total

Parts 10226 7,05 989. 00



CONTRACT NO.

Lic. # 4726504-5501 155 Aspen Drive Park City, Utah 84098 Office: (435) 615-8669

Salt Lake City: (801) 328-4311

PROPOSAL FOR: Wasatch Engineering Contractors PHONE 435-640-5806 (David Baglino)

JOBSITE ADDRESS: 1049 Park Ave. Park City UT

DATE: 1-8-13

After visiting, thoroughly inspecting and taking accurate measurements your roof, I have came up with a good scope of work for this project that pertains to this mountainous area. My measurements have shown that there is approximately 17 sq. of roofing. There are two layers of existing roofing that are visible. There may be a need for ply-wood to be installed after the removal of the two layers. Further inspections are required to determine if ply-wood needs to be installed. The scope of work and prices reflect these measurements.

SCOPE OF WORK:

- 1. Meet with owners or agent of owners to determine the best place to set up any staging areas, dumpster placement and over all plan of attack that accommodates all parties involved with this project.
- Meet with the Park City Planning Department to obtain a re-roof permit. All permit fees are included in this bid.
- 3. Protect the property with tarps, ply-wood and what ever other means necessary to ensure minimal impact to the property.
- Remove existing roofing material: one layer of asphalt shingles, one layer of cedar shingles, metal flashings and underlayment down to wood sheeting, haul away all roofing related debris to a suitable landfill.
- Inspect the existing sheeting, if any needs to be replaced it will be an up charge of \$1.65 a sq. ft.
- Install high temp ice and watershield over 6ft. along the eaves and 6ft. in the valleys.
- Install Feltex roofing underlayment to the remainder of the roof. Install color clad drip edge around the perimeter of the roof.
- Install starter shingles along all eaves per manufactures spec.
- Install color clad W-valley metal in all valleys.
- 10. Install new galvanized pipe flashing to all the pipes penetrating the roof.
- 11. Install galvanized roof to wall flashings per manufactures spec.
- 12. Install Shingle Vent 2 ridge vent along the main ridge lines.
- 13. Install CertainTeed Landmark Pro asphalt shingles to entire roof per manufactures spec.
- 14. Install CertainTeed hip and ridge cap along all ridge lines.
- 15. Schedule all inspections with the Park City Building Department.
- 16. Clean up and haul away all roofing related debris.

PRICE: \$8,820.00

ALTERNATES TO THE SCOPE OF WORK FROM ABOVE:

- 1. To install the CertainTeed Landmark Premium asphalt shingle will add: \$1,350.00
- 2. To install the CertainTeed Presidential Shake asphalt shingle will add: \$2,300.00

ROBERT E. WELLS, INC.

1369 West 7900 South West Jordan, UT 84088

Estimate

Date	Estimate #
7/31/2013	132

Name / Address		
David Baglino	and the second s	

Project Description Qty Cost Total Lift and hold house located at 1049 Park Ave. Park City Utah while new foundation is built, then set on said foundation. 15,000.00 15,000.00 Sales Tax 0.00% 0.00 Thank you! **Total** \$15,000.00

Customer Signature



July 30 2013

RE: 1049 Park Ave

Wasatch Engineering Contractors, Inc. is pleased to present the following proposal on the above captioned project.

Scope of Work: Rebuild Front Porch match historical photos, re-glaze and rebuild historical windows, repair existing siding and trim ect.

Item	Description	Unit Type	Unit Cost	Unit	Unit Total
1	Rebuild front porch to match historical photos.	LS	9,500.00	1	9,500.00
2	Windows- reglaze and rebuild all historic windows and doors 14 windows 3 doors. Front windows keep decorative detail as shown in historic tax photos and still exist	LS	18,500.00	1	18,500.00
3	Repair damaged siding and trim. Paint house and trim	LS	16,500.00	1	16,500.00
4	Brace house and shore interior walls for the lifting of house in order to prevent collaps	LS	3,500.00	1	3,500.00
5	Structural work after lowering house onto new foundation. Shore and secure house to new foundation	LS	8,500.00	1	8,500.00
6	Cornice Repair	LS	4,500.00	1	4,500.00
7	Re build stairs at 3 exterior doors.	LS	1,800.00	1.00	1,800.00
					1-
-			5-7		
1					J
L			TOTAL ESTIMATE		62,800.00

THE UNIT BID PRICE WILL SUPERCEDE ANY BID PROPOSAL TOTALS

Exclusions:

*

*

.

.

We are committed to providing efficient personnel, excellent workmanship, and continually strive to increase safety for our employees and profitability for our clients. Please feel free to contact us if you have any questions.

Best regards

WASATCH ENGINEERING CONTRACTORS, INC.

Dave Baglino President