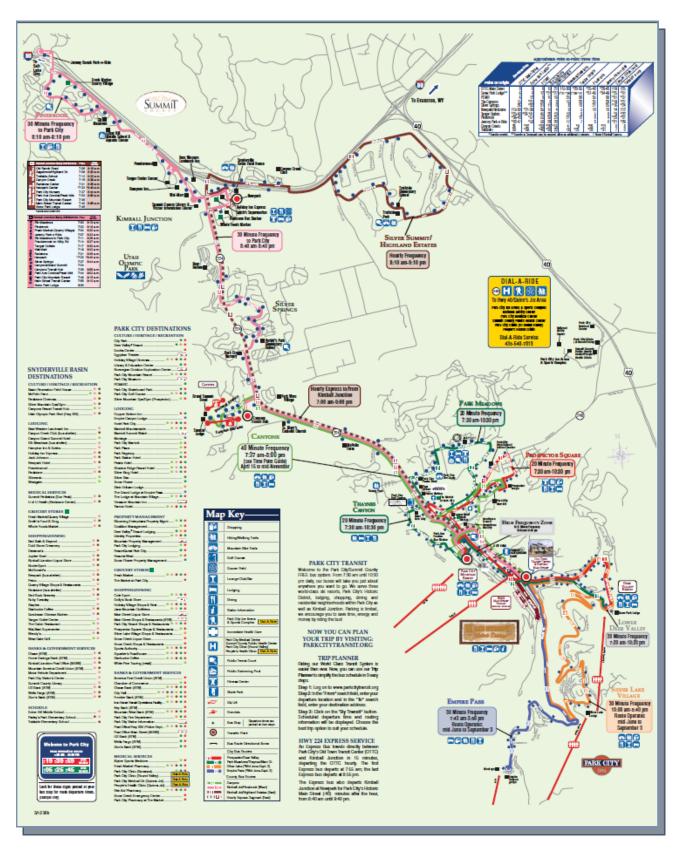
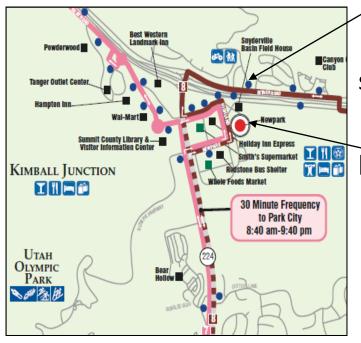
Transit Guide / System Map Park City / Summit County

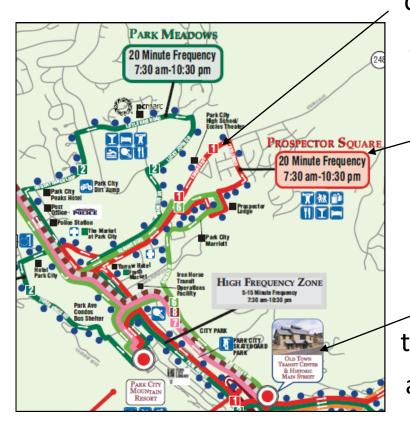


The Transit map is laid out over an actual street map of the Greater Park City & Summit County area .



Each bus stop on our fixed route service is indicated as small a blue dot on the map.

Major transfer points are large white circles with a red dot in the center.



Each route is numbered and color coded. The corresponding subdivision that a route travels through is identified with a color coded box containing information about bus service frequency and hours of operation. Landmarks and identifying areas of interest throughout Park City have been added to the Transit map to aid in locating destinations.

8	Kimball Junction Early AM Service	1 st Bus	Peak Service
st.)	Old Ranch Road	7:05	8:16 a.m.
(East- ghland E	Sagebrook/Highland Dr.	7:08	8:20 a.m.
	Trailside School	7:12	8:22 a.m.
ij	Canyon Creek	7:16	8:29 a.m.
_ 4	Redstone Center	7:21	8:35 a.m.
ing	Newpark Center	*7:23	*8:40 a.m.
orni Se	Park City Nursery	7:27	
y Mo	Park Ave Condos/Fresh Mkt.	7:33	8:50 a.m.
는 라	Park City Mountain Resort	7:35	
Ea	Main Street Transit Center	7:40	8:55 a.m.
	Snow Park Lodge	7:45	
	*Express Bus/Transfer Point		
7 F	Cimball Junction Early AM Service	e 1st Bus	Peak Service
ok)	Elk Meadows	7:00	8:18 a.m.
(West-Pinebrook)	Pinebrook	7:02	8:19 a.m.
Pine	Fresh Market (Quarry Village)	7:04	8:20 a.m.
est-	Jeremy Park-n-Ride	7:07	8:23 a.m.
8	Elk Meadows to Park City	7:11	8:26 a.m.
	Powderwood on Kilby Rd	7:14	8:27 a.m.
	Tanger Outlets	7:17	8:30 a.m.
ė	Wal-Mart	7:19	8:32 a.m.
Early Morning Service	Redstone	7:21	8:35 a.m.
Ser	•		*8:40 a.m.
g	Silver Springs	7:27	8:44 a.m.
nin	Canyons/Grand Summit	7:34	-
orı	Canyons Transit Hub	7:35	8:55 a.m.
Σ	Park Ave Condos/Fresh Mkt	7:44	
r	Park City Mountain Resort	7:48	
Еа	Main Street Transit Center	7:55	9:10 a.m.
	Snow Park Lodge	8:00	-

Early Morning & Peak Service starting time points for bus service from Summit County to Park City have been placed on the map for convenience as a quick reference guide. This information displays the first bus arrival times in **Summit County** heading to Main

Street.

OTTC Main Street 0 6 0 6 0 0 0 0 0 0 0 0 0 0 0 0 0 0 0	~104 404 16 216		
OTTC Main Street 0 6 0 6 0 0 0 0 0 0 0 0 0 0 0 0 0 0 0			
Jeremy Park-n-Ride *32-47 *53 Canyon Creek† 26 *32 Trailside† 33 *39 *Transfer needed. **Transfer to Snow	0 12 *21 *27 †*21 12 0 10 16 *21 20 0 3 *32 31 11 0 -36 35 15 4 *41 45 20 13 *57 55 35 25 *53 50 28 20	5-30 *20-35 *25-40 *28-43 †19 †25 1-*36 †*26-*41 *31-46 *34-49 *25 *31 25 30 35 38 *31 *37 15 20 25 28 *19 *27 8 13 21 25 *16 *24 0 5 10 13 †4 †12 10 0 5 8 *9 *22 21 12 0 4 *23 *31 17 7 3 0 *21 *29 4 *9 *26 *21 0 8 18 *23 *28 *31 7 0	

If you need to know how much time is required to get to and /or from Park City to Summit County Point-to-Point travel time information is included.



A Dial-A-Ride icon is located on the map with a list of destinations in the Quinn's Junction service area.



A Map Key helps identify specific items on the map such as lodging, shopping, dining, sports, routing & medical services.

These are identified by small picture icons relative to the service.



Additional
Park City &
Summit County
destination
information has
been added in
text format.

Color coded dots indicate the routes that travel to each specified destination

Included on this side of the map are additional instructions & information.

NOW YOU CAN PLAN YOUR TRIP BY VISITING: PARKCITYTRANSIT.ORG


TRIP PLANNER

Riding our World Class Transit System is easier than ever. Now, you can use our **Trip Planner** to simplify the bus schedule in 3 easy steps.

Step 1: Log on to www.parkcitytransit.org Step 2: In the "From" search field, enter your departure location and in the "To" search field, enter your destination address.

Step 3: Click on the "**By Transit**" button. Scheduled departure time and routing information will be displayed. Choose the best trip option to suit your schedule.

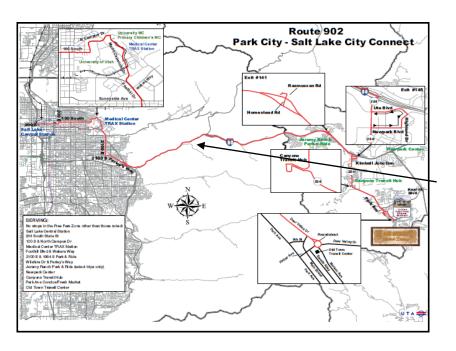
Transit Guide / System Map PC - SLC Connect



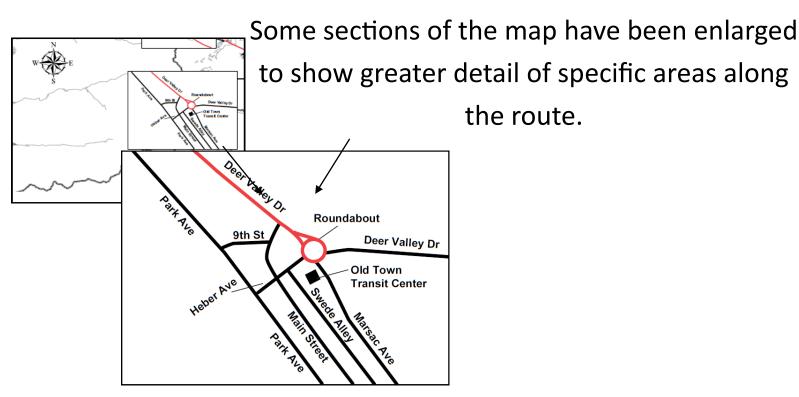
The PC - SLC *Connect* will service markets in Summit County and Salt Lake City during peak commute times.



At the top of the PC-SLC map the route number and website address are displayed.



A map of Park City and Salt lake City area displays the PC-SLC route.





SERVING:

No stops in the Free Fare Zone other than those noted:

Salt Lake Central Station ←

Route 902 Park City - Salt Lake City Connect

200 South State St

100 S & North Campus Dr

Medical Center TRAX Station

Foothill Blvd & Wakara Way

2100 E & 1954 S Park & Ride

Wilshire Dr & Parley's Way

Jeremy Ranch Park & Ride (select trips only)

Newpark Center

Canyons Transit Hub

Park Ave Condos/Fresh Market

Old Town Transit Center

Bus stops are listed in order from Salt Lake City to Park City on the bottom left corner of the page.

SERVING

- · Salt Lake Central Station
- •200 South State St
- •100 South & North Campus Dr
- Medical Center TRAX Station
- •Foothill Blvd & Wakara Way
- •2100 E & 1954 S Park & Ride •Wilshire Dr & Parley's Way
- Jeremy Ranch Park & Ride (select trips only)
- Newpark Center
- · Canyons Transit Hub
- Park Ave Condos/Fresh Market
- •Old Town Transit Center

THE DOLLTE

Through a cooperative effort between Utah Transit Authority, Park City and Summit County, the PC-SLC Connect will service markets in Summit County and Salt Lake City during peak commute times.

Summit County stops will include the Old Town Transit Center, Kimball Junction businesses and Jeremy Ranch. Salt Lake City stops will include Salt Lake Central Station and the University of Utah. To view route times and additional information, please log onto www.rideuta.com.

BUSES

Vehicles for the route are UTA express coaches. These coaches are built for longer routes and are equipped with bike racks and WiFi where available.

PAYING YOUR FARE

Fare payment methods include cash, contactless tap debt/credit cards and UTA electronic fare cards provided by participating employers or purchased online at www.rideuta.com. The cost to ride is \$5.50 for a one-way trip. Three-day or 30-day passes are also available. ECO and ED passes are not accepted.

TRANSFERS

The PC-SLC Connect is a special service. Transfers to or from PC-SLC Connect to the UTA system will not be allowed. Park City Transit is a free service. Therefore, a transfer is not necessary.

UTA SERVICE DIRECTORY

General Information, Schedules, Trip Planning and Customer Feedback: 801-RIDE-UTA (801-743-3882) or 888-RIDE-UTA (888-743-3882) For 24-hour automated service for next bus available, use option 4. Have stop number and 902 for this route. Pass By Mail Information: 801-262-5626.

LOST AND FOUND

Salt Lake County.....801-287-4664 Park City.....435-615-5350

Check the schedule on www.rideuta.com for the most current times. Information about schedule and routing changes can be automatically received by registering with UTA My Way.



Additional PC-SLC service information is located at the bottom of the page.



HOW TO USE THIS GUIDE

- Locate your trip destination on the map.
 One side of the map shows routes and destinations in Park City/Summit County.
 The reverse side shows our PC-SLC Connect service to Salt Lake City.
- Not every destination is listed in this guide, but you should be able to locate one nearby.
- Routes servicing select destinations are indicated by color.
- Identify the nearest route(s) servicing your trip destination.
 Major transfer points are Park City
- Major transfer points are Park City Mountain Resort and the Old Town Transit Center.
 Service frequency is indicated on the
- map. Scheduled departure times are posted at each bus stop as well as inside the Old Town Transit Center.
- For specific stop times, please refer to a Summer Transit Timetable which is designed to be used in conjunction with the Transit System Guide.
- This information can be found via:
- Transit Buses
 Old Town Trans
- Old Town Transit Center
- Transit Trip Planner
 www.parkcitytransit.org
- www.parkcitytransi
 www.rideuta.com

BUS STOPS
For the safety of passengers, drivers

MAIN STREET TROLLEY SERVICE

Street daily from 10:00 am until 10:00 pm. It will stop just about anywhere along Main Street. Stand at any Trolley stop or just wave to the driver indicating you would like to ride. The Trolley also serves as a connection to the Old Town Transit Center where transfers can be made to all other routes in the system.



PARK CITY MOBILITY

All Park City/Summit County transit buses are ADA accessible and our drivers are trained to assist those with disabilities. A Door-to-Door Paratransit On the right side of the page are two columns containing additional service information about Park City & Summit County.

If you are having difficulty understanding the information provided or have questions regarding transit routes & schedules, please contact our transit technology team help line at (435) 615-5310.