HISTORIC SITE FORM - HISTORIC SITES INVENTORY

PARK CITY MUNICIPAL CORPORATION (10-08)

1 IDENTIFICATION					
Name of Property:					
Address: 527 Park Ave		AKA:			
City, County: Park City, Summi	t County, Utah	Tax Num	ber: PC-143		
Current Owner Name: MELVIL	LE SANFORD J (JT) Parent Parcel	(s): PC-75 PC-76		
Current Owner Address: PO Bo	OX 3568				
PARK CITY, UT 84060-3568					
Legal Description (include acreage) SUBD: SUBD: QUEEN II REPLAT LOT LINE ADJUSTMENT LOT: 1LOT 1 QUEEN II REPLAT SUBDIVISION; ACCORDING TO THE OFFICIAL PLAT ON FILE IN THE SUMMIT COUNTY RECORDERS OFFICE CONT 3750 SQ FT OR 0.09 AC 1313-1153-1163 1370-1078-1086 1615-523 1720-1618 1949-749; Acres 0.09					
2 STATUS/USE					
Property Category ☑ building(s), main ☐ building(s), attached ☐ building(s), detached ☐ building(s), public ☐ building(s), accessory ☐ structure(s)	Evaluation* □ Landmark Site ☑ Significant Site □ Not Historic *National Register □ listed (date:)	Reconstruction Date: Permit #: □ Full □ Partial of Historic Places: ☑ inelig	<u>Use</u> Original Use: Residential Current Use: Residential		
3 DOCUMENTATION					
Photos: Dates □ tax photo: □ prints: 1995, 2006 & 2008 □ historic: c. Drawings and Plans □ measured floor plans □ site sketch map □ Historic American Bldg. Surv □ original plans: □ other:	□ abstrac □ tax card □ original □ sewer p □ Sanbord □ obituary □ city direct	t of title d building permit permit n Maps y index ectories/gazetteers records chical encyclopedias	s consulted, whether useful or not) ☐ city/county histories ☐ personal interviews ☐ Utah Hist. Research Center ☐ USHS Preservation Files ☐ USHS Architects File ☐ LDS Family History Library ☐ Park City Hist. Soc/Museum ☐ university library(ies): ☐ other:		
Bibliographical References (bo	oks, articles, intervie	ews, etc.) Attach copies of	all research notes and materials.		
Historic Places Inventory, Non	Utah's Historic Architectore as chool of Architecture as ald Guide to American as City Reconnaissance "Residences of Miningnination Form. 1984.	ecture, 1847-1940: a Guide. Sand Utah State Historical Soci Houses. New York: Alfred A. e Level Survey. Salt Lake City g Boom Era, Park City - Then	Salt Lake City, Utah: ety, 1991. Knopf, 1998.		
4 ARCHITECTURAL DESCRI	FIIUN & INTEGRIT				

Researcher/Organization: Preservation Solutions/Park City Municipal Corporation ____ Date: ___ Dec. 2008

Building Type and/or Style: Other residential type / Vernacular style No. Stories: 1
Additions: ☐ none ☐ minor ☑ major (describe below) Alterations: ☐ none ☑ minor ☐ major (describe below)
Number of associated outbuildings and/or structures: □ accessory building(s), #; □ structure(s), #
General Condition of Exterior Materials:
☑ Good (Well maintained with no serious problems apparent.)
☐ Fair (Some problems are apparent. Describe the problems.):
☐ Poor (Major problems are apparent and constitute an imminent threat. Describe the problems.):
□ Uninhabitable/Ruin
Materials (The physical elements that were combined or deposited during a particular period of time in a particular pattern or configuration. Describe the materials.): Foundation: The foundation appears to be concrete in the 2006 photographs.
Walls: The exterior walls are clad in drop/novelty siding.
Roof: The roof is sheathed in composition shingles.
Windows/Doors: The façade windows are two-over-two double-hung in vertical openings. The entry door is two-paneled with a large light.
Essential Historical Form: ☑ Retains □ Does Not Retain, due to:
Location: ☑ Original Location □ Moved (date) Original Location:
Design (The combination of physical elements that create the form, plan, space, structure, and style, Describe additions and/or alterations

Design (The combination of physical elements that create the form, plan, space, structure, and style. Describe additions and/or alterations from the original design, including dates--known or estimated--when alterations were made): This frame single-story cross-wing with a shed-roofed porch in its L has been lifted a story, a basement garage set underneath the original house, and a gable-roofed addition set to the rear. The ridgeline of the addition is visible over the roof of the original house. A deck has been constructed to the side, next to the addition. A small shed-roofed bay was added to the side of the house at an unknown date. The garage was most likely done between 1995 and 2006 and the rear addition in 2008.

Setting (The physical environment--natural or manmade--of a historic site. Describe the setting and how it has changed over time.): The house is set on a lot that slopes to the side and upwards to the rear. A concrete retaining wall that runs parallel to the street was being faced by stone in 2008. The lot was a construction site during the 2008 photos so final landscaping cannot be determined. Like most of the historic neighborhoods in Park City, the overall setting is a compact streetscape with narrow side yards and other homes of similar scale within close proximity.

Workmanship (The physical evidence of the crafts of a particular culture or people during a given period in history. Describe the distinctive elements.): Much of the physical evidence from the period that defines the typical Park City mining era home has been altered and, therefore, lost.

Feeling (Describe the property's historic character.): The physical elements of the site, in combination, do not effectively convey a sense of life in a western mining town of the late nineteenth and early twentieth centuries.

Association (Describe the link between the important historic era or person and the property.): The cross-wing was a common house type built in Park City during the mining era; however, the extent of the alterations to the main building diminishes its association with the past.

The extent and cumulative effect of alterations to the site render it ineligible for listing in the National Register of Historic Places.

5 SIGNIFICANCE		
Architect: ☑ Not Known ☐ Known:	(source:)	Date of Construction: c.1900 ¹
Builder: ☑ Not Known ☐ Known:	(source:)	
The site must represent an important significant under one of the three area	part of the history or architecture of the cor as listed below:	nmunity. A site need only be
Historic Era: □ Settlement & Mining Boom Era ☑ Mature Mining Era (1894-1930) □ Mining Decline & Emergence of	,	
2. Persons (Describe how the site is associate were significant in the history of the state, region	ated with the lives of persons who were of historic impon, or nation):	ortance to the community or those who

6 PHOTOS

E GLONUELO ANOE

Digital color photographs are on file with the Planning Department, Park City Municipal Corp.

3. Architecture (Describe how the site exemplifies noteworthy methods of construction, materials or craftsmanship used during the

Photo No. 1: Southeast oblique. Camera facing northwest, 2008.

historic period or is the work of a master craftsman or notable architect):

Photo No. 2: East elevation (primary façade). Camera facing west, 2008.

Photo No. 3: Northeast oblique. Camera facing southwest, 2008.

Photo No. 4: Southeast oblique detail. Camera facing northwest, 2008.

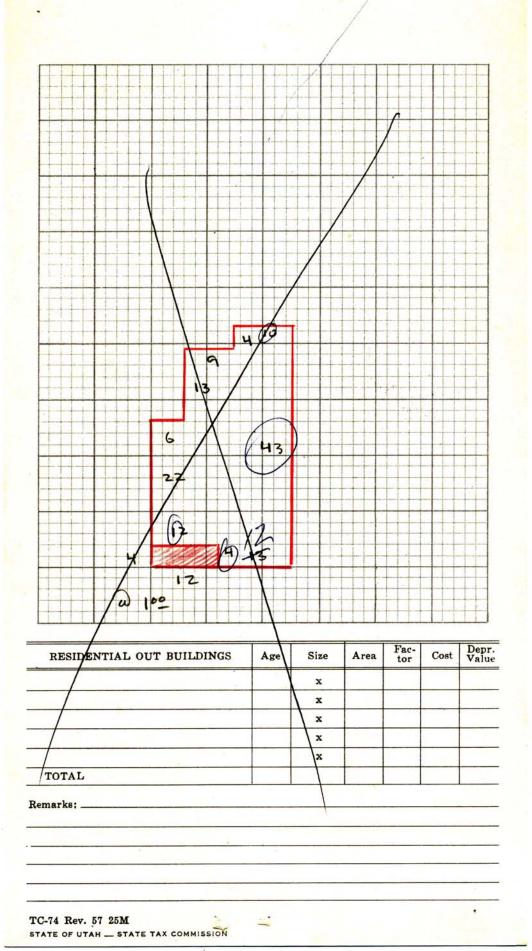
Photo No. 5: East elevation (primary façade). Camera facing west, 2006.


Photo No. 6: East elevation (primary façade). Camera facing west, 1995.

¹ Based on Sanborn Insurance maps, but the Summit County Recorder indicates a construction date of 1934.

Serial No. Pc 74

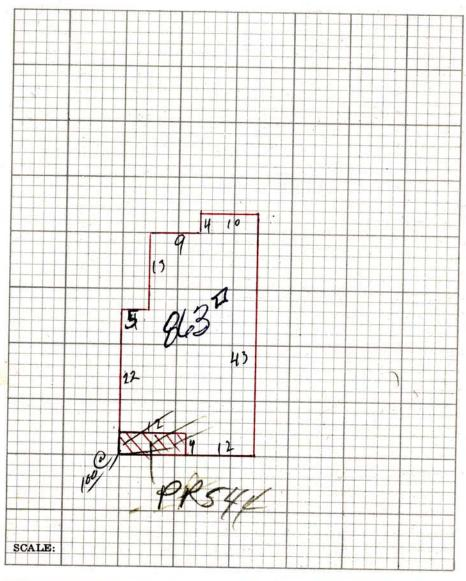
Locatio						
Kind of	Bldg. KQ	2	St. No.	527	Park	And
Class .	. 3		Type 1 2 3 4.)	Cost \$		X%
Stories	Dimensio	ns	Cu. Ft.	Sq. Ft.	Factor	Totals
1	х	x		889		\$ 1776
		x		007	1	
	x	x	15.		1	
Gar.—(Carport x		Walls _	Cl		
		iption of B			Additions	
Founda	tion—Stone					1
Ext. W	alls S	ding			/	
	on-Floors	,			/	
	ре	200	Mtl. Ti			
	s-Small	The second second		V		
	Small	- TOTAL STATE OF THE STATE OF T				
		1	18 a	19	48	
	Front	1		1	-10	
DESERVACE.					V	
22 2 2						
Control of the Contro	wnings	1	Mtl. Rail			
	nt Entr					1.4
	S	(0/ 0/ 7)		4 1	50	
	Bsmt. — 1/4 1/3 1/3	1	/		20	
	AptRo	ooms Fin. 1	Unfin.	- 607/		100
Attic R	ooms Fin.		Infin			
	Class	Tub _	Tra			
Plumbi		Sink	Toiler. St.			
	Dishwashe	/	Garbage Dis	*****	350	
Built-in	-Appliances	/				
Heat-	Stove H.A.	Steam	Stkr	_BlrX		
	Gas g	/	1	200		
	nd.					
Finish-	/ /	_Hd. Wd.				
	FirI		1			2
Cabinet	/	Iantels				
Tile - V			Floor		-	
	Sask - Wood D.		V			
Dioran c	/		-, Metal p	_,	- 6:	
		*	1		448	
	dditions				110	. 02211
Year Bu	ilt	Avg. 60	Current		%	\$ 2224
Inf. by	(Owner - Ten			lg. Value	70	
III. by	Neighbor - R	lecord - Est.		1 2 3 4 5 6	30 %	
Remode	l Year Es	tCost		Value Minus I		\$ 667
Garage	- Class	_ Depr. 29	% 3% Carpon	rt — Factor _		
Cars _	F 00 -	Wall	sRoo	f Doc	ors	
Size	x	Age	Cost		x %	
Other _						
			To	otal Building	Value	\$
	sed\	- 29 -	. Pay	1:112	31	
Apprais	sed	- 1	19 2	. Ву		





.....OF Card Number

Kind of	Bldg. Res		FA	N 0	
Class_	3	St.	No. 32	7 Pari	* Ave
Stories	Dimensions	Type 1 2 3	Cost \$_		x 10
1		Sq. Ft.	Factor	Totals	т
	x x	863		8 3918	
-	x x				
A++ C	х х				
Att. Gar.		Flr Walls_	Cl		
	Description			Additions	Addit
Foundation	on—Stone	Conc.	_Sills_		
Ext. Wall	s _ End	(A)		
Roof Type	Col	_ Mtl. /a	t RR		
Dormers-	-Small Med	Large			0
Bays—Sm	all Med	Large			10
Porches-	Front	48#	0 10	0 48	1
Rear			@ <u>779</u>		10
Porch	and the same of		0		111
Planters_	3-	45 1	@		11,
Ext. Base.	Entry		@		+
Cellar-Bsm	t. — ¼ ½ ½ ¾ ¾	Full MOA	15		9
Bsmt. Gar.		- un _/*_ / FU			- Col
Basement-A	Apt Rms	Fin D.			18
Attic Room		Unfin.			12
	ClassT	Omm			
	Basin Sin Wtr. Sftr; Dishwasher H.A FA	Shr. St	О.Т		
Oil (es X Col	HW Stkr_	Elec	354	1 1
Air Cond	Gas 🗶 Coal P	ipeless Rad	iant		
Finish—Fir	- Full	Zone			
Floor Fin	Hd. Wd	Panel Panel			
Cabinota	Hd. Wd/ Mantels.	Other_			
File Well-	Mantels.				
Storm Cook	Wainscot	Floor	's		
wnin-	-Wood D S	_; Metal D	. s		
willings —	Metal	Fiberglass			20
otal Additi					1
otal Addition	***			952	
ear Built. 🖊	Avg. 1./8	97 Replacement	Cost	4910	
	Age 2.	Obsolescence		1010	
f. by Own	ner Tenant-	A 4: DIA			
(Neig	rhbor Record - Est.	Conv. Factor	-	× 47	-
	Replacement	Cost—1940 Ba	se	x.47	-
	Depreciation	Column 1)2 3	456		+
	1940 Base Cos	st, Less Deprecia	tion		+
tal Value fro	m reverse side	- Septecia	coon		
The second second		Total Building			-
		TOTAL Building	Value \$		



RESIDENTIAL OUT BUILDINGS	Age	Size	Area	Fac- tor	Cost	Conv. Fac.	Adj. Cost	Depr. Value
		x				.47		1000
	-	х				.47		
		х	2			.47		
		х				.47	-	
		х				.47		
		x		-		.47		
Cars Floor Wall Size x Age 1940 Base Cost x		Cost			x 47 %			,
	72		Tot	al				
REMARKS								
REMARKS		444.1		·.··				

Researcher:

Philip F. Notarianni

Date:

Aufust, 1978

Site No. ____SU-10-138

Utah State Historical Society Historic Preservation Research Office

Structure/Site Information Form

-	MITCHEST CONTROL OF CONTROL THE RATE OF CONTROL CONTROL CONTROL CONTROL CONTROL CONTROL CONTROL CONTROL CONTROL							
2	Street Address:	527 Park Ave.			Plat	C Bl.5	Lot	7-8
A D	Name of Structure:				Т.	R.	S.	
DEN TIPICATION	Present Owner:	Fred W. Gillett			UTN	1:		
2	Owner Address:	Park City, Utah	84060		Tax	#: PC	-75	
)	Original Owner:		Construction	Date: @1904	Demol	ition Da	ate:	
LL C	Original Use:	residential		,				
acological concor	Present Use: Single-Family Multi-Family Public Commercial	□ Park □ Industrial □ Agricultural	□ Vacant □ Religious □ Other		Осс	upants		
AGE	Building Condition: Excellent Good Deteriorated	□ Site □ Ruins	Integrity: Unaltered Minor Alteration Major Alteration		n gallen die geber der der geliebe des der versiche des Ermen	opetrops various company and a	om emples i Modernie (e	и уна стерица на 16° и на на
STATUS	Preliminary Evaluation Significant Contributory Not Contributory Intrusion	on:	,	inal Register S National Landmark National Register State Register	tatus: District Multi-Resc Thematic	ource	appropriate franchisto	
4 .	Photography: 11/ Date of Sildes: Views: Front Side Re			notographs: ont □ Side □ Rear □	I Other □			
DOCUMENTATION	Research Sources: Abstract of Title Plat Records Plat Map Tax Card & Photo Building Permit Sewer Permit Sanborn Maps	☐ City Directories ☐ Biographical Encycle ☐ Obituary Index ☐ County & City Hist ☐ Personal Interview ☐ Newspapers ☐ Utah State Historic	ories s	□ LDS Church Arch □ LDS Genealogica □ U of U Library □ BYU Library □ USU Library □ SLC Library □ Other				

Bibliographical References (books, articles, records, interviews, old photographs and maps, etc.):

Summit County Recorder and Assessor Records, Summit County Courthouse, Coalville, Utah. Sanborn Maps, Park City, Utah 1889,1900,1907.

Architect/Builder:	unknown

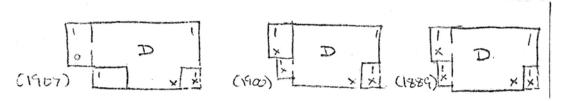
Building Materials: wood Building Type/Style:

Description of physical appearance & significant architectural features:

(Include additions, alterations, ancillary structures, and landscaping if applicable)

One-story frame dwelling with a gable roof. Basically a "T" shaped building, it hs has a porch to the south; and fine wood frame two-over-two windows on the gable end of the north section. The porch has wood posts, and the home has white siding (wood) with rered-painted trim.

Sketches from Sanborn Maps:



Statement of Historical Significance:

- □ Aboriginal Americans
- ☐ Agriculture
- ☐ Architecture
- ☐ The Arts
- Commerce
- □ Communication
- □ Conservation
- ☐ Education
- ☐ Exploration/Settlement
- □ Industry

- □ Military
- □ Minority Groups
- □ Political □ Recreation
- □ Religion

residential

- ☐ Science
- □ Socio-Humanitarian
- □ Transportation

Contributory in style and age to the residential district of Park City. This dwel-

ling represents one of the typical resigns of an early miners' cottage.

Property owners in 1891 went from Eliza Moffat to Mary F. Hoyt.
bably" Mary most who had the structure built.

No available information on Mary F. Hoyt.





