HISTORIC SITE FORM - HISTORIC SITES INVENTORY

PARK CITY MUNICIPAL CORPORATION (10-08)

| 1 IDENTIFICATION | | (, , , | | | | | | |
|---|--|---|--|--|--|--|--|--|
| Name of Property: | | | | | | | | |
| Address: 424 Woodside Avenue | e | AKA: | | | | | | |
| City, County: Park City, Summit | County, Utah | Tax Number: 424-WS- | -1 | | | | | |
| Current Owner Name: Heather | Berkley | Parent Parcel(s): PC-6 | 66 | | | | | |
| Current Owner Address: 9308 1 | · · · · · · · · · · · · · · · · · · · | | | | | | | |
| Legal Description (include acres | age): 0.13 acres; LOT | 1 424 WOODSIDE AVEN | IUE SUBDIVSION. | | | | | |
| 2 STATUS/USE | | | | | | | | |
| D (0) | - , <i></i> * | 5 (" | | | | | | |
| <u>Property Category</u> ☑ building(s), main | <u>Evaluation*</u> □ Landmark Site | <u>Reconstruction</u> Date: | <u>Use</u> Original Use: Residential | | | | | |
| ☐ building(s), attached | ☑ Significant Site | Permit #: | Current Use: Residential | | | | | |
| ☐ building(s), detached☐ building(s), public☐ | ☐ Not Historic | ☐ Full ☐ Partial | | | | | | |
| ☐ building(s), accessory | | | | | | | | |
| □ structure(s) | *National Register of ☐ listed (date:) | Historic Places: ☑ ineligit | ole □ eligible | | | | | |
| A DOCUMENTATION | , | | | | | | | |
| 3 DOCUMENTATION | | | | | | | | |
| Photos: Dates | | | consulted, whether useful or not) | | | | | |
| ☑ tax photo:☑ prints: 1995 & 2006 | ⊔ abstract o ☑ tax card | □ abstract of title □ city/county histories □ personal interviews | | | | | | |
| ☐ historic: c. | ☐ original bu | l original building permit ☐ Utah Hist. Research | | | | | | |
| Drawings and Plans | □ sewer per ☑ Sanborn N | | ☐ USHS Preservation Files☐ USHS Architects File | | | | | |
| ☐ measured floor plans | □ obituary ir | ndex | ☐ LDS Family History Library | | | | | |
| ☐ site sketch map☐ Historic American Bldg. Surv | | ories/gazetteers | ☐ Park City Hist. Soc/Museum☐ university library(ies): | | | | | |
| ☐ original plans: | | cal encyclopedias | □ other: | | | | | |
| □ other: | □ newspape | ers | | | | | | |
| Bibliographical References (boo | oks, articles, interviews | s, etc.) Attach copies of a | ll research notes and materials. | | | | | |
| Blaes, Dina. "Final Report." Park C | ity Historic Building Inve | ntory. Salt Lake City: 2007. | | | | | | |
| Carter, Thomas and Goss, Peter. | Utah's Historic Architectu | ure, 1847-1940: a Guide. Sa | | | | | | |
| University of Utah Graduate So McAlester, Virginia and Lee. <i>A Fie</i> | ld Guide to American Ho | uses. New York: Alfred A. K | nopf, 1998. | | | | | |
| Roberts, Allen. "Final Report." Park | | | 1995. tic Nomination." National Register of | | | | | |
| Historic Places Inventory, Nom | | | no recommendo de recordo de la constanción de la | | | | | |
| | | | | | | | | |
| 4 ARCHITECTURAL DESCRI | PTION & INTEGRITY | | | | | | | |
| Building Type and/or Style: Hall | -Parlor / Vernacular st | tyle | No. Stories: 1 & 1 ½ | | | | | |
| Additions: □ none □ minor ☑ | | | ninor | | | | | |
| Number of associated outbuilding | ngs and/or structures: | ☐ accessory building(s), # | #; | | | | | |
| General Condition of Exterior Materials: | | | | | | | | |

Researcher/Organization: Dina Blaes/Park City Municipal Corporation Date: November, 08

| ☑ Good (Well maintained with no serious problems apparent.) | | | | | | | | | | | |
|---|--|--|--|--|--|--|--|--|--|--|--|
| ☐ Fair (Some problems are apparent. Describe the problems.): | | | | | | | | | | | |
| ☐ Poor (Major problems are apparent and constitute an imminent threat. Describe the problems.): | | | | | | | | | | | |
| □ Uninhabitable/Ruin | | | | | | | | | | | |
| Materials (The physical elements that were combined or deposited during a particular period of time in a particular pattern or configuration. Describe the materials.): Site: Site drops sharply from the finished roadway. Includes mature trees and shrubs. | | | | | | | | | | | |
| Foundation: Assumed to be concrete based on an early photograph. | | | | | | | | | | | |
| Walls: Clad in wood drop siding and corner boards. | | | | | | | | | | | |
| Roof: Side gable with long rear shed extension is sheathed in metal standing seam material. | | | | | | | | | | | |
| Windows: Windows include small fixed casement windows on the rear elevation and doubled-hung wood units on the side. | | | | | | | | | | | |
| Essential Historical Form: ☑ Retains □ Does Not Retain, due to: | | | | | | | | | | | |
| Location: ☑ Original Location ☐ Moved (date) Original Location: | | | | | | | | | | | |
| Design (The combination of physical elements that create the form, plan, space, structure, and style. Describe additions and/or alterations from the original design, including datesknown or estimatedwhen alterations were made): The one-story frame hall-parlor house has been modified significantly. A 1978 Structure/Site form indicates possible minor additions the original house, but pre-1995 a large addition was constructed to the south. The changes to the original house are minor but the construction of such a large side addition diminishes the site's original character. | | | | | | | | | | | |
| Setting (The physical environmentnatural or manmadeof a historic site. Describe the setting and how it has changed over time.): The setting has been significantly altered by the construction of a 1 ½ story addition to the south side of the original structure. The addition includes a two-car garage and large paved parking area. | | | | | | | | | | | |
| Workmanship (The physical evidence of the crafts of a particular culture or people during a given period in history. Describe the distinctive elements.): Though the physical evidence from the period that defines this as a typical Park City mining era house-the simple methods of construction, the use of non-beveled (drop-novelty) wood siding, the plan type, the simple roof form, the informal landscaping, the restrained ornamentation, and the plain finishesremain on original part of the house. | | | | | | | | | | | |
| Feeling (Describe the property's historic character.): The physical elements of the site, in combination, do not effectively convey a sense of life in a western mining town of the late nineteenth and early twentieth centuries. | | | | | | | | | | | |
| Association (Describe the link between the important historic era or person and the property.): The Hall-Parlor house form is the earliest type to be built in Park City and one of the three most common house types built in Park City during the mining era; however, the extent of the alterations to the main building diminishes its association with the past. | | | | | | | | | | | |
| The extent and cumulative effect of alterations to the site render it ineligible for listing in the National Register of Historic Places. | | | | | | | | | | | |
| 5 SIGNIFICANCE | | | | | | | | | | | |
| Architect: ☑ Not Known ☐ Known: (source:) Date of Construction: c. 1900 ¹ | | | | | | | | | | | |
| Builder: ☑ Not Known □ Known: (source:) | | | | | | | | | | | |

¹ Summit County Tax Assessor.

The site must represent an important part of the history or architecture of the community. A site need only be significant under one of the three areas listed below:

| 4 | | | | | | _ | | |
|---|---|----|----|-----|--------|----|----|---|
| 1 | н | 10 | tΛ | rı | \sim | Εı | ra | • |
| | | ıo | w | יוו | • | _ | а | |

☑ Mature Mining Era (1894-1930)

☐ Mining Decline & Emergence of Recreation Industry (1931-1962)

Park City was the center of one of the top three metal mining districts in the state during Utah's mining boom period of the late nineteenth and early twentieth centuries, and it is one of only two major metal mining communities that have survived to the present. Park City's houses are the largest and best-preserved group of residential buildings in a metal mining town in Utah. As such, they provide the most complete documentation of the residential character of mining towns of that period, including their settlement patterns, building materials, construction techniques, and socio-economic make-up. The residences also represent the state's largest collection of nineteenth and early twentieth century frame houses. They contribute to our understanding of a significant aspect of Park City's economic growth and architectural development as a mining community.²

- 2. Persons (Describe how the site is associated with the lives of persons who were of historic importance to the community or those who were significant in the history of the state, region, or nation):
- 3. Architecture (Describe how the site exemplifies noteworthy methods of construction, materials or craftsmanship used during the historic period or is the work of a master craftsman or notable architect):

6 PHOTOS

Digital color photographs are on file with the Planning Department, Park City Municipal Corp.

Photo No. 1: Northwest oblique. Camera facing southeast, 2006.

Photo No. 2: Addition. Camera facing northeast, 2006.

Photo No. 3: Northwest oblique. Camera facing southeast, 1995.

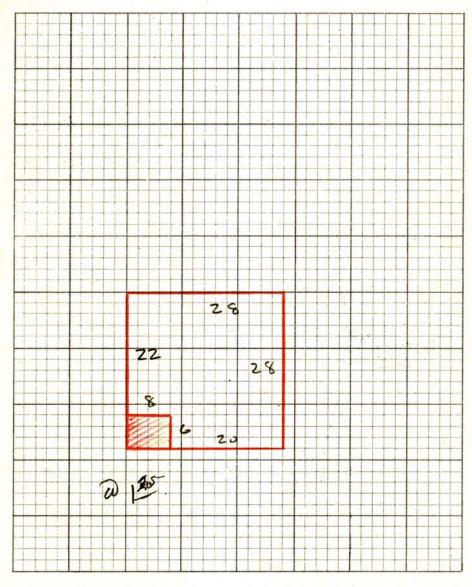
Photo No. 4: Addition. Camera facing northeast, 1995.

Photo No. 5: Northwest oblique. Camera facing southeast, tax photo.

² From "Residences of Mining Boom Era, Park City - Thematic Nomination" written by Roger Roper, 1984.

Serial No. PC 66

| Location | NOW W | 117/ | / 11)= | odside |
|--|--|------------------|-----------|-----------|
| Kind of Bldg. | St. : | No. 7 | Wood | |
| Class | Type 1 | G THE DESTREE | Factor | X% Totals |
| Stories Dimensions | Cu. Ft | | Factor | |
| x x | | 736 | | \$ 1504 |
| x x | | | | |
| x x | | | | |
| Gar.—Carport x | _FlrWa | lls Cl | | |
| | on of Buildings | - 7 | Additions | |
| Foundation—Stone | Conc. | None 1 | | |
| Ext. Walls Ost S | | | | |
| Insulation—Floors | | | | |
| Roof Type | | | | |
| Dormers-Small | | | | |
| Bays - SmallM | | | 48 | |
| Porches - Front | | | 10 | |
| Rear | | | | * |
| Porch | | | | |
| Metal Awnings | | | | • • |
| Basement Entr. | | | | |
| 7 | | | 50 | 39 = |
| Cella -Bsmt. — 1/4 1/3 1/2 3/ | 3 % Full F | loor _Co | ,,0 | |
| Bsmt. AptRoom | | | | |
| Attic Rooms Fin. | Untin | | | |
| Class | Tub | Trays | | () |
| | Shr. St | | 21- | |
| The second secon | Garba | | 315 | |
| Built-in-Appliances | | \2 | | - |
| Heat-Stove H.A | _Steam St | krBlr. X | - | _ |
| Oil Gas X Coa | | | | 4 |
| Air Cond. | | | | |
| Finish— FirH | Id. Wd | | | |
| Floor- Fir Hd. | . Wd | Other | | 4 |
| CabinetsMan | itels | | - | - |
| Tile - WallsW | ainseot | Floors | | |
| Storm Sash- Wood D | _ S; Meta | al D S | | 1 |
| | | | - | 1 |
| | 25 II-17 | | 11.00 | 8 7 4 |
| Total Additions | | | 413 | |
| | vg. 5g Cu | urrent Value | | \$ 1917 |
| A | ge 57 Co | mmission Adj. | % | |
| Inf. by Owner - Tenar | | Bldg. Value | r 1 20 m | |
| N AND COLUMN TO THE PARTY OF TH | De | epr. Col 1 2 3 4 | | 8 575 |
| Remodel Year Est. | 100 | Carport — Facto | | |
| Cars Floor | | | | |
| Size- 10 x 19 | | | | 37 |
| Someone . | 180 | | | |
| Other | | Total Buildi | ng Value | 8 |
| | | | 331 | 43. |



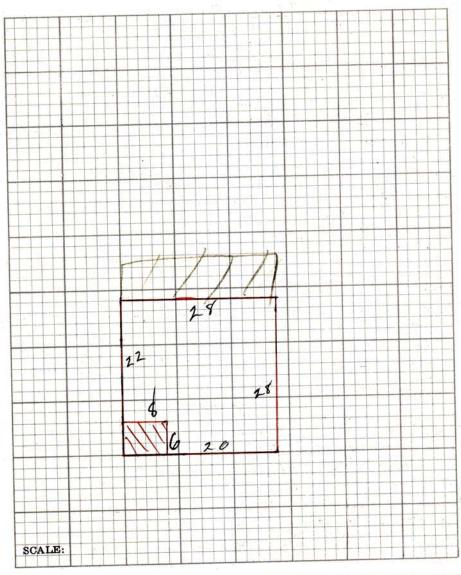
| RESIDENTIAL OUT BUILDINGS | Age | Size | Area | Fac- tor | Cost | Depr. Value |
|---------------------------|-------|------|------|-------------|------|----------------|
| | | x | | | | |
| | | x | | | | |
| | | x | | | | |
| | | x | | | | |
| | | х | | | | |
| TOTAL | 1 . 5 | | | | | |

| Remarks: | | | |
|----------|------|--------|--|
| | | 10 | |
| | | | |
| | | | |
| | - 1 | | |

| | 1 | | | 1 | 1 | 10 | | * | | - | - | 1 | - 1 | |
|-------------|---|--|--------|-----------|-------|----------|-------|---------|--|--------|-----------|-------|----------|--|
| 61 | | | | | | | | 61 | | | | | | |
| 61 | | | | | | | | 61 | | | | | | |
| 61 | | | | | | | | 61 | | | | | | |
| 61 | | | | | | | | 61 | | | | | | |
| 61 | | | | - | | | | 61 | | | | | | |
| 61 | | | | | | | | 2961 | | 37 | 575 | 612 | 245 | |
| 61 | | | | | | | | 1961 | | 37 | 515 | 219 | SHZ | |
| 61 | | | | 1,61 | | | | 0961 | | 37 | 515 | 612 | 245 | |
| 61 | | | | | | | | 1959 | | 37 | 575 | 612 | 245 | |
| 61 | | | | | | | | 8561 | | 37 | 515 | 612 | 245 | |
| KIND OF | | | GARAGE | RESIDENCE | TOTAL | ASSESSED | YALVE | KIND OF | | GARAGE | RESIDENCE | TOTAL | ASSESSED | |



| wners Name | | |
|---|----------------|----------------|
| cocation — Res St. No. 424 | 1 11100 | dside |
| find of Bldg. Res St. No. 414 | 310 | x 94 % |
| Class. 3 Type 1 2(3/4. Cost \$ 3 | Totals | Totals |
| Stories Dimensions Sq. Ft. Factor | | |
| x x 736 s | 3/// | \$ |
| x x | | |
| x x | | |
| Att. Gar.—C.Px Flr Walls Cl | Additions | Additions |
| Description of Buildings | Additions | |
| Foundation—StoneConc, \(\frac{\frac{1}{2}}{2}\) | | |
| Fut Walls Sid | | |
| Roof Type Gab Mtl. Pato RK | | |
| Dormers—Small Med Large | | |
| Rays_Small Med Large. | /- | |
| Bays—Small Med Large Porches—Front 48 @ /25 | 60 | |
| Rear@ | | |
| Porch@ | | |
| Planters @ | | |
| Ext. Base. Entry@ | | |
| Cellar Bsmt. — 1/4 1/2 1/2 % 3/4 Full Floor | | 1 |
| Bsmt. Gar. | | |
| Basement-Apt Rms Fin. Rms | | |
| Attic Rooms Fin Unfin | | |
| Tub Trays | | |
| Rasin Sink/ Toilet | 460 | |
| Plumbing Wtr. Sftr. Shr. St. O.T. | - | |
| Dishwasher Garbage Disp | | |
| Heat—Stove H.A FA Z HW Stkr Elec | 326 | |
| Oil Gas Coal Pipeless Radiant | | |
| Air Cond - Full Zone | - | |
| Finish_Fir. Hd. WdPanel | | |
| Floor-Fir. Hd. Wd Other | + | |
| Cabinets/ Mantels | | |
| Tile-WallsWainscot Floors | + | |
| Storm Sash-Wood DS; Metal DS | | |
| Awnings — Metal Fiberglass | | |
| | | |
| | | |
| | | |
| Total Additions | 846 | |
| Year Built 1898 Avg. 1. 1898 Replacement Cost | 3957 | |
| Year Built. Age 2. Obsolescence | | - |
| Wwner Tenant Adj. Bld. Value | A Like of tops | |
| Inf. by Neighbor Record-Est. Conv. Factor | 110 | 10 |
| Replacement Cost—1940 Base | 115 | |
| Depreciation Column 2 3 4 5 6 | 6 | 2 |
| 1940 Base Cost, Less Depreciation | | |
| | | |
| Total Value from reverse side Total Building Value | ie \$ | , |
| | | 1 9 1063 |
| Appraised ① /6-/7- 19 68 By / | ZAX DEC | Sec. 21. 48. 6 |



| RESIDENTIAL OUT BUILDINGS | Age | Size | Area | Fac- tor | Cost | Conv. Fac. | Adj. Cost | Depr. Value |
|---------------------------|--------|---------|--------------|-------------|------|---------------|--------------|----------------|
| | 4 | x | | | | .47 | | 1 |
| | | x | | | | .47 | | |
| * 1 | | x | | | | .47 | | |
| | | x | | | | .47 | | |
| | | x | | | | .47 | | 14.11 |
| | | х | y. | | | .47 | | |
| Size x Age | x | _% Depr | ٠. ـــــــــ | 4 | | | | |
| REMARKS | | | | | | | | |
| | | | 1 | | | | - | |
| | | | | | | | 1. | |
| TC-74 REV. 61 | MISSIC | N. | | | | | | 9 |

STATE OF UTAH - STATE TAX COMMISSION



SU-10-157 Site No. __

Utah State Historical Society Historic Preservation Research Office

Structure/Site Information Form

| red a | en y standar ennymen kom e tek e e dan sterre er stationen kontaktivat her det e e stationen et e e e statione | edier Berkehrt wir der Schreiber im William der Schreiber der Schreiber werden zu gewennehme zu der gegen der s | | | HERDER STEEL S |
|-------------------|---|--|---|------------------------------|---|
| DENTIFICATION | Street Address: | 424 Woodside Ave. | | Plat _{PCS} Bl. 4 Lo | ot ₂₆₋₂₇ |
| CATI | Name of Structure: | The state of the s | | T. R. S. | |
| TIFIC | Present Owner: | Esther Anderson | | UTM: | |
| IDEN | Owner Address: | P.O. Box, Park City, | 84060 | Tax #: PC-66 | |
| 2 | Original Owner: | galar der Aussahreiten eig Signati einer differen ein der Aussa der eine Steinber der Genetische der Steinber | Construction Date: @189 | Demolition Date | |
| | Original Use: | residential | 3 | | |
| N/US | Present Use: | | | Occupants: | |
| AGE/CONDITION/USE | ☑ Single-Family☑ Multi-Family☑ Public☑ Commercial | ☐ Park☐ Industrial☐ Agricultural☐ | ☐ Vacant ☐ Religious ☐ Other | | |
| AGE/0 | Building Condition: Excellent Good Deteriorated | □ Site □ Ruins | Integrity: Unaltered Minor Alterations Major Alterations | | NAME OF THE OWNER O |
| a constant | Preliminary Evaluati | ion: | Final Registe | er Status: | |
| STATU | ☐ Significant Contributory Not Contributory Intrusion | | □ National Landm □ National Regist □ State Register | | PARTY SAN TANKS OF THE SAN |
| A. | Photography: Date of Slides: 11/7 Views: Front © Side □ F | | Date of Photographs: Views: Front □ Side □ Re | ear 🗆 Other 🗆 | j 0 |
| ATIC | Research Sources: | | | | |
| DOCUMENTATION | ☐ Abstract of Title Plat Records Plat Map Tax Card & Photo Building Permit Sewer Permit Sanborn Maps 1889, | | teru of U Librar s □ BYU Library □ USU Library □ SLC Library | ogical Society ry | |
| | 190 | 07. | | | |

Bibliographical References (books, articles, records, interviews, old photographs and maps, etc.):

Summit County Records.

Desert News, April 3, 1915,p.3.

Architect/Builder: unknown

Building Materials:wood

Building Type/Style:

residential

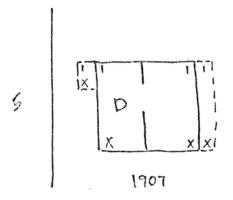
Description of physical appearance & significant architectural features:

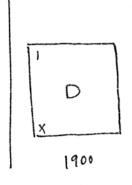
(Include additions, alterations, ancillary structures, and landscaping if applicable)

One-story frame with a gable roof and sloping rear. Window placements appear to have changed little. Tax photographs indicate that the chinmey, located on the north end, has remained the same since the 1940's.

Sanborn Map sketches show a possible alteration and/or additions between 1900-

1907.





Different in 1889.

6

Statement of Historical Significance:

- ☐ Aboriginal Americans
- ☐ Agriculture
- ☐ Architecture
- ☐ The Arts
- □ Commerce

- □ Communication
- □ Conservation
- □ Education
- ☐ Exploration/Settlement
- □ Industry

- □ Military
- □ Mining
- □ Minority Groups
- □ Political
- ☐ Recreation

- □ Religion
- □ Science
- □ Socio-Humanitarian
- □ Transportation

This structure is also contributory to the Park City residential district; but in addition helps to illustrate how early housing was constructed to adapt to the steep terrain that exists in the area.

In the early 189's the lot belonged to C.W. Allen; and in 1896 sold by Charles Allen to Chelsey C. Barker. William T. Backus became an owner in the 1900's. Fraser Buck, of the firm Welsh, Driscoll and Buck, and local author, purchased the property in 1914 from William Dickett, Finally, in 1916 sold to Erick Anderson.

Chesley C. Barker was an engineer for the Daly-West Mine for more than twenty-five years, and was considered well versed in mine hoists and pumps. He was also a member of the Park City lodge Knights of Pythias.

