# PARK CITY MUNICIPAL CORPORATION PLANNING COMMISSION

CITY HALL, COUNCIL CHAMBERS MARCH 28, 2012



# **AGENDA**

MEETING CALLED TO ORDER - 5:30 PM ROLL CALL		
ADOPTION OF MINUTES OF MARCH 14, 2012		5
PUBLIC COMMUNICATIONS – Items not scheduled on the regular agenda		
STAFF AND BOARD COMMUNICATIONS/DISCLOSURES		
CONTINUATION(S) – Public hearing and continuation as outlined below		
7700 Marsac Ávenue – Subdivision	PL-10-01070	
Public hearing and continuation to April 25, 2012		
7700 Marsac Avenue - Condominium Conversion	PL-10-01071	
Public hearing and continuation to April 25, 2012		
REGULAR AGENDA - Discussion, public hearing, and possible action as outlined	below	
455 Park Avenue – Plat Amendment	PL-12-01478	31
Public hearing and possible recommendation to City Council		
Quinn's Junction Partnership – Annexation	PL-12-01473	43
Public hearing and discussion and continuation to April 11, 2012		
ADJOURN		

A majority of Planning Commission members may meet socially after the meeting. If so, the location will be announced by the Chair person. City business will not be conducted.

Pursuant to the Americans with Disabilities Act, individuals needing special accommodations during the meeting should notify the Park City Planning Department at (435) 615-5060 24 hours prior to the meeting.

Planning Commission - March 28, 2012

Page 1

MINUTES - MARCH 14, 2012

PARK CITY MUNICIPAL CORPORATION PLANNING COMMISSION MEETING MINUTES COUNCIL CHAMBERS MARSAC MUNICIPAL BUILDING MARCH 14. 2012

### **COMMISSIONERS IN ATTENDANCE:**

Chair Charlie Wintzer, Brooke Hontz, Julia Pettit, Adam Strachan, Jack Thomas, Nann Worel

### EX OFFICIO:

Thomas Eddington, Planning Director; Kirsten Whetstone Planner; Matt Evans, Planner; Francisco Astorga, Planner; Polly Samuels McLean, Assistant City Attorney; Mark Harrington, City Attorney

The Planning Commission held a site visit at the Quinn's Junction Partnership Annexation area prior to the meeting.

#### REGULAR MEETING

#### **ROLL CALL**

Chair Wintzer called the meeting to order at 5:30 p.m. and noted that all Commissioners were present except Commissioner Savage who was excused. Commissioner Pettit arrived later in the meeting.

### **ADOPTION OF MINUTES**

### February 8, 2012

MOTION: Commissioner Hontz moved to APPROVE the minutes of February 8, 2012. Commissioner Worel seconded the motion.

VOTE: The motion passed unanimously by all who attended the February 8<sup>th</sup> meeting. Commissioner Strachan abstained since he was absent from that meeting.

### February 22, 2012

MOTION: Commissioner Hontz moved to APPROVE the minutes of February 22, 2012. Commissioner Worel seconded the motion.

VOTE: The motion passed unanimously by all who attended the February 22<sup>nd</sup> meeting. Commissioner Thomas abstained since he was absent from that meeting.

### STAFF/COMMISSIONER COMMUNICATIONS AND DISCLOSURES

Director Eddington reported that work on the General Plan was going well. The Staff would update the Planning Commission in April or May and begin to schedule additional work sessions.

Chair Wintzer stated that a site visit to Daly Avenue was the first time he had driven past the house on the west side of Daly that appears to be half in the street. Director Eddington believed the address was 118 Daly Avenue. Chair Wintzer asked the Staff to verify the address, take pictures and return to the Planning Commission with an explanation of why the house was allowed in its current scale, mass, etc.

Chair Wintzer requested that the public hearing and discussion on the Quinn's Junction Annexation be moved to the last item on the agenda.

MOTION: Commissioner Hontz moved to relocate the Quinn's Junction Partnership Annexation item to the last item on the agenda. Commissioner Thomas seconded the motion.

VOTE: The motion passed unanimously.

#### **PUBLIC INPUT**

There were no comments.

# **REGULAR AGENDA - DISCUSSION/PUBLIC HEARINGS/ POSSIBLE ACTION**

## 1. <u>543 Woodside Avenue – Plat Amendment</u> (Application #PL-11-01417)

Planner Matt Evans reviewed the request for a plat amendment at 543 Woodside Avenue. The request was to combine two parcels into one lot. The Staff report contained the Staff's analysis. The analysis also included an existing historic home and historic shed. The purpose of the plat amendment is to allow for an addition to the home, which would come back as a separate application.

The Staff recommended that the Planning Commission conduct a public hearing and consider forwarding a positive recommendation to the City Council for this plat amendment.

Chair Wintzer opened the public hearing.

There was no comment.

Chair Wintzer closed the public hearing.

MOTION: Commissioner Thomas moved to forward a POSITIVE recommendation to the City Council for the plat amendment at 543 Woodside Avenue based on the Findings of Fact, Conclusions of Law, and Conditions of Approval contained in the draft ordinance. Commissioner Strachan seconded the motion.

### Findings of Fact – 543 Woodside Avenue

- 1. The property is located at 543 Woodside Avenue within the Historic Residential (HR- )1 Zoning District.
- 2. The HR-1 Zoning District allows for detached single-family dwelling units as a permitted use.
- 3. The property is shown on the Historic Sites inventory as a "Landmark Site" and includes a 971 square foot mining era home constructed in 1894. The property also contains a 277 square foot detached accessory structure that was built between 1900 and 1927, and is also on the inventory as a historic structure.
- 4. The applicants are requesting to adjoin two lots of record into one Lot for the purpose of a future additional development and improvement of the home.
- 5. The plat amendment is necessary in order for the applicant to obtain a building permit for the proposed addition, which includes the addition of a garage under the existing main level, and a small addition the rear of the home.
- 6. The amended plat will create one new 3,750 square foot lot.
- 7. The existing historic home and accessory building meet all current setback requirements. The existing home meets current height requirements, and the existing accessory structure exceeds the maximum height requirement by one-foot (1).
- 8. The applicant has a concurrent Historic Design Review application for a significant remodel of the home, including the addition of a third level for a new garage and additional living space to the rear of the existing home. Compliance with adopted Design Guidelines for Historic Districts and Historic Sites shall be required.

### Conclusions of Law – 543 Woodside Avenue

- 1. There is good cause for this plat amendment.
- 2. The plat amendment is consistent with the Park City Land Management Code and applicable State law regarding subdivisions.
- 3. Neither the public nor any person will be materially injured by the proposed plat amendment.
- 4. Approval of the plat amendment, subject to the conditions stated below, does not adversely affect the health, safety and welfare of the citizens of Park City.

### Conditions of Approval – 543 Woodside

- 1. The City Attorney and City Engineer will review and approve the final form and content of the plat amendment for compliance with State law, the Land Management Code, and the conditions of approval, prior to recordation of the plat.
- 2. The applicant will record the plat amendment at the County within one year from the date of City Council approval. If recordation has not occurred within one year's time, this approval for the plat will be void, unless a complete application requesting an extension is made in writing prior to the expiration date and an extension is granted by the City Council.
- 3. No building permits for the expansion of the existing home will be granted until the plat amendment is recorded with the Summit County Recorder's office.
- 4. Modified 13-D sprinklers will be required for renovation of the existing structure.
- 5. A 10-foot wide public snow storage easement will be provided along the frontage of the property.

### 2. <u>920 Norfolk Avenue – Plat Amendment</u> (Application #PL-11-01231)

Planner Evans reviewed the application for a plat amendment at 920 Norfolk Avenue. The request was to combine seven existing Snyder Addition lots into three new lots. An existing historic home is located on what would become Lot 1. Lots 2 and 3 are vacant and would be future buildable lots. The acreage for Lot 3 would remain the same. Lot 2 would be a combination of one full parcel and one half parcel. Lot 1 would be the combination of one full parcel and two half parcels. If the proposed plat amendment occurred, Lot 1, with the existing home, would have a wider side yard to the south. The Staff report contained an analysis of the maximum building footprint for each lot. The applicants propose to submit future applications to build on Lots 2 and 3.

The Staff recommended that the Planning Commission conduct a public hearing and consider forwarding a positive recommendation to the City Council for this plat amendment.

Commissioner Hontz asked about the shaded areas shown on Lots 2 and 3. Planner Evans replied that the shaded area was an existing sewer easement.

Commissioner Thomas requested larger drawings for future Staff reports. Chair Wintzer liked the color wheel drawing because it was easy to understand. He referred to another page and requested that the applicant "dot in" the new property lines. Commissioner Thomas understood that the existing fence would be approximately 20 feet to the north of the new lot line.

Commissioner Hontz asked if there was any discussion as to why the applicant did not split Lots 2 and 3 down the middle. As proposed, the structures on Lot 2 and Lot 3 would be smaller structures than the existing structure on Lot 1.

Commissioner Hontz referred to the conditions of approval and standard City language that requires a ten-foot wide public snow storage easement to be provided along the frontage of the

property. She wanted to know if that meant the City could dump snow on these private lots. Chair Wintzer stated that the former City Engineer, Eric DeHaan, drafted that standard language many years ago. Director Eddington explained that the City uses the front of most properties in Old Town for snow storage unless the property has a driveway. In those cases, snow is pushed off to the side. Commissioner Pettit clarified that the front setback was not setback from the snow storage.

In driving the roads, Commissioner Hontz thought it was important to think about where snow would go as lots get built out. Commissioner Pettit concurred. She wanted it clear that as they continue to see the build out in Old Town, they continue to see pressure for snow storage options and opportunities. Commissioner Pettit thought the City should look at increasing the setbacks to allow for snow storage on the owner's lot instead of in the street or on their neighbor's property. It was not a conversation for this application, but they need to address the issue and relook at setbacks.

Chair Wintzer opened the public hearing.

There was no comment.

Chair Wintzer closed the public hearing.

MOTION: Commissioner Thomas moved to forward a POSITIVE recommendation to the City Council for the plat amendment at 920 Norfolk Avenue, based on the Findings of Fact, Conclusions of Law a Conditions of Approval found in the draft ordinance. Commissioner Strachan seconded the motion.

VOTE: The motion passed unanimously.

### Findings of Fact – 920 Daly Avenue

- 1. The property is located at 920 Norfolk Avenue within the Historic Residential (HR-1) Zoning District.
- 2. The HR-1 Zone District allows for detached single-family dwellings as a permitted use.
- 3. The existing 1,840 square foot home known as the "Fred Larson House" was built in 1892 and is shown on the Historic Sites inventory as a "Landmark Site".
- 4. The proposed amended plat will solve existing non-conformities associated with the existing home, including the fact that the home currently straddles two (2) property lines and has a one-foot (1) side-yard setback between it and the existing lot line. The new amended plat will erase the lot lines the home now straddles, and will create a new thirty-eight foot (38') side-yard setback.
- 5. The existing home will continue to have a legal-nonconforming 4.5 side-yard setback to the north property line of proposed Lot 1. Five feet is the current setback requirement in the HR-1 Zone.

- 6. The proposed amended plat combines existing Lot 27 through 31 of Block 10 of the Snyder's Addition (five existing lots) into three new lots.
- 7. There are existing street improvements currently existing in front of the property along Norfolk Avenue, including asphalt, gutter and a sidewalk.
- 8. Any new construction on any of the Lots will require approval through the Historic Design Review (HDDR) process, as well as any future additions to the existing historic home.
- 9. Conformity with the Design Guidelines for Historic Districts and Historic Sites adopted in 2009 will be required for any new construction or additions and exterior remodeling of the existing historic home.
- 10. The existing historic home has no available off-street parking, however, none are required due to the fact that the home is historic, and historic homes are exempt from off-street parking requirements.

### Conclusions of Law- 920 Norfolk

- 1. There is good cause for this plat amendment.
- 2. The plat amendment is consistent with the Park City Land Management Code and applicable State law regarding subdivisions.
- 3. Neither the public nor any person will be materially injured by the proposed plat amendment.
- 4. Approval of the plat amendment, subject to the conditions stated below, does not adversely affect the health, safety and welfare of the citizens of Park City.

### Conditions of Approval – 920 Norfolk

- 1. The City Attorney and City Engineer will review and approve the final form and content of the plat amendment for compliance with State law, the Land Management Code, and the conditions of approval, prior to recordation of the plat.
- 2. The applicant will record the plat amendment at the County within one year from the date of City Council approval. If recordation has not occurred within one year's time, this approval for the plat will be void, unless a complete application requesting an extension is made in writing prior to the expiration date and an extension is granted by the City Council.
- 3. No building permits shall be issued for additions to the existing home, or for new homes on the adjoining lots, until the subdivision is recorded.

4. A 10-foot wide public snow storage easement will be provided along the frontage of the property.

### 3. 269 Daly Avenue – Plat Amendment

Planner Evans reviewed the application for a plat amendment at 269 Daly Avenue. The applicant proposes to combine two metes and bounds parcels located within the original Millsite Reservation to Park City, into one lot of record. The property has an existing historic home located five feet off the right-of-way, as well as an existing historic shed/garage. The applicant would like to do a small addition to the rear of the home.

Planner Evans stated that the area with the existing Parcel 2 exceeds 30% slope; therefore, anything over a 1,000 square feet would require a steep slope conditional use permit. Because the existing home is historic there are no opportunities for it to be moved anywhere else on the lot. Any additions would be to the rear and into the 30% slope area.

Planner Evans remarked that other plat amendments have been done on Daly Avenue, and the Staff looked at restrictions on footprints and home size. In many cases two lots were combined side by side. The plat amendment request for 269 Daly was different because there would be no development in the front of the house. The Historic District Design Guidelines addressed the issues related to the front of the house and the inability to move the house forward. The Staff was not recommending a footprint maximum because that issue would be addressed if and when an application was submitted for an addition over 1,000 square feet.

Chair Wintzer opened the public hearing.

There was no comment.

Chair Wintzer closed the public hearing.

Commissioner Hontz noted that the parcels were not side by side, so there is no street access for the lot behind. The lot behind is extremely steep and very wooded. She believed this was a different situation from previous plat amendments. Commissioner Hontz noted that the Analysis on page 172 of the Staff report states that the rear parcel alone is not buildable. It also states that the existing historic structure cannot be moved. She pointed out that unless the area is expanded and combined into one lot, nothing could be done on the rear lot under those assumptions. The analysis further states that there is little or no economic viability for the rear parcel to remain unadjoined to the primary parcel. She believed that statement was inaccurate based on the new TDR ordinance. Per the ordinance, the lot qualifies to be calculated for at least one TDR credit. Based on the assumption of selling the TDR, there would be some economic return from doing nothing on the lot. Commissioner Hontz questioned whether the applicant had been informed of the TDR option.

Commissioner Pettit noted that the Staff report from the Henry home was attached to the Staff report for 269 Daly because it was a similar situation. She believed the Henry home was different because it was a historic structure that had been panelized and there was the ability to move the

structure forward. Commissioner Pettit had concerns about creating a lot of this size in this neighborhood. The checks and balances in place today may not be there in the future. She was concerned about creating a future opportunity to build something that unravels the historic character of a very unique part of town. Commissioner Pettit questioned why they had not come forward with a proposal that was similar to what was done with the Henry property to be consistent and fair.

Planner Evans explained that since the time of the Henry home approval, the Steep Slope CUP process was amended, which gave the Planning Commission much more latitude in considering Steep Slope CUPs.

Commissioner Pettit remarked that one of the problems with the CUP process is that the use is allowed if the impacts can be mitigated. She disagreed that the Planning Commission has latitude and control when the applicant has the ability to come in and demonstrate mitigated impacts. Commissioner Pettit believed the Planning Commission has more power to meet the guidelines and purpose statements of the Code through the plat amendment process, because it is a different standard of review and analysis. She was not comfortable trusting that the Steep Slope CUP process would protect the property from action taken this evening. Steps are taken at this level of the process to implement the purpose statements and the objective to preserve the historic character of the neighborhood. Commissioner Pettit was inclined to allow the applicant latitude to do what needs to be done at the rear of the property to preserve the historic home; however, she did not want to create a situation that might enable an unintended consequence in the future. Commissioner Pettit suggested that the Planning Commission discuss whether there could be an appropriate limitation that would be fair to the applicant.

Commissioner Hontz understood that when the application was submitted the applicant was unaware that the TDR existed. She suggested that the applicant weigh the HDDR review and the Steep Slope CUP process versus the TDR process. Commissioner Hontz thought it was important to provide the applicant with information regarding the TDR option.

Commissioner Pettit disclosed that she lives on Daly Avenue in a home that is situated similar to the home at 269 Daly Avenue. It sits back from the road the same distance and there is a parcel behind. She understood the dilemma, which was why she was trying to find a fair solution for the applicant. At the same time, she also wanted to be fair and consistent with the way previous applications were handled on the street.

Commissioner Hontz disclosed that she lives on Daly Avenue, however, she did not live close enough to receive the 300 foot notice.

Commissioner Worel asked about the TDR notification process. Director Eddington replied that the TDR process was started last March. There is no formal noticing process, but applicants are informed when there is the opportunity for a TDR. He acknowledged that sometimes the Staff may forget to mention that option. The TDR is addressed on a case by case issue. If an applicant is interested, they can request a determination of development credit opportunity on the site. The Staff conducts the analysis based on square footage and what the sending zone allows. The Staff then sends a letter to the applicant outlining their capacity for development credits.

Chair Wintzer concurred with the concerns expressed by Commissioners Pettit and Hontz. He suggested that the Planning Commission direct Staff to look at ways to potentially mitigate those concerns. It would also allow the applicant the opportunity to make a decision based on options and come back with their request. The Commissioners concurred.

MOTION: Commissioner Pettit moved to CONTINUE the 269 Daly Avenue Plat Amendment application to April 11, 2012. Commissioner Hontz seconded the motion.

VOTE: The motion passed unanimously.

# 4. <u>1790 Bonanza Drive – CUP for a communications facility</u> (Application #PL-11-01406)

Director Eddington disclosed that at the request of the Planning Commission, the Staff worked with Jack Thomas and met with the applicant to come up with design opportunities.

Planner Francisco Astorga reviewed the application for a conditional use permit for 1790 Bonanza Drive. At the last meeting the Planning Commission held a public hearing and provided input and direction to the Staff and the applicant regarding specific components of the application. The concern mainly addressed the addition towards the east end of Building One on the elevator shaft tower.

Planner Astorga stated that the Land Management Code indicates that an architectural feature similar to a clock tower, etc., may qualify for a building height exception. He noted that the applicant was requesting a height exception.

The Staff recommended that the Planning Commission consider approving the conditional use permit based on the findings of fact, conclusions of law and conditions of approval outlined in the Staff report.

Commissioner Worel noted that page 136 of the Staff report stated that AT&T subscribers suffer as a result of the topography from a distant cellular site. She asked if other carriers have a similar problem with the topography. Don Shively, representing AT&T, explained that the location of other sites on Kearns Boulevard and around bends does not carry the signal as well. Service is controlled by the radio frequency, which is a line of sight as opposed to making bends around corners or over topography.

Chair Wintzer opened the public hearing.

Mary Cook, a resident in the Homestake Condo Complex, stated that after the last meeting she contacted Verizon and complained about the interruption of service for residents who use Verizon. She asked if Verizon wanted to look at AT&T's plan for the area and whether the residents should consider changing to AT&T. She had not heard back from Verizon. However, the person she spoke with had passed on her suggestion to one of his interns who would be doing some research. Ms. Cook pointed out that there may be further development coming out of this situation. Ms. Cook reiterated the health concerns she expressed at the last public hearing. She agreed that AT&T needed to provide better service. She asked if anyone had considered putting towers on top near

the water tank because it would put the signal up higher and provide better service down the whole of Kearns Boulevard.

Chair Wintzer closed the public hearing.

Commissioner Thomas reported that he had met with the applicant regarding the element on top of the tower. He initially raised the issue of the faux stone, and believed the applicant had come a long ways in creating something much better. Commissioner Thomas wanted to make sure the red color would not be as bright as the image shown on the rendering. It should match the existing red of the structure. Commissioner Thomas stated that his concerns had been addressed and he was comfortable with the design.

Commissioner Pettit appreciated the letter that was included in the Staff report regarding compliance with the FCC requirements. For her personally, it alleviated some of the concerns that were raised at the last meeting.

Assistant City Attorney McLean noted that Commissioner Pettit had requested that the Staff look at whether or not Federal law preempted localities from regulating certain aspects. She reported that the Federal Code states, "No local government may regulate the placement, construction, or modification of personal wireless services facilities on the basis of environmental effects of radio frequency emissions to the extent that such facilities comply with the Commission's regulations concerning such a mission". Ms. McLean clarified that the language was only to that specific point. The Planning Commission has the right to regulate other aspects of the application.

MOTION: Commissioner Thomas moved to APPROVE the conditional use permit for the telecommunications facility at Rail Central consistent with the findings of fact, conclusions of law and conditions of approval contained in the Staff report. Commissioner Pettit seconded the motion.

VOTE: The motion passed unanimously.

### Findings of Fact – 1790 Bonanza Drive

- 1. The site is located at 1790 Bonanza Drive.
- 2. The site is with the General Commercial (GC) District.
- 3. The current use of the property is a two (2) story mixed use office and retail building.
- 4. A telecommunication Antenna is a conditional use in the GC District.
- 5. The applicant requests to build an enclosed antenna and also an addition on the front façade, west side, of Building One to locate the necessary equipment associated with the requested use.
- 6. Telecommunication antennas require a Conditional Use Permit (CUP) to be reviewed by the Planning Commission.

- 7. The proposal includes twelve (12) antennas to be placed on the elevator shaft tower located towards the east side of Building One.
- 8. The applicant faces unique challenges with the topography surrounding Park City.
- 9 Operation of the site will run twenty-four (2) hours a day, seven (7) days a week, 365 days a year.
- 10. The expansion/addition of the elevator shaft tower to house the enclosed antennas and the proposed outbuilding to house the equipment associated with the antennas does not trigger an MPD amendment due to the small scale of the additions/expansion and due to the fact that the primary sue of the property remains the same.
- 11. The applicants choose to pursue an enclosed antenna addition to mitigate the impacts of exposed antennas.
- 12. The proposed location of the enclosed antennas meets all standard setbacks.
- 13. The size and location of the addition to the west end of the building to house the associated equipment meets all development standards found in the LMC.
- 14. There are no traffic impacts associated with the project.
- 15. No significant utility capacity is required for this project.
- 16. There are no emergency vehicle access impacts associated with the project.
- 17. The addition is proposed to be placed over two (2) parking spaces.
- 18. To mitigate the loss of two (2) parking spaces and to also improve the existing circulation, the applicant proposes to reconfigure the existing layout of the parking throughout the project. No physical improvements other than re-striping the parking layout will be necessary.
- 19. The rail trail parking spaces are not being affected in any way, shape or form.
- 20. The proposed parking layout and circulation plan has been reviewed and approved by the City Engineer, Chief Building Official, and Fire Marshall.
- 21. The internal circulation will remain the same.
- 22. Fencing is not proposed at this time.
- 23. The applicants choose to pursue an enclosed antenna addition to mitigate the impacts of exposed antennas.

- 24. The proposed improvements do not encroach onto the existing open space found through the development.
- 25. No signs are proposed at this time.
- 26. The applicant has indicated that no noise, vibration, odors, steam or mechanical factors are anticipated that are not normally associated within the General Commercial District.
- 27. The applicant submitted a letter which indicates that the letter will be constructed in compliance with the radio frequency (RF) exposure regulations mandated by the FCC with regard to the general public.
- 28. The FCC and AT&T guidelines regarding maximum permissible exposure will not be exceeded as a result of the activation of the site.
- 29. No deliveries are anticipated.
- 30. When repair service is required, it is AT&T's plan to perform the service during off peak hours.
- 31. The building is owned and managed by 1790 Bonanza Drive, LLC, Mark Fisher.
- 32. The proposal is not located within the Sensitive Lands Ordinance Overlay zone.
- 33. The proposed location of the expansion/addition of the enclosed antennas and the addition associated with the equipment meet all setbacks per the GC District.
- 34. The zone height of the GC District is thirty-five feet (35'). Gable, hip, and similar pitched roofs, 4:12 or greater, may extend up to five feet (5'), forty feet (40').
- 35. Antennas, chimney's, flues, vents and similar structures may extend up to five feet (5') above the highest point of the building.
- 36. During the February 22, 2012 meeting, the Planning Commission and Planning Director clarified that the height exception related to the maximum height in the GC District relates to the existing highest point of the roof and that a height exception could not be granted from another height exception.
- 37. The height of the main ridge is thirty-four feet five inches (34'-5") above existing grade.
- 38. The existing elevation shaft tower is thirty-eight feet five inches (38'-5") above existing grade.
- 39. The proposed elevator shaft tower with the expansion will be forty-three feet nine inches (43'-9") above existing grade.

- 40. The Planning Director approved the proposed concept to be in compliance with LMC 15-2.18-4.
- 41. The proposed addition located on the west end of Building One is an ancillary addition which does not detract from the current architectural style of the building and is an equipment shelter.
- 42. The proposed antennas are stealth and will not be viewed.

### Conclusions of Law – 1790 Bonanza Drive

- 1. The proposed application as conditioned complies with all requirements of the Land Management Code.
- 2. The use as conditioned will be compatible with surrounding structures in use, scale, mass and circulation.
- 3. The use as conditioned is consistent with the Park City General Plan, as amended.
- 4. The effects of any differences in use or scale have been mitigated through careful planning.

### Conditions of Approval – 1790 Bonanza Drive

- 1. All standard conditions of approval shall continue to apply.
- 2. All conditions of approval of the rail Central MPD shall continue to apply.
- 3. The applicant will work with the Planning Director to make sure that the approved preliminary concept is finalized to the satisfaction of the Planning Director prior to building permit sign off by the Planning Department.
- 4. The Applicant, or the Applicant's successor(s) and/or assign(s) shall be responsible for the removal of unused Telecommunications Facilities within twelve (12) months of abandonment of Use. If such tower is not removed by the Property Owner, then the City may employ all legal measures, including as necessary, obtaining authorization from a court of competent jurisdiction, to remove the tower, and after removal may place a lien on the subject Property for all direct and indirect costs incurred in dismantling and disposal of the tower, including court costs and reasonable attorney fees.
- 5. If soils are disturbed as part of the construction of the addition, the applicant shall comply with the ordinance requirements for soil disturbance. Prior to construction, the applicant shall submit a soils handling plan that describes how soils will be handled during construction and how any soils will be disposed/handled of excess soils are generated as part of construction.

- 6. The proposed routing for the underground writing will cross the sewer lateral form the building that comes out on the south side of the building. The applicant shall contact the contractor to make sure they are aware that the lateral is there and will need to be protected.
- 7. Questar Gas has a service line on the west end of the clock tower building and two (2) gas lines either in the road or behind the curb. Depending on the size of the building they might need to have the service line be moved.
- 8. Applicant must comply with the use of only approved materials pursuant to the Land Management Code.

# 5. Quinn's Junction Partnership - Annexation (Application #PL-12-01473)

The Planning Commission visited the annexation site prior to this meeting.

Planner Kirsten Whetstone reviewed the request for an annexation of 30 acres of property located at the southwest quadrant of Quinn's Junction near the intersection of US40 and State Road 248. A public hearing was scheduled this evening.

Planner Whetstone requested that the discussion this evening focus on MPD site planning review and items raised during the applicant's presentation, as well as the questions for discussion identified in the Staff report.

Planner Whetstone provided a brief overview of the site and surrounding properties. Planner Whetstone noted that the Staff report included the elements from the matrix the Planning Commission had requested at the last meeting. She pointed out additional pieces of requested information that was also included in the Staff report.

Commissioner Worel referred to the Matrix on page 54 of the Staff report which indicated that the current open space provided is 42% within the property boundary and 60% perceived. Mr. Pilman, representing the applicant, stated that he had a slide that would answer her question during his presentation.

Director Eddington reported that the Staff met with the applicant on several occasions regarding design issues and tried to assist with the presentation this evening. Jack Thomas was involved in one of the discussions and Director Eddington thanked him for his time and assistance.

Peter Pilman, with the IBI Group, stated that he and his colleagues tried to organize the presentation to address the concerns and issues raised during the meeting on February 22<sup>nd</sup>. The presentation would include the project context and where it fits into the community. They had done a visual analysis and 3-D modeling to address the issues of visual impacts. The presentation would identify the site plan requirements, open space, setbacks and parking. They had prepared diagrams and images to address connectivity and how the project connects into the community through access, circulation, transit and trails. Precedent images were also presented. Another

challenge was community benefits. It was not required by the settlement agreement, but the Planning Commission had requested that the IBI Group show how this project fits within the vision for Park City.

Mr. Pilman presented a site map showing the major road networks in the area. Yellow dots identified anticipated signalized intersections. In looking at the connectivity of the trails network, they reviewed their proposal with the City Trails Department. Red dots on the back corner of the studio site identified where the trail would enter the site. It was anticipated as a trailhead site with parking spaces set aside for trailhead parking. Signage and wayfinding information would be posted for the trails network.

Commissioner Strachan asked if the applicant would build the trail connection since it currently does not exist. Mr. Pilman understood that the City has requested that the applicant build it with the project. Commissioner Strachan agreed that it was a request by the City, but he wanted to know if the applicant would actually follow through and built it. Mr. Pilman replied that if it was part of the agreement it would be built. The idea was to provide connectivity. Another benefit is that the project provides public washrooms off the trails system within the site itself. Mr. Pilman intended to outline additional benefits for a trailhead at that location later in the presentation.

Mr. Pilman reviewed a massing study looking to the southwest, showing Park City Heights in the background and the City open space parcel in between the two pieces. A rectangle in the dead center of the image represented the massing of the large studio building. A two-line entry road indicated a split drive entrance. An office building would be located on the left, a hotel on the right, and the studio in the center of the site with parking around it. Mr. Pilman noted that the parking fields had been placed towards Highway 40 to mitigate the impact along SR248. The majority of parking was screened behind the buildings and facing the highway frontage.

Mr. Pilman presented a series of images. The first slide showed the existing condition. The following sides superimposed the 3D-massing of the buildings. A third slide showed a white area with a red boundary. They had looked a berming the front edge of the site along SR 248. The slides showed the effect of the berm and how it reduces the visibility of the lower portion of the buildings. From the vantage point of the off-ramp, the buildings were visible but did not break any ridge lines.

Mr. Pilman reviewed distance measurements from the site to any given building in the immediate area. He pointed out that the visual impact was further away and the detail on site was further reduced. Mr. Pilman presented visuals taken from various vantage points.

Mr. Pilman remarked that the principles applied on site planning were a clustered village approach, a layering effect of buildings, trail network connections, and native landscape strategies.

Regarding open space, Mr. Pilman stated that the definition would be to measure to the property line. The yield was 42.3% open space. He indicated the 150 foot setback line from SR248. Mr. Pilman presented an image of perceived open space, which was done to show that the cut line for the roads was further than the property line. The top of the cut bank generates the perceived open space for the project as 56% open space. He stated that the site was originally 50 acres. However,

20 acres was taken by the BLM and UDOT for road construction without any compensation to the property owner. The owner was told that the 20 acres would be used as their buffer for open space and green corridor, which was the reason for the perceived open space. Adding the area from the site bounded by the hard road, the total calculation was 69.3% open space.

Mr. Pilman stated that they looked at different parking uses and zones within the project. The hotel parking would be underneath the hotel structure. Public parking was shown in purple and located at the back of the site. Secured lots were identified in green. If certain events required additional parking, the secured lots could be open to public parking.

Commissioner Worel asked if the secured parking was intended for employees. Mr. Pilman replied that it was for employees or studio related uses. Commissioner Pettit clarified that all the parking was above-ground except for the hotel.

Mr. Pilman reviewed access and circulation through the site. The idea is to eventually connect to public transit. Mr. Pilman presented images showing studio retail environments that would exist, which included food service and eating areas for employees and visitors, and small retail frontage for selling studio ware. He also presented images from studio sites in other cities.

Mr. Pilman commented on roof treatments and whether green roofs would be considered. He noted that green roofs had benefits, as well as negative issues. They could look at mitigating the most visible roofs with the green roof strategy to see if it makes sense, or whether berms and roof slopes were a better approach.

Mr. Pilman commented on the community visioning filter used to determine how projects work for Park City. He outlined what this project offers and requested discussion on whether or not it meets the individual elements of the Park City vision.

Chair Wintzer opened the public hearing.

John Stafsholt, a resident at 633 Woodside, thought it would be beneficial if the Planning Commission could look at Deer Valley or PCMR for samples of what 920 above ground parking stalls look like to get an idea of how large that is. With that significant of traffic impacts he suggested looking at access to and from US40 versus everything going on to SR248. Mr. Stafsholt noted that there were two campuses on 29 acres. One was a highly secure campus with no evidence of any security. He encouraged the applicant to explore the green roof idea because a low sloping green roof could work well in that location.

Sally Warren a resident on Silver Cloud Drive, right behind Round Valley, noted that her area was not shown in the visuals presented. Ms. Warren stated that she has a direct view of the project, similar to the National Ability Center or the stadium where the lights are on periodically. This project would be permanently lighted. This is her retirement home and she thought she would have a view and that the area would be protected. Ms. Warren was not opposed to development, but she believed that lighting should be a major consideration for the residents in the area. She also had concerns with the signals. Ms. Warren stated that the amphitheatre in the open space was not mentioned, which is supposedly a multi-complex for multi-use. That was another possibility of a

negative because of sound and lighting. Ms. Warren stated that regardless of the amphitheater the open space was still 45% and she wanted to know if there was a minimum requirement.

Chair Wintzer closed the public hearing.

Chair Wintzer stated that the discussion this evening would focus on the MPD. The annexation and General Plan issues would be discussed at the next meeting. Chair Wintzer asked Commissioner Thomas to provide an update on his conversations with the applicant.

Commissioner Thomas stated that when he met with IBI Group and Director Eddington, he was not bothered by the spacing of the buildings and the location of the vertical massing. However, he was concerned with the way the edges transition to SR248. He remarked that architectural planning is about softening the edges and minimizing the visual impacts. Commissioner Thomas had suggested increasing the berming along the edge of SR248, which was included in the diagrams presented. He also advocated green roofs that slope from the south to the north. The low edge would be the north edge adjacent to SR248, thereby minimizing the visual impact. Commissioner Thomas stated that if the buildings along that edge could be green roofs, it would dramatically soften the visual impacts. In addition, the berms in between the buildings could create a softer rhythm. With regard to the primary 50 foot building, Commissioner Thomas asked if the building could be reduced in height and accessed from the south side by modifying the grade of the parking on the south side of the building. He also suggested stepping the building up from the north side, again minimizing the visual impact and softening that edge. Commissioner Thomas believed those changes would make a difference in how the project is perceived from that side.

Commissioner Thomas thought the location of the amphitheatre was a softening impact because it creates more green space and a softer look as it transitions to the edge closer to Park City.

Commissioner Thomas understood that green roofs require more maintenance, but they seem to work well and he believed it could make a difference. Commissioner Thomas asked if the applicant would be willing to look at green roofs. Mr. Pilman stated that the current point in the design process was mostly master planning of the site. They had done very little with the architecture. Mr. Pilman pointed out that five people are involved and it has been difficult to get everyone together because one person had been out of the Country. He was certain that they would be able to get together before the next meeting.

Commissioner Thomas remarked that the design should not follow the landscaping or the building massing. In his opinion, the design should take the lead because it is important to have a philosophical concept built into the concept of the project. Mr. Pilman agreed with Commissioner Thomas that mitigating impacts along the SR248 Corridor was critical. Mr. Pilman and Commissioner Thomas discussed mitigation solutions.

Commissioner Thomas had seen the images of the design vernaculars being considered and he favored all of them. Commissioner Hontz asked if the Planning Commission would have the opportunity to see those at some point. Mr. Pilman stated that they need time to work with the client group before presenting it to the Planning Commission.

Commissioner Worel asked if the sound stage needed to look like a big box. Mr. Pilman replied that it needs to function as a big box with clear open spaces that provide flexibility. He pointed out that the smaller rectangle on the front starts to work towards layering other pieces of architecture to break down the massing. They were also looking at that approach for the piece that faces towards the intersection of Highway 40 and coming off the off ramp. The concept is to use additive architecture to breakdown the size of the walls and the massing and to create visual interest as opposed to a big box.

Commissioner Thomas asked if the number of parking stalls could be reduced. He commented on other projects that were able to successfully reduce the amount of parking. Commissioner Thomas questioned the need for 920 parking spaces.

Commissioner Hontz asked if the number was based on Code requirements. Planner Whetstone was unsure how the applicants determined the number of parking spaces. The Staff had not yet done a parking calculation because she had only received the square footage for the building the day before.

Planner Whetstone thought it was important to address the questions raised during the public hearing related to transportation and security fencing. Commissioner Thomas remarked that security could be handled electronically through cameras, control gates and guards. He agreed that lighting was an issue that needed to be addressed.

Chair Wintzer asked if the project would be bound by the City lighting ordinance. Director Eddington answered yes. Chair Wintzer requested additional information on the proposed lighting.

Commissioner Thomas asked for a legal opinion on the buffer space and whether it could be factored into the open space calculation. City Attorney Mark Harrington stated that technically it could not be counted, but it did play into part of the County settlement, which was why there were limited setbacks requirements. In terms of technical calculations, Mr. Harrington believed 42.1% was the accurate number. The rest was more perspective and generalized compliance from factoring in property that was previously owned.

Commissioner Hontz noted that people would not walk from the hotel rolling their bag out to the casita. There needs to be access to those places. She pointed out that the road would detract from the visual of open space and a field behind it, as well as the sidewalk and any other impervious surface for access. Commissioner Hontz remarked that it would be a different feel from the cute buildings leading up to a big building as shown in the presentation.

Mr. Pilman stated that casitas are small facilities that could be used for various purposes. Commissioner Worel asked whether they were intended as hotel rooms. Mr. Pilman stated that there would be space for a bathroom, a bed and a desk area so it could be used for overnight sleeping. He noted that they were taken out of the hotel key count. The casita was counted as one of the keys.

Commissioner Hontz understood the merit from a user perspective and from the standpoint of building or operating a hotel. However, from a community and Planning Commission perspective

she thought it was important to think about whether they wanted the feel of landscape coming on SR248 leading up to the hotel, or whether they liked the feel of numerous small buildings and access.

Commissioner Thomas thought smaller scale buildings with green roofs and residential elements would soften the impact of the hotel on approach. He asked if the casita was an essential component of the building program. The suggestion was made to look at incorporating those structures into the hotel as an option to save open space and setbacks.

Commissioner Hontz stated that her concern was access and how it expands to the west of the Stage Venue 1D, where there is another access to the site. To the far east, one of the slides showed three or four accesses coming off of the site on SR248, and she had major concerns with that. Commissioner Hontz understood that nothing could come out on that far west side because of the proximity to the Federal highway on-ramp/off-ramp. In addition, it would require cutting through the berm to access building 9.

Chair Wintzer concurred. He noted that the proposed main access was pushed from where the road was shown on the north end of the property all the way down by UDOT. UDOT was not part of the annexation agreement and Chair Wintzer was unsure that UDOT would approve their plan.

Doug Rosecranz, with IBI Group, stated that he spoke with UDOT and it would be a right turn, exit only point for the semi-trucks. It would take pressure off the main road from truck traffic that comes and goes from the studio site. Chair Wintzer asked of the access on the far south end of the project was also a right only exit. He was told that it was a right in/right out access point. Chair Wintzer asked if the road was off the project property. Mr. Pilman stated that it was shown split with a portion on City property based on conversations that the City may want access to that property. The road location would benefit the City by providing access to that parcel. Planner Whetstone explained that the parcel was open space that was part of the Park City Heights MPD, and currently there is no access to that parcel. Chair Wintzer asked if it was necessary to have access. Planner Whetstone believed it may be necessary in the future because it was not a conservation easement open space.

Commissioner Hontz asked if the exits made this a better project for the community. Mr. Rosecranz stated that it provides an extra fire entrance to the project. They would be happy to move the exit entirely on to their site, but from a fire perspective, the split seemed better for Park City. City Attorney Mark Harrington clarified that the exit had not been reviewed by the City Engineer. It was not requested by the City, and it was only mentioned in conjunction with a conversation on trails. Mr. Harrington remarked that there was no reason why the access could not be entirely on the project property. He pointed out that the City Council would have to grant an easement, but that request had not been made. Planner Whetstone remarked that the applicants met with the Transportation Department to discuss the two access points. It helps with site circulation but the access points had not been granted by UDOT. An agreement between Park City, Summit County and UDOT governs that highway corridor.

Commissioner Pettit had concerns with the amount of parking. She thought it was important to see the parking analysis to really understand how they might be able to reduce the amount of parking

on the site and minimize the visual impact. She believed a reduction in parking would make a big difference. Mr. Pilman stated that underground parking would help reduce the parking impacts, and the City has indicated a willingness to help make that happen. Creating parking structures would open up additional open space and minimize the visibility of surface parking. He noted that parking studies were currently being done and they would continue to work with the City.

Commissioner Pettit stated that if the applicant could find a way to reduce parking and encourage the use of public transportation and the trails system, it would reduce traffic and everyone would benefit. Commissioner Pettit supported Commissioner Thomas' comments regarding the benefits of green roofs to minimize the visual impacts. She also thought the berming made a difference in the various viewpoints that were shown.

Commissioner Hontz concurred with the benefits of berming and green roofs. In terms of trails and the internal loop system, Commissioner Hontz was concerned about crossing through parking lots and too many road crossings. She thought the loop was important and suggested that they relook at the configuration. Commissioner Hontz would not support the City paying for trails through the project. Commissioner Hontz stated that she used Google Earth to visit a number of studios similar to this proposal. Many of the larger studios were in urban environments and when she counted surface parking the maximum was 200 spaces, and less in most cases. She remarked that the proposed studio appears to have more buildings and activity than some of the largest studios she found on Google Earth. Commissioner Hontz commented on the urban environment, where people either need to take public transit or get there in other ways because of limited surface parking. She also found structured or underground parking solutions in areas that lacked space for surface parking. Commissioner Hontz was concerned about the enormous fields of parking proposed for this site.

Commissioner Hontz had concerns with keeping the site secure. In her opinion, a field of parking surrounded by a high metal fence would be worse than just a field of parking. In addition to gating and fencing, security also requires enhanced lighting. Commissioner Hontz reiterated that the City missed the mark on what they allowed for the hospital and other facilities because the lighting is too much and too bright. She understood that the applicants needed to follow the City ordinance, but as they move forward they need to understand that lighting solutions need to be sensitive.

Commissioner Hontz was unsure where removed soils would be deposited. She encouraged using most of the soil on site and for berming to avoid or limit the amount of trucking. Commissioner Hontz asked about drainage. Regardless of the settlement agreement, State and Federal regulations require adequate drainage.

Commissioner Hontz commented on her personal distaste for the color of the Grand Summit hotel viewed from SR224. She requested that the Planning Commission and the applicant keep color in mind when they consider the visual appearance of structures from the highway. Commissioner Hontz requested a materials board showing building materials and colors to bring more reality to the project.

Commissioner Pettit noted that there was an exception to the 374 gross commercial square feet, which excludes roads, parking lots, parking structures, porches, balconies, patios, decks, and

courts. She asked for an estimate of the additional square footage. Mr. Pilman replied that the calculation had not yet been done.

Chair Wintzer recalled an exemption for an Atrium. Mr. Rosecranz stated that the Atrium was not shown on the plans because it had not been defined. City Attorney Harrington asked if the Atrium was not shown because it was not proposed or because it was not defined. Mr. Rosecranz stated replied they were still uncertain about the Atrium. Mr. Harrington clarified that everything proposed must be shown on the plan.

Commissioner Strachan stated that if anything besides the Atrium was proposed but not shown, he strongly suggested that it be included in the drawings.

Commissioner Thomas referred to the overlay of the existing topography contained in the Staff report, and indicated a high point that runs through the center of the property. He stated that if the rise could be retained instead of graded flat, it would dramatically buffer the parking on the south side of the property.

Commissioner Worel concurred with the comments of her fellow Commissioners, particularly with the request for more visuals of how the project might look overall. She appreciated the work the IBI Group had done since the last meeting because it provided a better idea of the project. She suggested that additional visuals would be help even more. Commissioner Worel asked if the studios operate and film 24/7 and whether there would be sound issues. Mr. Pilman replied that the sound stages are soundproofed from outdoor sound coming in. He assumed that being quiet from the inside would produce the same result for sound going out. Some filming occurs outside, but lighting restrictions and other factors limit the impacts. The intent is for the studio to be able to film anywhere on site. Some studios have back lots and others have facades. Mr. Rosecranz stated that 95% of the filming would occur inside. Outside filming would occur when appropriate. Diversity of environment was the main reason the applicant chose Utah.

Chair Wintzer asked if outdoor filming would require a special event license. City Attorney Harrington replied that additional permitting for special events would be required, particularly for lighting. An existing film permit process is required throughout the City and it would be regulated through that process. Mr. Harrington remarked that noise issues could be addressed in a condition of approval and it would be appropriate to restrict hours for music at the amphitheatre. Due to the limited time frame, Chair Wintzer preferred to address noise and lighting issues through the City ordinances, and any exceptions would require a conditional use. Mr. Harrington offered to look at options for addressing noise and lights.

Commissioner Strachan stated that everything presented this evening confirmed the opinion he expressed at the last meeting. He applauded Commissioner Thomas' effort and ideas, but he had very little confidence that any of his suggestions would be implemented. Even if they were implemented, he did not believe it would make a substantial difference on the project.

Director Eddington asked for discussion on the questions outlined on page 61 of the Staff report. He understood that the Planning Commission was comfortable with the transportation issue regarding buses and working with the applicant to provide a bus ingress/egress to the site. He

assumed the Commissioners supported the trailhead parking and incorporating the trails system. Director Eddington remarked that the Staff would work with the applicants to reduce the amount of parking and to tie in drainage retention/detention. He asked if the Planning Commission supported using the park and ride for employee parking or special events.

Chair Wintzer was opposed to using the park and ride for this project because it was built by another developer to lessen the impact of traffic coming into Park City. The developer of this project has not added any amenities or benefits to the City and he should not be able to use the park and ride. Chair Wintzer hoped that eventually they could encourage the employees from Deer Valley and Park City to use the park and ride to reduce traffic in town. Allowing another development to use the park and ride could compromise that goal. Commissioners Hontz and Thomas concurred.

The Commissioners were asked about using the park and ride for special events. Chair Wintzer thought 900 parking spaces on the studio site was sufficient. Commissioner Hontz thought it could be a potential discussion if the amount of surface parking was reduced. City Attorney Harrington understood from the last meeting that the concept was to reduce Code required parking if employees could be shuttled from the under-utilized park and ride.

Commissioner Pettit agreed that if they allowed this project to utilize the park and ride and lose the opportunity to capture traffic and bus people into Park City, it would defeat the original intent for the park and ride. Currently the park and ride is under-utilized because they do not have the right system. Chair Wintzer was not opposed to using the park and ride for special events if it was not being used. However, if they allow it to be used for employee parking rather than building parking structures, they would never get those spaces back.

Commissioner Strachan pointed out that parking lots were not included in the 374,000 gross square footage. If a special event exceeds the parking, then the event should probably not happen. Commissioner Strachan did not believe it was the City's obligation to provide parking for a special event that exceeds the project. Chair Wintzer agreed.

Director Eddington asked about design elements and whether the Staff should work with IBI Group to provide material types and photographic images. Chair Wintzer pointed out that the Planning Commission could make recommendations; however, due to the limited time frame, he questioned whether they had enough time to follow through with a written document and agreement from the applicant. Director Eddington stated that it would be beneficial to the Planning Department to hear direction or ideas from the Planning Commission on at least the basic materials.

Commissioner Thomas suggested that the applicant provide the photographic images for review. If the CUP process occurs, their comments would be helpful to the Planning Department.

Director Eddington remarked that the remaining questions were not design related and could be addressed at the next meeting. Chair Wintzer suggested that Director Eddington define a berm height he could work with. They also needed a commitment on whether or not to have green roofs. Chair Wintzer referred to Commissioner Strachan's question of who would build the trails and stressed the importance of finding answers that could become part of a document. Commissioner

Thomas stated that in addition to a description of the berm, he would like to see the cross sections.

Commissioner Hontz remarked that there were no examples of casitas in Park City, other than the Hotel Park City, where larger units outside of the hotel are accessed via golf court or road. In her opinion, if those units had been included in the design of the hotel, it would have created the appearance of more open space without changing the mass of the building. Commissioner Hontz asked the applicant to consider incorporating the casitas into the hotel structure so they could see the difference. She believed the image driving along SR248 would be very different if you could see landscaping and berming, but no studio and no casitas.

Chair Wintzer suggested that the applicant come back with views coming out of Park City with and without the casitas so the Planning Commission would have something to compare. Director Eddington remarked that the initial preliminary recommendation from Staff was not to utilize the casitas and to somehow incorporate them into the building.

Commissioner Thomas commented on Building 6 and the berm and landscaping between the buildings. He asked about the height of the building. Mr. Pilman stated that the back point of the building was at 28 feet, but the zone allows as high as 40 feet. Chair Wintzer thought the Planning Commission should consider that the applicant would try to achieve the maximum height wherever possible.

Mr. Rosecranz stated that language in the agreement limited the percentage of buildings that could be built to the maximum height. Per the agreement, the studios could be 50 feet tall, 70% of the other buildings could be up to 40 feet, and the remaining 30% could not be more than 28 feet. Anything within 150 feet of the center line of SR248 could not exceed 28 feet. Mr. Harrington suggested including the height proposals for the next meeting. Mr. Rosecranz stated that the Planning Commission could count on compliance with the agreement.

Commissioner Thomas stated that the Planning Commission went through this process for IHC, USSA and Park City Heights. In each case it was a series of meetings and processes where they had an opportunity to understand the massing, the height and various issues. It was important for the applicant to answer their questions because the Planning Commission needs to understand the impacts and effects of this project. Answers of "could be" or "up to" was not enough information. The Planning Commission needed to see the site plan delineated with actual heights.

City Attorney Harrington emphasized that the applicant needed to understand that the City was approving a master planned development. It was not a work in progress and it was not changing. Even if they get an approval in 90 days, the applicant would come back to the Planning Commission under the current Land Management Code. Therefore, it is important to have all the details. Mr. Pilman understood that everything needed to be defined before there could be an approval and they intended to provide those details.

Chair Wintzer referred to the slide regarding the Vision of Park City and believed that the interpretation presented was something for Los Angeles. He noted that the City spent two years on visioning and he could not find any connection between the vision and the proposal. Chair Wintzer

was unsure how they expected the Planning Commission to take their interpretation seriously when it was completely opposite from what the City has tried to do.

Commissioner Pettit reiterated her comment from the last meeting that it would be a struggle to find that this project fits within the parameters of their vision for the community. The progress made since the last meeting and the design changes were positive, but it still did not fit for a variety of reasons.

The Park City Planning Commission n	neeting adjourned at 8:00 p.m.	
Approved by Planning Commission: _		

# **REGULAR AGENDA**

# Planning Commission Staff Report

Application #: PL-12-01478

Subject: 455 Park Avenue Replat Author: Francisco Astorga, Planner

Date: March 28, 2012

Type of Item: Administrative – Plat Amendment



### **Summary Recommendations**

Staff recommends the Planning Commission hold a public hearing for the 455 Park Avenue Replat and consider forwarding a positive recommendation to the City Council based on the findings of fact, conclusions of law, and conditions of approval as found in the draft ordinance.

### **Description**

Applicant: Mike Phillips, represented by Rick Otto

Location: 455 Park Avenue

Zoning: Historic Residential (HR-1) District

Adjacent Land Uses: Residential

Reason for Review: Plat amendments require Planning Commission review and

City Council action

### **Proposal**

This is a request to combine two (2) Old Town lots into one (1) lot of record. There is an existing historic structure located at 455 Park Avenue which was constructed across an existing property line.

### Purpose

The purpose of the Historic Residential (HR-I) District is to:

- A. preserve present land Uses and character of the Historic residential Areas of Park City,
- B. encourage the preservation of Historic Structures,
- C. encourage construction of Historically Compatible Structures that contribute to the character and scale of the Historic District and maintain existing residential neighborhoods,
- D. encourage single family Development on combinations of 25' x 75' Historic Lots,
- E. define Development parameters that are consistent with the General Plan policies for the Historic core, and
- F. establish Development review criteria for new Development on Steep Slopes which mitigate impacts to mass and scale and the environment.

### Background

On January 30, 2012 the City received a completed application for the 455 Park Avenue Replat. The property is located at 455 Park Avenue in the Historic Residential (HR-1) District. The proposed plat amendment combines Lots 14 and 15, Block 4 of the Park City Survey into one (1) lot of record. The proposed new lot will be 3,750 square feet in size.

The current use of the property is a single family dwelling. The applicant wishes to combine the two (2) lots into one (1) lot to eliminate the lot line going through the structure and to facilitate an addition to the existing historic structure. The structure is currently listed as a Landmark site on Park City's Historic Site Inventory (HSI). The historic structure is known as the John H. & Margaret Rogers House, built circa 1881. It is currently listed on the National Register of Historic Places. The structure is approximately 2,944 square in size.

After submitting the required Historic District Design Review (HDDR) pre-application it was discovered that the historic structure was built over the two (2) lots. The addition will be subject to the HDDR review and approval which has not been finalized. A building permit cannot be issued for construction across a lot line.

### **Analysis**

The proposed plat amendment creates one (1) lot from two (2) Old Town lots within the HR-1 District. The applicant wishes to eliminate the lot line going through the historic structure. Because the site is designated as a landmark site within the Historic Site Inventory (HSI), the historic structure is currently protected. Even though there are two (2) lots on site, the site is limited by the existing historic structure over the two (2) lots. Two (2) single family dwellings could not be built on the two (2) lots as the historic structure is protected. Staff has reviewed the proposed plat amendment request and found compliance with the following Land Management Code (LMC) requirements for lot size and width:

	LMC requirement	Proposed
Minimum lot size	1,875 sq. ft.	3,750 sq. ft.
Minimum lot width	25 ft.	50 ft.

Staff finds good cause for this plat amendment as the combined lot will remove the lot line going through the historic structure. The plat amendment will also provide an opportunity for an addition. The square footage of the structure is approximately 2,944. The building footprint is approximately 1,131 square feet. The proposed lot will meet the lot and site requirements of the HR-1 District. There are no other violations or non-compliances found on the site dealing with setbacks and other development standards as identified below:

	Permitted
Height	27 feet maximum
Front setback	10 feet minimum
Rear setback	10 feet minimum

Side setbacks	5 feet minimum
Footprint	1,519 square feet maximum
Parking	None required for historic structures
Stories	3 stories maximum

If any addition is to take place in the future the applicant will have to follow the adopted Historic District Design Guidelines and additional applicable LMC criteria pertaining to additions to historic Landmark structures.

### **Process**

The applicant will have to submit a Historic District Design Review application, which is reviewed administratively by the Planning Department. They will also have to submit a Building Permit application. Staff review of a Building Permit is not publicly noticed nor subject to review by the Planning Commission unless appealed. The approval of this plat amendment application by the City Council constitutes Final Action that may be appealed following the procedures found in LMC § 1-18.

### **Department Review**

This project has gone through an interdepartmental review. No further issues were brought up at that time.

### **Notice**

The property was posted and notice was mailed to property owners within 300 feet. Legal notice was also published in the Park Record according to requirements of the Land Management Code.

### **Public Input**

No public input has been received by the time of this report.

### <u>Alternatives</u>

- The Planning Commission may forward a positive recommendation to the City Council for the 455 Park Avenue Replat plat amendment as conditioned or amended; or
- The Planning Commission may forward a negative recommendation to the City Council for 455 Park Avenue Replat plat amendment and direct staff to make Findings for this decision; or
- The Planning Commission may continue the discussion on 455 Park Avenue Replat plat amendment and provide specific direction regarding additional information needed to make a recommendation.

# **Significant Impacts**

There are no significant fiscal or environmental impacts from this application.

### Consequences of not taking the Suggested Recommendation

The historic structure would remain as is and no construction could take place across the existing lot lines.

### **Recommendation**

Staff recommends the Planning Commission hold a public hearing for the 455 Park Avenue Replat and consider forwarding a positive recommendation to the City Council based on the findings of fact, conclusions of law, and conditions of approval as found in the draft ordinance.

# **Exhibits**

Exhibit A – Draft Ordinance with Proposed Plat

Exhibit B – Topographic Survey

Exhibit C – Aerial Photograph

Exhibit D – County Plat Map

Exhibit A – Draft Ordinance with Proposed Plat

Ordinance No. 12-\_\_\_

# AN ORDINANCE APPROVING THE 455 PARK AVENUE REPLAT LOCATED AT 455 PARK AVENUE, PARK CITY, UTAH.

WHEREAS, the owner of the property located at 455 Park Avenue has petitioned the City Council for approval of the plat amendment; and

WHEREAS, the property was properly noticed and posted according to the requirements of the Land Management Code; and

WHEREAS, proper legal notice was sent to all affected property owners; and

WHEREAS, the Planning Commission held a public hearing on March 28, 2012, to receive input on plat amendment; and

WHEREAS, the Planning Commission, on March 28, 2012, forwarded a recommendation to the City Council; and,

WHEREAS, on April 12, 2012, the City Council held a public hearing to receive input on the plat amendment; and

WHEREAS, it is in the best interest of Park City, Utah to approve the 455 Park Avenue Replat.

NOW, THEREFORE BE IT ORDAINED by the City Council of Park City, Utah as follows:

<u>SECTION 1. APPROVAL.</u> The 455 Park Avenue Replat as shown in Attachment A is approved subject to the following Findings of Facts, Conclusions of Law, and Conditions of Approval:

### Findings of Fact:

- 1. The property is located at 455 Park Avenue.
- 2. The property is located in the Historic Residential (HR-1) District.
- 3. The proposed lot is 3, 750 square feet in size.
- 4. The minimum lot size within the HR-1 District is 1,875 square feet.
- 5. The lot width of the proposed lot is fifty feet (50').
- 6. The minimum lot width within the HR-1 District is twenty-five feet (25').
- 7. The square footage of the structure is approximately 2,944.
- 8. The building footprint is approximately 1,131 square feet.
- 9. The maximum footprint for a lot this size is 1,519 square feet.
- 10. There are no other violations or non-compliances found on the site.

- 11. The current use of the property is a single family dwelling.
- 12. There is a historic structure on the site.
- 13. The site is currently listed as a Landmark site on Park City's Historic Site Inventory.
- 14. The site contains a lot line going through the historic structure.
- 15. No remnant parcels of land are created with this plat amendment.
- 16. All findings within the Analysis section and the recitals above are incorporated herein as findings of fact.

### Conclusions of Law:

- 1. There is good cause for this plat amendment in that the combined lot will remove the lot line going through the historic structure.
- 2. The plat amendment is consistent with the Park City Land Management Code and applicable State law regarding lot combinations.
- 3. Neither the public nor any person will be materially injured by the proposed plat amendment.
- 4. Approval of the plat amendment, subject to the conditions stated below, does not adversely affect the health, safety and welfare of the citizens of Park City.

# **Conditions of Approval:**

- 1. The City Attorney and City Engineer will review and approve the final form and content of the plat amendment for compliance with State law, the Land Management Code, and the conditions of approval, prior to recordation of the plat.
- 2. The applicant will record the plat amendment at the County within one year from the date of City Council approval. If recordation has not occurred within one year's time, this approval for the plat will be void, unless a request for an extension is made in writing prior to the expiration date and an extension is granted by the City Council.
- 3. A 10' (ten foot) snow storage easement shall be dedicated to Park City across the property's frontage on Park Avenue.

**SECTION 2. EFFECTIVE DATE.** This Ordinance shall take effect upon publication.

PASSED AND ADOPTED this 12 <sup>th</sup> day of April, 201	12.
PARK CITY MUNICIPAL CORPORATION	
Dana Williams, MAYOR	
ATTEST:	

Jan Scott, (	City Recorder	
APPROVEI	D AS TO FORI	M:
Mark Harrir	ngton, City Atto	ornev

**Attachment A** – Proposed Plat

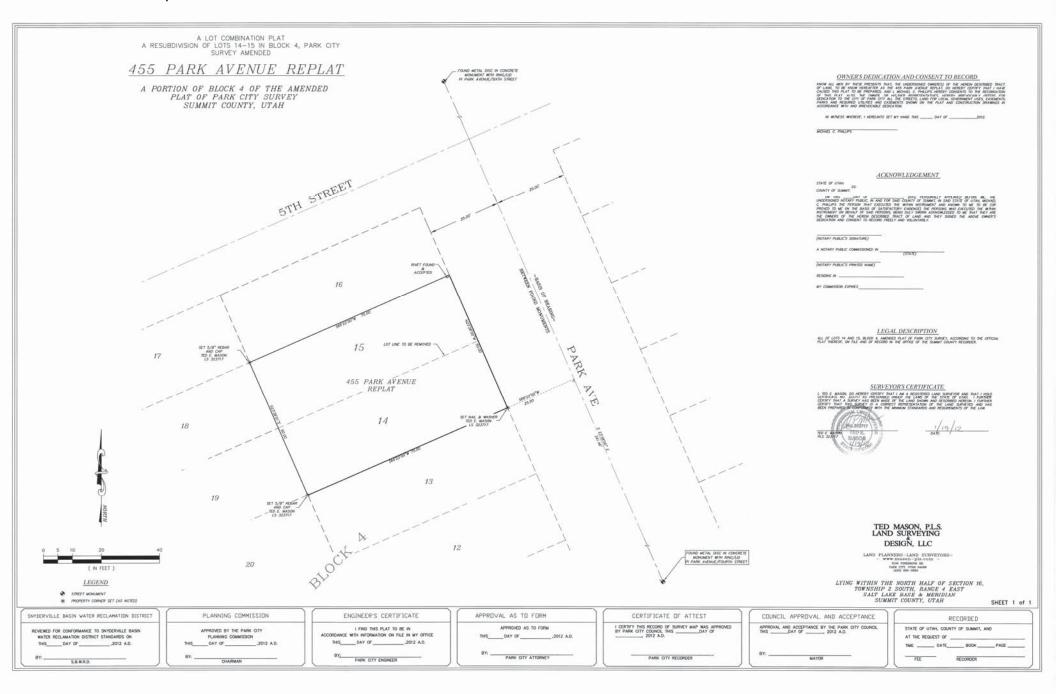
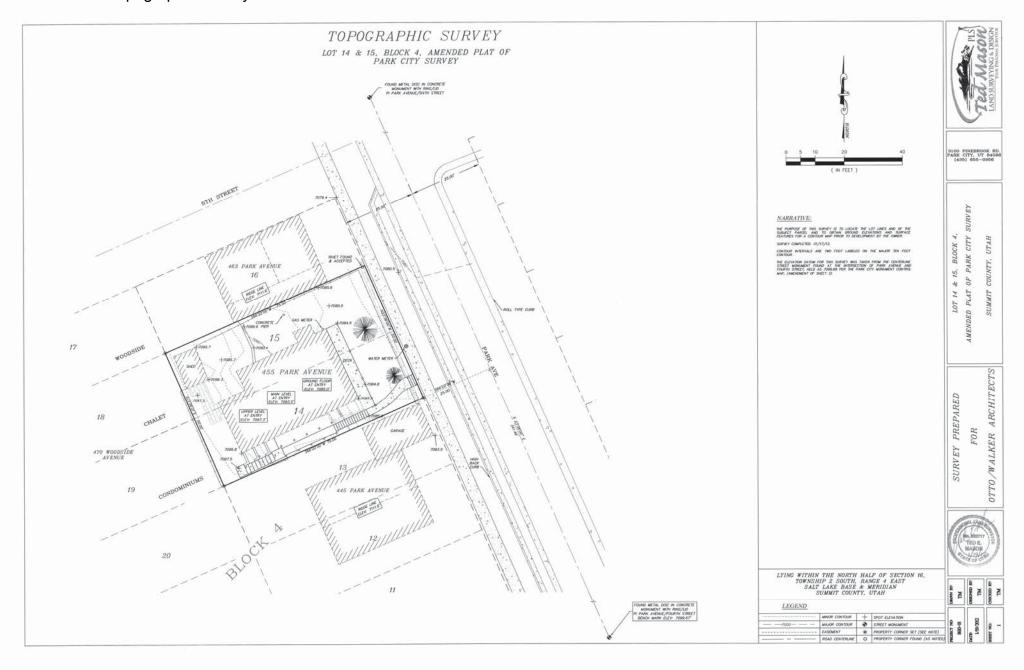


Exhibit B – Topographic Survey





STREET PARK CITY-BLOCKS 4, 10 ,29, SECTION 16, T2S R4E, S.L.B.&M. Exhibit D - County Plat Map 19 489 DAVID M. BELZ MUB-252 42 42 5 636-240 1489-782 331-513 676-523 1358-259 651-7/7 724-38/ JENNIFER & DIMED WH (IT) 9 44 3 44 16 2042-636 25 45 2 45 475 WOODSIDE AVE (1999) 46 46 DAVID & VIRGINIA 857 - 205 1538-755 STREET THIRD PC-359 914 - 777 1255 -818 -21 PC-100 TRAPPS LLC PC - 357 12 0-04 AC. 16 880-679 (PC61-65B) TRUW HOLDER TR'S 641-9 1905-314 - pc-250 18 W000510E DON C. & JANA DENISE HOLDER TR'S 964 EMPIRE ELES \*1871 1581 1582-19 1573-209-21 18-721 19-15-25 1 10 1905-314 MAD - 2005 CHALET PC 58 WILSON T. & LORICE G. FIRST AMENDED 447 MAIN STREE 20 CONDOMINIUM M130-796 MEMORIAL 21 (N 23°38'W) BUILDING 346-412 1311-409 21 QUITTIN (N 23°38'W) 122 #431-45 PC 57A TIME 11 CONDO TINASMITH 1353-1 (1975) 10 1580-1025 23 AVENUE 797 - 720 RECTORIES MZ **AVENUE** CONDO. 426 WØODSIDE SUB, 10 (2008) WOODSIDE NOLAN REPLAT ELDER PARK SUB. (2005) PC-150 3 (1996) SUB. THE BLUECHURCH PARK ALPINE 424 WOODSIDE LODGE CONDO. 1865-11 PC 54 AVE SUB. (2005) LORI WI JONAS UND 60% INT & (1984) MIZE 708 583-78 LOIS C. WALTER-INT. 616-682 416 PARK AVENUE PARKCITY MU PC - 67 883-810 408 WOODSIDE AVE LLC 1849-61 29 1922-192 821-1748 1751-1510-1511 130-1226,1827 893-402 .04ac SUB (2008) PARK CITY A WINM PES 409 WOODSIDE 411 PARK AVENUE RERLAT SUB REPLAT SUB. PC 68,69,70 GERTRUDE O. HETHERINGTON PARK CITY I (1998) (2008) 30 M102 1246 584 PETE R. SILVERO 1783-1529 2 1140-1212 FETGEA 31-5 CLUB INC HOS MAIN RATTY QUILLIN 31 1783-1529 ME M72-193 0.04 AC 1752-958 BERRIOCHOA Po PC - 70 W N ARMSTRONG PARK CITY MIND 181 SANDRA L. WHITEHOUSE SAUNDERS 32 597 - 635 723 - 8/0 0.04 Ac. 32 1815-640 M 90 M59 652 75 1970-1470 STREET FOURTH Planning Commission - March 28, 2012 SUMMIT COUNTY,

## Planning Commission Staff Report



Subject: QUINN'S JUNCTION PARTNERSHIP

ANNEXATION AND ZONING

Date: March 28, 2012 Project Number: PL-12-01473

Type of Item: Public Hearing – Annexation Including MPD and

**Amendment to Zoning Map** 

## **Summary Recommendations**

Staff requests the Planning Commission conduct a public hearing and discuss the revised application for annexation, MPD and zoning of the Quinn's Junction Partnership property. Staff recommends the Commission continue the item to the April 11<sup>th</sup> meeting.

**Description** 

Project Name: Quinn's Junction Partnership Annexation Applicant: Quinn's Junction Partnership ("QJP")

Representative: Michael Martin, General Partner Quinn's Junction

Partnership

Location: Southwest quadrant of US 40 and SR 248

intersection

Proposed Zoning: Community Transition and Regional Commercial

Overlay (CT-RCO)

Adjacent Land Uses: Dedicated open space, US 40 and SR 248, Quinn's

Sports Complex and Open Space, Park City Heights MPD, Park City Medical Center, USSA Center of Excellence, Summit County Health Department, Medical Offices, Rail Trail recreation trail, Quinn's Water Treatment Plant, and vacant agricultural land.

Proposed Uses: Movie studio, offices/retail, hotel, and associated uses

## **Proposal**

The applicant is requesting annexation into Park City with Master Plan Development approval of a 29.55 acre parcel of undeveloped land for the purpose of constructing a movie studio, hotel and associated uses. The property is located in the southwest quadrant of the Quinn's Junction Planning Area, at the intersection of US Highway 40 and State Road (SR) 248 with access to SR 248 (Exhibits A). The applicant submitted additional information and plans (Exhibit B) for Planning Commission review. Proposed zoning is Community Transition- Regional Commercial Overlay (CT-RCO) for the entire parcel. Property is subject to a Settlement Agreement between Summit County and the applicant.

Park City entered into an Annexation Agreement with the applicant on January

26, 2012. The Agreement acknowledges the vested development right for a Film and Media Campus and acknowledges that the annexation petition is subject to the General Plan in effect at the time of the original petition submittal. Current Land Management Code provisions apply unless they conflict with express terms of the Annexation Agreement. In addition to a maximum density of 374,000 sf and certain commercial use restrictions aimed at preventing direct ambush activity regarding Sundance, two noteworthy planning "gets" were:

- 1) The development and incorporation of design standards for the QJP project drafted to ensure compatibility with adjacent community transitional uses (IHC, USSA and PC Heights).
- 2) Site plan changes which include: a) elimination of water tower/highway sign or billboard; b) elimination of setbacks in exchange for additional height limits and shift of the building pads to provide parking in the back of the parcel, and siting smaller structures so as to step up to and screen the larger studio buildings. The City was less concerned with the northern/front setbacks given the steep grade change close to the interchange, and instead focused on moving the best designed building architecturally (hotel) to the most visible building pad.

Additional information regarding the Annexation Agreement is available in the March 14, 2012 Staff Report (available at the Planning Department). Staff's MPD analysis is attached as Exhibit D. This analysis will be updated as plans are revised.

## Background

On January 20, 2012, the applicant re-filed the annexation petition with the City Recorder for annexation of one (1) 29.55 acre metes and bounds parcel that is currently within the jurisdiction of Summit County.

The petition was accepted by the City Council on January 26, 2012 and certified by the City Recorder on February 2, 2012. Notice of certification was mailed to affected entities on February 2, 1012, as required by the State Code. The protest period for acceptance of the petition ended on March 5, 2012. No protests were filed by that date.

On February 22, 2012, the Planning Commission met in work session to review background information, ask questions, and provide discussion points regarding the annexation and elements of the MPD site plan. On March 14<sup>th</sup> the applicant's directed a site visit and the Planning Commission conducted a public hearing.

For additional background information, please see February 22<sup>nd</sup> and March 14<sup>th</sup> Planning Commission staff reports. (Reports and Exhibits are available on the City's web site www.parkcity.org, under the Community Development tab and the Quinn's Junction Partnership Annexation web page or from the Planning Department.)

## Public Hearing

On March 14, 2012, the Planning Commission visited the site and then held a public hearing on the annexation and zoning. Concerns raised at the public hearing included the following:

- The large number of parking spaces and traffic impacts on SR 248 and whether any effort has been made to consider access from US 40.
- Security fencing/walls and what that would look like around the site (design, materials, height).
- Sloping green roofs should be considered- to both buffer closer buildings from SR 248 and to tie the buildings into the existing fields.
- Excessive lighting both from the larger parking lots and from filming activities on the sites and impacts on the neighbors and the night sky.
- Noise and other disturbances to the surrounding properties from studio activities and concerts. Concerns with traffic management of large events.
- Open space area indicated with the smaller buildings (casitas) and their impacts on the open feel of the site.

Following the public hearing, the Commission discussed the following:

- Landscaping plans and details for the 248 frontage area in terms of berming, heights of berms, landscaping materials, width of buffer, and need for cross sections showing relationship of buildings, landscaping, and SR 248. The landscaped/building edge is critical- the rest of the design needs to follow the character established at the main edge.
- Requested use of sloping green roofs for the smaller buildings along 248
  to compliment the character of this edge and to reduce impacts of larger
  building masses in the center. Need to understand applicant's
  commitment of this element.
- Encouraged the applicants to keep the lawn area to the south of the hotel open as it softens the massing of the hotel as viewed from east bound 248. Requested consideration of the casitas- views with and without to gain a sense of what the impacts of these smaller detached buildings are on the view corridor, massing, open feel, etc.
- Requested the applicants explore ways to reduce the amount of surface parking and explore ways to mitigate the parking that is required. Provide an analysis of the parking per the Land Management Code. Consider structured parking for any additional beyond basic requirements.
- Provide safe pedestrian connections through the site, separated from vehicles to the greatest extent possible.
- Requirements to follow the lighting code, as not exempt from the City's Night Sky Ordinance and to consider impacts of lighting, early in the process to better mitigate. Focus on energy efficiency/green lighting

methods, fixtures, and controls.

- Requested applicants explore ways to further mitigate the mass and height of buildings using the topography, stepping, articulation, roof forms, green roofs, etc. Use of berming up to buildings, locating smaller buildings in front of larger ones, etc. Would like to see proposal for colors and materials that also can mitigate massing.
- Encourage use of all soil on the site, to reduce trucking it off and impacting surrounding roads and properties. Provide a grading plan, consider ways the grading of the site can further mitigate the building mass and parking lots.
- Define the square footages that add up to the 374,000 square feet and provide information regarding what the exemptions add up to, how much more mass/floor area.
- Define and show the atrium area or any other proposed structures or development activity as required by MPD submittal requirements.
- Provide additional information regarding the movie studio portion, in terms
  of what occurs, when it occurs, and how the site will be used.
- The Commission does not support use of the park and ride for employees as a basis to approve a reduction in the LMC parking requirement even if studio provides a shuttle from the lot to the property. The Commission determined a project this size and this close to the lot should not displace long term use of the park and ride which is intended to reduce traffic into the City, as opposed to benefiting an adjacent commercial project. Short term or event use may be considered provided an agreement clearly limits the temporary use when the lot is underutilized and does limit commuter or City event use.
- Confirmed that the applicant agreed to construct the connector trails from the Rail Trail to the interior trails on the property.
- The Commission disagreed with the applicant's presentation as to whether
  or not the uses and design are consistent with the City vision levers. The
  Commission suggested that efforts would be better spent mitigating a
  project clearly inconsistent with the City's current vision.

## **Additional revisions**

In response to Commission concerns, the applicant made the following additional modifications (Exhibit B). These revised plans will be provided as soon as they are available to staff and delivered under separate cover, with some plans being provided at the meeting:

1. Moved the furthest north building (Building 9) into the central studio area of the site close to the large sound stage building, connecting it in a manner that provides additional stepping of building mass and height. A building height exhibit is included in Exhibit B.

- 2. Moved the hotel out of the SR 248 setback line described in the Annexation Agreement.
- 3. Removed the detached casitas from the SR 248 frontage area, eliminating one and relocating the other to the south entry drive more interior to the site. Moved the small recording studio closer to the hotel with a connection from the underground parking areas.
- Added building articulation to address building massing with both horizontal and vertical elements, including both elevation and roof element variation.
- 5. Exploring a trellis feature over areas of surface parking to reduce impacts of the parking as well as reduce the visible massing of the large sound stage as viewed from US40.
- 6. Identified the location and described the atrium element as an enclosed "outdoor" space with large windows and plants to provide both a circulation area between the hotel and the meeting rooms and an area for pre-functions as further described in the Annexation Agreement. Located on the south side of the hotel towards the eastern wing.
- 7. Explored green sloping away roofs for the smaller buildings along 248, including the stage, recording studio, and possibly the northern most building.
- 8. Further modified, re-oriented and clustered tighter, the event/film screening/office/entertainment buildings towards an internal campus with more direct pedestrian connectivity through the site and to proposed area trails with better relationship to the hotel.
- 9. Provided a bus turn around within the site to allow buses to enter and exit the site at the traffic signal to facilitate both inbound and outbound routes.
- 10. Further decreased parking and increased overall open space due to storm drainage and parking lot landscaping requirements.
- 11. Provided architectural design objectives and concepts in illustrative form for building design, form, elements, materials, and colors. These will be further refined and presented at the meeting. The applicant is proposing to group the various building/activity areas into architectural zones to better develop architectural concepts for the different areasin form and function and relationship to the site (e.g. 248 frontage zone, main/grand entry area, hotel and amphitheater area, sound stages, retail/public/entertainment, etc.)

## **Design Matrix- Review of Design Guidelines**

This provides the parameters for review of the final architectural design, at the time of the Conditional Use Permit. Staff recommends the Planning Commission consider these design matrix elements in the design discussion

<u>Parameter</u>	QJP Proposal	LMC Chapter 5	Design Guidelines- Settlement Agreement
Overall Design Objectives		Styles and motifs that have a strong connection or association with other regions are not allowed. Protect aesthetic values of community, foster good design within constraints imposed by climate, land, ownership patterns, and a Compatible architectural theme, and provide for enjoyment of starry nights.	Requires clear, unified, and easily identifiable image using similar architectural styles, materials, roof forms, signs, colors, and pavement. Buildings should relate visually to each other. Other overall objectives as described in the Design Guidelines with references to buildings in the IHC-Burbidge Annexation. Agreed to shadow LEED Silver green building design and construction.
Building modulation and articulation- Building Façade Length and Variation		Prominent façade/roof shift for structures 60-120' is 10' and for structures > 120' shift is 15' (can be a combination of façade/roof)	Requires varying building heights, massing, roof forms and setbacks. Buildings need to relate to the terrain and each other in their massing and forms. Facades with high level of visual interest are encouraged. Exterior character should enhance pedestrian activity in immediate vicinity. Long buildings should be broken up with architectural details and varied setbacks. Provide building offsets, details on rears and side elevations as well. Entrances should read as

		antronoco
		entrances.
Materials	Prohibited materials, number of different materials, design ornamentation, roofing materials are described in LMC 15-5-5.	False materials and simulated materials not allowed. Variety of siding materials to be used. Masonry, concrete, wood, metal, etc.
Roof Forms	Certain roof forms are not allowed, such as mansard, gambrel, curvilinear, domed, conical, a-frames.	Roofs should be integral to the architectural theme of the campus and contribute to visual continuity. Include variation and avoid long continuous roof form. Should allow for solar panels to be integrated into the roof design. Rooftops should be considered as design elements from various view points, at ground level, from other buildings, and from adjacent ROW.
Screening of parking and service areas	Requires screening with landscaping, fencing, buildings, berms and other means integral to the site and building design.	Use buildings to screen parking areas, service areas and storage areas.
Solar Panels and Skylights	Allowed per LMC 15-5-5.	Should allow for solar panels to be integrated into the roof design. Building orientation and shading design should minimize solar gain and maximize daylight harvesting.
Window Treatment	Rectangular windows should be primary window shape, arched, rounded, bay	Clear or lightly tinted low- e glazing should be used.

Lighting	windows as primary form are not allowed. Small pane colonial style not permitted.  Per City's Night Sky Ordinance-shielded and down directed per 15-5-5 (I). Also 15-3-3 (C) for parking lot lighting standards.	Use of shielded exterior lighting, protecting the night sky and creating path illumination.
Trash and Recycling Enclosures	Screening required with landscaping, fencing, buildings, berms, per 15-5-5 (J)	Screening required.
Mechanical Equipment	Shall be painted or screened to blend with surrounding natural terrain.	Requires screening. Rooftop equipment should be screened from view on all four sides by architectural features integrated with the design of the building.
Landscaping	Interior landscaped areas for parking shall be equal to 20% of total parking area. Perimeter landscaping also required per 15-3-3 D of LMC.	Natural landscaping to soften building exteriors and buffer between uses. Incorporate water conservation in site design.

## Annexation Review

Please refer to Staff Report for February 22<sup>nd</sup>, for additional information regarding staff's initial review of the Annexation requirements. (Previous reports and Exhibits, as well as the full binder of submittal information pertinent to the annexation petition, are available at the City's website.)

## <u>Issues for Discussion:</u>

The applicants are continuing to work on revisions to the site plan, landscape plan, and building modeling. These will be provided to the Planning Commission as separate attachments as soon as they are available, with additional drawings provided at the meeting.

Do the additional Site Plan changes improve the site design and does the Commission find the changes responsive to their comments?

Discuss the proposed design concepts and photos and provide input regarding proposed architectural forms, objectives, materials, elements, colors, etc.

Does the Planning Commission wish to nominate a Planning Commissioner as a liaison during the administrative Conditional Use permit review to provide communication to the Planning Commission on design issues?

Are there specific recommendations that the Commission would like to direct staff to incorporate in a draft recommendation to the City Council?

Are there specific conditions that should be included in the draft recommendation?

A neighborhood outreach open house is scheduled for Tuesday, March 27<sup>th</sup> at the Park City Ice Arena from 5-6:30 pm. The applicant and staff will provide a summary of comments received.

## **Department Review**

Staff and the applicant met on April 22<sup>nd</sup> to review the plans. Additional revisions were discussed with the Planning Staff including the following items:

- design and character of the SR 248 frontage or visible edge- regarding berming, landscaping –including materials, setbacks, green roofs on lower buildings/elements, and building elements- this should lead rest of the design;
- parking lot numbers and layout;
- storm-water management and detention concepts;
- parking lot landscaping requirements (both interior and perimeter);
- snow storage requirements for hard surface areas:
- security fencing and lighting;
- entry features;
- building articulation (meeting building façade variation requirements with horizontal and vertical shifts in building façade, variations in roof height and roof forms, and with adjoining lower buildings placed to create overall building stepping,
- detached casitas (2 removed from the highway edge, 1 placed interior along south entrance road);
- atrium area; and
- Architecture and concepts regarding building form, materials, colors, etc.;

## **Notice and Public Input**

The property was posted and notices were mailed and published in the Park Record according to requirements for annexations in the Land Management Code and Utah Code.

## **Future Process-**

The applicants have agreed to a 30 day extension of the deadline to May 25th (Day 120) from January 26<sup>th</sup> (Day 1). Staff outlines the possible timeline as follows:

- The public hearing and discussion was continued to the March 28<sup>th</sup> (Day 62) Planning Commission meeting for continued opportunity to improve the final project design, site plan, quality of architecture, connectivity, and other items important to the community.
- On April 11<sup>th</sup> the Planning Commission can review specific design details (concept elevations, materials, specific landscaping, entry feature, security fencing, and other items that are provided at the March 28<sup>th</sup> meeting. Discussion will continue to April 25<sup>th</sup> (Day 90).
- Final public hearing and discussion with Planning Commission on April 25<sup>th</sup> (Day 90). Staff will provide a draft ordinance for Planning Commission review for recommendation to City Council.
- Staff will communicate an update on the Annexation and MPD at the Council meeting on April 19<sup>th</sup>.
- The City Council is the final decision maker regarding annexation of land into Park City. An introduction and work session with Council will be scheduled for May 3<sup>rd</sup>. Staff will notice public hearings for May 17<sup>th and</sup> 24<sup>th</sup> (Day 112 and 119).
- Final action by the City Council on the Annexation, including the zoning and MPD review is anticipated on May 24<sup>th</sup> (Day 119).
- Other items required prior to pulling a building permit, include a final subdivision plat, an administrative conditional use permit with CUP and architectural design review, utility plan and site work approval, and building permit review by Planning, Building, Engineering, etc.

## **Recommendation**

Staff requests the Planning Commission conduct a public hearing and discuss the revised application for annexation, MPD and zoning of the Quinn's Junction Partnership property. Staff recommends the Commission continue the item to the April 11th meeting.

## **Exhibits**

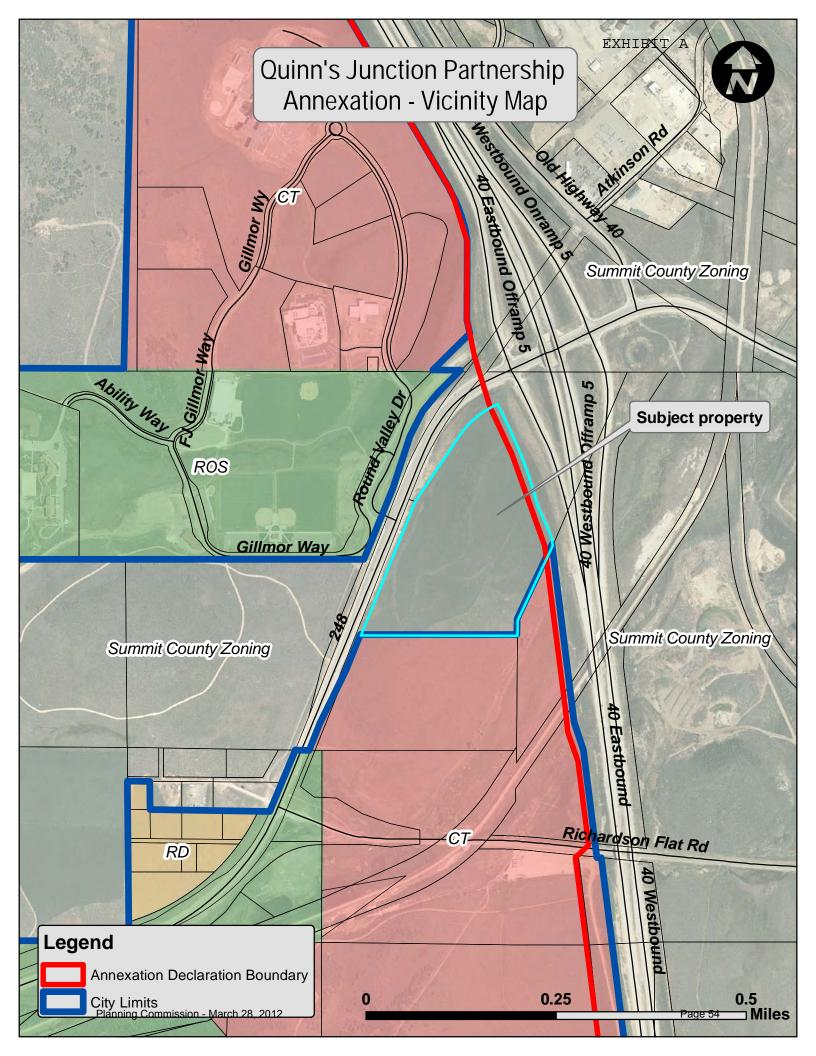
Exhibit A- Vicinity Map

Exhibit B- MPD Site Plan and Revised Plan documents/visuals (11" by 17" copies attached separately)
Exhibit C- Minutes of the March 14<sup>th</sup> meeting (separately attached to the meeting

packet)

Exhibit D- MPD Matrix

Exhibit E- Public Comment





IBI Raleigh Studios

Conceptual Site Plan March 23, 2012

## Raleigh Studios - Conceptual Site Plan

## **Building Legend**

- 1A Lodging, Commisary
- 1B Recording Studio
- Stage Venue 10
- 1D General Manager Residence
  - 1E Meeting Rooms
- Atrium /Galleria (<del>L</del>)

SR 248

- 7
- Screening Rooms/Theater
- **Entertainment Venue**
- Mixed Use- Retail/Office (a) (b) (c)
  - Studio Store, Office, Studio Tour Area
- Office, Efects Stages 9
- Sound Stages, Production Support, Offices 1
  - Lighting/Grip, Workshops YA
- Lighting/Grip, Workshops, 8

4

F

Conceptual Site Plan March 23, 2012

Amed Purnoathbos Op Sul

7

Raleigh Studios Park City, UT

# Raleigh Studios - Conceptual Site Plan Revisions



Conceptual Site Plan March 23, 2012

3

Raleigh Studios

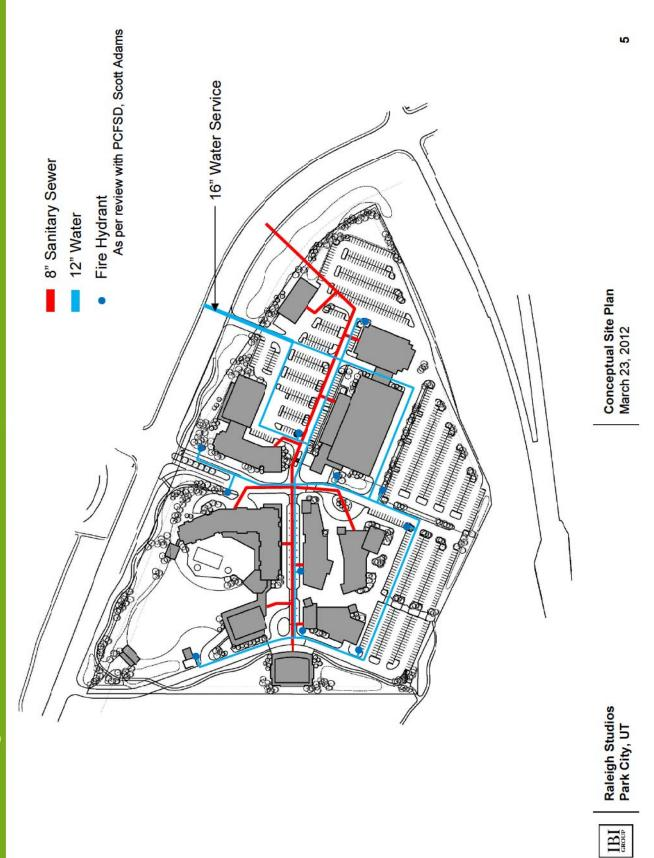
## Raleigh Studios – Building Heights/Sizes



Conceptual Site Plan March 23, 2012

Raleigh Studios Park City, UT

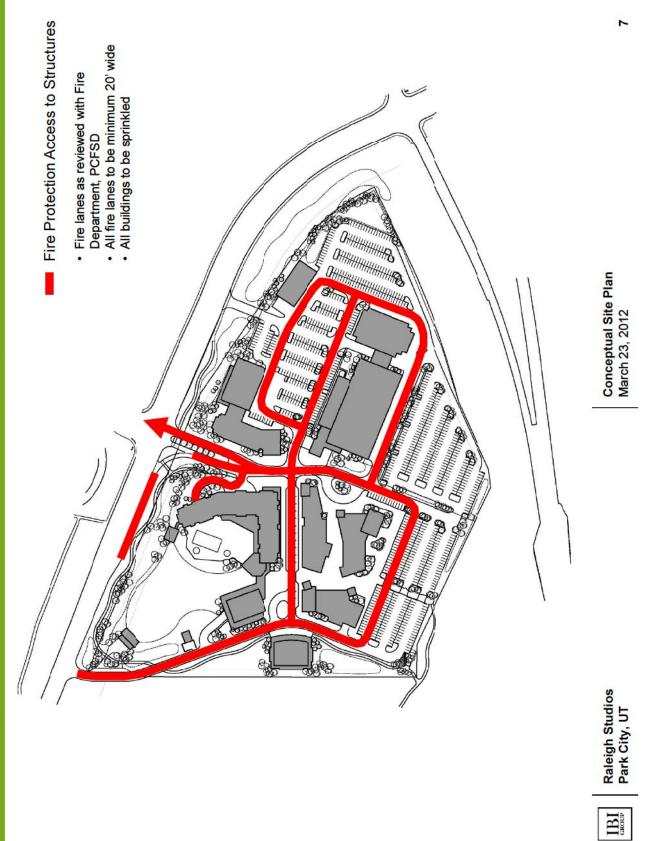
IBI Ra



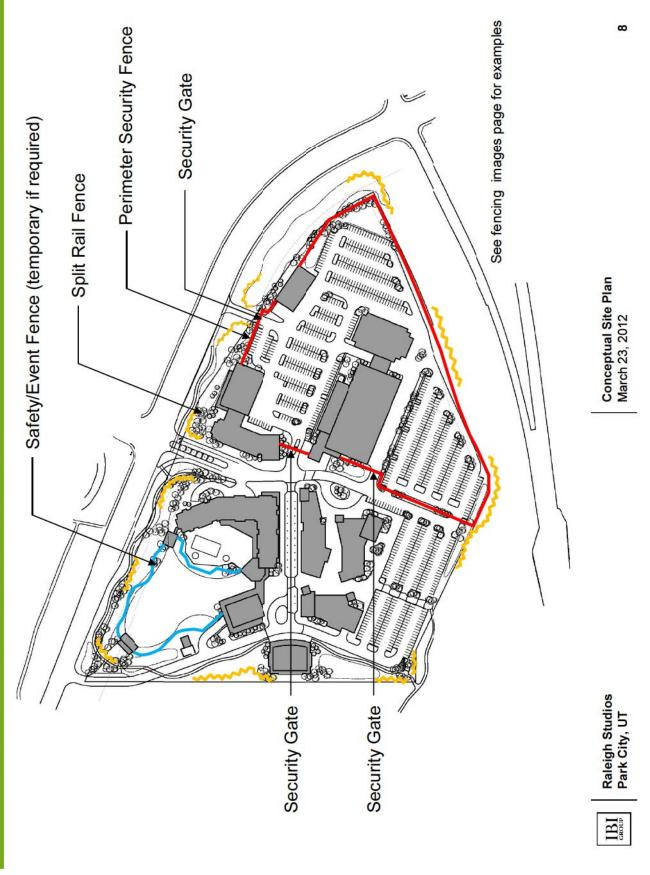
## Raleigh Studios – Detention/Bioswales/Drainage



## Raleigh Studios – Fire Access Routing Plan



## Raleigh Studios - Fencing Plan

















Raleigh Studios Park City, UT

IBI

Raleigh Studios - Fencing Images

## Raleigh Studios - Landscape Plan



IBI Rale

Raleigh Studios Park City, UT

10


Conceptual Site Plan March 23, 2012

Raleigh Studios Park City, UT

IBI

Conceptual Site Plan March 23, 2012

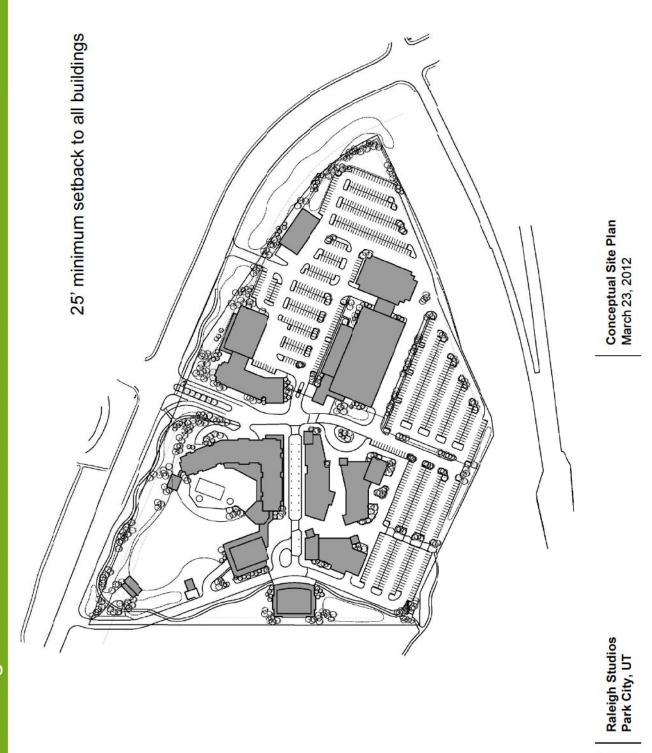
## Raleigh Studios - Landscape Images



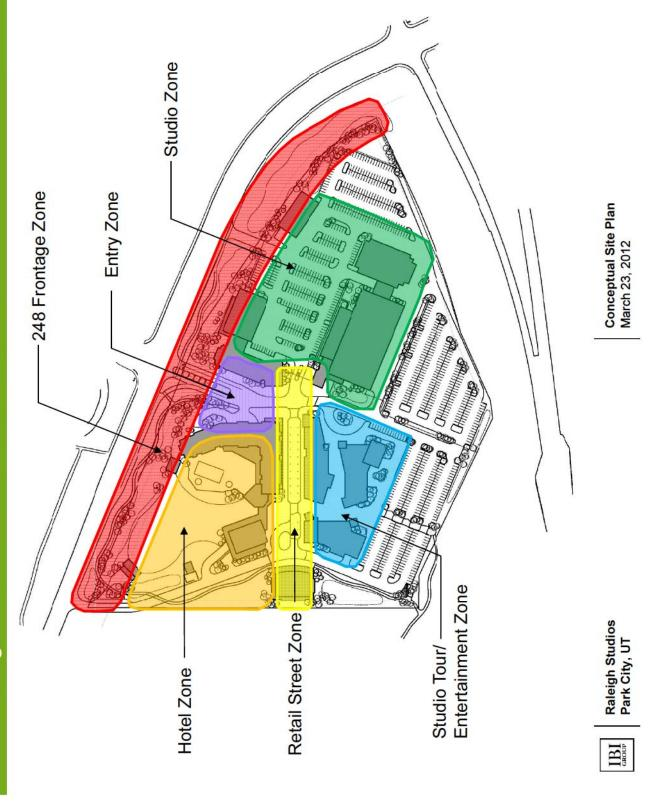
## Raleigh Studios - Parking Plan w/Counts



## Raleigh Studios – Setback Distances



## Raleigh Studios – Architectural Zones




























RALIEGH STUDIOS
March, 2012

Conceptual Site Plan March 23, 2012

Raleigh Studios Park City, UT IBI

March, 2012

## Precedent Image Boards Raleigh Studios -



Conceptual Site Plan March 23, 2012

Raleigh Studios Park City, UT




Conceptual Site Plan March 23, 2012

## Raleigh Studios - Precedent Image Boards

















ARCHITECTURAL CONCEPTS / MATERIALS
PRECEDENT IMAGES















## 19

## Precedent Image Boards Raleigh Studios -









RALIEGH STUDIOS
March, 2012 ARCHITECTURAL CONCEPTS / MATERIALS
PRECEDENT IMAGES




















Conceptual Site Plan March 23, 2012

IBI

Raleigh Studios Park City, UT

## 20

# Raleigh Studios - Precedent Image Boards



RALIEGH STUDIOS
March, 2012

SURROUNDING AREA BUILDINGS / ARCHITECTURE PRECEDENT IMAGES

9

Conceptual Site Plan March 23, 2012

Raleigh Studios Park City, UT

IBI

# Raleigh Studios - Precedent Image Boards













FIRE FEATURES
PRECEDENT IMAGES



Project # 31890

Conceptual Site Plan March 23, 2012

21














IBI

Raleigh Studios Park City, UT

## 22

## Raleigh Studios - Precedent Image Boards



Conceptual Site Plan March 23, 2012

Raleigh Studios Park City, UT

Exhibit D

MPD Review –Matrix- Recap of requirements and Compliance

<u>Parameter</u>	QJP Proposal	MPD/LMC Compliance	Annexation Agreement Compliance
A) Density	374,000 sf on 29.8 acres	Overlay zone incorporates only the vested density approved by Settlement/Annex Agreement approved in this MPD	374,000 sf is the maximum allowed- All buildings and uses shown are reflected within the 374,000 (see Exhibit?)
B) Footprint within the HR-1 Zone	n/a	n/a	n/a
C) Setbacks	Varies from 20' to 50' in the front, 70' to 400' in the rear, and 20' to 80' on the south side. Sound stage has a 330' to 400' setback to front	25', minimum around perimeter of MPD per LMC, unless within an ECPZ where setbacks are up to 250'.	None required per Annexation Agreement (Setback requirements in Summit County are?)
D) Open Space	Current open space provided is 42.1.8% within property boundary and 60.3% perceived (includes unpaved UDOT row next to site)	MPDs require a minimum of 60% open space	None required per Annexation Agreement. (Open space requirements in Summit County are ?)
E) Off- Street Parking	820 spaces onsite and 100-150 under hotel (902- 970 total proposed)	Per LMC with PC able to increase or reduce based on a parking analysisby Staff (see Exhibit?) ? spaces).	n/a.
F) Building Height (and building articulation)	Sound Stages 50 ft. The rest are per the Annexation Agreement at 28- 40 feet.	Zone ht is 28 feet above existing grade, with 5' exception for pitched roof elements.	Annexation Agreement allows 50-60 ft for sound stages. 70% of remaining buildings at 36-40 ft., 30% of remaining no greater than 28 ft per

		Additional building height is allowed	Annexation Agreement (see Exhibit?)
		for MPDs per LMC Section 15-6-5 (F).	(see Exhibit!)
G) Site	1. Project clusters	(See following write	Annexation Agreement
-		up for additional	addresses some of these
	center- Building 9	LMC requirements	site planning elements in
	moved further from	and standards	the Design Guidelines.
•		regarding site	Many of these
	2. &3. Project	planning)	requirements are not
3. Minimize	minimizes grading		exempt from Park City
cut/fill	and cut/fill, except		Regulations for
4. Incorporate	for berm alongU-		development.
trails	248.		
•	4. Project		
1-	incorporates internal		
	trails and ties to PC		
	trail system.		
	5. Project provides		
_	separate pedestrian		
	and vehicular		
, ,	circulation.		
	6. Project will		
•	provide snow		
	storage- 15% of hard surface area.		
•	7. Project will		
	provide recycling		
	8. Project provides a		
	transit stop across		
	from hotel		
	9. Service and		
	delivery sites will be		
	provided.		
	1	Lawn limited to	Annexation Agreement
		50% of Area not	addresses landscaping in
•	•	covered by	the Design Guidelines.
	•	Buildings and other	3
	-	hard surfaces with	
	•	no more than 75%	
		of lawn area	
		irrigated. Use of	
		native vegetation	
		and rocks required.	
		Lighting per LMC	
		Chapter 15-5	

I) Sensitive Lands Compliance	Application materials provided for slope, wetlands, streams, wildlife, vegetation, environmental review.	Sensitive Lands Analysis for property within the	No additional mitigation measures identified in the Agreement. Not proposed to be located in SLO overlay. Not required to comply with ECPO setbacks of 250'.
J) Employee/ Affordable Housing	Not provided	AUE housing for 20% of the employees generated	Not required per Annexation Agreement
K) Child Care	Could be provided within the media campus	Can be required if project creates demand	Not addressed in Annexation Agreement

## Master Planned Development Criteria (per Land Management Code)

In accordance with Section 15-6-5 of the Land Management Code, all Master Planned Developments shall contain the following minimum requirements:

(A) **DENSITY**. The type of Development, number of units and Density permitted on a given Site will be determined as a result of a Site Suitability Analysis and shall not exceed the maximum Density in the zone, except as otherwise provided in this section. The Site shall be looked at in its entirety and the Density located in the most appropriate locations.

The Annexation Agreement sets the density for the property at 374,000 square feet. The proposal does not propose more than 374,000 square feet. Density shall be located in the most appropriate locations on the site in order to mitigate impacts of the density. This will be determined by a visual analysis from vantage points outside the property as well as from sight lines within the property.

- (B) **HR-1 FOOTPRINT.** (Not applicable- not in the HR-1 zone)
- (C) **SETBACKS**. The minimum Setback around the exterior boundary of an MPD shall be twenty five feet (25') for Parcels greater than one (1) acre in size. For all structures, the MPD should meet or exceed the minimum Setbacks of 25' around the exterior boundary, unless within an Entry Corridor Protection Zone where setbacks can be as large as 250' and depend on building heights. The Annexation Agreement does not require setbacks to meet MPD standards, however Building Code standards apply.
- (D) **OPEN SPACE**. All Master Planned Developments shall contain a minimum of sixty percent (60%) open space.

The MPD includes 42.1.8% open space with the largest area of open space contiguous to existing adjacent open space of Park City Heights MPD. This open space includes the plaza/walkway areas and landscaped areas within the project.

## (E) OFF-STREET PARKING.

(1) The number of Off-Street Parking Spaces in each Master Planned Development shall not be less than the requirements of this Code, except that the Planning Commission may increase or decrease the required number of Off-Street Parking Spaces based upon a parking analysis submitted by the Applicant at the time of MPD submittal.

Plan currently proposes up to 1,070 parking spaces (100-150 spaces within underground parking). Still need a parking analysis from applicant based on proposed uses and building square footages.

(F) **BUILDING HEIGHT**. The height requirements of the Zoning Districts in which an MPD is located shall apply except that the Planning Commission may consider an increase in height based upon a Site specific analysis and determination.

The Annexation Agreement establishes building height limits for the development that are in excess of the zone building height.

- (G) **SITE PLANNING**. An MPD shall be designed to take into consideration the characteristics of the Site upon which it is proposed to be placed. The project should be designed to fit the Site, not the Site modified to fit the project. The following shall be addressed in the Site planning for an MPD:
- (1) Units should be clustered on the most developable and least visually sensitive portions of the Site with common open space separating the clusters. The open space corridors should be designed so that existing Significant Vegetation can be maintained on the Site. The buildings are clustered toward the center of the property to create a campus feel and to maximize external open space and minimize visual impacts. The taller buildings are placed behind shorter buildings and located towards the rear to minimize impacts of overall height.
- (2) Projects shall be designed to minimize Grading and the need for large retaining Structures. The proposed plan does not include or require large retaining structures. The natural grade in the developable area is not steep (less than 10%). Low retaining structures (in steps of 4' to 6') are recommended in any area where retaining is necessary to minimize disturbance of existing vegetation, and mitigate visual impacts of these areas. Final grading will be submitted with the utility plan at time of subdivision plat review. Berming along 248 is proposed for screening.
- (3) Roads, utility lines, and Buildings should be designed to work with the Existing Grade. Cuts and fills should be minimized.

Roads and utility lines should work with the existing grades to the greatest extent possible. Annexation Agreement Design Guidelines include language requiring structures to be designed to work with the existing Grades to the greatest extent possible and to minimize cut and fill area. The site is quite flat and retaining walls are not anticipated, except in the SE corner of the site where the site falls away towards Silver Creek.

- (4) Existing trails should be incorporated into the open space elements of the project and should be maintained in their existing location whenever possible. Trail easements for existing trails may be required. Construction of new trails will be required consistent with the Park City Trails Master Plan. A public pedestrian/bike trail is proposed along the frontage with SR 248. The trail would connect to the existing sidewalk along the northern portion of the property with a future trail along the City Open space connecting back to the underpass at Richardson Flats Road. The existing sidewalk continues to the Rail Trail crossing of SR 248 east of US 40 and provides off street walkway for pedestrians crossing under the underpass. Pedestrian walkways within the campus are an integral element of the site design. A public trail is also shown along the open space on the southern edge of the property connecting the frontage sidewalk/trail to a proposed connector trail within the City open space to the east and south. This connector trail would connect the Rail Trail to the property. A trailhead developed at the southeast corner of the property would provide a community benefit and also draw people to the commercial, entertainment, and educational attractions on the property. All trails will be constructed consistent with the Park City Trails Master Plan. Initial meetings have been held with Staff and the applicant.
- (5) Adequate internal vehicular and pedestrian/bicycle circulation should be provided. Pedestrian/ bicycle circulations shall be separated from vehicular circulation and may serve to provide residents the opportunity to travel safely from an individual unit to another unit and to the boundaries of the Property or public trail system. Private internal Streets may be considered for Condominium projects if they meet the minimum emergency and safety requirements. The plan shows a large plaza area that will be available to pedestrians and bicycles. The internal trails plan will allow convenient access for bicycles, walkers, visitors of the hotel, etc. to all non-secured areas of the site.
- (6) The Site plan shall include adequate Areas for snow removal and snow storage. The landscape plan shall allow for snow storage Areas. Structures shall be set back from any hard surfaces so as to provide adequate Areas to remove and store snow. The assumption is that snow should be able to be stored on Site and not removed to an Off-Site location. There will need to be sufficient areas identified on the site plan to store snow removed from the parking lots and walkways. City Standards call for 15 % of the hard surfaced area to be provided for snow storage. Final site plans will indicate where those areas will be provided in open space areas and backs of lots.
- (7) It is important to plan for refuse storage and collection and recycling facilities. The Site plan shall include adequate Areas for dumpsters and recycling containers. These facilities shall be Screened or enclosed. Pedestrian Access shall be provided to the refuse/recycling facilities from within the MPD for the convenience of residents and guests. *Refuse storage and collection and*

recycling facilities shall be enclosed or screened from view of SR 248 and US 40 with structures, berming, and landscaping

- (8) The Site planning for an MPD should include transportation amenities including drop-off Areas for van and shuttle service, and a bus stop, if applicable. A bus stop is proposed within the MPD located near the entry to the hotel. The circulation system will accommodate bus service to and from the site and both inbound and outbound from Park City, utilizing the signalized intersection.
- (9) Service and delivery Access and loading/unloading Areas must be included in the Site plan. The service and delivery should be kept separate from pedestrian Areas. Loading/unloading areas for the hotel and studio uses shall be screened from view of SR 248 and from US 40 with structures, landscaping, and berming and separated from pedestrian areas.
- (H) LANDSCAPE AND STREETSCAPE. To the extent possible, existing Significant Vegetation shall be maintained on Site and protected during construction. Where landscaping does occur, it should consist primarily of appropriate drought tolerant species. Lawn or turf will be limited to a maximum of fifty percent (50%) of the Area not covered by Buildings and other hard surfaces and no more than seventy-five percent (75%) of the above Area may be irrigated. Landscape and Streetscape will use native rock and boulders. Lighting shall comply with requirements of LMC Chapter 15-5, Architectural Review. A landscape plan, detailed streetscape views, and lighting plan will be provided for Planning Commission review and final plans will be part of the CUP submittal. (I) **SENSITIVE LANDS COMPLIANCE**. All MPD Applications containing any Area within the Sensitive Areas Overlay Zone will be required to conduct a Sensitive Lands Analysis and conform to the Sensitive Lands Provisions, as described in LMC Section 15-2.21. A Sensitive Lands Analysis has been conducted by the applicant .The applicant provided information on existing topography, existing vegetation, streams and wetlands, wildlife, and an overall environmental baseline study indicating that there are no environmental hazards on the property that would need to be remediated. There are offsite areas that would require special attention if disturbed for utilities, construction, access, etc.
- (J) **EMPLOYEE/AFFORDABLE HOUSING**. MPD Applications shall include a housing mitigation plan which must address employee Affordable Housing as required by the adopted housing resolution in effect at the time of Application. The Annexation Agreement precludes a requirement for affordable housing mitigation, which would be affordable housing for 20% of the employees generated. Any opportunity to locate manager's or caretaker's units on the property would be seen as beneficial.
- (K) **CHILD CARE**. A Site designated and planned for a Child Care Center may be required for all new single and multi-family housing projects if the Planning Commission determines that the project will create additional demands for Child

Care. The MPD does not preclude development of an on-site Child Care Center for employees within the media campus.						



FILM FESTIVAL
 FEATURE FILM
 DOCUMENTARY
 FILM MUSIC
 THEATRE

March 21, 2012

Dear Park City Planning Commissioners,

Please accept this letter as an expression of interest from Sundance Institute to possibly use the Raleigh Studios facility. The proposed design includes spaces for a screening room and special events which would be useful in the month of January for the Sundance Film Festival. In addition, multi-purpose spaces for edit / composing suites, production spaces, meeting areas, and lodging, could be of potential use for our year-round lab programs.

Pending detailed discussions of rental fees, transportation, other logistical issues (such as parking and rigging requirements) and final approved design, we would be interested in pursuing the use of this facility.

Thank you for your consideration,

Jill Miller

**Managing Director** 

Planning Commission - March 28, 2012