

HISTORIC SITES INVENTORY HISTORIC SITE FORM

PARK CITY MUNICIPAL CORPORATION



IDENTIFICATION

Property Name (if any): John and Mary Harrington House

Address: 130 Sandridge Avenue

Date of Construction: c. 1899 City, County: Park City, Summit County, Utah

Architect/Builder, if known: unknown Tax Number: CHR-1

Current Owner: Darilyn L. and John W. Martin

Legal Description (include acreage): LOT 1 CHRISTIANS REPLAT SUBDIVISION; ACCORDING TO THE OFFICIAL PLAT ON FILE IN THE SUMMIT COUNTY RECORDERS OFFICE CONT 3699 SQ FT OR 0.09 AC (1821-1170) 1842-430-450 DARILYN L MARTIN UND 90% INT & JOHN W MARTIN UND 10% INT 1842-450

STATUS / USE Original Use: single dwelling Current Use: single dwelling Property Type: National Register of Historic Places: **Evaluation:** ☐ Eligible Building Landmark Site Structure Ineligible Significant Site Site ☐ Non Historic Listed, Date: **DOCUMENTATION** Photographs: Research Sources: Tax Photos City/ County Histories Sanborn Maps ■ Newspapers Prints: tax Card Personal Interviews Other: Park City Museum Historic Census Records

DESCRIPTION

Architectural Style: T/L Cottage / Ver	nacular style		
No. Stories: 1			
Number of Associated Structures:	☐ Accessory building	ı(s). #	Structure(s). #
Condition: Good	Fair	Poor	☐ Uninhabitable/Ruin
Location: Original location	☐ Moved (Date:	original locati	ion:)
Materials: (Describe the visible mater	rials)		
Exterior Walls: Drop siding			
Foundation: 1958 & 1968 tax cards i	ndicate no foundation,	none verified	
Roof: Cross-wing form sheathed in m	netal material		
Windows/Doors: Casements of various	us sizes and configurati	ons and double	e-hung sash types
Additions: Major	Minor	None	
Alterations: Major	Minor	None	
Describe Additions/ Alterations (Date	es):		
Essential Historic Form: Retains		□ Doe	es Not Retain

NARRATIVE DESCRIPTION OF PROPERTY

(Briefly describe the property and its setting. Include a verbal description of the location; a general description of the property including the overall shape, number of stories, architectural style, materials, shape of roof; identify and describe any associated structures; identify any known exterior additions and/or alterations.)

130 Sandridge is a T/L cottage type house that has undergone a number of alterations and additions. The T/L cottage, also known as a cross-wing, is one of the main three house types built during the historic Park City mining era. The additions include: the projecting bay on the front façade, added in-period; an addition to the north of the house, and a rear porch, both seen on the 1958 tax card; the front porch wrapping to the rear, and the rear porch being enclosed, seen on the 1968 tax card. Recent work has also been done on the house, removing the small outcropping from the left side of the primary façade, insetting the porch next to the gable section and expanding the roof by adding a new gable on the right side of the primary façade. The cross gable roof is sheathed with standing seam metal. The walls are clad with drop novelty siding, which appears to be original. There are many windows along the front façade; a pair of two-over-two double hung sash windows in the front gable end, and two of the same type of window flanking the door on the inset porch. Two more pairs of the same type on the far right of the primary façade and another pair in the new gable. The door is a wood frame and panel door with a four pane upper light. The porch area is covered by the main roof and has a wood railing and roof supports with decorative

brackets. A historic garage (originally built prior to the 1929 Sanborn Map) sits in front of the house and was also recently redone. It is clad with vertical boards and the roof appears to be sheathed with corrugated metal. The cumulative formal and material changes have diminished its historic value.

SIGNIFICANCE	
Historic Era:	
Settlement & Mining Boom Era (1868-1893)	
Mature Mining Era (1894-1930)	
☐ Mining Decline & Emergence of Recreation Industry (1931-1962)	
Narrative Statement of Significance:	
(Briefly describe those characteristics by which this property may be considered historically significant.)	

This house was built in between 1889 and 1900, judging from the Sanborn maps from those years. It was owned by the Park City Townsite Corporation initially, and was likely used to house workers. The first individuals to own the home were John and Mary Harrington, though it is unknown exactly when they purchased the property. They sold it to Margaret Matheson in 1920. The house does not appear on the 1920 census, indicating that it was vacant at that time. It was occupied by Margaret Matheson and her three children at the time of the 1930 census. None of them are recorded as working at that time, and it is unknown what their source of income was. Margaret's husband Arthur had died in 1920. The property transferred to her daughter Margareta at the time of her death, who then transferred it to her brother in law George Barben in 1939. George Barben lived at the house during the 1940 census with his wife Charlotte (Margaret's daughter) and their son Robert, and also Margaret's two other children, Margareta and Arthur. George worked as a store keeper with the power company. He acted as the executor of Margaret's estate when she died in 1935. He sold the property in 1949. It has had several owners since that time, and is currently owned by Darilyn and John Martin.

REFERENCES

Boutwell, John Mason and Lester Hood Woolsey. *Geology and Ore Deposits of the Park City District, Utah*. White Paper, Department of the Interior, United States Geological Survey. Washington: Government Printing Office, 1912.

Carter, Thomas and Peter Goss. *Utah's Historic Architecture, 1847-1940*. Salt Lake City: Center for Architectural Studies, Graduate School of Architecture, University of Utah and Utah State Historical Society, 1988.

Hampshire, David, Martha Sonntag Bradley and Allen Roberts. *A History of Summit County*. Coalville, UT: Summit County Commission, 1998.

National Register of Historic Places. Park City Main Street Historic District. Park City, Utah, National Register #79002511. Peterson, Marie Ross and Mary M. Pearson. *Echoes of Yesterday: Summit County Centennial History*. Salt Lake City: Daughters of Utah Pioneers, 1947.

Pieros, Rick. Park City: Past & Present. Park City: self-published, 2011.

Randall, Deborah Lyn. *Park City, Utah: An Architectural History of Mining Town Housing, 1869 to 1907.* Master of Arts thesis, University of Utah, 1985.

Ringholz, Raye Carleson. *Diggings and Doings in Park City: Revised and Enlarged*. Salt Lake City: Western Epics, 1972. Ringholz, Raye Carleson and Bea Kummer. *Walking Through Historic Park City*. Self-published, 1984.

Thompson, George A., and Fraser Buck. Treasure Mountain Home: Park City Revisited. Salt Lake City: Dream

PHOTOS

(Provide several clear historical and current photos of the property as well as locational maps indicating the location of the property in relation to streets or other widely recognized features.)

130 Sandridge Avenue, Park City, Summit County, Utah Intensive Level Survey—Biographical and Historical Research Materials



Tax photo c. 1940



Planning Department/ Park City Corporation




Planning Department/ Park City Corporation



Planning Department/ Park City Corporation



Planning Department/ Park City Corporation

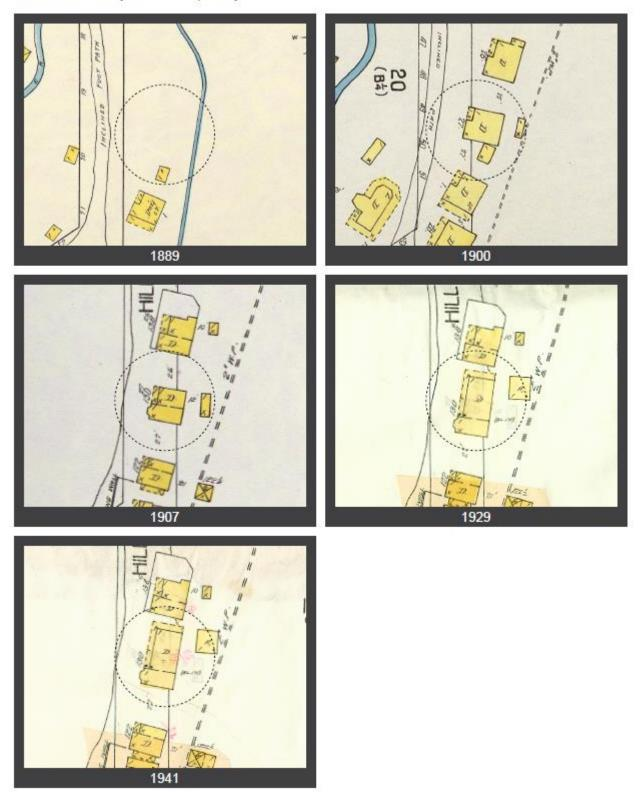


Planning Department/ Park City Corporation

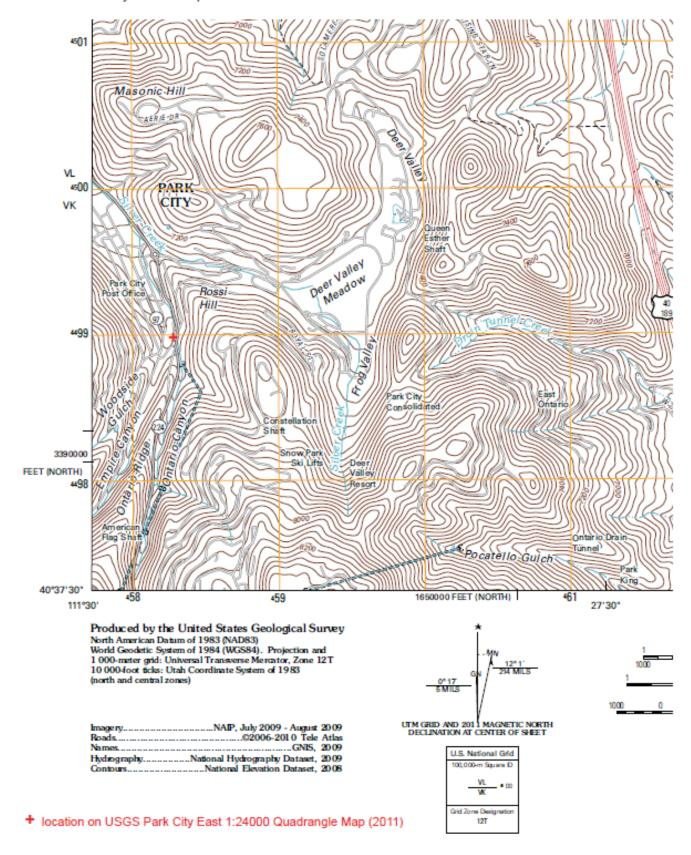


Planning Department/ Park City Corporation

130 Sandridge Avenue, Park City, Summit County, Utah Intensive Level Survey—Sanborn Map history



130 Sandridge Avenue, Park City, Summit County, Utah Intensive Level Survey—USGS Map



TITLE SEARCH FORM

[Obtain information from title abstract books at County Recorder's Office]

Tax Number: CHR-1

Address: 130 Sandridge Avenue Park City, UT

Current Owner: Darilyn L. and John W. Martin

(see historic site form for address) Address:

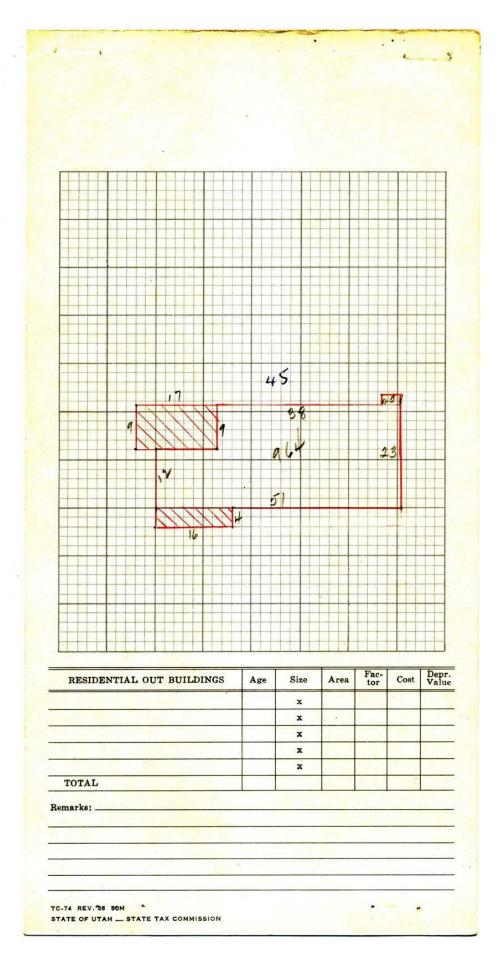
Legal Description (include acreage): L1 Christians Replat Sub., hist. PC BK72, pt. L27,

L28-30 (house on L29 & L30).

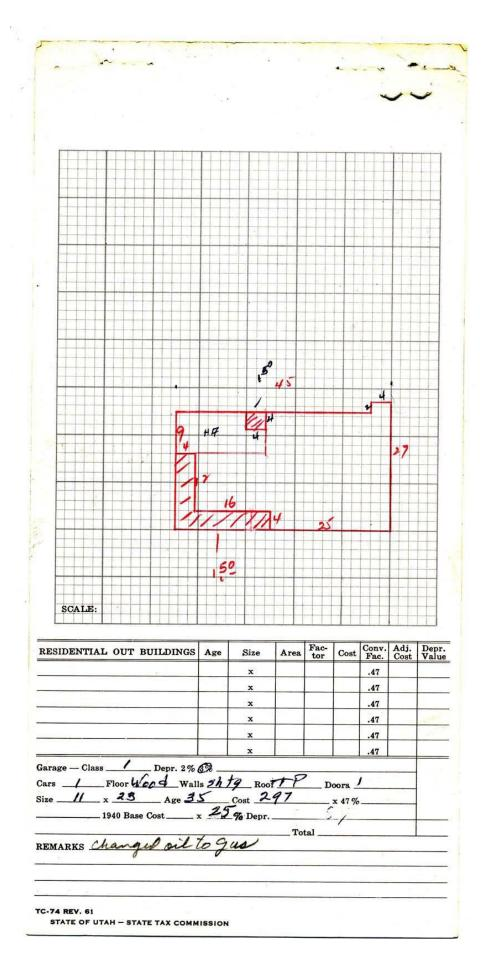
(see historic site form for complete legal description)

TRANSACTION DATES	GRANTOR (SELLER)	GRANTEE (BUYER)	TYPE OF DOLLAR TRANSACTION AMOUNT	DOLLAR AMOUNT	COMMENTS
12/20/1909	W.M. Ferry et al vs.	H.M. McLaughlin, et al	Decree		[L1-36]
12/18/1911	County Treasurer	Summit County	Tax Sale		[L1-10, 12-36] "Assessed to D.C. McLaughlin"
5/23/1916	P.F. Ryan (Sheriff)	McCornick & Co.	Cert of Sale		[most of block, including S1/2L28-L30]
10/2/1920	John J. & Mary Harrington	Margaret Nimmo Matheson	W.D.		[L29 & L30]
11/30/1939	Margurita A. Matheson (daughter)	George Barben	Q.C.D.		[L29 & L30]
6/6/1949	George & Charlotte May Barben	John Aimo	Q.C.D.		[L29 & L30]
10/19/1962	John & Olga Aimo	Darrell L. & Geraldean K Meyer	W.D.		
9/23/1968	Darrell L. & Geraldean K Meyer	Thomas & Ethel Dudley	W.D.		
7/22/1986	Thomas & Ethel Dudley	Julie F. Christians	W.D.		
1/18/2007	Julie F. Christians	John W. & Darilyn L. Martin	W.D.		

			-	-	
2000					
	38				
3 8			771	in aim	
			Von	in clim	0
•	0			11	. 4
Location	D-s	rre// 190	yers	140M	os Dudle
Kind of Bldg.	RES	St. No.	26 Sa	nd Tie	tge !
Class	·	Type 1 2 3 4.	Cost \$	260	x%
Stories Dime	ensions	Cu. Ft.	Sq. Ft.	Factor	Totals
x	x		964		\$ 2260
x	x		167		. 7760
x	x			_	
Gar.—Carport	_ xFlr	W-11-	CI.		
72					
Torre severatorie service	Description of B			Additions	
Foundation—Stone		A .	None		
- non-no-no-series of Assessment	ektex or	7	7		
Insulation—Foors			-		
Roof Type		Mtl.			
Dormers-Small	Med	Large	_		
Bays - Small	Med.	Large _		,	
Porches-Front_	1	94 @	100	64,	
Rear	- 1	53 @	120	184	
Porch		@		150 16	
Metal Awnings	-\ N	It . Rail			
Basement Entr.	_ \				
Planters		@			
Cellar-Bsmt. — 1/4	1/ 1/ 1/ 2/ 2/ 2/11	@		M-MY-M-M	
Cenar-Bsmt. — 1/4	73 1/2 73 94 Full	Floor	Cove	-	
Bsmt. Apt.		Unfin.			
Attic Rooms Fin.		Unfin			
	Tub _	Tray			
Plumbing Basin		Toile		350	
Dishwa	ftr Shr			2	
		Garbage Disp			
Built-in-Appliances		1			
Heat-Stove H			Blr.	241	
Oil Gas	CoalPir	pelessRa	diant		
Air Cond.					
Finish— Fir					
Floor— Fir		Other			
Cabinets	_Mantels				
Tile - Walls	Wainscot	- Floors			
Storm Sash- Wood			· s. —	50	
The second secon	- Skare Land				
<u> </u>					
Total Additions			(189	
Year Built	1.			0 1	0 : 1 =
ave age 1949 - 3	Avg. 45	Reproducti			3149
(Owher -)	enant -	Obsol. or R	-	%	
Neighbor	- Record - Est.	-		42 01	
Remodel Year	Est. Cost				1222
				3	1020
Cars Floor	work Walle	Shta Doce	TP D	. 1	
Size / x 2	3 Ago 2 F	Cost	Door	21	160
	Age	Cost/	x	20 %	70
				1)	
Other		10000	Street Assets on	200	
		Tota	l Building Va	alue \$	
Neighbor	Est. Cost Depr. 2% Walls	Repr. Val.	D2 3 4 5 6 Minus Depr. Factor Door	s /	1323 H8



		Serial N	594 Jumber		Card Number
Owners N	ame Thomas	budle	4		
Location -	8 2 .		1000		
Kind of I	Bldg. Res	St. 1	No. 126	Sand Ridg	re.
Class	.3	_ Type 1 2 3 4	Cost \$		x
Stories	Dimensions	Sq. Ft.	Factor	Totals	Totals
/	x x	989		8 4269	\$
	x x			15/4	
	x x				
Att. Gar.–	-C.Px F	lr Walls_	Cl		
	Description o	f Buildings		Additions	Additions
Foundatio	n—Stone	Conc	_Sills.		
Ext. Walls	Lible Stuble			32	
Roof Type	Lille	Mtl. mel	al		
	Small Med				
Bays—Sm	all Med	Large			
Porches—	Front	128	@ 150	192	
Rear		16	_@ isc	24	
Porch			_@		
					1
	Entry			, ,	
Cellar-Bsn	nt. — 1/4 1/8 1/2 3/8 3/4	Full F	loor dev	1 80	-
Bsmt. Gar					
	Apt Rms				-
Attic Roor	ns Fin.	Unfin			
	Class	Tub.	Trays		
Plumbing	Class S Basin S Wtr. Sftr Dishwasher	Shr. St.	O.T.		
	Dishwasher	Garbage	Disp.	550	
Heat—Sto	ve H.A	_ HW Stkr	Elec.	GIC NO.	8
Oil	Gas Coal	Pipeless F	Radiant	382	
Air Cond.	— Full	Zone			
Finish—Fi	r. Hd. Wd.	Par	nel		
Floor—Fi	Hd. Wd	Oth	er		1
Cabinets	/ Mante	ls			
	lsWainso				1
Storm Sas	sh—Wood D. 2 S.	; Metal D.	s	50	1
Awnings	— Metal	Fiberglass			
					Tan.
10 SH 32	6772				
Total Add				1278	
Year Buil	t. 1913 Avg. 1	19/3 Replace	ment Cost	5547	
	Age 2	. Obsoles	cence	10770	
Inf. by	Owner - Tenant-		d. Value		
	Neighbor - Record -	Est. Conv. F	actor	x.47	
		nent Cost-194			
		ation Column(1			
AND CARDON IN	Jun 200	se Cost, Less De	preciation	11	
Total Valu	e from reverse side	San		74	-
		Total Buil	ding Valu	ie \$	1 1 136
	012-2	196	n 10	253	Lu + "



61		Y						61						
61								61						
61								61						
61								61						
61								61						
7961			871	1199	1245	647		61						
1961			87	1228	1276		1	61						
0961	-		24	1260	1308		730	61						
19 54			24	1961	200	_	533	61						
19 58			01"	o K	3 6	2 2 2	200	61						
KIND OF	FDING			-		+	VALUE	KIND OF	- Calling		GARAGE	RESIDENCE	TOTAL	ASSESSED